

Commander Eighth Coast Guard District 1222 Spruce Street, Room 2.102D St. Louis, MO 63103-2832 Staff Symbol: dwb Phone: (314) 269-2378 Email: Eric.Washburn@uscg.mil

May 9, 2022

# **PUBLIC NOTICE D8 DWB-904**

All interested parties are herein notified that the Commander, Eighth Coast Guard District, has received application materials dated November 8, 2021 from the Illinois Department of Transportation for approval of location and plans for the construction of a bridge over a navigable waterway of the United States.

WATERWAY AND LOCATION: Upper Mississippi River, Mile 190.8, on I-270 between Chouteau Island, Madison County, IL and St. Louis, St. Louis County, MO.

**CHARACTER OF WORK:** Replace a fixed steel highway girder bridge with a fixed steel highway girder bridge. The new bridge replaces a structurally deficient bridge which will be removed.

### MINIMUM NAVIGATIONAL CLEARANCES:

<u>Existing</u> Proposed

Horizontal: 220.0 feet measured normal

to axis of the channel

Horizontal: 224.91 feet measured normal

to axis of the channel

Vertical: Low steel elevation is 451.63

feet. 2% Flowline Elevation is 418.20 for a total of 33.43 feet

vertical clearance.

Vertical: Low steel elevation is 454.27

feet. 2% Flowline Elevation is 418.20 for a total of 36.07

feet vertical clearance.

Datum: NAVD88

## **ENVIRONMENTAL CONSIDERATIONS:**

The Federal Highway Administration (FWHA) is the lead Federal agency for satisfying the requirements of the National Environmental Policy Act (NEPA). The FHWA is acting on behalf of the U.S. Coast Guard for all environmental control laws. A Categorical Exclusion (CE) was issued June 13, 2018 pursuant to NEPA, as amended. The U.S. Coast Guard has tentatively determined that the proposed action will not have a significant impact for the purposes of NEPA and plans to issue a CE for the project. Documents are available for review at the above address, Monday through Friday, 8:00 a.m. to 4:00 p.m.

A water quality certification in accordance with Section 401 of the Clean Water Act, as amended, for this project was applied for from the U.S. Army Corps of Engineers and Illinois Environmental Protection Agency on November 8, 2021.

The bridge is not located in the floodplain. The 100-year flood elevation is 432.5 feet, while elevation of the low member of the navigation span is 454.27. Elevations are referenced to NAVD88 datum. The total impacted acres of wetland in Illinois is 2.815 acres with 4.223 acres of mitigation and .29 acres of Permanent-Emergent wetland in Missouri which will be mitigated with a 1:1 ration and .90 acres of Conversion-Forested wetlands which will be mitigated at a 2:1 ratio.

The decision as to whether to grant approval of the location and plans for the proposed action rests primarily upon the effect it has on navigation.

# **SOLICITATION OF COMMENTS:**

Mariners are requested to comment on the proposed navigation clearances, placement of a bridge protective system and other navigational safety issues, including need for clearance gauges and extent of nighttime navigation to determine the need for bridge lighting. Interested parties are requested to express their views, in writing, on the proposed bridge project including its possible impacts to navigation.

We will forward comments of an environmental nature such as those regarding wildlife refuges, public parks, historic sites, wetlands, floodplain issues, air, water quality, environmental justice, etc. to the FHWA. Comments will be received for the record at the address noted in the header or via email <a href="mailto:eric.washburn@uscg.mil">eric.washburn@uscg.mil</a> through <a href="mailto:june-11">June 11</a>, <a href="mailto:2022">2022</a>.

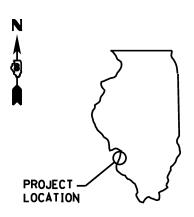
Map of location and plans attached.

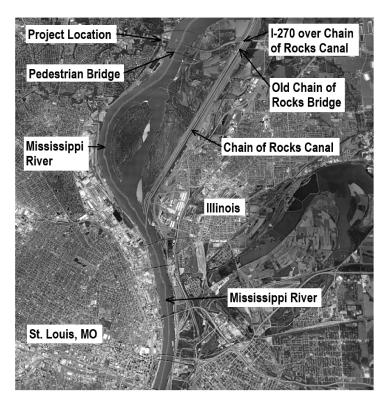
ÉRIC A. WASHBURN

Bridge Administrator, Western Rivers By direction of the District Commander


NOTE: The mailing list for this Public Notice is arranged by watershed. Due to the size of this list, selective mailing is not practical. Please discard notices that are not of interest to you. If you have no need for any of these notices, please advise us so that your name can be removed from the mailing list.

POSTMASTER: Official business. Please post.














ILLINOIS DEPARTMENT OF TRANSPORTATION

1-270 OVER THE MISSISSIPPI RIVER

STATUE MILE 190.76

PUBLIC WATER


F.A.I. RIE 270 - SEC. 60B-1

MEAR ST. LOUIS. MISSOURI BETWEEN

MADISON COUNTY (IL) AND ST. LOUIS COUNTY (MO)

<u>STATION 1806+89.23</u> <u>STRUCTURE NO. 060-0350 (EB)</u> STRUCTURE NO. 060-0351 (NB)

SHEET 1 OF 5 04/20/2022



Notes:

All Elevations are given in NAVD 1988 Datum unless noted. NAVD 1988 = NGVD 1929 - 0.20'.



ILLINOIS DEPARTMENT OF TRANSPORTATION

I-270 OVER THE MISSISSIPPI RIVER

STATUE MILE 190.76

PUBLIC WATER

F.A.I. RIE 270 - SEC. 60B-1

MEAR ST. LOUIS. MISSOURI BETWEEN


MADISON COUNTY (IL) AND ST. LOUIS COUNTY (MO)

STATION 1806-89.23

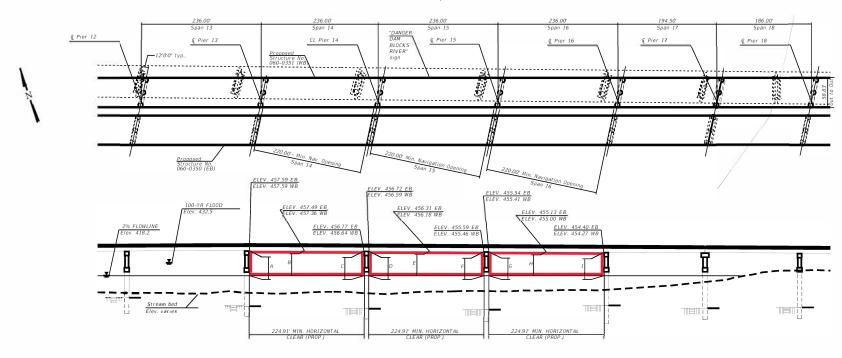
STRUCTURE NO. 060-0350 (EB)

STRUCTURE NO. 060-0351 (WB)

SHEET 2 OF 5 04/20/2022








#### PROPOSED NAVIGATION

	VERTICAL NAVIGATIONAL CLEARANCES (FEET)								
	A	В	С	D	E	F	G	н	I
EB	39.39	39.29	38.57	38.52	38.11	37.39	37.34	36.93	36.20
₩B	39.39	39.16	38.44	38.39	37.98	37.26	37.26	36.80	36.07



All Elevations are given in NAVD 1988 Datum unless noted. NAVD 1988 = NGVD 1929 - 0.20'.





ILLINOIS DEPARTMENT OF TRANSPORTATION

1-270 OVER THE WISSISSIPPI RIVER

STATUE WILE 190.76

PUBLIC WATER

F.A.I. RIE 270 - SEC. 60B-1

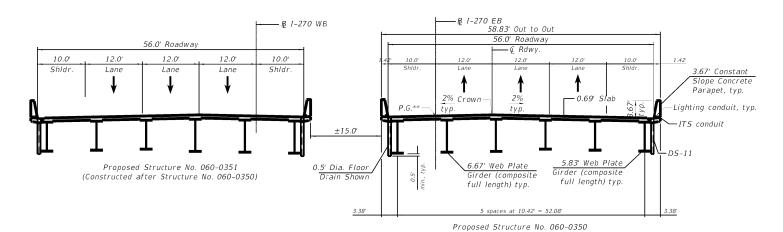
NEAR ST. LOUIS, WISSOURI BETWEEN

WADISON COUNTY (IL) AND ST. LOUIS COUNTY (WO)

STATION 1806-89.23

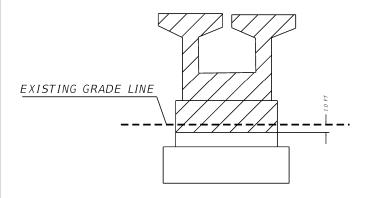
STRUCTURE NO. 060-0350 (EB)
STRUCTURE NO. 060-0351 (WB)

SHEET 4 OF 5 04/20/2022



## TYPICAL SECTION AT NAVIGATION SPANS

(Looking East)




#### EXISTING STRUCTURE REMOVAL

ALL SUPERSTRUCTURE UNITS (BRIDGE DECK, BEAMS, CONCRETE BARRIERS, ETC...) SHALL BE REMOVED COMPLETELY

ALL SUBSTRUCTURE UNITS (ABUTMENTS AND PIERS) SHALL BE REMOVED TO AN ELEVATION 1.0' BELOW EXISTING GRADE



SUBSTRUCTURE REMOVAL LIMITS



ILLINOIS DEPARTMENT OF TRANSPORTATION

I-270 OVER THE WISSISSIPPI RIVER

STATUE WILE 190.76

PUBLIC WATER

F.A.I. RIE 270 - SEC. 60B-1

MEAR ST. LOUIS, WISSOURI BETWEEN

WADISON COUNTY (IL) AND ST. LOUIS COUNTY (WO)

STATION 1806-89.23

<u>STRUCTURE NO. 060-0350 (EB)</u> <u>STRUCTURE NO. 060-0351 (WB)</u>

SHEET 5 OF 5 04/20/2022