

U.S. Department of Homeland Security **United States Coast Guard**

LOCAL NOTICE TO MARINERS

District: 9

Week: 18/24

Issued by: Commander (dpw) Ninth Coast Guard District 1240 East Ninth Street, Cleveland, OH 44199-2060 Telephone: (571) 608-1683

Direct questions about this LNM to the above address.

All distances in this publication are STATUTE MILES unless otherwise noted.*

District Nine Internet Address https://www.atlanticarea.uscg.mil/Our-Organization/District-9/ *District Nine Local Notice to Mariners email Address* D09-DG-District-D9-LocalNoticetoMariners@uscg.mil ** Navigation Information Service watchstander, 24 hours a day at (703) 313-5900 ** **Internet Address** https://www.navcen.uscg.gov/ Light List Reference: Commandant Publication P16502.7, VOL VII, 2023 Edition Coast Pilot Reference: 2024 U.S. Coast Pilot 6 Great Lakes 54th Edition Coast Pilots, along with corrections are available at: https://nauticalcharts.noaa.gov/publications/coast-pilot/index.html The Local Notice to Mariners is available on the Internet at https://www.navcen.uscg.gov/local-notices-to-mariners-by-cg-district You will also have links to other government agencies- web pages including the US Army Corps of Engineers and the National Ocean Service.

REPORT DISCREPANCIES IN AIDS TO NAVIGATION TO THE NEAREST COAST GUARD UNIT

The Ninth District and all Sector offices for their areas of responsibility issue a BROADCAST NOTICE TO MARINERS. The following Broadcast Notice to Mariners have been incorporated into this week's Local Notice to Mariners:9 Sector Eastern Great Lakes - EGL030-24 through EGL031-24 Ninth District - C033-24 through C033-24 Sector Detroit, MI - D024-24 through D024-28 Sector Lake Michigan, WI - M084-24 through M089-24 Sector Northern Great Lakes- NGL043-24 through NGL044-24

The United States Coast Guard Navigation Information Service (NIS), operated by the USCG Navigation Center, is staffed 24 hours a day, 7 days a week. The NIS provides information on the current operational status, effective policies, and general information for GPS and DGPS. The NIS also disseminates Safety Broadcasts (BNM), Local Notice to Mariners (LNM), and the latest Notice Advisory to Navstar Users (NANU). NANU notices can be obtained via email subscription through the USCG Navigation Center website: https://cgls.uscg.mil/mailman/listinfo/nanu. In addition, the NIS investigates all reports of degradation or loss of GPS, DGPS or AIS service. Users are encouraged to report all degradation or loss of radio navigation services to the NIS via any of the following: Phone: (703) 313-5900, mail to: webmaster@smtp.navcen.uscg.mil, or on the internet at: https://www.navcen.uscg.gov

ABBREVIATIONS

ADRIFT - Buoy Adrift AICW - Atlantic Intracoastal Waterway Al - Alternating B - Buoy BKW - Breakwater bl - Blast BNM - Broadcast Notice to Mariner bu - Blue C - Canadian CHAN - Channel CGD - Coast Guard District C/O - Cut Off CONT - Contour CRK - Creek CONST - Construction DAYMK/Daymk - Daymark DBN/Dbn - Daybeacon DBD/DAYBD - Dayboard DEFAC - Defaced DEST - Destroyed

A through H

ICW - Intracoastal Waterway IMCH - Improper Characteristic INL - Inlet INOP - Not Operating INT - Intensity ISL - Islet Iso - Isophase kHz - Kilohertz LAT - Latitude LB - Lighted Buoy LBB - Lighted Bell Buoy LHB - Lighted Horn Buoy LGB - Lighted Gong Buoy LONG - Longitude LNM - Local Notice to Mariners LT - Liaht LT CONT - Light Continuous LTR - Letter LWB - Lighted Whistle Buoy

I through O

I - Interrupted

P through Z

PRIV - Private Aid Q - Quick R - Red RACON - Radar Transponder Beacon Ra ref - Radar reflector RBN - Radio Beacon REBUILT - Aid Rebuilt **RECOVERED** - Aid Recovered RED - Red Buoy REFL - Reflective RRL - Range Rear Light RELIGHTED - Aid Relit **RELOC** - Relocated **RESET ON STATION - Aid Reset on Station** RFL - Range Front Light RIV - River RRASS - Remote Radio Activated Sound Signal s - seconds SEC - Section SHL - Shoaling

Additional Abbreviations Specific to this LNM Edition:

LIB - Lighted Ice Buoy

DISCON - Discontinued

EST - Established Aid

EVAL - Evaluation

EXT - Extinguished

ec - eclipse

ev - every

F - Fixed

fl - flash Fl - Flashing

G - Green

HBR - Harbor

HT - Height

DMGD/DAMGD - Damaged

GIWW - Gulf Intracoastal Waterway

HAZ - Hazard to Navigation

HOR - Horizontal Clearance

SECTION I - SPECIAL NOTICES

This section contains information of special concern to the Mariner.

NAVIGATION CENTER WEBSITE FEEDBACK SURVEY

We are eager to understand the primary reason for your visit to the Navigation Center website and how you use it, whether for recreational boating, professional purposes, data requests, educational reasons, or otherwise. Your feedback on the website's ease of use, ability to find information, and if it's your primary source for navigation-related information is crucial. We are committed to improving your experience and welcome any suggestions to enhance the site's usability, information accessibility, and overall efficiency. Your insights are invaluable in helping us better meet your navigation needs.

Survey: Navigation Center Website Feedback Survey (surveymonkey.com)

Cancellation of NOAA Paper and Raster Nautical Charts

The National Oceanic and Atmospheric Administration (NOAA) is undertaking a multi-year program to end production and maintenance of its suite of over 1,000 traditional paper nautical charts and all associated raster chart products and services, including: Print-on-Demand (POD) paper nautical charts, Full-size chart PDF files, BookletChart[™] PDF files, NOAA raster navigational charts (NOAA RNC®), the NOAA RNC tile service, and the online RNC viewer.

Six months notice of the intent to cancel a specific chart is provided in a "Last Edition" notice. The final cancellation of a chart is made in a "Canceled" notice. Both types of notices will appear in LNM Section IV, "Chart Correction." A comprehensive list of all canceled NOAA charts is available at: http://www.charts.noaa.gov/MCD/Dole.shtml.

Traditional paper nautical chart production is ending to enable the creation and maintenance of larger scale, more up-to-date, higher quality coverage of NOAA's electronic navigational chart (NOAA ENC®) product. This will significantly enhance the amount of charted detail available to mariners. More information about NOAA's program to sunset traditional paper charts is on the NOAA Coast Survey website at: https://nauticalcharts.noaa.gov/charts/farewell-to-traditional-nautical-charts.html

An online NOAA Custom Chart application at: https://devgis.charttools.noaa.gov/pod is available to create chart images from ENC data, which may then be printed. Notices to Mariners will not be issued for NOAA Custom Charts.

SAFETY NOTICE - NAVIGATIONAL RANGE AND SECTOR LIGHTS ON ELECTRONIC CHARTS

The U.S. Coast Guard has become aware that the Range and Sector Light Characteristic labels are not displayed on Electronic Navigational Charts (ENCs) when used in an Electronic Chart Display and Information System (ECDIS) due to limitations of the S-52 ECDIS display specification. Mariners may query the ENC data directly within ECDIS or refer to the Light List for complete information on Range and Sector Light Characteristics.

PUBLICATION OF NVIC 03-23 GUIDANCE ON NAVIGATIONAL SAFETY IN AND AROUND OFFSHORE RENEWABLE ENERGY INSTALLATIONS (OREI)

The Coast Guard has published Navigation and Vessel Inspection Circular (NVIC) 03-23: Guidance on Navigational Safety In and Around Offshore Renewable Energy Installations (OREI) to highlight considerations when planning and undertaking voyages in the vicinity of offshore renewable energy installations (OREI) in U.S. waters. The prudent mariner should review and utilize this NVIC to make an informed risk assessment prior to

LNM: 15/24

LNM: 04/20

LNM: 39/22

LWP - Left Watching Properly MHz - Megahertz MISS/MSNG - Missing Mo - Morse Code MRASS - Marine Radio Activated Sound Signal MSLD - Misleading N/C - Not Charted NGA - National Geospatial-Intelligence Agency NO/NUM - Number NOS - National Ocean Service NW - Notice Writer **OBSCU - Obscured OBST** - Obstruction **OBSTR** - Obstruction Oc - Occulting ODAS - Anchored Oceanographic Data Buoy

si - silent SIG - Signal SND - Sound SPM - Single Point Mooring Buoy SS - Sound Signal STA - Station STRUCT - Structure St M - Statute Mile TEMP - Temporary Aid Change TMK - Topmark TRLB - Temporarily Replaced by Lighted Buoy TRLT - Temporarily Replaced by Light TRUB - Temporarily Replaced by Light TRUB - Temporarily Replaced by Unlighted Buoy USACE - Army Corps of Engineers W - White Y - Yellow

navigating within or in the vicinity of an OREI. Important Maritime Safety Information (MSI) relating to OREIs is distributed by Local or Broadcast Notices to Mariners (LNM or BNM) promulgated by Coast Guard Districts. Marine Safety Information Bulletins (MSIB) released by the local Captain of the Port (COTP) may be issued to provide supplemental information. Interested parties should contact the Office of Navigation Systems at CGNAV@uscg.mil with any questions or feedback.

LNM: 47/23 **MERCHANT MARINER CREDENTIAL** The U.S. Coast Guard announced a new merchant mariner credential (MMC) set to launch on March 1, 2024. This milestone marks the first

comprehensive revision of the mariner credential in nearly a decade and is strategically designed to enhance both quality of service and security within the Marine Transportation System (MTS). U.S. Coast Guard Marine Safety Information Bulletin (MSIB) 01-24, New Merchant Mariner Credential Passport Booklet Replacement, has been posted on the DCO's MSIB Site and announced at the National Maritime Center (CG-NMC)

2024 Light List

2024 Light Lists are available on the USCG Navigation Center's website at: https://www.navcen.uscg.gov/light-list-annual-publication

Home Page (uscq.mil). Please visit these resources for more information on the credential.

Coast Guard Light Lists are a means for communicating aids to navigation information to the maritime public. The last government printed Light Lists were the 2024 editions.

While the Light Lists will no longer be available in government printed form, commercial reproductions may be available for purchase from maritime service providers.

Local Notice to Mariners will continue to advise Light List corrections and NAVCEN will continue to publish a compilation of corrections.

Complete versions of the 2024 Light Lists are updated weekly on the NAVCEN website and mariners should download applicable copies and updates as needed at: https://www.navcen.uscg.gov/weekly-light-lists

A summary of 2024 Light List corrections are available at: https://www.navcen.uscg.gov/light-list-summary-of-corrections

Guidance for use of electronic navigation publications onboard U.S. vessels can be found at: http://www.uscg.mil/hq/cgcvc/cvc/policy/policy_letters/543/CG-543_pol10-05.pdf

If the links above do not work, you should either copy and paste the links into your web browser or follow the LNM links from the Navigation Center LNM page at https://www.navcen.uscg.gov/local-notices-to-mariners-by-cg-district.

The Local Notice to Mariners, Light List, and Summary of Corrections are in Portable Document Format (PDF) and viewing them requires a PDF reader. PDF readers are readily available on the internet, generally free of charge.

If you have questions regarding this message, please contact the Navigation Center at https://www.navcen.uscg.gov/report-a-problem (use "LNMs, Charts, Chart Corrections, or Light Lists" as the subject from the pull down menu).

U.S. Coast Pilot 6-NEW EDITION PUBLICATION–National Oceanic Atmospheric Administration (NOAA)– U.S. Coast Pilot 6, Great Lakes and their connecting waterways, 54th Edition, 2024, has been issued and is ready for free download and weekly updates at https://nauticalcharts.noaa.gov/publications/coastpilot/index.html.

Only Print-on-Demand (POD) bound copies are available for purchase; visit nauticalcharts.noaa.gov/publications/print-agents.html#coast-pilot. The 2024 Edition cancels the preceding 2023 Edition, and incorporates all previous corrections.

Current Federal Channel conditions, shoaling, and the most recent channel surveys are available at the following Army Corps of Engineers web sites:

Buffalo: http://www.lrb.usace.armv.mil/ Detroit: http://www.lre.usace.army.mil/ Chicago: http://www.lrc.usace.army.mil/ Rock Island: http://www.mvr.usace.army.mil/ St. Paul: https://www.mvp.usace.army.mil/

USACE NOTICE TO NAVIGATION INTERESTS

LNM: 16/24

LNM: 28/12

LNM: 09/24

LNM: 03/24

GREAT LAKES - Great Lakes Water Levels See Enclosure 1

LAKE ERIE – Fairport Harbor – Chart 14829

Forecast/

LAKE ST. CLAIR - St. Clair Cut-off LB "CO" LLNR 8590

variations in the position of the shoal. Mariners are urged to use caution while transiting the area.

channel restrictions, VTS St Marys River directs no meeting or overtaking in Little Rapids Cut from Light 98 (LLNR 14100) to Mission PT

on station. All mariners are requested to use caution while transiting the area.

ST. MARYS RIVER - Lake Nicolet To Sault Ste. Marie- Chart 14884

Northeast Pierhead Light (LLNR 14205) The U. S. Army Corps of Engineers will be relocating this light to the top of their new camera tower. As soon as the position and height of the light's new location is confirmed it will be advertised in Section VIII - Light List Corrections of the LNM.

ST. MARYS RIVER - American Canal - Chart 14884

LAKE MICHIGAN - Seul Choix Point The Coast Guard has received a report of soundings less then charted depth 3.5NM east/southeast of Seul Choix Point at position 45°53'18"N,

urged to use caution while transiting the area.

Obstruction LT C (LLNR 14145).

LAKE MICHIGAN - Delay in ATON Commissioning The Coast Guard is anticipating a delay in the seasonal commissioning of the following floating aids:

Western Lake Michigan

19795 Calumet East Shoal Lighted Buoy 4 19625 Indiana Shoal Lighted Gong Buoy 4 19790 Chicago Lake Front Northeast Shoal Lighted Buoy 2 19910 Clemson Shoal Lighted Bell Buoy 4 20250 Wilmette Wreck Lighted Bell Buoy WR 2 20255 Grossepoint Outer Lighted Bell Buoy 4 20330 Waukegan Shoals Lighted Buoy 3 20595 NOAA Lighted Weather Buoy 45007 20485 Racine Reef West End Lighted Buoy 1 20610 Wind Point North Shoal Lighted Buoy 14 20630 Milwaukee South Point Lighted Bell Buoy 1 20483 Racine Reef Lighted Buoy 18 20840 Sheboygan Reef Lighted Buoy 2

Traverse Bay

18100 South Point Lighted Bell Buoy 2 18115 Grand Traverse Bay Shoal Lighted Bell Buoy 3 LNM: 32/20

The current and four week expected water level table for the Great Lakes, Connecting Channels and the St. Lawrence River, will be published in

The Coast Guard has established a virtual AIS aid to navigation at the entrance of Fairport Harbor to assist in identifying recent shoaling within the channel. The aid (MMSI: 993682815) is labeled W SHOAL 2 and identifies the encroachment of shoaling on the western side of the channel less than 18.5ft water depth. The aid is for reference only and is positioned based on most recent survey data, and does not account for periodic

The Coast Guard will be temporarily deploying a buoy of reduced size at St. Clair Cut-Off Preferred Channel Lighted Buoy "CO" (LLNR 8590) in Lake St. Clair, MI. The visual and operational radar range of the buoy will be reduced. The lighted signal range will remain unchanged. The temporary change is in response to delays in the permanent buoy's off-season refurbishment. Upon completion, the permanent buoy will be redeployed back

The U.S. Army Corps of Engineers has commissioned Little Rapids Cut Lighted Ice Buoy 98B (LLNR 14105). The buoy marks the upstream end of the ice boom in place on the eastern side of the St. Marys River. The available channel width for navigation is restricted to 385ft. Due to the

085°50'27"W. The area of reduced depth was reported on the east/west Manistique to Lansing Shoal recommended shipping route. Mariners are

https://www.lre.usace.army.mil/Missions/Great-Lakes-Information/Great-Lakes-Water-Levels/Water-Level-Forecast/Connecting-Channels-

Enclosure 1 following SECTION VIII - LIGHT LIST CORRECTIONS of the Local Notice to Mariner or by visiting the link below:

LNM: 21/23

LNM: 15/24

LNM: 46/23

LNM: 10/21

LNM: 06/24

18120 Northport Point Lighted Bell Buoy 2 18240 West Arm Lighted Bell Buoy 4 18265 West Arm Lighted Buoy 8

LAKE MICHIGAN – Muskegon Channel – Chart 14906

Mariners are urged to use caution while transiting the area.

transiting the area. LNM: 12/23

SECTION II - DISCREPANCIES This section lists all reported and corrected discrepancies related to Aids to Navigation in this edition. A discrepancy is a change in the status of an aid to navigation that differs from what is published or charted.

DISCREPANCIES	(FEDERAL AIDS)					
LLNR	Aid Name	Status	Chart No.	BNM Ref.	LNM St	LNM End
3760	Ashtabula Harbor Entrance Light 2	REDUCED INT		B235-23	46/23	
4575	Moseley Channel Range Rear Light	DAYMK MISSING		D095-23	32/23	
9710	Russell Island Lighted Buoy 29	LT EXT		D143-23	51/23	
11495	Thunder Bay Island Light	LT EXT	14860	D007-24	04/24	
13030	Munuscong Channel (Upbound) Junction Light ML	LT EXT/AIS INOP		NGL005-24	02/24	
13070	Munuscong Channel (Upbound) Lighted Buoy 9	AIS INOP			05/24	
13075	Munuscong Channel (Upbound) Buoy 10	MISSING		NGL022-24	07/24	
13125	Sailors Encampment Channel Lighted Buoy 21	AIS INOP			05/24	
13475	West Neebish Channel (Downbound) Upper Range Rear Light	DAYMK MISSING			36/23	
13645	Sawmill Point Lighted Buoy 22	AIS INOP			05/24	
13695	Moon Island Lighted Buoy 13	AIS INOP			05/24	
13955	Upper Nicolet Range Front Light	LT EXT		NGL004-24	02/24	
13960	Upper Nicolet Range Rear Light	LT EXT/DAYMK MISSING		NGL004-24	26/23	
14050	Six Mile Point Range Rear Light	DAYMK MISSING		S079-23	10/21	
14435	Birch Point Range Rear Light	DAYMK MISSING		NGL043-24	17/24	
14790	Keweenaw Waterway Light 5	STRUCT DMGD		NGL044-24	18/24	
15115	Keweenaw Upper Entrance West Breakwater Light	STRUCT DEST		S015-23	02/23	
16220	Minnesota Channel (Eastern Section) Lighted Buoy 9	MISSING/TRLB		NGL030-24	11/24	
17210	Canoe Channel Daybeacon 8	STRUCT DEST/TRUB			23/22	
19790	Chicago Lake Front Northeast Shoal Lighted Buoy 2	RAC INOP		M098-23	20/23	
19825	Calumet Harbor Lighted Buoy 7	OFF STA		M038-24	11/24	

The Coast Guard has established a pair of virtual AIS aids to navigation at the entrance of Muskegon Harbor to assist in identifying recent shoaling within the approaches. V-AIS (MMSI: 993682821) identifies the encroachment of shoaling on the northern side of the channel less than 25ft water depth. Similarly, V-AIS (MMSI: 993682842) identifies shoaling on the south side of the channel less than 25ft. The aids are for reference only and are positioned based on most recent survey data and do not account for periodic variations in the position of the shoaling.

LAKE SUPERIOR – Keweenaw – Chart 14972 Keweenaw Upper Entrance West Breakwater Light (LLNR 15115) was reported damaged and swept from its location on the breakwall. The

approximately 20' metal tower is submerged in vicinity of the breakwater at an unknown position. All mariners are urged to use caution when

LNM: 17/24

LNM: 24/23

20315	Waukegan Harbor Light	SS INOP	14901	M057-24	16/24
21610	Minneapolis Shoal Light	LT EXT	14902	M026-24	08/24
22180	Green Bay Harbor Entrance Channel Range Front Light	DAYMK DMGD		M327-22	24/21
22185	Green Bay Harbor Entrance Channel Range Rear Light	Daymk Missing		M157-23	44/20

DISCREPANCIES (FEDERAL AIDS) CORRECTED

LLNR	Aid Name	Status	Chart No.	BNM Ref.	LNM St	LNM End
45	St. Lawrence Seaway Lighted Buoy 6A	WATCHING PROPERLY			16/24	18/24
490	St. Lawrence Seaway Lighted Buoy 77	WATCHING PROPERLY			14/24	18/24
835	St. Lawrence Seaway Lighted Buoy 122	WATCHING PROPERLY			15/24	18/24
960	St. Lawrence Seaway Lighted Buoy 131B	WATCHING PROPERLY			15/24	18/24
1170	St. Lawrence Seaway Lighted Buoy 153	WATCHING PROPERLY			16/24	18/24
1200	St. Lawrence Seaway Lighted Buoy 162	WATCHING PROPERLY			17/24	18/24
1400	Point Vivian Leading Light	WATCHING PROPERLY			16/24	18/24
2337	Genesee River Lighted Buoy WR2	WATCHING PROPERLY			17/24	18/24
8410	Peche Island Range Rear Light	RELIGHTED			17/24	18/24
12510	Cedarville West Channel Lighted Buoy 31	RESET ON STATION			18/24	18/24
18525	Big Sable Light	WATCHING PROPERLY			18/24	18/24
21890	Chambers Islands North Shoal Lighted Bell Buoy 1	WATCHING PROPERLY			17/24	18/24

DISCREPANCIES (PRIVATE AIDS)

LLNR	Aid Name	Status	Chart No. BNM Ref.	LNM St LNM End
4960	Sandusky Yacht Club Light 1	LT EXT	D026-24	18/24
4965	Sandusky Yacht Club Light 2	LT EXT	D027-24	18/24
11388.1	East Alpena Channel Buoy 2	MISSING/TRUB		17/24
20305	Waukegan South Harbor Marina Light 2	LT EXT		18/24

DISCREPANCIES (PRIVATE AIDS) CORRECTED

LLNR	Aid Name	Status	Chart No	. BNM Ref.	LNM St	LNM End
5860	Port Clinton Intake Crib Lighted Buoy	RESET ON STATION			18/24	18/24
PLATFORM DIS	CREPANCIES					
Name	Status		Position	BNM Ref.	LNM St	LNM End
None						
PLATFORM DIS	CREPANCIES CORRECTED					
Name	Status		Position	BNM Ref.	LNM St	LNM End

None

SECTION III - TEMPORARY CHANGES and TEMPORARY CHANGES CORRECTED

This section contains temporary changes and corrections to Aids to Navigation for this edition. When charted aids are temporarily relocated for dredging, testing, evaluation, or marking an obstruction, a temporary correction shall be listed in Section IV giving the new position.

TEMPORARY CHANGES

LLNR	Aid Name	Status	Chart No. BNM Re	f. LNM St LNM End
2105	Oswego Harbor West Channel Light 2	TRLB	14786	17/19
2855	Black Rock Canal Light 15	DISCONTINUED		12/24

8240	William Livingstone Memorial Light	Reduced Intensity			33/21	
9690	Grande Pointe Light 23	TRLT			47/20	
14540	Little Lake Harbor Light 2	DISCONTINUED FOR DREDGING	14961		47/22	
15220	Ontonagon Harbor East Breakwater Light	DISCONTINUED			02/22	
16963	Driftwood Point Light	DISCONTINUED			45/20	
EMPORARY CHAN	GES CORRECTED					
LLNR	Aid Name	Status	Chart No.	BNM Ref.	LNM St	LNM End
one						
ATFORM TEMPOR	RARY CHANGES					
Name	Status		Position	BNM Ref.	LNM St	LNM End
one						
Name	Status		Position	BNM Ref.	LNM St	LNM End
one						
his section contains	SECTION IV - (ion contains corrections to federally and private corrective actions affecting chart(s). Correction to decide which chart(s) are to be corrected. Th	is appear numerically by c	igation, as well as No	rtain to that cha	art only. chart correc	tion.
his section contains is up to the mariner hart Chart umber Edition 2327 91st Ed. hart Title: NY-NJ-NE Main Panel 224	ion contains corrections to federally and private corrective actions affecting chart(s). Correctior to decide which chart(s) are to be corrected. Th Edition Last Local Notice Horizonta Date to Mariners Datum R I I I 19-APR-97 Last LNM: 26/97 NAD 83 W YORK HARBOR - RARITAN RIVER 45 NEW YORK HARBOR	ely maintained Aids to Navins appear numerically by content following example explain a Source of leference Correction	igation, as well as No hart number, and pe ains individual eleme Current Local Notice to Marine . I 27/97	ertain to that cha nts of a typical ers	art only. chart correc	tion.
his section contains is up to the mariner hart Chart umber Edition I I 2327 91st Ed. hart Title: NY-NJ-NE Main Panel 224 emp) ADD N/	ion contains corrections to federally and private corrective actions affecting chart(s). Correctior to decide which chart(s) are to be corrected. Th Edition Last Local Notice Horizonta Date to Mariners Datum R I I I 19-APR-97 Last LNM: 26/97 NAD 83 W YORK HARBOR - RARITAN RIVER	ely maintained Aids to Navins appear numerically by content following example explain a Source of leference Correction	igation, as well as No hart number, and pe ains individual eleme Current Local Notice to Marine . I	ertain to that cha nts of a typical ers	art only. chart correc	tion.
is section contains s up to the mariner imber Edition I I I 327 91st Ed. art Title: NY-NJ-NE Main Panel 22 emp) ADD N/ . I Gree Corrective Action emp) indicates that earings of light sector	ion contains corrections to federally and private corrective actions affecting chart(s). Correctior to decide which chart(s) are to be corrected. Th Edition Last Local Notice Horizonta Date to Mariners Datum R I I I 19-APR-97 Last LNM: 26/97 NAD 83 W YORK HARBOR - RARITAN RIVER 45 NEW YORK HARBOR ATIONAL DOCK CHANNEL BUOY 3 en can I Object of Corrective Action the chart correction action is temporary in nature or are toward the light from seaward. The nor	ely maintained Aids to Nav a appear numerically by c the following example explain al Source of deference Correction CGD01 at 40-41-09 Position re. Courses and bearings inal range of lights is expr	igation, as well as No hart number, and pe ains individual eleme Current Local Notice to Marine 1 27/97 0.001N 074-02-48.0 are given in degrees	ertain to that cha nts of a typical ers 001W s clockwise fron	n 000 true.	noted.
his section contains is up to the mariner hart Chart umber Edition I I 2327 91st Ed. hart Title: NY-NJ-NE Main Panel 22/ femp) ADD N/ . I Gree Corrective Action femp) indicates that earings of light sector	ion contains corrections to federally and private corrective actions affecting chart(s). Correctior to decide which chart(s) are to be corrected. Th Edition Last Local Notice Horizonta Date to Mariners Datum R I I I 19-APR-97 Last LNM: 26/97 NAD 83 W YORK HARBOR - RARITAN RIVER 45 NEW YORK HARBOR ATIONAL DOCK CHANNEL BUOY 3 en can I Object of Corrective Action the chart correction action is temporary in natuons are toward the light from seaward. The norm and Ed. 01-MAY-20 Last LNM: 48/19	ely maintained Aids to Nav a appear numerically by c the following example explain al Source of deference Correction CGD01 at 40-41-09 Position re. Courses and bearings inal range of lights is expr	igation, as well as No hart number, and pe ains individual eleme Current Local Notice to Marine 1 27/97 0.001N 074-02-48.0 are given in degrees	ertain to that cha nts of a typical ers 001W s clockwise fron	n 000 true.	
his section contains is up to the mariner hart Chart umber Edition I I 2327 91st Ed. hart Title: NY-NJ-NE Main Panel 224 emp) ADD N/ . I Gree Corrective Action emp) indicates that earings of light sector 1820 221 Chart Title: Lake Erin	ion contains corrections to federally and private corrective actions affecting chart(s). Correctior to decide which chart(s) are to be corrected. Th Edition Last Local Notice Horizonta Date to Mariners Datum R I I I 19-APR-97 Last LNM: 26/97 NAD 83 W YORK HARBOR - RARITAN RIVER 45 NEW YORK HARBOR ATIONAL DOCK CHANNEL BUOY 3 en can I Object of Corrective Action the chart correction action is temporary in natuons are toward the light from seaward. The norm and Ed. 01-MAY-20 Last LNM: 48/19	ely maintained Aids to Nav a appear numerically by c the following example explain al Source of deference Correction CGD01 at 40-41-09 Position re. Courses and bearings inal range of lights is expr	igation, as well as No hart number, and pe ains individual eleme Current Local Notice to Marine 1 27/97 0.001N 074-02-48.0 are given in degrees essed in nautical mil	ertain to that cha nts of a typical ers 001W s clockwise fron	n 000 true.	noted.
is section contains s up to the mariner amber Edition I I 327 91st Ed. hart Title: NY-NJ-NE Main Panel 22/ emp) ADD N/ . I Gree Corrective Action emp) indicates that <u>sarings of light secto</u> 820 22/ Chart Title: Lake Erio	ion contains corrections to federally and private corrective actions affecting chart(s). Correctior to decide which chart(s) are to be corrected. Th Edition Last Local Notice Horizonta Date to Mariners Datum R I I I 19-APR-97 Last LNM: 26/97 NAD 83 W YORK HARBOR - RARITAN RIVER 45 NEW YORK HARBOR ARITAN RIVER 45 NEW YORK HARBOR ATIONAL DOCK CHANNEL BUOY 3 en can I Object of Corrective Action the chart correction action is temporary in natu ors are toward the light from seaward. The norm and Ed. 01-MAY-20 Last LNM: 48/19	ely maintained Aids to Nav a appear numerically by c the following example explain al Source of deference Correction CGD01 at 40-41-09 Position re. Courses and bearings inal range of lights is expr	igation, as well as No hart number, and pe ains individual eleme Current Local Notice to Marine 1 27/97 0.001N 074-02-48.0 are given in degrees	ertain to that cha nts of a typical ers 001W s clockwise fron les (NM) unless	n 000 true. s otherwise i	noted.
is section contains s up to the mariner imber Edition I . I . 327 91st Ed. art Title: NY-NJ-NE Main Panel 224 emp) ADD N/ . I . Gree Corrective Action emp) indicates that tarings of light sector 820 221 Chart Title: Lake Eric Main Panel ADD 961 131	ion contains corrections to federally and private corrective actions affecting chart(s). Correction to decide which chart(s) are to be corrected. Th Edition Last Local Notice Horizonta Date to Mariners Datum R I I I 19-APR-97 Last LNM: 26/97 NAD 83 W YORK HARBOR - RARITAN RIVER 45 NEW YORK HARBOR - ARRITAN RIVER 46 NOT HARBOR - ARRITAN RIVER 47 NOAL DOCK CHANNEL BUOY 3 en can I Object of Corrective Action the chart correction action is temporary in natu ors are toward the light from seaward. The nom nd Ed. 01-MAY-20 Last LNM: 48/19 e 1134 LAKE ERIE Page/Side: - Canada Weather Spar Buoy 957 (C) Yellow FI Y 4s th Ed. 01-FEB-16 Last LNM: 36/19 perior (Mercator Projection)	ely maintained Aids to Navis appear numerically by che following example explained at a source of Correction I	igation, as well as No hart number, and pe ains individual eleme Current Local Notice to Marine 1 27/97 0.001N 074-02-48.0 are given in degrees essed in nautical mil CGD09	ertain to that cha nts of a typical ers 001W s clockwise fron les (NM) unless	n 000 true. s otherwise i	noted. 18/24
is section contains s up to the mariner mart Chart imber Edition I . I . 327 91st Ed. art Title: NY-NJ-NE Main Panel 224 emp) ADD N/ . I . Gree Corrective Action emp) indicates that earings of light sector 820 221 Chart Title: Lake Erin Main Panel ADD 961 131 Chart Title: Lake Sup Main Panel	ion contains corrections to federally and private corrective actions affecting chart(s). Correction to decide which chart(s) are to be corrected. The Edition Last Local Notice Horizonta Date to Mariners Datum R I I I 19-APR-97 Last LNM: 26/97 NAD 83 W YORK HARBOR - RARITAN RIVER 45 NEW YORK HARBOR - RARITAN RIVER 45 NEW YORK HARBOR - ARAITAN RIVER 46 NOT CORRECTION - ARAITAN RIVER 47 NOR HARBOR - ARAITAN RIVER 48 NEW YORK HARBOR - ARAITAN RIVER 49 NOR HARBOR - ARAITAN RIVER 49 NOR HARBOR - ARAITAN RIVER 40 NOR HARBOR - ARA	Aly maintained Aids to Naviss appear numerically by conservations appear numerically by conservations and source of Correction Source of Correction Source of Correction Source of Correction Source of Correction Source of Correction Source of Source of Source of Source of Source of Correction Source of Source of Source of Source of Correction Source of Source of Source of Source of Source of Source of Correction Source of S	igation, as well as No hart number, and pe ains individual eleme Current Local Notice to Marine . 1 27/97 0.001N 074-02-48.0 are given in degrees ressed in nautical mil CGD09 at 41-41-41.3	ertain to that cha nts of a typical ers 001W s clockwise fron les (NM) unless 340N	n 000 true. s otherwise i 081-4	noted. 18/24 5-07.870W 18/24
is section contains s up to the mariner ant Chart umber Edition I . I . 327 91st Ed. art Title: NY-NJ-NE Main Panel 224 emp) ADD N/ . I . Gree Corrective Action emp) indicates that earings of light sector 820 229 Chart Title: Lake Erin Main Panel ADD 961 131 Chart Title: Lake Su	ion contains corrections to federally and private corrective actions affecting chart(s). Correction to decide which chart(s) are to be corrected. Th Edition Last Local Notice Horizonta Date to Mariners Datum R I I I 19-APR-97 Last LNM: 26/97 NAD 83 W YORK HARBOR - RARITAN RIVER 45 NEW YORK HARBOR - ARRITAN RIVER 46 NOT HARBOR - ARRITAN RIVER 47 NOAL DOCK CHANNEL BUOY 3 en can I Object of Corrective Action the chart correction action is temporary in natu ors are toward the light from seaward. The nom nd Ed. 01-MAY-20 Last LNM: 48/19 e 1134 LAKE ERIE Page/Side: - Canada Weather Spar Buoy 957 (C) Yellow FI Y 4s th Ed. 01-FEB-16 Last LNM: 36/19 perior (Mercator Projection)	Aly maintained Aids to Naviss appear numerically by conservations appear numerically by conservations and source of Correction Source of Correction Source of Correction Source of Correction Source of Correction Source of Correction Source of Source of Source of Source of Source of Correction Source of Source of Source of Source of Correction Source of Source of Source of Source of Source of Source of Correction Source of S	igation, as well as No hart number, and pe ains individual eleme Current Local Notice to Marine . 1 27/97 0.001N 074-02-48.0 are given in degrees ressed in nautical mil CGD09 at 41-41-41.3	ertain to that cha nts of a typical ers 001W s clockwise fron les (NM) unless 340N	n 000 true. s otherwise i 081-4	noted. 18/24 5-07.870W
is section contains s up to the mariner ant Chart umber Edition I . I . 327 91st Ed. hart Title: NY-NJ-NE Main Panel 224 emp) ADD N/ . I . Gree Corrective Action emp) indicates that earings of light sector 820 221 Chart Title: Lake Erin Main Panel ADD 961 131 Chart Title: Lake Suj Main Panel	ion contains corrections to federally and private corrective actions affecting chart(s). Correction to decide which chart(s) are to be corrected. The Edition Last Local Notice Horizonta Date to Mariners Datum R I I I 19-APR-97 Last LNM: 26/97 NAD 83 W YORK HARBOR - RARITAN RIVER 45 NEW YORK HARBOR A ATIONAL DOCK CHANNEL BUOY 3 en can I Object of Corrective Action the chart correction action is temporary in natuues are toward the light from seaward. The nom and Ed. 01-MAY-20 Last LNM: 48/19 e 1134 LAKE ERIE Page/Side: - Canada Weather Spar Buoy 957 (C) Yellow FI Y 4s th Ed. 01-FEB-16 Last LNM: 36/19 perior (Mercator Projection) 1499 LAKE SUPERIOR. Page/Side: A NOAA Wisconsin Shipwreck Continential NM	Aly maintained Aids to Navis appear numerically by che following example explained all Source of Correction I	igation, as well as N4 hart number, and pe ains individual eleme Current Local Notice to Marine . 1 27/97 0.001N 074-02-48.0 are given in degrees ressed in nautical mil CGD09 at 41-41-41.3 CGD09 d at 44-13-55.5	ertain to that cha nts of a typical ers 001W s clockwise from les (NM) unless 340N	n 000 true. s otherwise 1 081-4:	noted. 18/24 5-07.870W 18/24
is section contains s up to the mariner ant Chart umber Edition 1 . I . 327 91st Ed. hart Title: NY-NJ-NE Main Panel 224 emp) ADD N/ . I . Gree Corrective Action emp) indicates that <u>aarings of light secto</u> 820 221 Chart Title: Lake Eri- Main Panel ADD 961 131 Chart Title: Lake Sup Main Panel ADD	ion contains corrections to federally and private corrective actions affecting chart(s). Correction to decide which chart(s) are to be corrected. Th Edition Last Local Notice Horizonta Date to Mariners Datum R I I I 19-APR-97 Last LNM: 26/97 NAD 83 W YORK HARBOR - RARITAN RIVER 45 NEW YORK HARBOR ATIONAL DOCK CHANNEL BUOY 3 en can I Object of Corrective Action the chart correction action is temporary in natu ors are toward the light from seaward. The nom and Ed. 01-MAY-20 Last LNM: 48/19 e 1134 LAKE ERIE Page/Side: - Canada Weather Spar Buoy 957 (C) Yellow FI Y 4s th Ed. 01-FEB-16 Last LNM: 36/19 perior (Mercator Projection) 1499 LAKE SUPERIOR. Page/Side: A NOAA Wisconsin Shipwreck Continential NN Buoy 1	ely maintained Aids to Naviss appear numerically by che following example explained at a source of Correction al Source of Correction al Source of Correction . . <	igation, as well as N4 hart number, and pe ains individual eleme Current Local Notice to Marine . 1 27/97 0.001N 074-02-48.0 are given in degrees ressed in nautical mil CGD09 at 41-41-41.3 CGD09 d at 44-13-55.9 CGD09 oy 3 at 44-11-31.4 CGD09	ertain to that cha nts of a typical ers 001W s clockwise from les (NM) unless 340N 920N	n 000 true. s otherwise i 081-49 087-30 087-30	noted. 18/24 5-07.870W 18/24

Approved Project(s) None

Advance Notice(s)

83A / 157.175MHz.

LAKE ERIE – Detroit – CHART 14854

ST CLAIR RIVER - St Clair Flats Canal

LAKE MICHIGAN - Frankfort Harbor

display the text "DANGER ROCKS" across the buoy.

- Frankfort Harbor Buoy 1 (LLNR 18396), 44-37-47.477N, 086-14.28.844W Frankfort Harbor Buoy 2 (LLNR 18397), 44-37-44.991N, 086-14.28.777W
Frankfort Harbor Buoy 3 (LLNR 18398), 44-37-48.323N, 086-14-24.383W

- Frankfort Harbor Buoy 4 (LLNR 18399), 44-37-45.055N, 086-14-24.677W The lateral buoys will serve as gated pairs to assist mariners in navigating the inner harbor during periods of increased seasonal vessel traffic. The

buoys will be seasonal in operation and will be deployed from the 14 of May to the 14 of October annually. Mariners are urged to utilize the channel for transiting and avoid anchoring or obstructing the navigational channel.

The Coast Guard will be permanently disestablishing the RACON signal on Chicago Lake Front Northeast Shoal Lighted Buoy 2 (LLNR 19790). The RACON signal has been permanently replaced by S-AIS (MMSI: 993672228). The physical and lighting characteristics of the buoy will remain unchanged.

The Coast Guard is permanently disestablishing of the following floating aids to navigation in the Ashland Harbor Western Channel in Ashland, WI.

Ashland Harbor Lighted Buoy 1 (LLNR 15355) Ashland Harbor Buoy 2 (LLNR 15360) Ashland Harbor Buoy 3 (LLNR 15365) Ashland Harbor Lighted Buoy 4 (LLNR 15370) Ashland Harbor Buoy 5 (LLNR 15375)

the partially submerged earthen dike along the southeast edge of the channel. The lighted buoys will be evenly spaced along the dike, extending from the lower point of Seaway Island to the St. Clair Flats Danger Light (LLNR 9575). The buoy characteristics will be white and orange in color and

LNM: 50/23

Ref. LNM

Project Date

The Coast Guard is permanently changing the seasonal operation dates of Cheboygan River Entrance Lighted Buoy 2 (LLNR 11780) to unlighted from Nov 15th to May 1st. The change is in response to the recent installation of a year-round buoy hull and a shift in servicing unit capabilities.

LNM: 46/23

LNM: 15/24

LNM: 09/24

LNM: 46/23

ADD NOAA Wisconsin Shipwreck Major Anderson NMS Shallow Water at 44-10-55.680N 087-30-58.680W Unlighted Buoy 4 CGD09 ADD NOAA Wisconsin Shipwreck Pathfinder NMS Shallow Water Unlighted at 44-14-43.980N 087-30-41.260W Buoy CGD09 NOAA Wisconsin Shipwreck Tubal Cain NMS Shallow Water Unlighted 087-32-30.300W ADD at 44-09-20.990N Buov 5

SECTION V - ADVANCE NOTICES

This section contains advance notice of approved projects, changes to aids to navigation, or upcoming temporary changes such as dredging, etc. Mariners are advised to use caution while transiting these areas.

SUMMARY OF ADVANCED APPROVED PROJECTS

The Coast Guard will be changing the operation of the sound signal on Detroit River Light (LLNR 6885) from operating continuously, to Mariner Radio Activated Sound Signal (MRASS) year-round. The sound signal would be activated by keying the microphone five or more times on VHF FM channel

The Coast Guard is permanently establishing three danger buoys within the St. Clair Flats Canal, in the St. Clair River, to assist mariners in marking

STRAITS OF MACKINAC - Cheboygan River

The Coast Guard will be establishing the following floating aids to navigation in the inner harbor of Frankfort, MI.

LAKE MICHIGAN - Chicago

LAKE SUPERIOR - Ashland Harbor

LNM: 02/24

Proposed Project(s)

operational.

Proposed Change Notice(s)

None

SECTION VI - PROPOSED CHANGES

Periodically, the Coast Guard evaluates its system of aids to navigation to determine whether the conditions for which the aids to navigation were established have changed. When changes occur, the feasibility of improving, relocating, replacing, or discontinuing aids are considered. This section contains notice(s) of non-approved, proposed projects open for comment. SPECIAL NOTE: Mariners are requested to respond in writing to the District office unless otherwise noted (see banner page for address).

PROPOSED WATERWAY PROJECTS OPEN FOR PUBLIC COMMENT

The Coast Guard is considering the permanent disestablishment of Black Rock Canal Light 15 (LLNR 2855) in Buffalo, NY. The light is currently not

Closing

LAKE ERIE - Willis Crib - Erie PA The Coast Guard is considering the permanent disestablishment of Willis Crib Isolated Danger Buoy "DW" (LLNR 3492) in Erie, PA. The operation of Willis Crib Dock Light (LLNR 3490) will not change. LNM: 11/24 ST. MARYS RIVER - Lime Island The Coast Guard is evaluating the reestablishment of the physical Lime Island Traffic Lighted Buoy (LLNR 12915) in the St. Marys River, MI. The physical aid was previously replaced by a V-AIS buoy. The lighted buoy would be seasonal in operation and not replaced by a winter mark. Mariners are encouraged to provide feedback to the Ninth District Aids to Navigation Office regarding the possible redeployment of the lighted buoy, as well as the function of the current V-AIS buoy. The Coast Guard is evaluating the reestablishment of the physical Duluth Harbor Basin Traffic Lighted Buoy (LLNR 15870) in Duluth Harbor, MN. The physical aid was previously replaced by a V-AIS buoy. The lighted buoy would be seasonal in operation and not replaced by a winter mark. Mariners are encouraged to provide feedback to the Physical Duluth Harbor Basin Traffic Lighted Buoy (LLNR 15870) in Duluth Harbor, MN. The physical aid was previously replaced by a V-AIS buoy. The lighted buoy would be seasonal in operation and not replaced by a winter mark. Mariners are encouraged to provide feedback to the Ninth District Aids to Navigation Office regarding the possible redeployment of the lighted buoy, as well as the function of the current V-AIS buoy. The lighted buoy would be seasonal in operation and not replaced by a winter mark. Mariners are encouraged to provide feedback to the Ninth District Aids to Navigation Office regarding the possible redeployment of the lighted buoy, as well as the function of the current V-AIS buoy.

For any comments or questions on these proposed changes please contact: The Ninth District Aids to Navigation manager at Brian.D.Hawkins2@uscg.mil or call (206) 815-0913.

LAKE ERIE - Black Rock Canal - Buffalo NY

SECTION VII - GENERAL

This section contains information of general concern to the Mariners. Mariners are advised to use caution while transiting these areas.

Waterways Analysis and Management System

The Ninth Coast Guard District will be reviewing the following waterways thoughout the Great Lakes Region. The study focuses primarily on aids to navigation in the waterway. Public comments are an important tool in this process so that we can provide the adequate markings and the right mix of signals to a waterway for safe navigation. Comments on the below listed waterways can be sent to Brian.D.Hawkins2@uscg.mil or by calling (206) 815-0913. You may also complete the survey attached to the Local Notice to Mariner and either email it or mail it to: Commander (dpw), Ninth Coast Guard District, 1240 East Ninth St., Cleveland, Ohio 44199.

The following waterways will be evaluated for the duration of calendar year 2024 and will be accepting comment until 31Dec2024:

Sackets Harbor (LLNR 1755-2024.9) Buffalo Harbor/Black Rock Canal (LLNR 2665-3360) Dunkirk Harbor (LLNR 3365-3492) Erie Harbor (LLNR 3495-3696) Conneaut Harbor (LLNR 3700-3735) Ashtabula Harbor (LLNR 3740-3830) Fairport Harbor (LLNR 3835-3955)

GREAT LAKES - Marine Events

LNM: 14/24

Docket No.

LNM: 11/24

Ref. LNM

LNM: 30/13

LNM: 11/24

Marine events such as races, parades, regattas, and fireworks displays are frequently held in the Great Lakes region. Advance information on specific events is contained in enclosure (2) of this publication. The public is reminded to listen to the local broadcast notice to mariners for the most up-to-date information on a marine event. Mariners are advised that some events may require temporary aids to navigation that are not displayed on a chart or in the Light List, and that they should exercise additional caution while operating in the vicinity of a scheduled marine event.

LAKE ONTARIO - Little Sodus Bay - Chart 14800 There is an uncharted breakwall along the shore extending from the west side of Little Sodus Bay entrance to the boat ramp of West Barrier Bar County Park. The breakwall is unmarked and unlit. Visibility of the breakwall may be impacted due to high water. All mariners are requested to transit the area with caution.

LAKE ONTARIO - Crescent Beach Breakwater A series of breakwater barriers are being constructed in Lake Ontario near Crescent Beach, to the east of Sodus Point, NY. Work will be conducted from 01 April 2024, to 30 November 2024 between the hours of 0500 to 2000. Hours are dependent on weather conditions. Construction vessels can be hailed on VHF Channel 16. Inquiries related to the project can be directed to Mr. Glenn Roet at (315) 575-6091. All mariners are advised to stay clear of workboats, barges, floating or submerged equipment in the operational work area between floating navigation buoys detailed below and the shoreline.

1 N43°16'21.77817" W76°57'52.20335' 2 N43°16'20.93870" W76°57'46.38712" 3 N43°16'20.17974" W76°57'41.15137" 4 N43°16'19.26083" W76°57'36.11887" 5 N43°16'17.99008" W76°57'30.33037" 6 N43°16'16.95743" W76°57'25.59050" 11 N43°16'26.91154" W76°56'44.64137" 12 N43°16'29.34557" W76°56'39.60362" 13 N43°16'31.87966" W76°56'34.99165" 14 N43°16'33.90231" W76°56'31.32131"

LAKE ERIE - OH - Ashtabula Harbor - Chart 14836 A submerged breakwater was constructed in Ashtabula harbor. It is connected to the existing East Breakwater. The submerged breakwater is connected to the East Breakwater at the first angle point of the East Breakwater, as entering the harbor, from the lake. All elevations referenced are referred to Low Water Datum (LWD), IGLD 1985.

The center line of the submerged breakwater approximately follows the same azimuth as the first segment of the East Breakwater, in a south easterly direction, for approximately 1000', then slightly bends to the east for another two segments, for approximately 500'.

The first 1000' (Area "A") has a crest design height of -2.0' with a crest width of 9', and a footprint of approximately 150', with the next 100' transitioning to the dimensions in the next item.

The final 400 (Area "B") has a crest height of -5.0', with a crest width of 9', and a footprint of approximately 50'. The coordinates, in decimal degrees, are as follows: 1. 41.918447801N 80.790362308W

2. 41.916367139N 80.788014301W

3. 41.916189406N 80.787730327W

4. 41.916026216N 80.787424318W

5. 41.915640784N 80.786454826W

6. 41.916242815N 80.783904852W

All mariners are requested to transit the area with caution.

LAKE ERIE – Cleveland Harbor – Chart 14839 Submerged obstructions were reported and confirmed in location 41° 29.380' N, 081° 41.906' W (NAD83) on the Cuyahoga river's left descending bank just east of the Columbus Road Bridge. The USACE completed a hydrological survey on 07 December 2023, which identified four obstructions on the river's bottom believed to be sections of steel corrugated bulkhead originating from a nearby retaining wall. The failed sections settled at the bottom of the river approximately 20 feet into the navigational channel and were measured to be between 18-21 feet from the water's surface. Marines may contact the Sector Eastern Great Lakes Command Center with any questions by phone at 716-843-9596. The most current USACE Hydrographic Survey data can be found on their website here: Buffalo District Maps and Charts (army mil). All mariners are requested to transit the area with extreme caution.

LAKE ERIE – Cleveland Harbor From 6 May 2024 to 18 July 2024 Ryba Marine Construction Co will be conducting dredging in Cleveland OH. Hours of operation are 24 hours a day 7 days a week. Tug Kathy Lynn can be contacted on VHF channels 13 and 16. All mariners are requested to transit the area with caution.

LAKE ERIE- Rocky River Shoaling has been reported at the mouth of the Rocky River and throughout its entirety, exceeding 5 feet above low water datum inside the main channel. Of major note, the turning basin located at the mouth of the river on the west bank measures in areas at less than one foot. The latest U.S. Army Corps of Engineers hydrological survey can be found online via links above. All mariners are requested to transit the area with caution.

LNM: 24/13

LNM: 19/23

LNM: 14/24

LNM: 17/23

LNM: 51/23

LNM: 18/24

GREAT LAKES - Marine Events

2. Walbridge Park Boat launch.

area with caution.

DETROIT RIVER - Rouge River

DETROIT RIVER – Belle Isle Intake

operation are from 0600 to 1900 7 days a week. Vessels can be contacted on VHF channels 16 and 79. All mariners are requested to transit the area with caution.

LAKE HURON - Port Austin

ST. MARYS RIVER – Neebish Channel From 01 May 2024 to 01 Sep 2024 Roen Salvage Company will be conducting maintenance dredging in the Middle Neebish and West Neebish channels. Hours of operation are 24 hours a day 7 days a week. Tug David R Schanock can be contacted on VHF channels 7, 12 and 16. All mariners

and 18. All mariners are requested to transit the area with caution.

STRAITS OF MACKINAC From 01 May 2024 to 01 October 2024 Kokosing Industrial Inc will be conducting stone laying over exposed sections of the new American

transit the area with caution.

transit the area with caution.

maintain 500 yards away from survey vessels and to

are requested to transit the area with caution.

STRAITS OF MACKINAC – Point LaBarbe to McGulpin Point

STRAITS OF MACKINAC – Point LaBarbe to McGulpin Point From 29 May 2024 to 31 July 2024 Enbridge/Tetra Tech will be conducting underwater survey of Enbridge line 5 pipelines. Hours of operation are from 0600 to 1800 7 days a week. M/V Ugle Duckling can be contacted on VHF channels 13 and 16. The underwater survey effort will be conducted with a hybrid autonomous and remotely underwater vehicles (HAUV/ROV) with these vehicles supported from the vessel(s) noted above. All vessels

are requested to remain 1500' (500-yard safety zone) away from the survey vessel.

LAKE MICHIGAN - New Buffalo Harbor - Chart 14905 Shoaling has been reported near the middle of the channel immediately inside the break wall in New Buffalo Harbor, MI. The actual water depth is

LAKE MICHIGAN - Charlevoix From 10 Apr 2024 to 15 May 2024 Great Lakes Dock and Material will be conducting maintenance dredging in the Charlevoix Harbor. Hours of

Michigan at (414) 747-7182 or VHF channel 16.

operation are 24 hours a day 7 days a week. Dredge Justin Avery and Tug Defiance can be contacted on VHF channels 16 and 18. All mariners are requested to transit the area with caution.

Boaters entering the river should fallow alternate routes marked by temporary buoys. For more information, please visit:

LNM: 08/24

LNM: 08/24

LNM: 14/24

LNM: 17/24

LNM: 14/24

LNM: 18/24

LNM: 18/24

LNM: 08/24

LNM: 16/24

LNM: 15/22

LNM: 15/24

LAKE ERIE – Maumee River

From 08 Jan 2024 to 31 Oct 2025 Mark Haynes Construction will be conducting island restoration of the Clark and Delaware/Horseshoe islands on

1. Immediately downstream of the Maumee River Yacht Club.

between the shore and islands that block the side channel at the following locations.

https://www.toledoport.org/projects/clark-and-delawarehorseshoe-islands-restoration-projects/

the Maumee River near river mile 9. Hours of operation are from 0700 to 1700 Monday to Thursday. Two temporary causeways are constructed

From 15 Apr 2024 to 15 Oct 2024 Dean Marine and Excavating will conducting shoreline rehabilitation near the intake point Belle Isle. Hours of operation are from 0600 to 1900 7 days a week. Vessels can be contacted on VHF channels 16 and 79. All mariners are requested to transit the

From 24 Apr 2024 to 15 Sep 2024 Great Lakes Dock and Materials will be conducting mechanical dredging and capping in the Lower Rouge River. Hours of operation 12 Hours a day Monday thru Saturday. Barge Jacqueln, Tug Duluth and Tug Tracy Lynn can be contacted on VHF channels 16

From 2 Apr 2024 to 1 July 2024 Dean Marine and Excavating will be conducting breakwater extension and dredging in Port Austin. Hours of

Transmission Company 138V submarine power cables installed in 2021. Hours of operation are 24 hours a day 7 days a week. Tugs Nancy Anne, Champion, General, WM. Boyd, Shirley Ann and crew boat Timmy V can be contacted on VHF channels 13 and 16. All mariners are requested to

From 01 Apr 2024 to 15 May 2024 Kokosing Industrial Inc will be conducting ROV inspection of the new American Transmission Company 138V submarine power cables installed in 2021. Hours of operation are 24 hours a day 7 days a week. Tugs Nancy Anne, Champion, General, WM Boyed and Shirly Ann can be contacted on VHF channels 13 and 16. All mariners are requested to maintain 500 yards away from survey vessels and to

currently significantly below the charted depth. Mariners are urged to use caution when transiting the area. For further details, contact Sector Lake

Shoaling has been reported near Pigeon Lake at the Port Sheldon entrance. The actual water depth is currently significantly below the charted depth. Mariners are urged to use caution when transiting the area. For further details, contact Sector Lake Michigan at (414) 747-7182 or VHF channel 16.

Shoaling has been reported in Lake Manistee in position 44-15.41N, 086-18.76W. All mariners are requested to transit the area with caution. For further details, contact Sector Lake Michigan at (414) 747-7182 or VHF channel 16. LNM: 15/24

LAKE MICHIGAN - Holland Outer Channel From 5 April 2024 to 01 May 2024 The King Company will be conducting hydraulic dredging in the Holland outer channel. Hours of operation are 24 hours a day 7 days a week. Dredge Buxton II can be contacted on VHF channels 16, 18, and 73. Submerged pipe laying on the lake floor marked by orange round buoys every 500 feet. (2) white buoys will be seen North and South of the dredge. The white buoys indicate winch anchor locations. Disposal area starts South of the breakwater 5,700' and goes 4,500' Northward. Placement will be between the 8' - 12' contour. Main contact will be the Superintendent Joseph Martin. Cell# listed below. During rough seas our pipe pontoon will be floating outside of the channel. It is bright yellow, 25'x8'x6' and has (2) flashing lights on each end that come on at night. Another pipe pontoon that is bright yellow (25'x8'x6') and has (2) flashing lights on each end will be in the disposal area.

The Coast Guard has received reports that the depths at the entrance to Muskegon Lake are less than the charted depths. All mariners are requested to transit the area with caution.

From 04 March 2024 to 01 May 2024 the King Company Inc will be conducting hydraulic dredging in the Muskegon outer channel. Hours of operation are 24 hours a day 7 days a week. Dredge Barry J can be contacted on VHF channels 16, 18 and 73. Dredge pipe will be lying on the lake floor, marked by orange round buoys every 500 feet. (2) white buoys will be seen North and South of the dredge. The white buoys indicate winch anchor locations. The disposal area starts south of the pier 2,800' and runs for an additional 3,000'. The primary contact will be the Superintendent Robert Lister. His cell number is listed below. During rough seas, our pipe pontoon will be floating outside of the channel. It is bright yellow, 25'x8'x6' and has (2) flashing lights on each end that come on at night.

Whoazone has established a waterborne obstacle course at the Whihala Beach that will be in operation from 10 June 2024 to 25 August 2024. It is requested that all traffic remain outside the designated area and transit the area with caution. Contact Sector Lake Michigan at (414) 747-7182 or Whoazone general manager at (219)234-2615.

There is an obstruction on the south side of the Federal channel at the Indiana Harbor Canal in East Chicago, Indiana at the location of the former Canal St. bridge.

Shoaling has been reported in entrance of the Sheboygan River in the vicinity of 43-44.928N, 087-42.170W AND 43-44.936N, 087-42.110W. The actual water depth is currently significantly below the charted depth. Mariners are urged to use caution when transiting the area. For further details, contact Sector Lake Michigan at (414) 747-7182 or VHF channel 16.

From 1 April 2024 to 1 June 2024 Kokosing Industrial marine division will be placing 02 temporary mooring ball in the Sheboygan Harbor in positions 43°45'5.11"N 087°41'50.6"W AND 43°45'1.51"N 087°41'46.39"W. All mariners are requested to transit the area with caution. For further details, contact Kokosing Industrial at 231-627-5633 or Sector Lake Michigan VIA channel 16.

LAKE SUPERIOR – Little Lake Harbor – Chart 14961 Shoaling has been reported in the entrance of Little Lake Harbor exceeding 5 feet above low water datum near the channel edges. Some cross sections of the channel are shoaled nearly the full width to 2 feet or more above low datum. The harbor should not be considered as a functional harbor or refuge. All mariners are requested to transit the area with caution.

SECTION VIII - LIGHT LIST CORRECTIONS An Asterisk *, indicates the column in which a correction has been made to new information

		,					
(1)	(2)	(3)	(4)	(5)	(6)	(7)	(8)
No.	Name and Location	Position	Characteristic	Height	Range	Structure	Remarks

LNM: 12/24

LNM: 17/23

LNM: 15/23

LNM: 08/24

LNM: 16/24

LNM: 16/24

LNM: 24/22

LNM: 14/24

LNM: 47/22

LAKE MICHIGAN - Port Sheldon - Chart 14932

LAKE MICHIGAN - Manistee

LAKE MICHIGAN – Muskegon Channel – Chart 14906

LAKE MICHIGAN – Muskegon Outer Channel

LAKE MICHIGAN – Whihala Beach

LAKE MICHIGAN - Indiana Harbor Canal

LAKE MICHIGAN – Sheboygan River – Chart 14922

LAKE MICHIGAN – Shebovgan

(1) (2) (3) (4) (5) (6) (7) (8) 4026 Canada Weather Spar Buoy 957 (C) 41-14-13.00 081-45-07.870W FI Y 4s Maintained from Apr.15 081-45-07.870W 18/24 to Nov. 1. Private Aid. *	SECT	TION VIII - LIGHT LIST CORF	RECTIONS (Continu	ued)					
Buoy 957 (C) 081-45-07.870W to Nov.1. Private Aid. 20305 WAUKEGAN SOUTH 42-21-20.574N Q R 26 On pile. Maintained from Apr. 1 to 18/24 20305 WAUKEGAN SOUTH 42-21-20.574N Q R 26 On pile. Maintained from Apr. 1 to 18/24 20305 NOAA Wisconsin 44-14-43.980N 8 On pile. Maintained from May.1 to 18/24 20940 NOAA Wisconsin 44-14-30.980N Shallow Water Unlighted Nov.1. Private Aid. * * * * * * * * 20940.1 NOAA Wisconsin 44-13-55.920N Shallow Water Unlighted Nov.1. Private Aid. * * * * * * * * Shipwreck Continential NMS Shallow Water 44-13-42.00N Nov.1. Private Aid. Nov.1. Private Aid. * * * * * * * * Shipwreck Continential NMS Shallow Water 44-11-42.420N Nov.1. Nov.1. Nov.1. Shallow Water Unlighted Buoy 1 44-11-42.420N		(2) Name and Location	(3) Position						
20305WAUKEGAN SOUTH HARBOR MARINA LIGHT 242-21-20.574N 087-49-13.542WQ R26 8On pile.Maintained from Apr. 1 to18/24 Nov. 1. Private Aid.20940NOAA Wisconsin Shipwreck Pathfinder NMS Shallow Water Unlighted Buoy44-14-43.980N 087-30-41.260W****20940.1NOAA Wisconsin Shipwreck Continential MMS Shallow Water Unlighted Buoy 144-13-55.920N 087-30-27.720W****20940.2NOAA Wisconsin Shipwreck Lookout NMS Shallow Water Unlighted Buoy 144-11-42.420N 087-30-35.760W****20940.3NOAA Wisconsin Shipwreck Lookout NMS Shallow Water Unlighted Buoy 2*******NOAA Wisconsin Shipwreck Lookout NMS 	4026			Fl Y 4s				to Nov.1.	18/24
HARBOR MARINA LIGHT 2087-49-13.542W8Nov. 1. Private Aid.20940NOAA Wisconsin Shallow Water Unlighted Buoy44-14-43.980N 087-30-41.260WMaintained from May.1 to Nov.1. Private Aid.18/24 Nov.1. Private Aid.20940.1NOAA Wisconsin Shipwreck Continential NMS Shallow Water Unlighted Buoy 144-13-55.920N 087-30-27.720W* * * * * * * * * * * * *Maintained from May.1 to Nov.1. Private Aid.20940.2NOAA Wisconsin Shipwreck Lookout NMS Shallow Water Unlighted Buoy 2* * * * * * * * * * * * * * * * * ** Maintained from May.1 to Nov.1. Private Aid.20940.3NOAA Wisconsin Shipwreck LaSalle NMS Shallow Water Unlighted Buoy 3* Maintained from May.1 to Nov.1. Private Aid.* * * * * * * * * * * * * * * * * * *	*	*	*	*	*	*	*	*	
Shipwreck Pathfinder NMS Shallow Water Unlighted Buoy087-30-41.260WNov.1. Private Aid.*******20940.1NOAA Wisconsin Shipwreck Continential NMS Shallow Water Unlighted Buoy 144-13-55.920N 087-30-27.720W*************20940.2NOAA Wisconsin Shipwreck Lookout NMS Shallow Water Unlighted Buoy 244-11-42.420N 087-30-35.760W*************20940.3NOAA Wisconsin Shipwreck LaSalle NMS Shallow Water Unlighted Buoy 344-11-31.440N 087-30-35.460W*************20940.4NOAA Wisconsin Shipwreck Major Anderson Shipwreck Major Anderson Shipwreck Major Anderson Shipwreck Major Anderson44-10-55.680N 087-30-58.680W** <td>20305</td> <td></td> <td></td> <td>Q R</td> <td></td> <td></td> <td>On pile.</td> <td>Nov. 1.</td> <td>18/24</td>	20305			Q R			On pile.	Nov. 1.	18/24
Shipwreck Pathfinder NMS Shallow Water Unlighted Buoy087-30-41.260WNov.1. Private Aid.*******20940.1NOAA Wisconsin Shipwreck Continential NMS Shallow Water Unlighted Buoy 144-13-55.920N 087-30-27.720W*************20940.2NOAA Wisconsin Shipwreck Lookout NMS Shallow Water Unlighted Buoy 244-11-42.420N 087-30-35.760W*************20940.3NOAA Wisconsin Shipwreck LaSalle NMS Shallow Water Unlighted Buoy 344-11-31.440N 087-30-35.460W*************20940.4NOAA Wisconsin Shipwreck Major Anderson Shipwreck Major Anderson Shipwreck Major Anderson Shipwreck Major Anderson Shipwreck Major Anderson44-10-55.680N 087-30-35.860W*** <td></td> <td>*</td> <td></td> <td></td> <td></td> <td></td> <td></td> <td></td> <td></td>		*							
20940.1NOAA Wisconsin Shipwreck Continential NMS Shallow Water Unlighted Buoy 144-13-55.920N 087-30-27.720WMaintained from May.1 to Nov.1. Private Aid.18/24 Nov.1. Private Aid.*** <t< td=""><td>20940</td><td>Shipwreck Pathfinder NMS Shallow Water Unlighted</td><td>44-14-43.980N 087-30-41.260W</td><td></td><td></td><td></td><td></td><td>Nov.1.</td><td>18/24</td></t<>	20940	Shipwreck Pathfinder NMS Shallow Water Unlighted	44-14-43.980N 087-30-41.260W					Nov.1.	18/24
Shipwreck Continential NMS Shallow Water Unlighted Buoy 1087-30-27.720WNov.1. Private Aid.******20940.2NOAA Wisconsin Shipwreck Lookout NMS Buoy 2**********20940.3NOAA Wisconsin Shipwreck LaSalle NMS 	*	*	*	*	*	*	*	*	
20940.2NOAA Wisconsin Shipwreck Lookout NMS Shallow Water Unlighted Buoy 244-11-42.420N 087-30-35.760WMaintained from May.1 to Nov.1. Private Aid.18/24 Nov.1. Private Aid.** </td <td>20940.1</td> <td>Shipwreck Continential NMS Shallow Water</td> <td></td> <td></td> <td></td> <td></td> <td></td> <td>Nov.1.</td> <td>18/24</td>	20940.1	Shipwreck Continential NMS Shallow Water						Nov.1.	18/24
Shipwreck Lookout NMS Shallow Water Unlighted Buoy 2 087-30-35.760W Nov.1. Private Aid. *	*	*	*	*	*	*	*	*	
20940.3 NOAA Wisconsin Shipwreck LaSalle NMS Shallow Water Unlighted Buoy 3 44-11-31.440N 087-30-35.460W Maintained from May.1 to 18/24 Nov.1. Private Aid. *	20940.2	Shipwreck Lookout NMS Shallow Water Unlighted						Nov.1.	18/24
Shipwreck LaSalle NMS Shallow Water Unlighted Buoy 3 087-30-35.460W Nov.1. *	*	*	*	*	*	*	*	*	
20940.4 NOAA Wisconsin 44-10-55.680N Maintained from May.1 to 18/24 Shipwreck Major Anderson 087-30-58.680W Nov.1. NMS Shallow Water Private Aid.	20940.3	Shipwreck LaSalle NMS Shallow Water Unlighted						Nov.1.	18/24
Shipwreck Major Anderson 087-30-58.680W Nov.1. NMS Shallow Water Private Aid.	*	*	*	*	*	*	*	*	
	20940.4	Shipwreck Major Anderson NMS Shallow Water						Nov.1.	18/24
* * * * * * * *	*	*	*	*	*	*	*	*	
20940.5NOAA Wisconsin44-09-20.990NMaintained from May.1 to18/24Shipwreck Tubal Cain NMS087-32-30.300WNov.1.Shallow Water UnlightedPrivate Aid.Buoy 5Shipwreck Tubal Cain NMSNov.1.	20940.5	Shipwreck Tubal Cain NMS Shallow Water Unlighted	44-09-20.990N 087-32-30.300W					Nov.1.	18/24
* * * * * * * *	*	*	*	*	*	*	*	*	

ENCLOSURES

	(1) LNM Section I - Special Notices		
1-Great L	akes Water Levels		
		LNM:	06/22
	(2) LNM Section II - Discrepancies		
N/A		LNM:	19/19
	(3) LNM Section III - Temporary Changes and Temporary Changes Corrected		
N/A			
		LNM:	19/19
	(4) LNM Section IV - Chart Corrections		
N/A		LNM:	19/19

N/A LNM: 19/19 (6) LNM Section VI - Proposed Changes N/A LNM: 19/19 (7) LNM Section VII - General 1-Marine Events 2-Current Ninth District Bridge Maintenance/Activities 3-Waterway Analysis and Management System Survey LNM: 19/19 (8) LNM Section VIII - Light List Corrections N/A LNM: 19/19

J. P. Hickey, RADM U. S. Coast Guard Commander, Ninth Coast Guard District

GREAT LAKES, CONNECTING CHANNELS AND ST. LAWRENCE RIVER WATER LEVELS AND DEPTHS

Expected water levels on the Great Lakes, Connecting Channels and the St. Lawrence River are given in inches above (+,0) or below (-,0) Low-Water Datum (LWD,0). LWD is a plane of reference on a navigation chart, also known as Chart Datum. LWD elevations shown below are given in International Great Lakes Datum, 1985 (IGLD 1985,0).

	-	Low Water	Expe	cted Levels (inch	es above or belo	w Low Water Dat	um,0)
	Forecast Point	Datum	Current	Week 1	Week 2	Week 3	Week 4
	Point	IGLD 1985	26-Apr	3-May	10-May	17-May	24-May
GREAT LAKES							
Lake Ontario		243.3	31	31	32	32	33
Lake Erie		569.2	44	44	44	44	44
Lake St. Clair		572.3	36	36	37	37	37
Lake Michigan-Huron		577.5	18	19	20	20	21
Lake Superior		601.1	2	3	3	4	5
ST. LAWRENCE RIVER							
Above Long Sault Dam	0	237.9	31	31	35	36	36
Above Iroquois Dam	1	240.3	24	24	27	28	28
Ogdensburg	2	242.4	26	26	28	29	30
Alexandria Bay	2.1	243.0	29	30	31	31	32
Head of river at Cape Vincent	3	243.3	31	31	32	32	33
DETROIT RIVER							
Lake Erie at Pelee Passage	4	569.2	44	44	44	44	44
Mouth of River at Gibraltar	5	569.5	44	44	44	44	44
Fort Wayne	5.1	571.1	42	42	42	42	42
Head of River above Belle Isle	6	572.0	38	38	38	38	38
ST. CLAIR RIVER							
Mouth of River at St. Clair Flats	7	572.3	36	36	37	37	37
Algonac	8	572.8	38	38	39	39	39
St. Clair	9	574.4	29	29	29	30	30
Blue Water Bridge	10	576.2	26	27	27	28	28
Head of River at Fort Gratiot	11	577.2	21	22	22	23	24
Lake Huron Approach Channel	12	577.5	18	19	20	20	21
ST. MARYS RIVER							
Mouth of River at Detour	13	577.5	18	19	20	20	21
West and Middle Neebish	14	577.8	15	15	16	17	17
Head of Little Rapids	15	578.4	11	12	12	13	14
U.S. Slip	16	578.7	9	10	10	11	12
Above Locks	17	600.4	5	6	6	7	8
Head of River at Point Iroquois	18	601.1	2	3	3	4	5

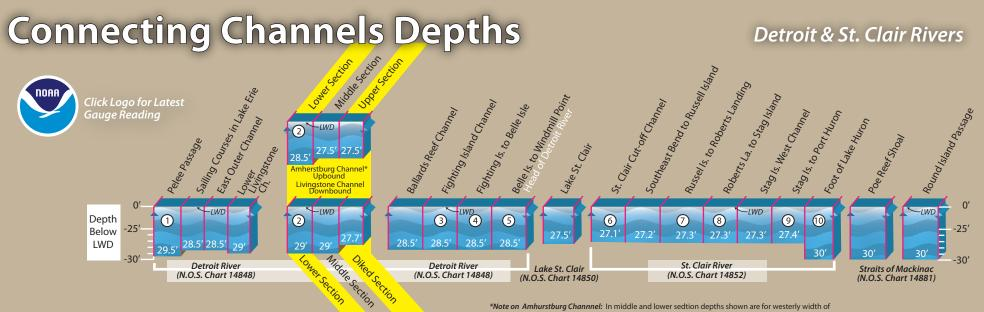
UNDERSTANDING THE FORECAST

Available water depth is determined for a location by adding (if+) or subtracting (if-) the amount from the above table to the appropriate channel depth shown in the profile Connecting Channel Depths Graphic or to water depths shown on National Oceanic and Atmospheric Administration (NOAA) navigational charts.

CAUTION

Depths so determined are representative of a still water surface elevation, disturbed by neither wind nor other causes. Depths, however, may be reduced or increased as much as several feet for short periods due to these disturbances, or when sections of channels develop shoals. Vessel masters should refer to "Local Notice to Mariners" for extent of shoaling and scattered bedrock projections in all channels. Ice conditions can have a dramatic impact on actual channel depth and can lead to large short-term water level fluctuations. Ice information can be found at the National Ice Center's website.

FOR FURTHER INFORMATION CONTACT:	FOR MORE INFORMATION VISIT:	WATER LEVEL INFORMATION SUPPLIED BY:
Detroit District Corps of Engineers	Detroit District Great Lakes Homepage	NOAA, National Ocean Service
477 Michigan Avenue	International Joint Commission	SSMC4, STATION 7523
Detroit MI, 48226	Great Lakes Information Network	1305 East-West Hwy
1-888-694-8318 ex. 1	NOAA Tides and Currents	Silver Spring, MD 20910-3233
email: hhpm@usace.army.mil	U.S. Coast Guard - District 9	(301) 713-2902



300 ft. easterly width has 21 ft. design depth. In upper section depths are for full 600 ft. width.

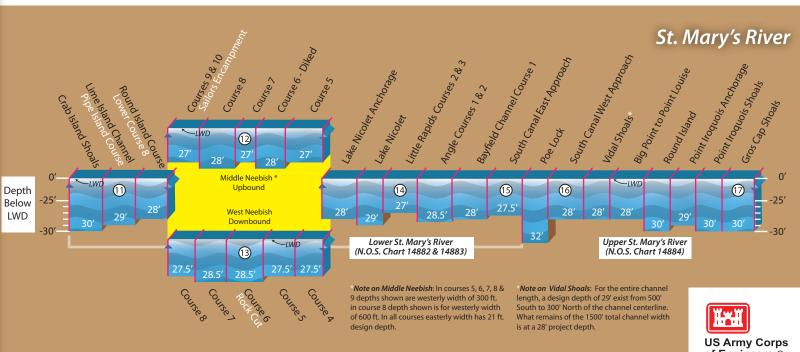
Detroit & St. Clair Rivers NOAA Gauge Locations: 1. Fermi, 2. Gibraltar, 3. Wyandotte, 4. Fort Wayne, 5. Windmill Point, 6. St. Clair Shores, 7. Algonac, 8. St. Clair State Police, 9. Mouth of Black River, 10. Fort Gratiot

This Chart is for general information only.

Vessel masters should refer to <u>Local Notice to Mariners</u> for extent of shoaling and scattered bedrock projections

in all channels.

The connecting channels, as authorized, provide depths varying from 27 to 30 feet below Low Water Datum (LWD), depending on exposure of channel, hardness of bottom material and vessel squat in each reach. These depths are designed to permit maximum draft of 25'6" for lake vessels when the water level is at LWD. However, the individual vessel master should give further consideration to the characteristics peculiar to his vessel and to his individual clearance and safety requirements in determining the safe draft to which to load his vessel.



S. Slip, 16. S.W. Pier 17. Point Iroquois Detroit District

St. Mary's River NOAA Gauge Locations: 11. De Tour Village, 12. West Neebish Is, 13. Rock Cut, 14. Little Rapids, 15. U.S. Slip, 16. S.W. Pier 17. Point Iroquois

GREAT LAKES-MARINE EVENT-SAFETY ZONES-SECURITY ZONES

Events listed below are those events that may have accompanying special local regulations.

Location	Name of Event	<u>Date / Time</u>	<u>POC</u>	<u>Tel #</u>

LAKE ONTARIO

Youngstown, NY	LOOR Susan Hood Trophy Race (SHTR)	31-May-24	1900-2330	Graham Dougall	866-462-8828
Youngstown, NY	LOOR LOSHRS Race 2 (PCYC to YYC)	15-Jun-24	1000-2330	Graham Dougall	866-462-8828
Youngstown, NY	LOOR LOSHRS Race 3 (YYC to PCYC)	16-Jun-24	1000-1130	Graham Dougall	866-462-8828
Youngstown, NY	LOOR LO300	13-17 Jul-24	1000-2400	Graham Dougall	866-462-8828
Youngstown, NY	LOOR LOSHRS Race 4 (Long Distance/100 miler)	17-18 Aug=24	1000-2330	Graham Dougall	866-462-8828
Sodus Bay, NY	Breakwater Barrier Construction Project outside Sodu	1 Apr-24-15 May-24	0700-2000	Glen Roet	315-564-6784
Sodus Bay, NY	Breakwater Barrier Construction Project outside Sodu	I Aug- 31 Oct	0700-2000	Glen Roet	315-564-6784
Rochester, NY	Don Van Vechten Sunfish Regatta	3-Aug-24	1000-1500	William Dexter	585-461-2422
Rochester, NY	Brown Jug Afternoon Race	2-3 Sep	1200-1530	William Dexter	585-461-2422
Rochester, NY	Thistle Sailboat Fall Frontier Regatta	7-8 Sep	1100-1400	William Dexter	585-461-2422
Rochester, NY	RYC 2024 High School Sailing Program	13 Mar-10 Nov	various	Peter Mendick	585-342-5511
Rochester, NY	Lake Ontario Club Challenge LOCC	19-21 Jul	various	Peter Mendick	585-342-5511
Rochester, NY	RYC Annual Memorial Day Fleet Review	27-May-24	1450-1900	Peter Mendick	585-342-5511
Rochester, NY	RYC Jr Sail Instruction	19 Jun- 12 Aug	0900-1600	Peter Mendick	585-342-5511
Rochester, NY	Melges 15 Great Lakes Championship	12-14 Jul	various	Peter Mendick	585-342-5511
Rochester, NY	Lake Ontario Yacht Racing Association LYRA Regatta	29 Jul-4 Aug	various	Peter Mendick	585-342-5511
Rochester, NY	Junior Olympics	9-11 Aug	various	Peter Mendick	585-342-5511
Rochester, NY	Hospice Regatta	16-17 Aug	various	Peter Mendick	585-342-5511
Rochester, NY	Lambert Lai Regatta	23-25 Aug	various	Peter Mendick	585-342-5511
Rochester, NY	RYC 2024 One Design and Offshore Racing Series	14 May - 14 Oct	various	Peter Mendick	585-342-5511

LAKE ERIE

Shakedown Race, Buffalo Harbor Sailing Club Race Sea	19-May-24	1510-1910	Laura Rodding	746 574 0540
		1310-1910	Laura Redding	716-574-0540
China Light Series (Tuesday Night Series), Buffalo Harb	21 May - 3 Sep	1810-2130	Laura Redding	716-574-0540
Wednesday Night Series, Buffalo Harbor Sailing Club F	22 May - 4 Sep	1810-2130	Laura Redding	716-574-0540
Chuck Chilcott Summer Regatta, Buffalo Harbor Sailin	12-13 Jul	1810-1810	Laura Redding	716-574-0540
Double Hand Series, Buffalo Harbor Sailing Club Race	25 Jul- 15 Aug	1810-2130	Laura Redding	716-574-0540
Last Chance Regatta, Buffalo Harbor Sailing Club Race	11-Sep-24	1030-1430	Laura Redding	716-574-0540
Die Hard Series, Buffalo Harbor Sailing Club Race Seas	11 Sep -25 Sep	1810-2130	Laura Redding	716-574-0540
John Bennett Regatta	5-May-24	0700-1600	lan Suchan	716-604-5156
Fontana All-High Regatta	27-May-24	0700-1500	lan Suchan	716-604-5156
4th of July Boat Parade	4-Jul-24	2000-2100	Kevin Arnold	716-946-7144
West Side Invitational	7-Jul-24	0700-1400	lan Suchan	716-604-5156
Head of the Niagara	13-Oct-24	0700-1400	lan Suchan	716-604-5156
Genesee Yacht Club Tuesday Night Racing	21 May - 17 Sep	1730-2000	Kenny Fourspring	814-746-2183
Genesee Yacht Club Saturday Morning Racing	25 May - 5 Oct	1000-1300	Kenny Fourspring	814-746-2183
Genessee Yacht Club Boat Parade	26-May-24	1300-1500	Kenny Fourspring	814-746-2183
Genesee Yacht Club Scotch Bonnet Light Race	23-24 Aug	1700-1700	Kenny Fourspring	814-746-2 440-781
Sheffield Lake Annual Community Days Festival	19-Jul-24	2200-2230	Katie DuVerney	(330)650-1776
28th Annual Head of the Cuyahoga Regatta	21-Sep-24	0500-1700	Jen Forbes	(216)308-4183
Lorain Independence Day Celebration	4-Jul-24	2130-2200	Katie DuVerney	(330)650-1776
Conneaut Red White and Boom Over Lake Erie	6-Jul-24	2200-2220	Katie DuVerney	(330)650-1776
Madison Township Light Up The Park	8-Aug	2130-2200	John Cross	(330)650-1776
Vermilion Yacht Club Memorial Day Fleet Parade	27 May 2024	11:30 a.m 2:30 p.m.	11AUG 1145-1415 12AUG 0445-1215	Alex Dade
t. Clair River				
Wy-Hi Rowing Regatta	5/4/2024	0700-1500	Tracy Girard	(571) 607-7807
	Chuck Chilcott Summer Regatta, Buffalo Harbor Sailing Double Hand Series, Buffalo Harbor Sailing Club Race Last Chance Regatta, Buffalo Harbor Sailing Club Race Seas Die Hard Series, Buffalo Harbor Sailing Club Race Seas John Bennett Regatta Fontana All-High Regatta 4th of July Boat Parade West Side Invitational Head of the Niagara Genesee Yacht Club Tuesday Night Racing Genesee Yacht Club Saturday Morning Racing Genesee Yacht Club Boat Parade Genesee Yacht Club Boat Parade Sheffield Lake Annual Community Days Festival 28th Annual Head of the Cuyahoga Regatta Lorain Independence Day Celebration Conneaut Red White and Boom Over Lake Erie Madison Township Light Up The Park Vermilion Yacht Club Memorial Day Fleet Parade	Fontana All-High Regatta27-May-244th of July Boat Parade4-Jul-24West Side Invitational7-Jul-24Head of the Niagara13-Oct-24Genesee Yacht Club Tuesday Night Racing21 May - 17 SepGenesee Yacht Club Saturday Morning Racing25 May - 5 OctGenesee Yacht Club Boat Parade26-May-24Genesee Yacht Club Scotch Bonnet Light Race23-24 AugSheffield Lake Annual Community Days Festival19-Jul-24Lorain Independence Day Celebration4-Jul-24Conneaut Red White and Boom Over Lake Erie6-Jul-24Madison Township Light Up The Park8-AugVermilion Yacht Club Memorial Day Fleet Parade27 May 2024	Chuck Chilcott Summer Regatta, Buffalo Harbor Sailing12-13 Jul1810-1810Double Hand Series, Buffalo Harbor Sailing Club Race25 Jul- 15 Aug1810-2130Last Chance Regatta, Buffalo Harbor Sailing Club Race11-Sep-241030-1430Die Hard Series, Buffalo Harbor Sailing Club Race Seas11 Sep -25 Sep1810-2130John Bennett Regatta5-May-240700-1600Fontana All-High Regatta27-May-240700-15004th of July Boat Parade4-Jul-242000-2100West Side Invitational7-Jul-240700-1400Head of the Niagara13-Oct-240700-1400Genesee Yacht Club Tuesday Night Racing21 May - 17 Sep1730-2000Genesee Yacht Club Saturday Morning Racing25 May - 5 Oct1000-1300Genesee Yacht Club Boat Parade26-May-241300-1500Genesee Yacht Club Sotch Bonnet Light Race23-24 Aug1700-1700Sheffield Lake Annual Community Days Festival19-Jul-242200-223028th Annual Head of the Cuyahoga Regatta21-Sep-240500-1700Lorain Independence Day Celebration4-Jul-242130-2200Conneaut Red White and Boom Over Lake Erie6-Jul-242200-2220Madison Township Light Up The Park8-Aug2130-2200Vermilion Yacht Club Memorial Day Fleet Parade27 May 202411:30 a.m 2:30 p.m.	Chuck Chilcott Summer Regatta, Buffalo Harbor Sailin12-13 Jul1810-1810Laura ReddingDouble Hand Series, Buffalo Harbor Sailing Club Race25 Jul- 15 Aug1810-2130Laura ReddingLast Chance Regatta, Buffalo Harbor Sailing Club Race11-Sep-241030-1430Laura ReddingDie Hard Series, Buffalo Harbor Sailing Club Race Seas11 Sep -25 Sep1810-2130Laura ReddingJohn Bennett Regatta5-May-240700-1600Ian SuchanFontana All-High Regatta27-May-240700-1500Ian SuchanWest Side Invitational7-Jul-240700-1400Ian SuchanHead of the Niagara13-Oct-240700-1400Ian SuchanGenesee Yacht Club Saturday Morning Racing25 May - 5 Oct1000-1300Kenny FourspringGenesee Yacht Club Boat Parade26-May-241700-1700Kenny FourspringGenesee Yacht Club Boat Parade23-24 Aug1700-1700Kenny FourspringGenesee Yacht Club Sourday Morning Racing25 May - 5 Oct1000-1300Kenny FourspringGenesee Yacht Club Sourday Morning Racing23-24 Aug1700-1700Kenny FourspringSheffield Lake Annual Community Days Festival19-Jul-242200-2230Katie DuVerney28th Annual Head of the Cuyahoga Regatta21-Sep-240500-1700Jen ForbesLorain Independence Day Celebration4-Jul-242130-2200Katie DuVerneyMadison Township Light Up The Park8-Aug2130-2200John CrossVermilion Yacht Club Memorial Day Fleet Parade27 May 202411:30 a.m 2:30

LAKE HURON

Harbor Beach	Harbor Beach Can 2 Can Fishing Tournament	5/4/2024	0530-1430	Tracy Girard	(571) 607-7807
LAKE MICHIGAN	I & Green Bay			-	-

N/A



Notice to Navigation Interests

US Army Corps Of Engineers Buffalo District 478 Main Street Buffalo, New York 14202

Notice No. **L24-01** Date 27 FEB 2024 Black Rock Channel & Tonawanda Harbor, NY Waterway

Black Rock Lock Operations - 2024 navigation season are as follows:

01 Jan- 04 May	Monday-Friday	Limited operational capabilities due to preventative maintenance which will require closures.
05 May-01Jun	7 Days per week	First Down Bound is at 8:00 am and Last is at 3:00 pm First Up Bound is at 8:30 am and Last is at 3:30 pm
02 Jun - 07 Sept	Weekdays	First Down Bound is at 8:00 am and Last is at 9:00 pm First Up Bound is at 8:30 am and Last is at 9:30 pm
	Weekends	First Down Bound is at 11:00 am and Last is at 9:00 pm First Up Bound is at 11:30 am and Last is at 9:30 pm
08 Sep - 19 Oct	7 Days per week	First Down Bound is at 8:00 am and Last is at 3:00 pm First Up Bound is at 8:30 am and Last is at 3:30 pm
20 Oct – 31 Dec	Monday-Friday	First Down Bound is at 8:00 am and Last is at 3:00 pm First Up Bound is at 8:30 am and Last is at 3:30 pm

Down Bound is traffic heading north from Buffalo operating on the top of each hour **Up Bound** is traffic heading south towards Buffalo operating on the bottom of each hour.

After Hours commercial traffic delivering commerce needing passage will require a 24-hour prior notice to schedule a transit time with Black Rock Lock. The Lockmaster or his representative will issue a transit time when all safety requirements can be met, and the lock can be properly staffed. The vessel is required to inform the lock of any delays which would change the scheduled transit time. After hours contact information can be provided upon request.

Questions on lock operations may be directed to the Black Rock Lock during scheduled operating hours by calling the lock office at (716) 879-4403 or emailing <u>Thomas.m.braunscheidel@usace.army.mil</u>.

Personal Flotation Devices (PFDs) are required for all personnel under 16 years of age during the approach and while transiting the Lock and are recommended for all vessel crew members and passengers.

The Black Rock Lock Channel extends from Buffalo Harbor to the Black Rock Lock. It is three and one-half miles in length. The Federal navigation channel has a minimum width of 200 feet. Pleasure crafts are required to yield the right-of-way to commercial vessels due to the confined waters of the channel.

The Black Rock Lock and the Black Rock Channel provide safe passage for vessels to travel between Buffalo Harbor and Tonawanda Harbor around the reefs, rapids and fast currents that exist in the upstream portion of the Niagara River.

Charts: 14832 - Upper Niagara River, New York 14833 - Buffalo Harbor, New York

DNR MICHIGAN DEPARTMENT OF NATURAL RESOURCES

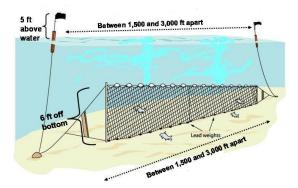
INTEROFFICE COMMUNICATION

12 April 2024

TO: Natural resource agency personnel and mariners operating on Lake SuperiorFROM: Shawn P. Sitar, Science Officer, RV Lake Char, Marquette Fisheries Research Station

SUBJECT: RV Lake Char operations in Lake Superior 22 April-15 June 2024

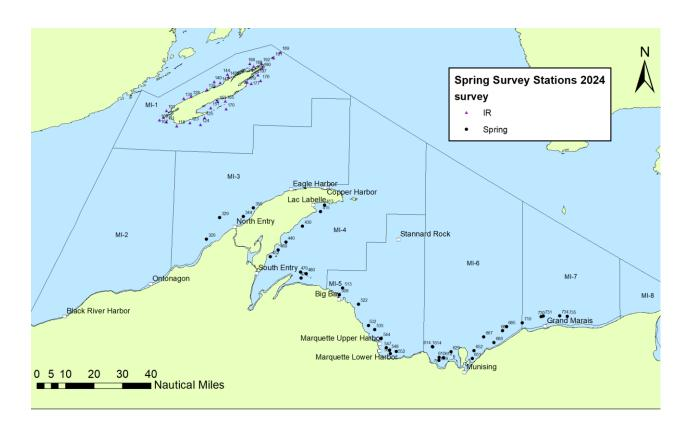
This is a note to inform you that we will be conducting a spring lake trout gill net survey aboard the Research Vessel *Lake Char* in Lake Superior starting 22 April and should finish by 15 June. We will be setting bottom set gill nets that are 1,500-3,000 ft long, extend about 6 feet from the bottom and are set overnight. Our spring sampling stations are generally less than 250 deep and within a few miles from shore. Our nets are marked with black and orange flagged staff buoys that are labeled with our agency identification.



We will be conducting our survey in the following areas of Lake Superior: west of Keweenaw Peninsula in the Ontonagon upper entry region; around Isle Royale, outer Keweenaw Bay from Bete Grise to the Huron Islands; Big Bay; Marquette; Au Train, Munising, and Grand Marais.

Attached is the cruise schedule, map, and sampling station coordinates for the lake trout survey. Note that weather conditions may delay the sampling dates. Please provide copies of this cruise schedule to all pertinent personnel. Please note that we can be reached via MIDNR 800 MHz Radios on our primary radio channel on Zone B, FIMARQT, or via marine radio channel 16. Our radio call sign is *RV Lake Char*. We can also be reached on the vessel via cell phone number 906-458-6925.

If you have any questions regarding our sampling schedule, please feel free to contact me by email at <u>sitars@michigan.gov</u> or by cell phone at (906)-235-1581. Thank you for your cooperation.



RV Lake Char spring and Isle Royale Survey sampling stations April-June 2024.

2024 Spring lake trout survey schedule for RV Lake Char, Marquette Fisheries Research Station (MFRS), Michigan Department of Natural Resources.

	D	ates	Station	Site	Latitude	Longitude	Area
4/22	-	04/23/2024	550	Marquette Beach-Thill	46 31.06 ' N	87 16.77 ' W	Marquette
4/23	-	04/24/2024	552	Shot Point-Thill	46 31.93 ' N	87 13.76 ' W	Marquette
4/23	-	04/24/2024	609	Table Top A	46 29 ' N	86 52 ' W	Au Train
4/23	-	04/24/2024	610	Au Train Island-East	46 30 ' N	86 52 ' W	Au Train
4/23	-	04/24/2024	614	Au Train Island-Brey	46 33.69 ' N	86 55.3 ' W	Au Train
4/24	-	04/25/2024	614.1	Table Top	46 33.79 ' N	86 55.49 ' W	Au Train
4/24	-	04/25/2024	612	Au Train Point-Brey, VLS	46 29.95 ' N	86 49.75 ' W	Au Train
4/25	-	04/26/2024	629	Wood Island-VLS	46 32 ' N	86 46 ' W	Munising
4/25	-	04/26/2024	651	Trout Reef A-Brey (south)	46 29.69 ' N	86 35.09 ' W	Munising
4/25	-	04/26/2024	652	Trout Reef B-Brey (north)/ FAT 6-2	46 32.51 ' N	86 34.33 ' W	Munising
4/29	-	04/30/2024	667	Portal Reef-VLS	46 37.28 ' N	86 29.39 ' W	Munising
4/29	-	04/30/2024	710	Au Sable Point (site 1)	46 42.34 ' N	86 9.74 ' W	Grand Marais
4/30	-	05/01/2024	730	Grand Marais (site 3)	46 44.48 ' N	86 0.22 ' W	Grand Marais
4/30	-	05/01/2024	731	Grand Marais (site 4)	46 44.68 ' N	85 59.08 ' W	Grand Marais
4/30	-	05/01/2024	734	Perry's Landing (site 6)	46 44.8 ' N	85 50.66 ' W	Grand Marais
5/1	-	05/02/2024	735	Perry's Landing (site 7)	46 44.57 ' N	85 46.88 ' W	Grand Marais
5/1	-	05/02/2024	680	Beaver Beach-VLS	46 35.32 ' N	86 24.12 ' W	Munising
5/1	-	05/02/2024	683	Beaver Hump B-Brey	46 39.55 ' N	86 19.86 ' W	Munising
5/2	-	05/03/2024	685	Beaver Hump C-Brey	46 40.95 ' N	86 17.8 ' W	Munising
5/2	-	05/03/2024	532	Marquette-Thill B	46 40.76 ' N	87 28.1 ' W	Marquette
5/6	-	05/07/2024	535	Marquette-Thill A	46 39.41 ' N	87 24.96 ' W	Marquette
5/6	-	05/07/2024	544	White Rocks-Thill	46 36.3 ' N	87 21.53 ' W	Marquette
5/6	-	05/07/2024	547	Big Garlic-Thill	46 33.17 ' N	87 18.9 ' W	Marquette
5/7	-	05/08/2024	548	Little Presque Isle North-Thill	46 32.25 ' N	87 17.13 ' W	Marquette
5/7	-	05/08/2024	509	Big Bay (IN)-Thill	46 51.38 ' N	87 43.25 ' W	Big Bay
5/7	-	05/08/2024	513	Big Bay (OUT)-Thill	46 53.77 ' N	87 41.69 ' W	Big Bay
5/8	-	05/09/2024	522	Yellow Dog Point	46 48.23 ' N	87 33.38 ' W	Big Bay
5/8	-	05/09/2024	470	Pt. Abbaye/Huron Islands	46 59.01 ' N	88 3.51 ' W	Huron Is.
5/8	-	05/09/2024	475	Lighthouse Point (Huron Islands)	46 56.87 ' N	88 3.14 ' W	Huron Is.
5/9	-	05/10/2024	480	Point Abbaye (large mesh)	46 58.47 ' N	88 0.59 ' W	Huron Is.
5/9	-	05/10/2024	413	Bare Bluff (Bete Grise)	47 22.61 ' N	87 52.01 ' W	Keweenaw Bay
5/9	-	05/10/2024	415	Point Isabelle (South Point)	47 20.39 ' N	87 53.93 ' W	Keweenaw Bay
5/13	-	05/14/2024	430	Black Point (in)	47 15.04 ' N	88 3.05 ' W	Keweenaw Bay
5/13	-	05/14/2024	440	Grand Traverse Bay	47 9.37 ' N	88 11.35 ' W	Keweenaw Bay
5/13	-	05/14/2024	452	Traverse Island (west)/Red Rock	47 4.07 ' N	88 19.15 ' W	Keweenaw Bay
5/14	-	05/15/2024	460	Little Traverse Bay	47 6.49 ' N	88 15.21 ' W	Keweenaw Bay
5/14	-	05/15/2024	344	Hills Creek	47 17.9 ' N	88 33.65 ' W	Upper Entry
5/15	-	05/16/2024	350	Calumet Waterworks-Peterson	47 21.05 ' N	88 28.62 ' W	Upper Entry
5/15	-	05/16/2024	320	North/Upper Entry (Wiita)	47 9.53 ' N	88 52.25 ' W	Upper Entry
5/15	-	05/16/2024	329	North/Upper Entry (NOTRY)	47 17.25 ' N	88 45.8 ' W	Upper Entry

2024 Isle Royale lake trout survey schedule for RV Lake Char, Marquette Fisheries Research Station (MFRS), Michigan Department of Natural Resources.

	C	Dates	Station	Site	Latitude	Longitude	Area
5/28	-	05/29/2024	107	South Rock	47 ° 51.5 ' N	89 ° 16.97 ' W	Isle Royale
5/28	-	05/29/2024	109	Rock of ages Deep	47 ° 50.49 ' N	89°19'W	Isle Royale
5/28	-	05/29/2024	111	Cumberland Point	47 ° 49.93 ' N	89 ° 15.25 ' W	Isle Royale
5/29	-	05/30/2024	101	Johns Island Deep	47 ° 53.9 ' N	89 ° 15.5 ' W	Isle Royale
5/29	-	05/30/2024	128	Desor	47 ° 59.2 ' N	89°3'W	Isle Royale
5/29	-	05/30/2024	130	Finlander Reef Deep	47 ° 58.4 ' N	89 ° 6.8 ' W	Isle Royale
5/30	-	05/31/2024	135	Little Todd Harbor	48°1.8'N	88 ° 54.9 ' W	Isle Royale
5/30	-	05/31/2024	140	Todd Harbor Deep	48°4.7'N	88 ° 51.2 ' W	Isle Royale
5/30	-	05/31/2024	142	Todd Harbor	48°4.4'N	88 ° 48 ' W	Isle Royale
5/31	-	06/01/2024	144	Hawk Island Deep	48°7.4'N	88 ° 44.4 ' W	Isle Royale
5/31	-	06/01/2024	145	Hawk Island	48°6.5'N	88 ° 43.8 ' W	Isle Royale
5/31	-	06/01/2024	186	Steamboat Island Deep	48°11.4'N	88 ° 32.9 ' W	Isle Royale
6/1	-	06/02/2024	188	Five Finger Bay	48°10.5'N	88 ° 30.8 ' W	Isle Royale
6/1	-	06/02/2024	190	Edwards Island	48°10'N	88 ° 26.3 ' W	Isle Royale
6/1	-	06/02/2024	192	Locke Point	48°11.6'N	88 ° 26.8 ' W	Isle Royale
6/2	-	06/03/2024	189	Gull Isle	48° 15.74' N	88° 17.05' W	Isle Royale
6/2	-	06/03/2024	191	Passage Island	48° 13.2' N	88° 22.43' W	Isle Royale
6/2	-	06/03/2024	197	Smithwick Deep	48°7.57'N	88 ° 28.45 ' W	Isle Royale
6/3	-	06/04/2024	177	622-A	48° 4.5' N	88° 31.85' W	Isle Royale
6/3	-	06/04/2024	179	Conglomerate Bay	48° 4.57' N	88° 34' W	Isle Royale
6/3	-	06/04/2024	176	IR Flats, Brush Pile	48° 5.57' N	88° 26.93' W	Isle Royale
6/4	-	06/05/2024	170	Menagerie-3 Deep	47° 55.3' N	88° 44.5' W	Isle Royale
6/4	-	06/05/2024	165	Siskiwit Bay Deep	47° 57.98' N	88° 45' W	Isle Royale
6/4	-	06/05/2024	151	Siskiwit Bay	47° 55.5' N	88° 52.5' W	Isle Royale
6/4	-	06/05/2024	155	Wright Island	47° 57.8' N	88° 48.92' W	Isle Royale
6/5	-	06/06/2024	118	The Head	47° 48.7' N	89° 9.8' W	Isle Royale
6/5	-	06/06/2024	125	Little Boat Harbor	47 ° 52 ' N	88 ° 55.5 ' W	Isle Royale
6/5	-	06/06/2024	123	McCormick Reef	47 ° 50 ' N	89°3'W	Isle Royale
6/5	-	06/06/2024	124	McCormick Reef Deep	47 ° 49.5 ' N	88 ° 57.5 ' W	Isle Royale

CURRENT NINTH DISTRICT BRIDGE MAINTENANCE/ACTIVITIES Local Notice to Mariner Week [18/24]

Note: Short-term bridge maintenance closures and various activities may only be published through Broadcast Notice to Mariners and may not be included in the Local Notice to Mariners. Mariners should both *listen* to Broadcast Notice to Mariners (BNM) and *read* Coast Guard Local Notice to Mariners (LNM) available by clicking <u>HERE</u> for the most recent and complete marine information.

There is a Microsoft Teams meeting with the US Coast Guard, Mariners, and Bridge Owners being held on the last Wednesday of every month at 1300 ET, and **YOU** are welcome to join in.

Join on your computer or mobile app

Click here to join the meeting

Or call in (audio only)

+1 410-874-6742,,515305017#

Phone Conference ID: 515 305 017#

PUBLIC NOTICES FOR 9th District BRIDGES: https://www.navcen.uscg.gov/D9BN

Please contact us with any questions or concerns:

Blair Stanifer	(216) 902-6086 or William.B.Stanifer@uscg.mil
Lee Soule	(216) 902-6085 or Lee.D.Soule@uscg.mil
Michael Walker	(216) 902-6087 or Michael.O.Walker2@uscg.mil
FAX:	(216) 902-6088

Commander (dpb) Ninth Coast Guard District 1240 E. 9th St. Room 2047B Cleveland, Ohio 44199-2001

FEDERAL REGULATIONS DOCKET STATUS

<u>Regulations.gov</u> enter the USCG - docket number in the search window to review all comments and documents associated with the project.

USCG-2023-0185 - FR – Sandusky Bay – to Command for Approval USCG-2023-0188 - FR – Cuyahoga River – to Legal Review and Command Approval USCG-2024-0018 - NPRM -Cherry Street Bridge, Milwaukee River – Comments Due 07 Jun 24 USCG-2023-0912 - TFR- Saginaw River, Pending Legal Review

GREAT LAKES REGION

GREAT LAKES, Drawbridge Delay Reports, Chart 14500

Mariners are requested to submit Reports of Drawbridge Signal/Operations Delays directly to the Ninth Coast Guard District Bridge Branch using the attached form. Reports of signal or drawbridge delays have been processed by Coast Guard Marine Safety Offices in recent years but will now be processed and traced by the Bridge Branch. Reports may be sent by mail, e-mail, or by fax. The mailing address and fax number are on the form. The updated form is printed and attached on the last page of this list. [08/05] [34/12]

NY STATE CANAL SYSTEM

(Everything West of St. Johnsville, NY)

NY - NEW YORK STATE CANAL SYSTEM – Erie Canal – Chart 14786

From April 1, 2023, through **July 1, 2024**, snooper trucks will be working under the E-182 Main Street Bridge, mile 278.93, over the Erie Canal to rehabilitate the bridge in the fully open position. The permitted navigation lights will be removed and temporarily replaced with steady burning yellow lights on the bottom and four-corners of the drawspan. Spotters will warn of approaching vessels and move the man lift to allow vessels to pass.

[12/22]

NY - NEW YORK STATE CANAL SYSTEM - Erie Canal - Chart 14786

From March 15, 2024, through **January 31, 2025**, daily, contractors will utilize scaffolding and man lifts above low steel of the E144C I-390 Bridge at mile 258.65 and the E144D I-390 Bridge at mile 258.68 over the Erie Canal.

[42/23]

NY - NEW YORK STATE CANAL SYSTEM - Erie Canal – Chart 14786

From April 8, through **July 31, 2024**, between the hours of 0700 and 1700, Monday through Friday, contractors will utilize snooper trucks under the E-233 Main Street Bridge at Mile 320.82, the E-234 Transit Street Bridge at Mile 564.00, the E236a Lockport Bypass Bridge at Mile 564.17, and the E-248 Webster Street Bridge at Mile 338.44, all over the Erie Canal. Spotters will warn of approaching vessels and move the man lift to allow vessels to pass. Mariners should avoid passing directly under water falling from the bridge. [02/24]

NY - NEW YORK STATE CANAL SYSTEM - Erie Canal - Chart 14786

From April 8, through **June 28, 2024**, between the hours of 0700 and 1700, Monday through Friday, contractors will utilize snooper trucks under the E-217 South carmen Street Bridge at Mile 309.59, the E-237 Robinson Road Bridge at Mile 323.79, the E-238a Fiegle Road Bridge at Mile 325.09, the E-240 Tonawanda Creek Bridge Mile 327.34, all over the Erie Canal. Spotters will warn of approaching vessels and move the man lift to allow vessels to pass. Mariners should avoid passing directly under water falling from the bridge. [02/24]

NY - NEW YORK STATE CANAL SYSTEM - Erie Canal – Chart 14786

From May 6 through **August 31, 2024**, between the hours of 0700 and 1700, Monday through Friday Snooper trucks will be washing the all the bridges from the E-29 Lansing Road Bridge at Mile 74.94 to the E-52 Erie Boulevard Bridge at Mile 115.08 over the Erie Canal. Spotters will warn of approaching vessels and move the man lift to allow vessels to pass. Mariners should avoid driving through or under clean falling water from the bridge.

[11/24]

NY - NEW YORK STATE CANAL SYSTEM - Erie Canal – Chart 14786

From June 10, through **November 8, 2024**, between the hours of 0600 and 2100, daily, a 30-foot Harcon will be inspecting all bridges from E101 Leach Road Bridge at Mile 221.01 to E211 County Road 5 Bridge at Mile 304.13 over the Erie Canal. The Harcon will monitor VHF-FM marine Channel 16 and will move to accommodate vessels if a 30-minute advance notice is provided. [17/24]

NY - NEW YORK STATE CANAL SYSTEM - Cayuga – Seneca Canal – Chart 14786

From July 7, through September 30, 2024, scaffolding that hangs approximately 6-feet below low steel will be

installed under one half of the S6, Ovid Street Bridge at Mile 8.65, over the Cayuga – Seneca Canal. [18/24]

NY - NEW YORK STATE CANAL SYSTEM – Erie Canal, Cayuga – Seneca Canal, and Oswego Canal, **Chart 14876**

From May 20 through September 27, 2024, between the hours of 0730 and 1700, Monday through Friday a 35foot Harcon will be inspecting the bridges between the E-64 Brewerton Road Bridge at Mile 150.85 and the E-92 Armitage Road Bridge at Mile 205.59 over the Erie Canal, including the S1 US 20 Bridge at Mile 2.97 to the S10 Gorham Street, Mile 11.71, over the Cayuga-Seneca Canal, and the O05 Humansville Road Bridge, over the Oswego Canal. The Harcon will move with a 30-minute advance notice. Mariners should provide advance notice on VHF -FM Marine Channel 16.

[18/24]

LAKE ONTARIO

NY - LAKE ERIE – Rochester Harbor – Chart 14815

On September 15, 2024, between the hours of 0745 and 0930, the O'Rourke Bridge at Mile 1.25 over the Genesee River will be secured to masted navigation in conjunction with the Rochester Marathon. Vessels able to pass under the bridge without an opening may do so at any time. [16/24]

LAKE ERIE - MAHONING RIVER - NIAGARA RIVER- ALLEGHENY RIVER

NY - LAKE ERIE – Buffalo Harbor – Chart 14833

From January 1 through March 31, 2025, the Canadian National International Railroad Bridge at mile 3.8 over the Black Rock Canal will be secured to masted navigation for maintenance. Vessels able to pass under the bridge without an opening may do so at any time. [30/23]

NY - LAKE ERIE – Niagara River – Chart 14833

From August 28, 2023, through July 26, 2026, scaffolding that extends approximately 3-feet below low steel will be installed under the South Grand Island Bridge at Mile 3.40 and the North Grand Island Bridge at Mile 18, both over the Niagara River. A 16-foot by 32-foot materials barge and a 4-foot by 40-foot temporary dock will be used under the bridges.

[32/23]

OH - LAKE ERIE – Cleveland Harbor – Chart 14839

From June 1, 2024, through September 30, 2026, daily scaffolding will be installed under the I-490 Bridge at mile 4.79 over the Cuyahoga River that hangs approximately 4-feet below low steel. Snooper vehicles and manlifts will be used. Spotters will warn workers of approaching vessels and move the manlift to allow vessels to pass.

[43/23]

OH - LAKE ERIE – Toledo Harbor – Chart 14847

From May 20 through May 28, 2024, between the hours of 0700 and 1700, Monday through Friday inspectors will use a combination of Snooper Trucks and Bosun Chairs under the Anthony Wayne Bridge at Mile 5.16 over the Maumee River. Spotters will warn of approaching vessels and move the inspectors so vessels can pass. [13/24]

OH - LAKE ERIE – Niagara River Chart 14822

From April 22 through July 8, 2024, traveling platforms that are 21-feet wide and hang approximately 4-feet

below low steel will be used under the Canadian National Railroad Bridge at mile 33.0 over the Niagara River. [14/24]

OH - LAKE ERIE – Cleveland Harbor – Chart 14839

On **July 20, 2024**, between the hours of 1000 and 1040, the Carter Road Bridge at mile 2.43 over the Cuyahoga River will be secured to masted navigation in conjunction with the Parrot Head Race. Vessels able to pass under the bridge without an opening may do so at any time. [15/24]

OH - LAKE ERIE – Lorain Harbor – Chart 14841

Citation: 89 FR 24381

The Coast Guard is altering the operating schedule that governs the Charles Berry Bridge, mile 0.6, and the Norfolk Southern Railroad Bridge, mile 1.2, both over the Black River.

To view the docket, go to https:// www.regulations.gov. Type the docket number (USCG–2023–0187) in the "SEARCH" box.

If you have questions on this final rule, call or email Mr. Lee D. Soule, Bridge Management Specialist, Ninth Coast Guard District; telephone 216–902–6085, email Lee.D.Soule@uscg.mil.

Revise 33 CFR 117.850 to read as follows: § 117.850 Black River.

(a) The Charles Berry Bridge, mile 0.6, will open on signal, except from January 1 through March 31 when the bridge will open if a 12-hour advance notice is given. The bridge will operate and maintain a VHF–FM Marine Radio and a telephone number.

(b) The Norfolk Southern Railroad Bridge, mile 1.2, will open on signal, except from January 1 through March 31 when the bridge will open if a 12-hour advance notice is given. The bridge will operate and maintain a VHF–FM.

This rule is effective May 8, 2024.

[15/24]

OH - LAKE ERIE – Toledo Harbor – Chart 14847

Citation: 89 FR 24383

The Coast Guard is modifying the operating schedule that governs the CSX Railroad Bridge, mile 1.07, the Wheeling and Lake Erie Railroad Bridge, mile 1.80, the Craig Memorial Bridge, mile 3.30, the Martin Luther King Jr. Memorial Bridge, mile 4.30, and the Norfolk Southern Railroad Bridge, mile 5.76, all over the Maumee River at Toledo, Ohio.

To view the docket, go to https:// www.regulations.gov. Type the docket number (USCG–2023–0184) in the "SEARCH" box.

If you have questions on this final rule, call or email Mr. Lee D. Soule, Bridge Management Specialist, Ninth Coast Guard District; telephone 216–902–6085, email Lee.D.Soule@uscg.mil.

Revise 33 CFR 117.855 to read as follows:

§ 117.855 Maumee River.

(a) The draw of the CSX Railroad Bridge, mile 1.07, will open on signal, except that from December 15 through March 31 the bridge will require at least 12-hours advance notice. The bridge will operate and maintain a VHF–FM Marine Radio and a telephone number.

(b) The draw of the Wheeling and Lake Erie Railroad Bridge, mile 1.80, will open on signal, except that from December 15 through March 31 the bridge will require at least 12-hours advance notice. The bridge will operate and maintain a VHF–FM Marine Radio.

(c) The draw of the Craig Memorial Bridge, mile 3.30, will open on signal, except that from December 15 through March 31 the bridge will require at least 12-hours advance notice. The bridge will operate and maintain a VHF–FM Marine Radio.

(d) The draw of the Martin Luther King Jr Memorial Bridge, mile 4.30, will open on signal, except that from December 15 through March 31 the bridge will require at least 12-hours advance notice. The bridge will operate and maintain a VHF–FM Marine Radio.

(e) The draw of the Norfolk Southern Railroad Bridge, mile 5.76, will open on signal, except that from December 15 through March 31 the bridge will require at least 12-hours advance notice. The bridge will operate and maintain a VHF–FM Marine Radio and a telephone number.

This rule is effective May 8, 2024

[15/24]

NY - LAKE ERIE – Niagara River – Chart 14833

From June 15 through **September 30, 2024**, between the hours of 0700 and 1600, Monday through Friday. A 100- foot by 34-foot barge will be washing the South Grand Island Bridge at Mile 3.40 and the North Grand Island Bridge at Mile 18, both over the Niagara River. Mariners should avoid passing under clean falling water. The barge will monitor VHF-FM Marine Channel 16 and will make passing arrangements with vessels as needed.

[16/24]

LAKE ERIE – Buffalo Harbor / Black Rock Canal – Chart 14833 – Proposed Bridge Construction

The U.S. Coast Guard is requesting mariner and public input regarding the proposed bulkhead replacement at the Canadian National Railroad Bridge, across the Black Rock Canal, Mile 3.80, in the City of Buffalo, Erie County, New York. Canadian National Railroad proposes to modify the protective bulkhead extending north and south of the existing bridge on each side of the Black Rock Canal. Approximately 70.00-feet of bulkhead lies beneath the existing bridge. The proposed replacement bulkhead would consist of a series of interconnected 2.50-foot diameter steel pipe piles driven into the bedrock immediately waterward of the existing timber and sheet pile bulkhead along the eastern and western shores of the Black Rock Canal. No temporary structures or bridges would be constructed in the waterway. Any in-water work would maintain continuity of navigation and be coordinated with the Coast Guard. The proposed modified bridge would have an unlimited vertical clearance in the open position, 16.10-feet of vertical clearance in the closed position, and a horizontal clearance of 154.00-feet. This would maintain the vertical clearances of the existing structure, but would result in a 6.00-foot reduction of horizontal clearance at or near this mile. The complete public notice including a map of the location, and plans for the proposed bridge can be viewed and printed from the U.S. Coast Guard Navigation Center's web site https://www.navcen.uscg.gov/public-notices-for-bridges-active-bydistrict?district=9&subdistrict=n, or by calling, emailing or mailing a request to the Coast Guard project manager, Mr. Michael Walker, Commander (dpb), Ninth Coast Guard District, 1240 E. 9th St., Room 2047, Cleveland, OH 44199, (216) 902-6087, or michael.o.walker2@uscg.mil. Comments received will be made part of the case record until May 17, 2024.

[16/24]

OH - LAKE ERIE – Cleveland Harbor – Chart 14839

On **July 9, 2024**, between the hours of 0800 and 1800 Columbus Road Bridge at mile 1.93 over the Cuyahoga River will require a 2-hour advance notice for openings while inspectors are working at the bridge. Mariners should provide advance notice directly to the drawtender. [18/24]

DETROIT RIVER - LAKE ST. CLAIR - ST. CLAIR RIVER - RIVER ROUGE

*****REVISED**** MI - DETROIT RIVER – Main Channel – Chart 14848

From November 1, 2022, through **August 18, 2024**, contractors will be constructing the Gordie Howe International Bridge at mile 16.7 over the Detroit River. No equipment will be placed in the water. Overhead work will have temporary steady burning yellow lights to mark new construction. A moving platform with quick flashing red lights and orange or red ball fenders on the bottom four corners with a safety net that hangs approximately 15-feet below low steel will be constructing the bridge. Mariners should avoid passing directly under the platform at any time. Snooper type vehicles will be utilized on the bridge throughout construction. Spotters will warn of approaching vessels and move the man lift to allow vessels to pass. When construction is completed and all equipment removed, the final vertical clearances for the bridge will be 152-feet for the center 100-feet of the navigation channel. No less than 137-feet of vertical clearance will be available at the channel limits. Vertical clearances are based on IGLD85. [47/20] [07/22] [02/24]

LAKE HURON

*****REVISED*****

MI - LAKE HURON - Saginaw River - Chart 14867

From April 19, through **November 30, 2024**, the Independence Street Bridge at Mile 3.88, over the Saginaw River will have two barges 80-foot by 40-foot or smaller working under the bridge. If needed the barges will move with a 2-hour advance notice. Mariners should provide advance notice for the barges by calling 608-425-0171.

[17/23] [47/23] [17/24]

MI - LAKE HURON - Saginaw River - Chart 14867

From April 19 through **November 30, 2024**, the Twin Cities Bicentennial Bridge at Mile 1.30, over the Saginaw River will have two barges 80-foot by 60-foot working under the bridge. If needed the barges will move with a 2-hour advance notice. Mariners should provide advance notice for the barges by calling 608-425-0171.

[15/24]

LAKE MICHIGAN - EAST

MI - LAKE MICHIGAN - Manistee Harbor - Chart 14938

From April 4, through **May 17, 2024**, between the hours of 0700 and 1930, Monday through Saturday, two 30-foot by 40-foot barges will be working at the US 31 Bridge at Mile 1.4 over the Manistee River. The barges will monitor VHF-FM Marine Channel 16 and will move to accommodate vessels if a 30-minute advance notice of arrival is given.

[14/24]

MI - LAKE MICHIGAN - St Joseph River - Chart 14930

On **May 11, 2024**, from 1000 to 1600, the Blossomland/M-63 Bridge at Mile 0.92 and the Twin Cities Bicentennial Bridge at Mile 1.30, over the Saint Joseph River will be secured to masted navigation in conjunction with the Twin Cities Grand Floral Parade. Vessels able to pass under the bridges without an opening may do so at any time.

[05/24]

MI - LAKE MICHIGAN - St Joseph River - Chart 14930

On **July 3, 2024**, from 2100 to 0100, the Blossomland/M-63 Bridge at Mile 0.92 and the Twin Cities Bicentennial Bridge at Mile 1.30, over the Saint Joseph River will be secured to masted navigation in conjunction with the Twin Cities Fourth of July Celebration. Vessels able to pass under the bridge(s) without an opening may do so at any time.

[17/24]

LAKE MICHIGAN – MICHIGAN CITY & INDIANA HARBOR & GARY HARBOR

IL - LAKE MICHIGAN – Indiana Harbor Canal – Chart 14927

From November 2 through **November 17, 2024**, and again from December 7 through **December 21, 2024**, on each Saturday at 0001 through each Sunday at 2359, the Elgin, Joliet, and Eastern Railroad Bridge at Mile 0.68 over the Indiana Harbor Canal will be secured to masted navigation. Vessels able to pass under the bridge without an opening may do so at any time. [52/23]

LAKE MICHIGAN – CALUMET RIVER & LITTLE CALUMET RIVER

*****REVISED*****

IL - LAKE MICHIGAN – Calumet Harbor – Chart 14927

From September 7, 2023, through **December 9, 2024**, scaffolding will be installed under the Indiana Avenue Bridge at Mile 10.80 (CORPS MILE 322.3) over the Little Calumet River that hangs approximately 1-foot below low steel.

[34/23] [19/24]

IL - LAKE MICHIGAN – Calumet Harbor – Chart 14927

From April 29 through **May 4, 2024**, between the hours of 0700 and 1700, daily, a 30-foot Harcon will be inspecting all bridges from the 92nd Street Bridge at Mile 0.76 (CORPS MILE 332.5) to the Torrence Avenue Bridge at Mile 5.26 (CORPS MILE 328.0) over the Calumet River. The Harcon will monitor VHF-FM Marine Channel 16 and will move to accommodate vessels with a 15-minute advance notice. [16/24]

IL - LAKE MICHIGAN – Calumet Harbor – Chart 14927

On **June 4, 2024**, between the hours of 0800 and 1700, divers will be conducting underwater inspections of the 92nd Street Bridge at Mile 0.76 (CORPS MILE 332.4) and the 130th Street Bridge at Mile 6.25 (CORPS MILE 327.0) both over the Calumet River. A 20-foot dive boat will monitor VHF-FM Marine Channel 16 and will alert the divers to approaching vessels.

[18/24]

<u>CHICAGO RIVER – MAIN RIVER CHANNEL, NORTH BRANCH, NORTH SHORE CHANNEL,</u> <u>AND SOUTH BRANCH AND SOUTH FORK OF SOUTH BRANCH</u>

IL - LAKE MICHIGAN – Chicago Harbor – Chart 14927

From April 29 through **May 4, 2024**, between the hours of 0700 and 1700, daily, a 30-foot Harcon will be inspecting all Chicago Highway Bridges. The Harcon will monitor VHF-FM Marine Channel 16 and will move to accommodate vessels with a 15-minute advance notice. [16/24]

IL - LAKE MICHIGAN – Chicago Harbor – Chart 14927

From March 18 through **July 31, 2024**, between the hours of 0600 and 1800 Monday through Saturday, a 125foot by 80-foot barge will be working under the Franklin-Orleans Street Bridge at Mile 1.47 (325.7 CORPS MILE) over the Main Branch of the Chicago River. The barge will move if provided a 1-hour advance notice directly to the barge.

[09/24]

IL - LAKE MICHIGAN – Chicago Harbor – Chart 14927

From April 1 through **June 28, 2024**, between the hours of 0630 and 1730, Monday through Friday, the Lake Shore Drive Bridge at Mile 0.32 (CORPS MILE 326.9) over the Main Branch of the Chicago River will operate one leaf on signal and both leaves will open if a 2-hour advance notice is provided directly to the drawtender. A 40-foot by 40-foot barge will be preforming maintenance under one leaf. [13/24]

IL - LAKE MICHIGAN – Chicago Harbor – Chart 14927

From May 15 through May 23 and again on June 11 and **June 12, 2024**, between the hours of 0800 and 1700, daily, hardhat divers will be inspecting the underwater portions of all the highway bridges over the Chicago River. A 20-foot dive boat will monitor VHF-FM Marine Channel 16 and will alert the divers to approaching vessels. [18/24]

CALUMET SAG CHANNEL

*****REVISED*****

IL - LAKE MICHIGAN – Calumet-SAG Channel – Chart 14927

From February 20, 2024, through **November 1, 2024**, scaffolding that hangs approximately 6-feet below low steel will be installed under one half of the 127th Street Bridge at Mile 18.81 (CORPS MILE 314.2) over the Calumet-SAG Channel. A 40-foot by 50-foot barge will be used at the bridge and will move if provided a 30-minute advance notice of arrival on VHF-FM marine Channel 16. [03/24] [04/24] [10/24]

CHICAGO SANITARY AND SHIP CANAL, KANKAKEE RIVER & ROCK RIVER

(Lake Michigan to Mile 36.2/291.1)

IL - LAKE MICHIGAN – Chicago Sanitary and Ship Canal – Chart 14927

From January 15, through **August 31, 2024**, scaffolding will be installed that hangs approximately 3-feet below low steel of the South-Central Avenue Bridge at mile 11.1 (CORPS MILE 316.2) over the Chicago Sanitary and Ship Canal.

[03/24]

IL - LAKE MICHIGAN – Chicago Sanitary and Ship Canal – Chart 14927

From April 29 through **May 4, 2024**, between the hours of 0700 and 1700, daily, a 30-foot Harcon will be inspecting the South Western Avenue Bridge at Mile 6.7 (CORPS MILE 320.6) and the South California Avenue Bridge at Mile 7.3 (CORPS MILE 320.0) over the Chicago Sanitary and Ship Canal. The Harcon will monitor VHF-FM Marine Channel 16 and will move to accommodate vessels with a 15-minute advance notice. [16/24]

IL - LAKE MICHIGAN – Chicago Sanitary and Ship Canal – Chart 14927

On **June 11, 2024**, between the hours of 0800 and 1700, divers will be inspecting the underwater portions of the South Cicero Avenue Bridge at Mile 10 (CORPS MILE 317.3) the South Kedzie Avenue Bridge at Mile 7.8 (CORPS MILE 319.5), and the South Western Avenue Bridge at Mile 6.7 (CORPS MILE 320.6) over the Chicago Sanitary and Ship Canal. A 20-foot dive boat will monitor VHF-FM Marine Channel 16 and will alert the divers to approaching vessels.

[18/24]

LAKE MICHIGAN – WEST

WI - LAKE MICHIGAN – Milwaukee Harbor – Chart 14924

From March 25 through August 30, 2024, between the hours of 0700 and 1600, Monday through Friday, two

barges 70-feet by 50-feet or smaller will be painting the Holton Street Bridge, mile 2.84, over the Milwaukee River. The barges will move to accommodate vessels if a 2-hour advance notice is provided by calling 262-366-5121.

[11/24]

WI - LAKE MICHIGAN – Milwaukee Harbor – Chart 14924

Citation: 89 FR 24396

The Coast Guard proposes to temporarily modify the operating schedule that governs the Cherry Street Bridge, mile 2.29, over the Milwaukee River to allow contractors to complete an extensive rehabilitation of the bridge. We invite your comments on this proposed rulemaking. If you have questions on this proposed rule, call or email Mr. Lee D. Soule, Bridge Management Specialist, Ninth Coast Guard District; telephone 216-902-6085, email *Lee.D.Soule@uscg.mil*.

(6) The draw of the Cherry Street Bridge, mile 2.29, over the Milwaukee River, will, from July 22, 2024, through October 31, 2024, secure one bridge leaf in the down position and operate the other bridge leaf normally for the passage of vessels. From November 1, 2024, through April 1, 2025, both leaves will be secured in the down position and the bridge will not open for the passage of vessels.

The Coast Guard anticipates that this proposed rule will be effective from July 22, 2024, through November 1, 2025.

You may submit comments identified by docket number USCG-2024-0018 using Federal Decision-Making Portal at <u>https://www.regulations.gov</u>.

Comments and related material must reach the Coast Guard on or before **June 7**, **2024**. [17/24]

LAKE MICHIGAN – Sturgeon Bay Ship Canal – Green Bay – Fox River – Wolf River

WI - LAKE MICHIGAN – Green Bay – Chart 14918

From December 1, 2026, through March 31, 2027, the Tilleman Memorial Bridge at mile 2.27 over the Fox River will be secured to masted navigation. Vessels able to pass under the bridge without an opening may do so at any time.

[49/23]

*****REVISED*****

WI - LAKE MICHIGAN – Fox River – Chart 14916

from October 8, 2026, through **April 8, 2027**, the Wisconsin Street Bridge at mile 56.72 over the Fox River will be secured to masted navigation and scaffolding that hangs approximately 4-feet will be installed under the bridge. Vessels able to pass under the bridge safely, without an opening may do so at any time. [02/24] [03/24]

WI - LAKE MICHIGAN – Green Bay – Chart 14918

From 0500 to 1500 on **May 19, 2024**, the Tilleman Memorial Bridge at Mile 2.27 over the Fox River will be secured to masted navigation in conjunction with the Green Bay Cellcom Marathon. Vessels able to pass under the bridge without an opening may do so at any time.

[05/24]

WI - LAKE MICHIGAN – Green Bay – Chart 14918

From 1300 to 2330 on **July 4, 2024**, the Ray Nitschke Bridge at Mile 1.58 over the Fox River will be secured to masted navigation in conjunction with the City of Green Bay Fourth of July Celebration. Vessels able to pass under the bridge without an opening may do so at any time. [05/24]

WI - LAKE MICHIGAN – Fox River – Chart 14916

On May 6, 2024, between the hours of 0600 and 1430, the Wisconsin Street Bridge at Mile 56.72, over the Fox

River will require a 15-min advance notice for openings. Mariners should provide advance notice directly to the drawtender while inspectors utilize snooper trucks under the bridge. [10/24]

WI - LAKE MICHIGAN – Fox River – Chart 14916

On **May 8, 2024**, between the hours of 0600 and 1430, the Jackson Street Bridge at Mile 56.22, over the Fox River will require a 15-min advance notice for openings. Mariners should provide advance notice directly to the drawtender while inspectors utilize drones under the bridge. [10/24]

WI - LAKE MICHIGAN - Sturgeon Bay - Chart 14919

From May 20 through **May 22, 2024**, between the hours of 0600 and 1430, daily, the Michigan Street Bridge at Mile 4.3, over the Sturgeon Bay Ship Canal will require a 15-min advance notice for openings. Mariners should provide advance notice directly to the drawtender while inspectors utilize drones under the bridge. [10/24]

WI - LAKE MICHIGAN - Sturgeon Bay - Chart 14919

On **May 23, 2024**, between the hours of 0600 and 1430, between the hours of 0600 and 1430, daily, the Maple-Oregon Street Bridge at Mile 4.17, over the Sturgeon Bay Ship Canal will require a 15-min advance notice for openings. Mariners should provide advance notice directly to the drawtender while inspectors utilize snooper under the bridge.

[10/24]

WI - LAKE MICHIGAN - Sturgeon Bay - Chart 14919

From May 20 through **May 22, 2024**, between the hours of 0600 and 1430, daily, the Michigan Street Bridge at Mile 4.3, over the Sturgeon Bay Ship Canal will require a 15-min advance notice for openings. Mariners should provide advance notice directly to the drawtender while inspectors utilize drones under the bridge. [10/24]

WI - LAKE MICHIGAN - Fox River - Chart 14916

On **May 7, 2024**, between the hours of 0600 and 1430, the Congress Street Bridge at Mile 58.04, over the Fox River will require a 15-min advance notice for openings. Mariners should provide advance notice directly to the drawtender while inspectors utilize snooper trucks under the bridge. [10/24]

*****REVISED*****

WI - LAKE MICHIGAN - Fox River - Chart 14916

From April 22 through **May 17, 2024**, between the hours of 0730 to 1900, Monday through Friday two 60-foot by 30-foot or smaller barges will be working at the proposed South Bridge Connector Bridge at mile 9.94 over the Fox River. The barges will monitor VHF-FM Marine Channel 16 and make passing arrangements with other vessels.

[15/24] [15/24]

LAKE SUPERIOR

WI - LAKE SUPERIOR – Duluth-Superior Harbor – Chart 14975

On **July 4, 2024**, between the hours of 1900 to 2330, the Duluth Ship Canal Bridge at mile 0.24 over the Duluth Ship Canal and from 2030 to 2330 the Minnesota Slip Bridge at the mouth of Minnesota Slip, will be secured to masted navigation. Vessels able to pass under either bridge without an opening may do so at any time. A rain date of July 5, 2024, may be authorized.

[05/24]

RAINY LAKE, RAINY RIVER, LAKE OF THE WOODS, WISCONSIN RIVER, MISSISSIPPI RIVER, & RED RIVER OF THE NORTH

		DATE: NOTE: Reports of Delay will be processed only when all items are fully addressed and reports submitted within 15 days of reported delay / difficulty. Attach additional sheets if necessary. hil, and Michael.O.Walker2@uscg.mil es of vessels and persons confidential
		3. INBOUND OUTBOUND
		he following from Coast Pilot 6.***)
		5. WATERWAY
6. MILE MARKER		
		8. DID YOU SIGNAL FOR AN OPENING AT THAT TIME? 🔲 Y 🗌 N
9. HOW DID YOU SIGNAL?		histle, horn, megaphone, hailer, etc.)
(Check all that apply)		g or Light)
		(Specify Frequency)
10. WHEN DID THE BRIDGE REPLY?		ID THE DRAWTENDER SAY?
15. WHAT TIME DID YOU CLEAR? OPEN (e.g. tie up, hold position, use th	usters, return to dock)?	14. WHAT TIME DID YOU START THROUGH? T ACTIONS DID YOU TAKE WHILE YOU WAITED FOR THE BRIDGE TO FECTED MANUEVERABILITY WHILE YOU WAITED?
		NS WERE STOPPED ON THE BRIDGE OR CROSSING THE BRIDGE?
19. PROVIDE ANY ADDITIONAL INFORM	ATION YOU THINK WOU	JLD BE HELPFUL?

(Revised 04/23) NINTH DISTRICT DRAWBRIDGE SIGNALS OR OPERATIONAL DELAYS FORM

(Revised 04/23) NINTH DISTRICT DRAWBRIDGE SIGNALS OR OPERATIONAL DELAYS FORM – ADDITIONAL INFORMATIION PAGE

TO: Comm	nander (dpb)	DATE:
Ninth	Coast Guard District	NOTE: Reports of Delay will be processed only when all items
1240 E	E. 9 th Street – Room 2047b	are fully addressed and reports submitted within 15
Clevela	and, Ohio 44199-2060	days of reported delay / difficulty. Attach additional
Phone	e: (216) 902-6087	sheets if necessary.
Fax: (2	216) 902-6088	
E-Mail	: William.B.Stanifer@uscg.mil, Lee.D.Soule@uscg.mi	, and Michael.O.Walker2@uscg.mil

PLEASE USE THIS FORM TO PROVIDE ANY ADDITIONAL INFORMATION?

YOUR NAME, E-MAIL, PHONE NUMBER, AND ADDRESS:______

SIGNATURE OF REPORTING SOURCE



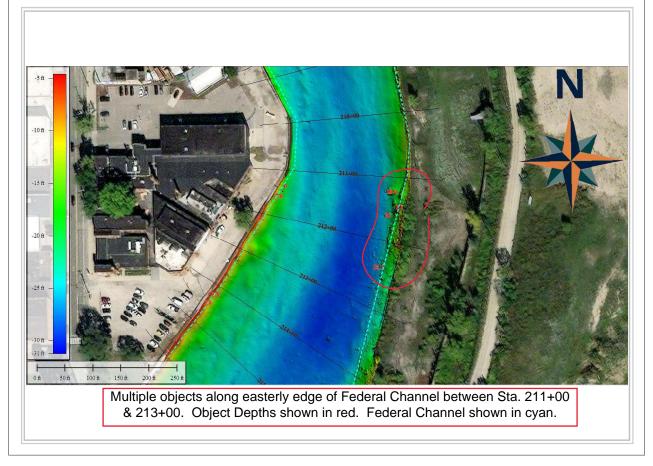
CHANNEL OBSTRUCTION REPORT U.S. Army Corps of Engineers – Buffalo District

PROJECT NAME: Cuyahoga River DATE OBSERVED: 12/07/2023 CREW: D. Banning, D. Bognar

OBJECT: Multiple unknown


LATTITUDE: 41° 29' 23.1785" N LONGITUDE: 81° 41' 54.1661" W

SURVEY DATA



View: NE down channel line

Hypack Channel View



Waterway Analysis and Management System Survey

Name of Waterway: _____

User Information			
Commercial U	ser		
Recreational U			
Number of years i waterway:		•	of years using this
Number of transits	s in the waterway	y per year:	
Number of night the	ransits of waterv	vay:	
Seasonal Dates:	Start:	End:	
Name of Vessel:			
Vessel Description	n:		
Length:	Beam:	Draft:	Gross Tons:
Net Tons:		ht of Eye:	
Cargo Carried:			
Navigational tools			
What area do you navigate:	believe is the mo	ost dangerous or d	ifficult to

Are the floating aids to navigation (lighted and unlighted buoys) adequate for this waterway:

Are the fixed aids to navigation (lights, ranges, lighthouses, daybeacons) adequate for this waterway:

Are the year round and lighted ice buoys adequate:

Are there buoys that you feel should be changed to fixed aids to navigation?

Are there any buoys that could be eliminated from this waterway:

Are there any buoys with sound signals that the bell or gong could be removed:

Are there any areas that require additional aids to navigation in this waterway:

Do the nautical charts, Coast Pilot, and Light List meet your needs for this waterway:_____

Are there private Aids to Navigation that you find misleading or interfere with the current system in the waterway:

Any addition comments on this waterway:

Thank you for taking time to comment on this waterway. Your input as a mariner very valuable to the U. S. Coast Guard in evaluating waterways to make them safe and as easily navigable as possible. Please feel free to contact D09-DG-District-D9-ATON-Support@uscg.mil with any other questions or concerns about any aids to navigation in the Great Lakes. The survey can be mailed to:

Commander (dpw-2) Ninth Coast Guard District 1240 East Ninth Street Cleveland, Ohio 44199