

U.S. Department of Homeland Security

United States Coast Guard

LOCAL NOTICE TO MARINERS

District: 1 Week: 32/23

COASTAL WATERS FROM EASTPORT, MAINE TO SHREWSBURY, NEW JERSEY

- * Unless otherwise indicated, missing and destroyed structures are presumed to be in the immediate vicinity of assigned position. Mariners should proceed with caution.
 - * The Local Notice to Mariners is a weekly edition.
 - * Inquiries, published articles or Information: mail to: D01-SMB-LNM@uscg.mil.
 - * The U.S. Coast Pilot supplements the navigational information shown on nautical charts.
 - * The Coast Pilot, along with its corrections, are available online at https://nauticalcharts.noaa.gov/publications/coast-pilot/index.html.
 - * The Local Notice to Mariners is available online at https://navcen.uscq.gov/local-notices-to-mariners-by-cq-district
 - * Updated Light List is available online: https://navcen.uscg.gov/light-lists.
 - * Weekly updates to all Light Lists: https://navcen.uscg.gov/weekly-light-lists
 - * Information on Private Aids to Navigation is available at: http://www.usharbormaster.com/
 - * Reports of Channel conditions can be found at the Army Corps of Engineers website at: http://www.nan.usace.army.mil/Missions/Navigation/ControllingDepthReports.aspx.
 - * NOAA Chart Corrections and Chart Viewer: https://www.nauticalcharts.noaa.gov
 - * NOAA Tides and Currents can be found at: http://www.tidesandcurrents.noaa.gov/.
 - * Weather: https://www.weather.gov/
- * The United States Coast Guard Navigation Information Service (NIS), operated by the USCG Navigation Center, is staffed 24 hours a day, 7 days a week. The NIS provides information on the current operational status, effective policies, and general information for GPS and DGPS. The NIS also disseminates Safety Broadcasts (BNM), Local Notice to Mariners (LNM), and the latest Notice Advisory to Navstar Users (NANU). NANU notices can be obtained via email subscription through the USCG Navigation Center website: https://navcen.uscg.gov/nanu-information. In addition, the NIS investigates all reports of degradation or loss of GPS, DGPS or AIS service. Users are encouraged to report all degradation or loss of radio navigation services to the NIS via any of the following: Phone: (703) 313-5900, mail to: tis-sg-nisws@uscg.mil, or on the internet at: https://navcen.uscg.gov/.

PLEASE IMMEDIATELY REPORT DISCREPANCIES IN AIDS TO NAVIGATION TO THE NEAREST COAST GUARD UNIT

COMMANDER, FIRST COAST GUARD DISTRICT (dpw)
408 Atlantic Avenue, Boston, Massachusetts 02110-3350
Telephone: (617) 223-8356
24 Hour FAX: (617) 223-8094
http://www.uscg.mil/d1/prevention/Marineinforegulations.asp

All bearings are in degrees TRUE - All times are in Local Time unless otherwise noted.

ABBREVIATIONS

A through H

ADRIFT - Buoy Adrift AICW - Atlantic Intracoastal Waterway Al - Alternating I through O

I - Interrupted ICW - Intracoastal Waterway IMCH - Improper Characteristic P through Z

PRIV - Private Aid Q - Quick R - Red B - Buoy

BKW - Breakwater bl - Blast

BNM - Broadcast Notice to Mariner

bu - Blue C - Canadian CHAN - Channel

CGD - Coast Guard District

C/O - Cut Off CONT - Contour CRK - Creek

CONST - Construction DAYMK/Daymk - Daymark DBN/Dbn - Daybeacon DBD/DAYBD - Dayboard DEFAC - Defaced DEST - Destroyed DISCON - Discontinued DMGD/DAMGD - Damaged

ec - eclipse

EST - Established Aid

ev - every

EVAL - Evaluation

EXT - Extinguished F - Fixed fl - flash

FI - Flashing G - Green

GIWW - Gulf Intracoastal Waterway HAZ - Hazard to Navigation

HBR - Harbor

HOR - Horizontal Clearance

HT - Height

INL - Inlet

INOP - Not Operating INT - Intensity

ISL - Islet Iso - Isophase kHz - Kilohertz LAT - Latitude LB - Lighted Buoy

LBB - Lighted Bell Buoy LHB - Lighted Horn Buoy LGB - Lighted Gong Buoy LONG - Longitude

LNM - Local Notice to Mariners

LT - Light

LT CONT - Light Continuous

LTR - Letter

LWB - Lighted Whistle Buoy LWP - Left Watching Properly

MHz - Megahertz MISS/MSNG - Missing Mo - Morse Code

MRASS - Marine Radio Activated Sound Signal

MSLD - Misleading N/C - Not Charted

NGA - National Geospatial-Intelligence Agency

NO/NUM - Number

NOS - National Ocean Service

NW - Notice Writer **OBSCU - Obscured OBST - Obstruction OBSTR** - Obstruction Oc - Occulting

ODAS - Anchored Oceanographic Data Buoy

RACON - Radar Transponder Beacon

Ra ref - Radar reflector RBN - Radio Beacon REBUILT - Aid Rebuilt RECOVERED - Aid Recovered

RED - Red Buov REFL - Reflective RRL - Range Rear Light RELIGHTED - Aid Relit **RELOC** - Relocated

RESET ON STATION - Aid Reset on Station

RFL - Range Front Light

RIV - River

RRASS - Remote Radio Activated Sound Signal

s - seconds SEC - Section SHL - Shoaling si - silent SIG - Signal SND - Sound

SPM - Single Point Mooring Buoy

SS - Sound Signal STA - Station STRUCT - Structure St M - Statute Mile

TEMP - Temporary Aid Change

TMK - Topmark

TRLB - Temporarily Replaced by Lighted Buoy TRLT - Temporarily Replaced by Light

TRUB - Temporarily Replaced by Unlighted Buoy

USACE - Army Corps of Engineers

W - White Y - Yellow

Additional Abbreviations Specific to this LNM Edition:

SNNE- U.S. Coast Guard Sector Northern New England

SBOS- U.S. Coast Guard Sector Boston

SSENE- U.S. Coast Guard Sector Southeastern New England

SLIS- U.S. Coast Guard Sector Long Island Sound

SNEW- U.S. Coast Guard Sector New York

AIS - Automatic Identification System AtoN - Aids to Navigation

LLNR - Light List Number NM - Nautical Mile

SECTION I - SPECIAL NOTICES

This section contains information of special concern to the Mariner.

NY-NEWTOWN CREEK-MASPETH RECYCLING TRANSFER PIER

The U.S. Army Corps of Engineers (USACE) has issued a public notice to construct a fixed pier structure to provide waterfront upgrades to facilitate loading and unloading of material from barges at the project site. The applicant expects the anticipated typical transient barge to extend 40 feet into the Federal channel. Comments are due to the USACE by August 31, 2023. Please send all comments and questions concerning this application to Christopher.W.Minck@usace.army.mil. The detailed Public Notice has been published on the New York District, USACE website at: https://www.nan.usace.army.mil/Missions/Regulatory/Regulatory-Public-Notices/Article/3474838/nan-2023-00140-emi/. A copy of this public notice may also be obtained by emailing Mr. Christopher Minck at Christopher.W.Minck@usace.army.mil

National Navigation Safety Advisory Committee; Vacancies

The U.S. Coast Guard seeks applications to fill two member vacancies on the National Navigation Safety Advisory Committee (Committee). This Committee advises the Secretary of Homeland Security and the Coast Guard on matters relating to maritime collisions, allisions, and groundings; Inland Rules of the Road; International Rules of the Road; navigation regulations and equipment, routing measures, marine information, and aids to navigation systems. DATES: Completed applications should reach the U.S. Coast Guard on or before October 6, 2023. ADDRESSES: Applications must include: (a) a cover letter expressing interest in an appointment to the National Navigation Safety Advisory Committee, (b) a resume detailing the applicant's relevant experience for the position applied for, and (c) a brief biography. Applications should be submitted via email with subject line "NNAVSAC Committee Application" to George.H.Detweiler@uscg.mil. FOR FURTHER INFORMATION CONTACT: Mr. George Detweiler, Alternate Designated Federal Officer of the National Navigation Safety Advisory Committee; telephone 202-372-1566 or email at George.H.Detweiler@uscg.mil. Additional information is available in the Federal Register Notice here (https://www.govinfo.gov/content/pkg/ FR-2023-08-07/pdf/2023-16749.pdf).

LNM: 32/23

LNM: 32/23

CAUTION TO BE USED IN RELIANCE UPON AIDS TO NAVIGATION

The aids to navigation depicted on charts comprise a system of fixed and floating aids with varying degrees of reliability. Therefore, prudent mariners will not rely solely on any single aid to navigation, particularly a floating aid. With respect to buoys, the buoy symbol is used to indicate the approximate position of the buoy body and the sinker, which secures the buoy to the seabed. The approximate position is used because of practical limitations in positioning and maintaining buoys and their sinkers in precise geographical locations. These limitations include, but are not limited to, inherent imprecision's in position fixing methods, prevailing atmospheric and sea conditions, the slope of and the material making up the seabed, the fact that buoys are moored to sinkers by varying lengths of chain, and the fact that buoy body and/or sinker positions are not under continuous surveillance but are normally checked only during periodic maintenance visits which often occur more than a year apart. The position of the buoy body can be expected to shift inside and outside the charting symbol due to the forces of nature. The mariner is also cautioned that buoys are liable to be carried away, shifted, capsized, sunk, etc. Lighted buoys may be extinguished or sound signals may not function as the result of ice, running ice or other natural causes, collisions, or other accidents. For the foregoing reasons, a prudent mariner must not rely completely upon the position or operation of floating aids to navigation, but will also utilize bearings from fixed objects and aids to navigation on shore. Further, a vessel attempting to pass close aboard always risks collision with a yawing buoy or with the obstruction the buoy marks.

LNM: 29/22

INTERFERENCE WITH AIDS TO NAVIGATION

14 USC 543. It shall be unlawful for any person, or public body, or instrumentality, excluding the armed forces, to remove, change the location of, obstruct, willfully damage, make fast to, or interfere with any aid to navigation established, installed, operated, or maintained by the Coast Guard pursuant to section 541 of this title, or with any aid to navigation lawfully maintained under authority granted by the Coast Guard pursuant to section 542 of this title, or to anchor any vessel in any of the navigable waters of the United States so as to obstruct or interfere with range lights maintained therein. Whoever violates the provisions of this section shall be guilty of a misdemeanor and shall be fined not more than \$1,500 for each offense. Each day during which such violation shall continue shall be considered as a new offense.

LNM: 29/22

U.S. COAST GUARD AUXILIARY - PUBLIC EDUCATION CLASSES - FIND BY ZIPCODE

The National Public Education Calendar Database provides a single, unified national database that holds and displays all public education courses taught by our various flotillas nationwide. In addition, a Zip Code search permits members of the general public to enter a Zip Code of interest, and find all public education courses being taught within a selected distance from that Zip Code. http://www.cgaux.org/boatinged/class_finder/index.php

LNM: 29/22

**** CANCELLATION OF NOAA PAPER AND RASTER NAUTICAL CHARTS****

The National Oceanic and Atmospheric Administration (NOAA) is undertaking a multi-year program to end production and maintenance of its suite of over 1,000 traditional paper nautical charts and all associated raster chart products and services, including: Print-on-Demand (POD) paper nautical charts, Full-size chart PDF files, BookletChart™ PDF files, NOAA raster navigational charts (NOAA RNC®), the NOAA RNC tile service, and the online RNC viewer.

Six months notice of the intent to cancel a specific chart is provided in a "Last Edition" notice. The final cancellation of a chart is made in a "Canceled" notice. Both types of notices will appear in LNM Section IV, "Chart Correction." A comprehensive list of all canceled NOAA charts is available at: http://www.charts.noaa.gov/MCD/Dole.shtml.

Traditional paper nautical chart production is ending to enable the creation and maintenance of larger scale, more up-to-date, higher quality coverage of NOAA's electronic navigational chart (NOAA ENC®) product. This will significantly enhance the amount of charted detail available to mariners. More information about NOAA's program to sunset traditional paper charts is on the NOAA Coast Survey website at: https://nauticalcharts.noaa.gov/charts/farewell-to-traditional-nautical-charts.html

An online NOAA Custom Chart application at: https://devgis.charttools.noaa.gov/pod is available to create chart images from ENC data, which may then be printed. Notices to Mariners will not be issued for NOAA Custom Charts.

LNM: 11/21

SAFETY NOTICE - NAVIGATIONAL RANGE AND SECTOR LIGHTS ON ELECTRONIC CHARTS

The U.S. Coast Guard has become aware that the Range and Sector Light Characteristic labels are not displayed on Electronic Navigational Charts (ENCs) when used in an Electronic Chart Display and Information System (ECDIS) due to limitations of the S-52 ECDIS display specification. Mariners may query the ENC data directly within ECDIS or refer to the Light List for complete information on Range and Sector Light Characteristics.

LNM: 39/22

NOTICE TO ALL PRIVATE BOATS AT SEA

United States laws and regulations require that ALL private boats arriving from a foreign port or place MUST report to the Bureau of Customs and Border Protection IMMEDIATELY upon their arrival into the United States. Every person entering the United States must be seen in person for immigration purposes by a Customs and Border Protection officer, except those participating in the I-68 -Canadian Border Boat Landing Program-. However, holders of form I-68 are still required to report their arrival into the United States to the Bureau of Customs and Border Protection. Masters and passengers must provide proof of citizenship or legal immigration status, and be in possession of a valid passport and visa, if required. Citizens of countries that are participants in the Visa Waiver Program are not eligible to seek admission to the United States under that program via private vessel. Once your boat is anchored or tied, you are considered to have entered the United States. No one may leave the vessel until Customs and Border Protection grants permission. The only exception to this requirement is to report arrival. In order to fulfill the requirement to immediately report a private boat arrival, the master of the vessel must contact the nearest Customs and Border Protection Office, or if the arrival occurs after business hours, the nearest 24 hour port of entry. Upon reporting, you may be required to proceed to a staffed port for inspection by Customs and Border Protection. Failure to comply with these requirements could result in serious criminal and civil penalties, including seizure of the boat. International mariners are urged to report any suspicious or illegal activity to the Bureau of Customs and Border Protection at 1-800-BE-ALERT.

LNM: 13/18

US NOTICE TO MARINERS (NTM)

The US Notice to Mariners provides timely marine safety information for the correction of all US Government navigation charts and publications from a wide variety of sources both foreign and domestic. To ensure the safety of life at sea, the information published in the Notice to Mariners is designed to provide for the correction of unclassified nautical charts, the Unclassified NGA/DLIS Catalog of Hydrographic Products, United States Coast Pilots, NGA List of Lights, USCG Light Lists, and other related nautical publications produced by NGA, NOS and the U.S. Coast Guard. The US Notice to Mariners will contain only those chart corrections of interest to ocean going vessels. It is available online at http://msi.nga.mil/NGAPortal/MSI.portal?_nfpb=true&_pageLabel=msi_portal_page_61. NTM 01 – Special Paragraphs includes information on: America's Waterway Watch program asking those who work, live, or recreate on or near the water to be aware of suspicious activity, The Prudent Mariner and the use of floating Aids to Navigation, and Northern Right Whales.

LNM: 13/18

RNM Ref

I NM St

I NM End

Chart No.

SECTION II - DISCREPANCIES

This section lists all reported and corrected discrepancies related to Aids to Navigation in this edition. A discrepancy is a change in the status of an aid to navigation that differs from what is published or charted.

Status

DISCREPANCIES (FEDERAL AIDS)

Aid Name

LINR

LLNR	Aid Name	Status	Chart No.	BNM Ref.	LNM St	LNM End
295	Cape Ann Light	SS INOP	13260	SBOS-055-23	27/23	
1005	Cobscook Bay Buoy 5	MISSING/HAZ NAV	13396	SNNE-024-23	12/23	
1050	Morton Ledge Buoy 2	OFF STA	13394	SNNE-072-23	28/23	
1125	Seal Cove Ledge Buoy 2	SINKING	13326	SNNE-050-23	21/23	
1145	Avery Rock Light AR	DAYMK MISSING	13326	SNNE-139-20	44/20	
1210	Middle Back Rock Daybeacon	DAYMK MISSING	13326	SNNE-008-23	04/23	
1280	Gilchrist Rock Daybeacon 3	DAYMK MISSING	13326	SNNE-007-23	04/23	
1855	Turtle Island Ledge Gong Buoy 2	OFF STA/HAZ NAV	13322	SNNE-028-22	14/23	
1925	Grindstone Ledge Daybeacon	LT IMCH/STRUCT DMGD	13322	SNNE-029-23	28/22	
2335	Bass Harbor Head Light	LT EXT	13313	SNNE-064-23	23/23	
2350	Weaver Ledge Buoy 1	HAZ NAV/SINKING	13313	SNNE-020-23	09/23	
3325	Saddleback Ledge Light	LT EXT	13303	SNNE-076-23	29/23	
3610	Penobscot River Lighted Buoy 6	LT IMCH	13309	SNNE-041-23	19/23	
4100	Drunkard Ledge Daybeacon	DAYMK IMCH	13308	SNNE-037-18	11/18	
4115	Shag Rock Daybeacon 9	STRUCT DEST/DAYMK MISSING	13307	SNNE-016-22	05/22	
4270	Porterfield Ledge Daybeacon	DAYMK DMGD	13307	SNNE-089-20	30/20	
4280	Lowell Rock Light 2	LT EXT	13307	SNNE-082-23	31/23	
4605	Hurricane Ledge Buoy 6	MISSING/HAZ NAV	13303	SNNE-088-23	31/23	
4780	Marshall Point Light	LT EXT	13301	SNNE-084-23	31/23	
5260	Hypocrite Ledge Daybeacon H	DAYMK DMGD	13293	SNNE-079-20	28/20	

6250	Upper Kennebec River Buoy 20	MISSING/TRUB	13298	SNNE-059-23	22/23
6720	Merriconeag Sound Approach Daybeacon 10	DAYMK IMCH	13290	SNNE-044-19	35/17
7690	Diamond Island Ledge Light	LT EXT	13292	SNNE-051-23	21/23
7990	Saco River Daybeacon 5B	DAYMK MISSING	13287	SNNE-062-23	23/23
8120	Goat Island Daybeacon 8	MISSING/HAZ NAV	13286	SNNE-167-22	01/23
8155	Fishing Rock Daybeacon F	DAYMK MISSING	13286	SNNE-043-19	19/17
8185	Kennebunk River Buoy 9	OFF STA	13286	SNNE-091-23	32/23
8545	Piscataqua River Buoy 16	MISSING/HAZ NAV	13285	SNNE-090-23	32/23
8920	Hampton Harbor Channel Approach Lighted Bell Buoy 2	LT EXT	13260	SBOS-070-23	24/23
9340	Bass Rock Daybeacon BR	DAYMK MISSING	13282	SBOS-075-22	34/22
9840	Dodge Rock Daybeacon 2	MISSING/HAZ NAV		SBOS-118-21	45/21
9990	Whaleback Daybeacon 8	DAYMK MISSING/STRUCT DMGD		SBOS-089-22	41/22
10025	Bowditch Ledge Daybeacon	STRUCT DEST	13276	SBOS-185-18	47/18
10152	Endeavors Rock Daybeacon	DAYMK MISSING	13276	SBOS-035-23	15/23
10545	Joe Beach Isolated Danger Buoy DJB	SINKING		SBOS-071-23	32/23
12565	Plymouth Bay Channel Lighted Buoy 5	LT EXT		SBOS-058-23	28/23
12580	Duxbury Pier Light	SS INOP		SBOS-061-23	30/23
16880	New Bedford Channel Lighted Buoy	BUOY DMGD	13232	None	32/23
21085	14 Plum Gut Lighted Bell Buoy 2PG	MISSING/HAZ NAV	12358	SLIS-183-23	31/23
21185	Branford Reef Light	DAYMK DMGD	12373	SLIS-120-22	25/22
21825	New London Ledge Light	LT EXT	13213	SLIS-196-23	32/23
21840	Frank Ledge Buoy F	HAZ NAV/SINKING	13213	SLIS-164-23	29/23
22070	Thames River Buoy 16	OFF STA		SLIS-170-23	30/23
22940	Connecticut River Light 48	STRUCT DMGD/TRUB	12377	SLIS-238-18	48/18
23065	Connecticut River Lighted Buoy 72	OFF STA/HAZ NAV	12377	SLIS-178-23	30/23
23070	Connecticut River Buoy 73	MISSING/HAZ NAV	12377	SLIS-179-23	30/23
23125	Connecticut River Buoy 90	MISSING/HAZ NAV	12377	SLIS-180-23	30/23
23165	Connecticut River Light 102	LT EXT/DAYMK IMCH	12378	SLIS-109-23	25/23
23190	Connecticut River Light 107	LT EXT/DAYMK IMCH	12378	SLIS-108-23	25/23
23300	Connecticut River Light 135	STRUCT DMGD	12378	SLIS-110-23	25/23
24671	Black Rock Lighted Danger Buoy	LT EXT/TRUB	12364	SLIS-049-23	13/23
25660	West Rock Obstruction Buoy	LT IMCH/TRLB	12367	SNY-137-23	24/23
26020	Eastchester Bay Channel Buoy 6	OFF STA/TRUB	12366	SNY-117-23	22/23
26160	Port Jefferson Front Range Light	LT EXT	12362	SLIS-088-23	23/23
26870	Cold Springs Harbor Light	LT EXT	12365	SLIS-124-23	26/23
27565	Bronx River Channel Buoy 4	MISSING/HAZ NAV	12339	SNY-054-23	10/23
27575	Bronx River Channel Buoy 6	MISSING/HAZ NAV	12339	SNY-055-23	10/23
27700	Plum Gut Lighted Bell Buoy 2PG	MISSING/HAZ NAV	12358	SLIS-183-23	31/23
28250	Shelter Island Sound South	HAZ NAV/SINKING	12358	SLIS-195-23	32/23
28395	Channel Buoy 6 Shelter Island Sound South Channel Buoy 12	MISSING/TRUB	12358	SLIS-073-23	21/23
31215	State Boat Channel Light 25	LT IMCH		SLIS-112-23	25/23
34750	North Channel Lighted Buoy 24	MISSING/HAZ NAV	12350	SNY-232-23	32/23
34785	Ambrose Channel Lighted Whistle Buoy	RAC INOP	12326	SNY-045-23	09/23
35070	Romer Shoal Light	LT IMCH	12401	SNY-239-23	32/23
35135	Sandy Hook Channel Range Front Light	RAC INOP	12401	SNY-033-23	07/23
35140	Sandy Hook Channel Range Rear Light (East Section)	LT EXT	12401	SNY-034-23	07/23

35517	Great Kills Danger Buoy	OFF STA/HAZ NAV	12331	SNY-233-23	32/23
35660	Naval Weapon Station Earle Security Zone Lighted Buoy 1	LT EXT	12401	SNY-038-20	17/20
35745	Shrewsbury River Channel Lighted Buoy 3	MISSING	12327	SNY-240-23	32/23
35760	Shrewsbury River Channel Buoy 6	HAZ NAV/SINKING	12401	SNY-224-23	31/23
37208	Claremont Terminal Channel Lighted Buoy 8	SINKING	12334	SNY-127-23	23/23
	Black Rock Daybeacon	DAYMK MISSING	12364	SLIS-082-21	25/21

DISCREPANCIES (FEDERAL AIDS) CORRECTED

LLNR	Aid Name	Status	Chart No.	BNM Ref.	LNM St	LNM End
3090	Field Ledge Buoy 27	WATCHING PROPERLY	13315	SNNE-089-23	32/23	32/23
3150	Midchannel Ledge Buoy 10	WATCHING PROPERLY	13315	SNNE-087-23	31/23	32/23
5250	Thread Of Life Buoy 3	WATCHING PROPERLY	13293	SNNE-085-23	31/23	32/23
9220	Merrimack River Buoy 51	WATCHING PROPERLY		SBOS-057-23	28/23	32/23
9265	Merrimack River Buoy 67	WATCHING PROPERLY		SBOS-066-23	30/23	32/23
10865	Boston Main Channel Lighted Buoy 1	WATCHING PROPERLY	13272	SBOS-068-23	31/23	32/23
10890	Boston Main Channel Light 5	WATCHING PROPERLY	13272	SBOS-069-23	32/23	32/23
12325	New Inlet Lighted Bell Buoy 1	WATCHING PROPERLY		SBOS-060-23	29/23	32/23
18870	Mount Hope Bay Buoy 7	WATCHING PROPERLY	13226	SENE-147-23	32/23	32/23
19450	Point Judith Light	WATCHING PROPERLY	13205	SENE-139-23	32/23	32/23
19795	Watch Hill Light	WATCHING PROPERLY	13205	SENE-121-23	29/23	32/23
22665	Connecticut River Lighted Buoy 26	WATCHING PROPERLY	12375	SLIS-193-23	32/23	32/23
23105	Connecticut River Buoy 86	WATCHING PROPERLY	12377	SLIS-167-23	30/23	32/23
23120	Connecticut River Buoy 89	WATCHING PROPERLY	12377	SLIS-167-23	30/23	32/23
24815	Georges Rock Lighted Buoy 1	WATCHING PROPERLY	12368	SLIS-182-23	31/23	32/23
28910	Flanders Bay Lighted Buoy 4	WATCHING PROPERLY	12358	SLIS-191-23	32/23	32/23
29175	Fire Island Inlet Lighted Buoy 13	WATCHING PROPERLY		SLIS-192-23	32/23	32/23
34790	West Bank Front Range Light	WATCHING PROPERLY	12402	SNY-236-23	32/23	32/23
37315	Kill Van Kull Channel Lighted Buoy 14	WATCHING PROPERLY	12333	SNY-231-23	31/23	32/23

DISCREPANCIES (PRIVATE AIDS)

LLNR	Aid Name	Status	Chart No.	BNM Ref.	LNM St	LNM End
305	Thacher Island North Light	LT EXT		SBOS-066-22	31/22	
368	Neptune LNG Deepwater Port Lighted Buoy North A1	LT EXT	13260	SBOS-063-22	30/22	
654.5	Block Island Wind Farm WTG-3 Fog Horn	SS INOP	13205	None	34/22	
7740	Mill Cove Daybeacon 1	LT IMCH	13292	SNNE-084-22	27/22	
11020	Island End River Daybeacon 6	DAYMK MISSING	13272	SBOS-0057-21	25/21	
11441	Georges Island Lighted Hazard Buoy A	MISSING/HAZ NAV		SBOS-0079-21	32/21	
15112	Falmouth Inner Harbor Light 2	LT EXT		SENE-151-23	32/23	
18196.2	Bristol Harbor West Channel Buoy 3	OFF STA	13224	SENE-097-23	27/23	
18785	Mount Hope Bay Bridge Racon	RAC INOP	13226	SENE-063-23	20/23	
18910	Brayton Point Channel Lighted Buoy 3	HAZ NAV/SINKING	13227	SENE-137-23	32/23	
18930	Braga Bridge Sound Signal	SS INOP		SENE-001-23	02/23	
22710	Hamburg Cove Entrance Buoy 4	OFF STA	12375	SLIS-097-23	25/23	
22720	Hamburg Cove Entrance Buoy 6	OFF STA	12375	SLIS-104-23	25/23	
22745	Hamburg Cove Daybeacon 15	OFF STA	12375	SLIS-105-23	25/23	
22750	Hamburg Cove Daybeacon 17	OFF STA	12375	SLIS-106-23	25/23	
22755	Hamburg Cove Daybeacon 19	OFF STA	12375	SLIS-107-23	25/23	

27246.2	East River Regulatory Light C	STRUCT DEST	12339	None	11/21
27246.4	East River Regulatory Light E	OFF STA/HAZ NAV	12339	None	11/21
28530	Corey Creek Entrance Buoy 6	MISSING/HAZ NAV	12358	SLIS-173-23	30/23
29640	Fox Creek Channel Lighted Buoy 9	OFF STA		SLIS-152-23	28/23
29797	Mud Creek Buoy 4	OFF STA		SLIS-153-23	28/23
29925	Barrett Beach Lighted Buoy 4	OFF STA/HAZ NAV		SLIS-190-23	31/23
30360	Seatuck Cove Buoy 6	OFF STA		SLIS-042-23	12/23
33785	North Channel Buoy 19	MISSING		SLIS-127-23	26/23
33805	North Channel Buoy 25	MISSING		SLIS-128-23	26/23
33827	North Channel Buoy 31	MISSING		SLIS-130-23	26/23
33830	North Channel Light 32	MISSING		SLIS-129-23	26/23
33832	North Channel Buoy 33	MISSING		SLIS-131-23	26/23
34150	Carman Creek Daybeacon D6	DAYMK MISSING		SLIS-133-23	26/23
34155	Carman Creek Daybeacon D8	DAYMK MISSING		SLIS-125-23	26/23
34160	Carman Creek Daybeacon D10	DAYMK MISSING		SLIS-126-23	26/23
34200	Massapequa Cove Daybeacon 4	DAYMK DMGD		SLIS-123-23	15/22
35006	Ellis Island Security Zone Buoy ELSZ1	MISSING	12334	SNY-167-21	24/21
35006.1	Ellis Island Security Zone Buoy ELSZ2	MISSING/HAZ NAV	12334	SNY-168-21	24/21
35006.6	Ellis Island Security Zone Buoy ELSZ7	MISSING/HAZ NAV	12334	SNY-169-21	24/21
35006.9	Ellis Island Security Zone Buoy ELSZ10	MISSING/HAZ NAV	12334	SNY-170-21	24/21
35025	Highlands Light	LT IMCH	12327	SNY-381-20	46/20
36675	Maurer Rock Lighted Buoy A	OFF STA	12331	SNY-181-23	27/23
36680	Maurer Rock Lighted Buoy B	OFF STA/HAZ NAV	12331	SNY-307-22	28/22
37247	Liberty Island Security Zone Buoy LISZ1	OFF STA	12334	SNY-131-23	23/23
37247.1	Liberty Island Security Zone Buoy LISZ2	MISSING/HAZ NAV	12334	SNY-346-22	31/22
37247.2	Liberty Island Security Zone Buoy LISZ3	MISSING/HAZ NAV	12334	SNY-346-22	31/22
37374	Shooters Island South Channel Wreck	MISSING/HAZ NAV	12333	SNY-152-20	22/20
37910	Lighted Buoy WR1 Greens Cove Channel Lighted Buoy 1	OFF STA/HAZ NAV	12343	SNY-035-22	04/22

DISCREPANCIES (PRIVATE AIDS) CORRECTED

LLNR	Aid Name	Status	Chart No.	BNM Ref.	LNM St	LNM End
28977	Peconic River Lighted Buoy 3	WATCHING PROPERLY	12358 SI	IS-194-23	32/23	32/23
34335	Outfall Gate House Light	WATCHING PROPERLY	12350 St	NY-385-20	47/20	32/23

SECTION III - TEMPORARY CHANGES and TEMPORARY CHANGES CORRECTED

This section contains temporary changes and corrections to Aids to Navigation for this edition. When charted aids are temporarily relocated for dredging, testing, evaluation, or marking an obstruction, a temporary correction shall be listed in Section IV giving the new position.

TEMPORARY CHANGES

LLNR	Aid Name	Status	Chart No.	BNM Ref.	LNM St	LNM End
665	NOAA Data Lighted Buoy NOAA 44017	DISCONTINUED	13205	SNY-010-23	10/23	

8	328	WHOI Research Lighted Buoy Pioneer PMUI	DISCONTINUED FOR DREDGING	12300	SENE-202-20	50/20
6	5345	Upper Kennebec River Buoy 47A	DISCONTINUED	13298	SNNE-075-23	28/23
6	6350	Upper Kennebec River Buoy 47B	DISCONTINUED	13298	SNNE-075-23	28/23
6	6355	Upper Kennebec River Buoy 48	DISCONTINUED	13298	SNNE-075-23	28/23
6	5357	Upper Kennebec River Buoy 48A	DISCONTINUED	13298	SNNE-075-23	28/23
6	5360	Upper Kennebec River Buoy 49	DISCONTINUED	13298	SNNE-075-23	28/23
6	5365	Upper Kennebec River Buoy 51	DISCONTINUED	13298	SNNE-075-23	28/23
6	5370	Upper Kennebec River Buoy 53	DISCONTINUED	13298	SNNE-075-23	28/23
6	5375	Upper Kennebec River Channel Buoy 54	DISCONTINUED	13298	SNNE-075-23	28/23
6	5380	Upper Kennebec River Channel Buoy 55	DISCONTINUED	13298	SNNE-075-23	28/23
6	5385	Upper Kennebec River Channel Buoy 61	DISCONTINUED FOR DREDGING	13298	SNNE-059-23	28/23
6	5390	Upper Kennebec River Channel Buoy 63	DISCONTINUED	13298	SNNE-059-23	28/23
6	5395	Upper Kennebec River Channel Buoy 64	DISCONTINUED	13298	SNNE-059-23	28/23
6	5400	Upper Kennebec River Channel Buoy 68	DISCONTINUED	13298	SNNE-059-23	28/23
6	5403	Upper Kennebec River Channel Buoy 68A	DISCONTINUED	13298	SNNE-059-23	28/23
6	5405	Upper Kennebec River Channel Buoy 68B	DISCONTINUED	13298	SNNE-059-23	28/23
6	5410	Upper Kennebec River Channel Buoy 70	DISCONTINUED	13298	SNNE-059-23	28/23
6	5415	Upper Kennebec River Channel Buoy 72	DISCONTINUED	13298	SNNE-059-23	28/23
6	6420	Upper Kennebec River Channel Buoy 74	DISCONTINUED	13298	SNNE-059-23	28/23
6	5425	Upper Kennebec River Channel Buoy 75	DISCONTINUED	13298	SNNE-059-23	28/23
6	6430	Upper Kennebec River Channel Buoy 79	DISCONTINUED	13298	SNNE-059-23	28/23
6	5435	Upper Kennebec River Channel Buoy 82	DISCONTINUED	13298	SNNE-074-23	28/23
1	10065	Abbot Rock Daybeacon	DISCONTINUED	13276	NONE	06/23
1	10265	Lobster Rocks Daybeacon 13A	DISCONTINUED	13276	NONE	06/23
1	10505	Middle Ground Buoy 4	DISCONTINUED		SBOS-078-22	34/22
1	10910	Boston Main Channel Lighted Buoy 10	RELOCATED FOR DREDGING	13272	SBOS-084-21	33/21
1	12275	Old Scituate Light	DISCONTINUED		NONE	38/22
1	19800	URI Coastal Monitoring Lighted Research Buoy	DISCONTINUED	13205	NONE	38/20
2	20367	Pawcatuck River Channel Daybeacon 23	DISCONTINUED FOR DREDGING		SLIS-206-15	18/15
	27756	Acabonack Harbor Entrance Buoy 1	DISCONTINUED FOR DREDGING		NONE	20/20
	27756.5	Acabonack Harbor Entrance Buoy 2	DISCONTINUED FOR DREDGING		NONE	20/20
	27757	Acabonack Harbor Entrance Buoy 3	DISCONTINUED FOR DREDGING DISCONTINUED FOR		NONE	20/20
	27757.5	Acabonack Harbor Entrance Buoy 4	DREDGING DISCONTINUED		NONE	20/20
	30300	Moriches Bay Buoy 17			SLIS-0015-21	08/21
	30303	Moriches Bay Buoy 17A	DISCONTINUED		SLIS-0015-21	08/21
	30305	Moriches Bay Lighted Buoy 18	DISCONTINUED		SLIS-0015-21	08/21
	30315	Moriches Bay Buoy 21	DISCONTINUED		NONE	10/21
	30320	Moriches Bay Buoy 20	DISCONTINUED		SLIS-0015-21	08/21
	30335	Moriches Bay Buoy 26	DISCONTINUED		NONE	10/22
	30340	Moriches Bay Buoy 27	DISCONTINUED		NONE	19/20
3	30341	Moriches Bay Buoy 28	DISCONTINUED		NONE	19/20

	30365	Moriches Bay Lighted Buoy 29	DISCONTINUED		NONE	19/20
	35157	Sandy Hook Channel Lighted Buoy 11A	DISCONTINUED FOR DREDGING	12401	SNY-391-21	43/21
	35685	Naval Weapon Station Earle Security Zone Lighted Buoy 6	RELOCATED FOR DREDGING	12401	SNY-340-22	31/22
	35755	Shrewsbury River Channel Lighted Buoy 5	DISCONTINUED	12325	SNY-210-23	30/23
		Milton Harbor Buoy 10	DISCONTINUED FOR DREDGING	12367	SNY-431-21	52/21
		Milton Harbor Buoy 11	DISCONTINUED FOR DREDGING	12367	SNY-137-22	15/22
		Milton Harbor Buoy 12	DISCONTINUED FOR DREDGING	12367	SNY-253-22	23/22
		Milton Harbor Buoy 13	DISCONTINUED FOR DREDGING	12367	SNY-253-22	23/22
		Milton Harbor Buoy 14	DISCONTINUED FOR DREDGING	12367	SNY-235-22	23/22
		Milton Harbor Buoy 5	DISCONTINUED FOR DREDGING	12367	SNY-253-22	23/22
		Milton Harbor Buoy 6	DISCONTINUED FOR DREDGING	12367	SNY-253-22	23/22
		Milton Harbor Buoy 8	DISCONTINUED FOR DREDGING	12367	SNY-137-22	15/22
		Milton Harbor Buoy 9	DISCONTINUED FOR DREDGING	12367	SNY-434-21	52/21
2.4	RY CHANGE	S CORRECTED				

TEMPORARY CHANGES CORF

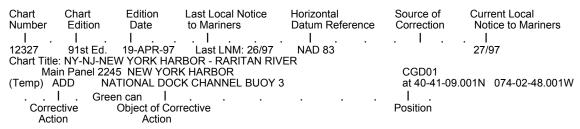
LLNR	Aid Name	Status	Chart No.	BNM Ref.	LNM St LNM End

None

SECTION IV - CHART CORRECTIONS

This section contains corrections to federally and privately maintained Aids to Navigation, as well as NOS corrections.

This section contains corrective actions affecting chart(s). Corrections appear numerically by chart number, and pertain to that chart only. It is up to the mariner to decide which chart(s) are to be corrected. The following example explains individual elements of a typical chart correction.



(Temp) indicates that the chart correction action is temporary in nature. Courses and bearings are given in degrees clockwise from 000 true. Bearings of light sectors are toward the light from seaward. The nominal range of lights is expressed in nautical miles (NM) unless otherwise noted. 12300 01-JUN-12 **NAD 83**

Last LNM: 38/20 ChartTitle: Approaches to New York, Nantucket Shoals to Five Fathom Bank 32/23

Main Panel 6	66 NY APPROACHES - NAN	ITUCKET SHOALS T	O FIVE FATHOM BANK	. Page/Side: N/A CGD01	
ADD	South Fork WTG AM05 Yellow Q Y 70 Ft			at 41-06-31.782N	071-11-23.401W
ADD	South Fork WTG AM06 Yellow Q Y 70 Ft			CGD01 at 41-06-33.151N	071-10-09.129W
ADD	South Fork WTG AM08 Yellow Q Y 70 Ft			CGD01 at 41-06-33.610N	071-07-30.140W
ADD	South Fork WTG AN05 Yellow Q Y 70 Ft			CGD01 at 41-05-31.652N	071-11-25.986W
ADD	South Fork WTG AP07 Yellow Q Y			CGD01 at 41-04-34.616N	071-08-45.373W
ADD	70 Ft South Fork WTG AP09 Yellow Q Y			CGD01 at 41-04-39.001N	071-06-06.796W
ADD	70 Ft Vineyard Wind 1 WTG AQ3: Yellow Q Y 70 Ft	3		CGD01 at 41-04-13.102N	070-27-44.676W
	Ed. 01-MAR-17 I And Shrewsbury Rivers	Last LNM: 13/17	NAD 83		32/23
ADD	92 NAVESINK AND SHREW Lower Left of Chart: This is		•	NOS 	
LAST EDITIO	canceled on 31-Jan-24. No new editions of chart 12 31-Jan-24. Comparable or I (ENC) coverage is available Nautical Charts" in Section NOAA charts is at https://w	arger scale Electronic . See "Cancellation of I of this LNM for deta	Navigational Chart NOAA Paper and Raster ils. A list of all canceled	NOS 	
ChartTitle: Approach	d Ed. 01-JAN-16 I nes to New York Fire Island I 90 APPROACHES TO NEW		NAD 83 LIGHT TO SEA GIRT. F		32/23
LAST EDITIO	N No new editions of chart 12 30-Aug-23. Comparable or (ENC) coverage is available Nautical Charts" in Section NOAA charts is at https://w	larger scale Electronic . See "Cancellation of I of this LNM for deta	Navigational Chart NOAA Paper and Raster ils. A list of all canceled	NOS 	
ChartTitle: New York		_ast LNM: 34/22 Page/Side: -	NAD 83		32/23
CHANGE	Outfall Gate House Light Change to FW			CGD01 at 40-33-57.973N	073-55-50.851W
LAST EDITIO	N No new editions of chart 12	larger scale Electronic	: Navigational Chart	NOS 	
	(ENC) coverage is available Nautical Charts" in Section NOAA charts is at https://w	I of this LNM for deta	ils. A list of all canceled		

	1 RARITAN BAY AND SOUTHERN PART OF AR	THUR KILL. Page/Sid		
ADD	Lower Left of Chart: This is the Last Edition of this canceled on 31-Jan-24.	chart. It will be	NOS 	
LAST EDITION	No new editions of chart 12331 will be published. It 31-Jan-24. Comparable or larger scale Electronic Na (ENC) coverage is available. See "Cancellation of No Nautical Charts" in Section I of this LNM for details. NOAA charts is at https://www.charts.noaa.gov/MC	avigational Chart OAA Paper and Raster A list of all canceled	NOS 	
	er Raritan Bay to New Brunswick	NAD 83		32/23
Main Panel 22	0 RARITAN RIVER RARITAN BAY TO NEW BRU	NSWICK. Page/Side:	N/A NOS	
ADD	Lower Left of Chart: This is the Last Edition of this canceled on 31-Jan-24.	chart. It will be		
LAST EDITION	No new editions of chart 12332 will be published. It 31-Jan-24. Comparable or larger scale Electronic Na (ENC) coverage is available. See "Cancellation of No Nautical Charts" in Section I of this LNM for details. NOAA charts is at https://www.charts.noaa.gov/MC	avigational Chart OAA Paper and Raster A list of all canceled	NOS 	
12333 38th I	Ed. 01-JAN-20 Last LNM: 18/19 Il and Northern Part of Arthur Kill	NAD 83		32/23
	9 KILL VAN KULL AND N. PART OF ARTHUR KI	LL NY-NJ Page/Si	ide: -	
ADD	I amount of the Chart. This is the I am Edition of this	alaan Terratii ka	NOS	
ADD	Lower Left of Chart: This is the Last Edition of this canceled on 31-Jan-24.	chart. It will be	NOS	
LAST EDITION	No new editions of chart 12333 will be published. It 31-Jan-24. Comparable or larger scale Electronic Na (ENC) coverage is available. See "Cancellation of No Nautical Charts" in Section I of this LNM for details. NOAA charts is at https://www.charts.noaa.gov/MC	avigational Chart OAA Paper and Raster A list of all canceled		
12334 74th	Ed. 01-JAN-20 Last LNM: 39/19	NAD 83		32/23
				02/20
	larbor Upper Bay and Narrows-Anchorage Chart 8 NY HARBOR - UPPER BAY AND NARROWS A			02/20
	larbor Upper Bay and Narrows-Anchorage Chart 8 NY HARBOR - UPPER BAY AND NARROWS A Lower Left of Chart: This is the Last Edition of this	NCHORAGE Page	e/Side: - NOS 	
Main Panel 22	arbor Upper Bay and Narrows-Anchorage Chart 8 NY HARBOR - UPPER BAY AND NARROWS A	NCHORAGE Page	NOS	
Main Panel 223	larbor Upper Bay and Narrows-Anchorage Chart 8 NY HARBOR - UPPER BAY AND NARROWS A Lower Left of Chart: This is the Last Edition of this	chart. It will be t will be canceled on avigational Chart OAA Paper and Raster A list of all canceled	NOS 	
Main Panel 22: ADD LAST EDITION 12335 47th I ChartTitle: Hudson an	larbor Upper Bay and Narrows-Anchorage Chart 18 NY HARBOR - UPPER BAY AND NARROWS A Lower Left of Chart: This is the Last Edition of this of canceled on 31-Jan-24. No new editions of chart 12334 will be published. It 31-Jan-24. Comparable or larger scale Electronic Na (ENC) coverage is available. See "Cancellation of No Nautical Charts" in Section I of this LNM for details. NOAA charts is at https://www.charts.noaa.gov/MC Ed. 01-JAN-20 Last LNM: 34/22 I East Rivers Governors Island to 67th Street	chart. It will be t will be canceled on avigational Chart OAA Paper and Raster A list of all canceled D/Dole.shtml.	NOS NOS 	32/23
Main Panel 22: ADD LAST EDITION 12335 47th I ChartTitle: Hudson an	arbor Upper Bay and Narrows-Anchorage Chart 8 NY HARBOR - UPPER BAY AND NARROWS A Lower Left of Chart: This is the Last Edition of this canceled on 31-Jan-24. No new editions of chart 12334 will be published. It 31-Jan-24. Comparable or larger scale Electronic Na (ENC) coverage is available. See "Cancellation of NC Nautical Charts" in Section I of this LNM for details. NOAA charts is at https://www.charts.noaa.gov/MC Ed. 01-JAN-20 Last LNM: 34/22	chart. It will be t will be canceled on avigational Chart OAA Paper and Raster A list of all canceled D/Dole.shtml.	NOS NOS EET Page/Side: -	
Main Panel 22: ADD LAST EDITION 12335 47th I ChartTitle: Hudson an	larbor Upper Bay and Narrows-Anchorage Chart 8 NY HARBOR - UPPER BAY AND NARROWS A Lower Left of Chart: This is the Last Edition of this canceled on 31-Jan-24. No new editions of chart 12334 will be published. It 31-Jan-24. Comparable or larger scale Electronic Na (ENC) coverage is available. See "Cancellation of No Nautical Charts" in Section I of this LNM for details. NOAA charts is at https://www.charts.noaa.gov/MC Ed. 01-JAN-20 Last LNM: 34/22 B East Rivers Governors Island to 67th Street THUDSON AND EAST RIVERS-GOVERNORS IS Lower Left of Chart: This is the Last Edition of this cancel and the second	chart. It will be t will be canceled on avigational Chart DAA Paper and Raster A list of all canceled D/Dole.shtml. NAD 83 SLAND TO 67TH STRE	NOS NOS 	
Main Panel 223 ADD LAST EDITION 12335 47th I ChartTitle: Hudson an Main Panel 223 ADD	larbor Upper Bay and Narrows-Anchorage Chart 18 NY HARBOR - UPPER BAY AND NARROWS A Lower Left of Chart: This is the Last Edition of this of canceled on 31-Jan-24. No new editions of chart 12334 will be published. It 31-Jan-24. Comparable or larger scale Electronic Naticellation of No Nautical Charts" in Section I of this LNM for details. NOAA charts is at https://www.charts.noaa.gov/MC 15 Lower Left of Chart: This is the Last Edition of this of canceled on 31-Jan-24.	chart. It will be t will be canceled on avigational Chart DAA Paper and Raster A list of all canceled D/Dole.shtml. NAD 83 SLAND TO 67TH STRE chart. It will be	NOS NOS EET Page/Side: - NOS	
Main Panel 223 ADD LAST EDITION 12335 47th I ChartTitle: Hudson an Main Panel 223 ADD	larbor Upper Bay and Narrows-Anchorage Chart 8 NY HARBOR - UPPER BAY AND NARROWS A Lower Left of Chart: This is the Last Edition of this canceled on 31-Jan-24. No new editions of chart 12334 will be published. It 31-Jan-24. Comparable or larger scale Electronic Na (ENC) coverage is available. See "Cancellation of No Nautical Charts" in Section I of this LNM for details. NOAA charts is at https://www.charts.noaa.gov/MC Ed. 01-JAN-20 Last LNM: 34/22 B East Rivers Governors Island to 67th Street THUDSON AND EAST RIVERS-GOVERNORS IS Lower Left of Chart: This is the Last Edition of this cancel and the second	chart. It will be t will be canceled on avigational Chart DAA Paper and Raster A list of all canceled D/Dole.shtml. NAD 83 SLAND TO 67TH STRE Chart. It will be t will be canceled on avigational Chart DAA Paper and Raster A list of all canceled	NOS NOS EET Page/Side: - NOS	
Main Panel 223 ADD LAST EDITION 12335 47th I ChartTitle: Hudson an Main Panel 223 ADD	arbor Upper Bay and Narrows-Anchorage Chart 8 NY HARBOR - UPPER BAY AND NARROWS A Lower Left of Chart: This is the Last Edition of this canceled on 31-Jan-24. No new editions of chart 12334 will be published. It 31-Jan-24. Comparable or larger scale Electronic Na (ENC) coverage is available. See "Cancellation of NC Nautical Charts" in Section I of this LNM for details. NOAA charts is at https://www.charts.noaa.gov/MC details. No now editions of chart 12335 will be published. It 31-Jan-24. Comparable or larger scale Electronic Na (ENC) coverage is available. See "Cancellation of NC Nautical Charts" in Section I of this LNM for details. NOAA charts is at https://www.charts.noaa.gov/MC details. NOAB details	chart. It will be t will be canceled on avigational Chart DAA Paper and Raster A list of all canceled D/Dole.shtml. NAD 83 SLAND TO 67TH STRE Chart. It will be t will be canceled on avigational Chart DAA Paper and Raster A list of all canceled	NOS NOS EET Page/Side: - NOS	
Main Panel 22: ADD LAST EDITION 12335 47th I ChartTitle: Hudson an Main Panel 22: ADD LAST EDITION 12337 24th I ChartTitle: Passaic an	arbor Upper Bay and Narrows-Anchorage Chart 8 NY HARBOR - UPPER BAY AND NARROWS A Lower Left of Chart: This is the Last Edition of this canceled on 31-Jan-24. No new editions of chart 12334 will be published. It 31-Jan-24. Comparable or larger scale Electronic Na (ENC) coverage is available. See "Cancellation of NC Nautical Charts" in Section I of this LNM for details. NOAA charts is at https://www.charts.noaa.gov/MC details. No now editions of chart 12335 will be published. It 31-Jan-24. Comparable or larger scale Electronic Na (ENC) coverage is available. See "Cancellation of NC Nautical Charts" in Section I of this LNM for details. NOAA charts is at https://www.charts.noaa.gov/MC details. NOAB details	chart. It will be t will be canceled on avigational Chart DAA Paper and Raster A list of all canceled D/Dole.shtml. NAD 83 SLAND TO 67TH STRE Chart. It will be t will be canceled on avigational Chart DAA Paper and Raster A list of all canceled D/Dole.shtml. NAD 83	NOS NOS NOS NOS NOS	32/23
Main Panel 22: ADD LAST EDITION 12335	arbor Upper Bay and Narrows-Anchorage Chart 8 NY HARBOR - UPPER BAY AND NARROWS A Lower Left of Chart: This is the Last Edition of this canceled on 31-Jan-24. No new editions of chart 12334 will be published. It 31-Jan-24. Comparable or larger scale Electronic Nat (ENC) coverage is available. See "Cancellation of Natical Charts" in Section I of this LNM for details. NOAA charts is at https://www.charts.noaa.gov/MC Ed. 01-JAN-20 Last LNM: 34/22 BEAST Rivers Governors Island to 67th Street THUDSON AND EAST RIVERS-GOVERNORS IS Lower Left of Chart: This is the Last Edition of this canceled on 31-Jan-24. No new editions of chart 12335 will be published. It 31-Jan-24. Comparable or larger scale Electronic Nat (ENC) coverage is available. See "Cancellation of NC Nautical Charts" in Section I of this LNM for details. NOAA charts is at https://www.charts.noaa.gov/MC Ed. 01-FEB-13 Last LNM: 18/19 B Hackensack Rivers 5 PASSAIC AND HACKENSACK RIVERS. Page/	chart. It will be t will be canceled on avigational Chart DAA Paper and Raster A list of all canceled D/Dole.shtml. NAD 83 SLAND TO 67TH STRE Chart. It will be t will be canceled on avigational Chart DAA Paper and Raster A list of all canceled D/Dole.shtml. NAD 83 STAND TO 67TH STRE Chart. It will be t will be canceled on avigational Chart DAA Paper and Raster A list of all canceled D/Dole.shtml. NAD 83 //Side: N/A	NOS NOS EET Page/Side: - NOS	32/23
Main Panel 22: ADD LAST EDITION 12335 47th I ChartTitle: Hudson an Main Panel 22: ADD LAST EDITION 12337 24th I ChartTitle: Passaic an	arbor Upper Bay and Narrows-Anchorage Chart 8 NY HARBOR - UPPER BAY AND NARROWS A Lower Left of Chart: This is the Last Edition of this canceled on 31-Jan-24. No new editions of chart 12334 will be published. It 31-Jan-24. Comparable or larger scale Electronic Na (ENC) coverage is available. See "Cancellation of Nt Nautical Charts" in Section I of this LNM for details. NOAA charts is at https://www.charts.noaa.gov/MC details. No now Left of Chart: This is the Last Edition of this canceled on 31-Jan-24. No new editions of chart 12335 will be published. It 31-Jan-24. Comparable or larger scale Electronic Na (ENC) coverage is available. See "Cancellation of No Nautical Charts" in Section I of this LNM for details. NOAA charts is at https://www.charts.noaa.gov/MC details. NOAA charts is at https://www.charts.noaa.gov/MC details. NOAA charts Rivers	chart. It will be t will be canceled on avigational Chart DAA Paper and Raster A list of all canceled D/Dole.shtml. NAD 83 SLAND TO 67TH STRE Chart. It will be t will be canceled on avigational Chart DAA Paper and Raster A list of all canceled D/Dole.shtml. NAD 83 STAND TO 67TH STRE Chart. It will be t will be canceled on avigational Chart DAA Paper and Raster A list of all canceled D/Dole.shtml. NAD 83 //Side: N/A	NOS NOS NOS NOS NOS	32/23
Main Panel 22: ADD LAST EDITION 12335 47th II ChartTitle: Hudson an Main Panel 22: ADD LAST EDITION 12337 24th II ChartTitle: Passaic an Main Panel 22: ADD	arbor Upper Bay and Narrows-Anchorage Chart 8 NY HARBOR - UPPER BAY AND NARROWS A Lower Left of Chart: This is the Last Edition of this canceled on 31-Jan-24. No new editions of chart 12334 will be published. It 31-Jan-24. Comparable or larger scale Electronic Na (ENC) coverage is available. See "Cancellation of No Nautical Charts" in Section I of this LNM for details. NOAA charts is at https://www.charts.noaa.gov/MC Ed. 01-JAN-20 Last LNM: 34/22 B East Rivers Governors Island to 67th Street THUDSON AND EAST RIVERS-GOVERNORS IS Lower Left of Chart: This is the Last Edition of this canceled on 31-Jan-24. No new editions of chart 12335 will be published. It 31-Jan-24. Comparable or larger scale Electronic Na (ENC) coverage is available. See "Cancellation of No Nautical Charts" in Section I of this LNM for details. NOAA charts is at https://www.charts.noaa.gov/MC Ed. 01-FEB-13 Last LNM: 18/19 B Hackensack Rivers 5 PASSAIC AND HACKENSACK RIVERS. Page/Lower Left of Chart: This is the Last Edition of this cancel content in the last Edition of this cancel content in the last Edition of this cancel can	chart. It will be t will be canceled on avigational Chart DAA Paper and Raster A list of all canceled D/Dole.shtml. NAD 83 SLAND TO 67TH STRE Chart. It will be t will be canceled on avigational Chart DAA Paper and Raster A list of all canceled D/Dole.shtml. NAD 83 VSide: N/A chart. It will be	NOS NOS NOS NOS NOS	32/23

Nautical Charts" in Section I of this LNM for details. A list of all canceled NOAA charts is at https://www.charts.noaa.gov/MCD/Dole.shtml.

12338 Chart7	11th I	Newtow		Last LNM: 34/22	NAD 83		32/23
	Main Panel 223	34 EAS1	RIVER NEWTO	WN CREEK. Page/Sid	e: N/A	NOS	
	ADD		eft of Chart: This d on 31-Jan-24.	is the Last Edition of th	is chart. It will be	NOS	
	LAST EDITION	31-Jan-3 (ENC) control Nautical	24. Comparable o overage is availat Charts" in Sectio	12338 will be published r larger scale Electronic ble. See "Cancellation n I of this LNM for deta /www.charts.noaa.gov/l	Navigational Chart NOAA Paper and Raster ils. A list of all canceled	NOS 	
12339 Chart7		Tallman	01-MAR-13 Island to Queen	· ·	NAD 83		32/23
	Main Panel 223	33 EAS1	RIVER-TALLMA	AN ISLAND TO QUEEN	SBORO BRIDGE. Page	/Side: N/A NOS	
	ADD		eft of Chart: This d on 31-Jan-24.	is the Last Edition of th	is chart. It will be		
	LAST EDITION	31-Jan-2 (ENC) control Nautical	24. Comparable o overage is availat Charts" in Sectio	12339 will be published r larger scale Electronic ole. See "Cancellation of n I of this LNM for deta /www.charts.noaa.gov/l	Navigational Chart NOAA Paper and Raster ils. A list of all canceled	NOS 	
12341 <i>Chart</i> 7	28th I <i>litle:</i> Hudson Riv		01-MAY-11 Point to George	Last LNM: 26/13 Washington Bridge	NAD 83		32/23
	Main Panel 223	32 HUDS	SON RIVER-DAY	S PT TO GEORGE WA	SHINGTON BRIDGE. P	age/Side: N/A NOS	
	ADD		eft of Chart: This d on 31-Jan-24.	is the Last Edition of th	is chart. It will be		
	LAST EDITION	31-Jan-2 (ENC) control Nautical	24. Comparable o overage is availat Charts" in Sectio	12341 will be published r larger scale Electronic ble. See "Cancellation of n I of this LNM for deta /www.charts.noaa.gov/l	Navigational Chart NOAA Paper and Raster ils. A list of all canceled	NOS 	
12342 Chart7	24th I	er	01-MAY-13	Last LNM: 09/17	NAD 83		32/23
	Main Panei 22.	31 HARI	EM RIVER. Pag	je/Side: N/A		NOS	
	ADD		eft of Chart: This d on 31-Jan-24.	is the Last Edition of th	is chart. It will be		
	LACT EDITION	N	- 4:4:	12242!!! - -	The state of the same of the same	NOS	
	LAST EDITION	31-Jan-: (ENC) c Nautical	24. Comparable o overage is availab Charts" in Sectio	12342 will be published r larger scale Electronic ole. See "Cancellation of n I of this LNM for deta /www.charts.noaa.gov/l	Navigational Chart NOAA Paper and Raster ils. A list of all canceled		
12343 <i>Chart1</i>		ver New	01-SEP-20 York to Wapping SON RIVER N.Y		NAD 83 RIGHT PANEL Page	/Side: -	32/23
					•	NOS	
	ADD		eft of Chart: This d on 31-Jan-24.	is the Last Edition of th	is chart. It will be	NOS	
	LAST EDITION	31-Jan-3 (ENC) control Nautical	24. Comparable o overage is availat Charts" in Sectio	12343 will be published r larger scale Electronic ble. See "Cancellation of n I of this LNM for deta /www.charts.noaa.gov/l	Navigational Chart NOAA Paper and Raster ils. A list of all canceled	NOS	
12345 Chart7		ver Geor		Last LNM: 16/16 Bridge to Yonkers	NAD 83		32/23
	Main Panel 222	28 HUDS	SON RIVER GEO	WASHINGTON BRIDG	GE TO YONKERS NY-NJ	. Page/Side: N/A NOS	

ADD	Lower Left of Chart: This canceled on 31-Jan-24.	is the Last Edition of this	chart. It will be			
LAST EDITION	No new editions of chart	12345 will be published. I or larger scale Electronic N		NOS 		
	(ENC) coverage is available Nautical Charts" in Section	ole. See "Cancellation of Non I of this LNM for details /www.charts.noaa.gov/MG	OAA Paper and Raster . A list of all canceled			
	NOAA Charts is at https:/	/ www.cnarcs.noaa.gov/inc	Dole.shtml.			
	ver Yonkers to Piermont		NAD 83		32/23	
Main Panel 22	27 HUDSON RIVER YON	IKERS TO PIERMONT. F	age/Side: N/A	NOS		
ADD	Lower Left of Chart: This canceled on 31-Jan-24.	is the Last Edition of this	chart. It will be			
LAST EDITION	No new editions of chart	12346 will be published. I	t will be canceled on	NOS 		
	31-Jan-24. Comparable of (ENC) coverage is available Nautical Charts" in Section	or larger scale Electronic Nole. See "Cancellation of Non I of this LNM for details /www.charts.noaa.gov/Mo	avigational Chart OAA Paper and Raster . A list of all canceled			
12347 32nd ChartTitle: Hudson Riv	Ed. 01-FEB-17 ver Wappinger Creek to	Last LNM: 48/20 Hudson	NAD 83		32/23	
Main Panel 22	25 HUDSON RIVER-WAR	PPINGER CREEK TO HU	DSON-RIGHT PANEL.	Page/Side: A		
ADD	Lower Left of Chart: This	is the Last Edition of this	chart It will be	NOS 		
	canceled on 31-Jan-24.		S. G. G. 20 11 50			
LAST EDITION	No new editions of chart	12347 will be published. I	t will be canceled on	NOS 		
E to 1 Epition	31-Jan-24. Comparable of	or larger scale Electronic N	avigational Chart			
		ole. See "Cancellation of N on I of this LNM for details				
		/www.charts.noaa.gov/M0				
12348 34th	Ed. 01-JUN-10	L and I NIM. 20/20	NAD 02		32/23	
	ver Coxsackie to Troy	Last LNM: 38/20	NAD 83		32/23	
Main Panel 22	23 HUDSON RIVER COX	SACKIE TO TROY NY. I	Page/Side: N/A			
ADD	Lower Left of Chart: This	is the Last Edition of this	chart It will be	NOS 		
7100	canceled on 31-Jan-24.	is the Last Latton of this	chart it will be			
LAST EDITION	No new editions of chart	12348 will be published. I	t will be canceled on	NOS 		
	31-Jan-24. Comparable of	or larger scale Electronic N	avigational Chart			
		ole. See "Cancellation of N on I of this LNM for details				
		/www.charts.noaa.gov/M0				
12350 62nd	Ed. 01-FEB-19	Last LNM: 23/20	NAD 83		32/23	
	ay and Rockaway Inlet	Last LINIVI. 25/20	NAD 03		02/20	
Main Panel 69	1 JAMAICA BAY AND R	OCKAWAY INLET Pa	ge/Side: -			
CHANGE	Outfall Gate House Light			CGD01 at 40-33-57.973N	073-55-50.851\	N
3.0.0.02	Change to FW				0,0 00 00.001.	-
ADD	Lower Left of Chart: This	is the Last Edition of this	chart. It will be	NOS 		
	canceled on 31-Jan-24.			NOS		
LAST EDITION	No new editions of chart	12350 will be published. I	t will be canceled on	NOS 		
		or larger scale Electronic N				
		ole. See "Cancellation of N on I of this LNM for details				
	NOAA charts is at https:/	/www.charts.noaa.gov/M0	CD/Dole.shtml.			
12352 36th	Ed. 01-MAY-20	Last LNM: 49/20	NAD 83		32/23	
	k Bay to East Rockaway		14AD 03		<i>52,23</i>	
Main Panel 69	4 SHINNECOCK BAY TO	MORICHES BAY LONG	SISLAND NY Page			
CANCELED	Chart 12352 is canceled.	No Print-on Demand or d	gital raster formats of	NOS 		
	this chart are available. (Comparable or larger scale	Electronic			
	Paper and Raster Nautica	coverage is available. See al Charts" in Section I of th	e Cancellation of NOAA nis LNM for details. A			

12353 19th Ed. 32/23 01-NOV-11 Last LNM: 02/20 **NAD 83** ChartTitle: Shinnecock Light to Fire Island Light Main Panel 701 SHINNECOCK LIGHT TO FIRE ISLAND LIGHT. Page/Side: N/A NOS **CANCELED** Chart 12353 is canceled. No Print-on Demand or digital raster formats of this chart are available. Comparable or larger scale Electronic Navigational Chart (ENC) coverage is available. See "Cancellation of NOAA Paper and Raster Nautical Charts" in Section I of this LNM for details. A list of all canceled NOAA charts is at https://www.charts.noaa.gov/MCD/Dole.shtml. 12358 23rd Ed. 32/23 01-APR-19 Last LNM: 33/20 **NAD 83** ChartTitle: New York Long Island, Shelter Island Sound and Peconic Bays; Mattituck Inlet Main Panel 2219 NY LI SHELTER ISLAND SOUND AND PECONIC BAYS - -. Page/Side: -ADD Lower Left of Chart: This is the Last Edition of this chart. It will be canceled on 31-Jan-24. NOS LAST EDITION No new editions of chart 12358 will be published. It will be canceled on 31-Jan-24. Comparable or larger scale Electronic Navigational Chart (ENC) coverage is available. See "Cancellation of NOAA Paper and Raster Nautical Charts" in Section I of this LNM for details. A list of all canceled NOAA charts is at https://www.charts.noaa.gov/MCD/Dole.shtml. 12362 18th Ed. 01-AUG-16 32/23 Last LNM: 09/18 **NAD 83** ChartTitle: Port Jefferson and Mount Sinai Harbors Main Panel 2215 PORT JEFFERSON AND MOUNT SINAI HARBORS: NEW YORK. Page/Side: A NOS ADD Lower Left of Chart: This is the Last Edition of this chart. It will be canceled on 31-Jan-24. NOS LAST EDITION No new editions of chart 12362 will be published. It will be canceled on 31-Jan-24. Comparable or larger scale Electronic Navigational Chart (ENC) coverage is available. See "Cancellation of NOAA Paper and Raster Nautical Charts" in Section I of this LNM for details. A list of all canceled NOAA charts is at https://www.charts.noaa.gov/MCD/Dole.shtml. 12364 32/23 41st Ed. 01-APR-20 Last LNM: 33/22 **NAD 83** ChartTitle: Long Island Sound-New Haven Harbor Entrance and Port Jefferson to Throgs Neck Main Panel 2192 NEW HAVEN HBR ENTRANCE & PORT JEFFERSON THROGS NECK - -. Page/Side: -NOS ADD Lower Left of Chart: This is the Last Edition of this chart. It will be canceled on 31-Jan-24. NOS LAST EDITION No new editions of chart 12364 will be published. It will be canceled on 31-Jan-24. Comparable or larger scale Electronic Navigational Chart (ENC) coverage is available. See "Cancellation of NOAA Paper and Raster Nautical Charts" in Section I of this LNM for details. A list of all canceled NOAA charts is at https://www.charts.noaa.gov/MCD/Dole.shtml. Main Panel 2212 LI SOUND SMITHTOWN BAY - -. Page/Side: -ADD at 40-55-26.500N 073-08-55.000W Stonybrook Channel Buoy 1 Green 12365 29th Ed. 01-MAR-20 Last LNM: 33/22 **NAD 83** 32/23 ChartTitle: South Shore of Long Island Sound Oyster and Huntington Bays Main Panel 2191 OYSTER & HUNTINGTON BAYS S. SHORE LONG ISL SND - -. Page/Side: -NOS ADD Lower Left of Chart: This is the Last Edition of this chart. It will be canceled on 31-Jan-24. NOS LAST EDITION No new editions of chart 12365 will be published. It will be canceled on 31-Jan-24. Comparable or larger scale Electronic Navigational Chart (ENC) coverage is available. See "Cancellation of NOAA Paper and Raster Nautical Charts" in Section I of this LNM for details. A list of all canceled NOAA charts is at https://www.charts.noaa.gov/MCD/Dole.shtml. 12366 30th Ed. 01-OCT-14 Last LNM: 13/19 **NAD 83** 32/23

	•	I Sound and East River Hempstead Harbor to Tallman Island IO LONG ISL SND & E RVR HEMPSTEAD HBR TO TALLMAN ISL NY. P	Page/Side: A NOS	
А	ADD	Lower Left of Chart: This is the Last Edition of this chart. It will be canceled on 31-Jan-24.	<u>.</u>	
L	AST EDITION	No new editions of chart 12366 will be published. It will be canceled on 31-Jan-24. Comparable or larger scale Electronic Navigational Chart (ENC) coverage is available. See "Cancellation of NOAA Paper and Raster Nautical Charts" in Section I of this LNM for details. A list of all canceled NOAA charts is at https://www.charts.noaa.gov/MCD/Dole.shtml.	NOS 	
		Ed. 01-FEB-13 Last LNM: 33/22 NAD 83 e of Long Island Sound Greenwich Point to New Rochelle 9 NORTH SHORE OF LONG ISLAND SOUND-GREENWICH PT TO NEV	V ROCHELLE . Page/Side: N/A	32/23
А	ADD	Lower Left of Chart: This is the Last Edition of this chart. It will be	NOS 	
L	AST EDITION	canceled on 31-Jan-24. No new editions of chart 12367 will be published. It will be canceled on	NOS 	
		31-Jan-24. Comparable or larger scale Electronic Navigational Chart (ENC) coverage is available. See "Cancellation of NOAA Paper and Raster Nautical Charts" in Section I of this LNM for details. A list of all canceled NOAA charts is at https://www.charts.noaa.gov/MCD/Dole.shtml.		
12368 ChartTitle	28th E e: North Shore	Ed. 01-JUN-13 Last LNM: 02/20 NAD 83 e of Long Island Sound Sherwood Point to Stamford Harbor		32/23
N	/lain Panel 218	88 N.SHORE LONG ISL.SND-SHERWOOD PT TO STAMFORD HBR CT.	Page/Side: N/A NOS	
Α	ADD	Lower Left of Chart: This is the Last Edition of this chart. It will be canceled on 31-Jan-24.		
L	AST EDITION	No new editions of chart 12368 will be published. It will be canceled on 31-Jan-24. Comparable or larger scale Electronic Navigational Chart	NOS 	
		(ENC) coverage is available. See "Cancellation of NOAA Paper and Raster Nautical Charts" in Section I of this LNM for details. A list of all canceled NOAA charts is at https://www.charts.noaa.gov/MCD/Dole.shtml.		
		Ed. 01-NOV-14 Last LNM: 34/18 NAD 83 e of Long Island Sound Stratford to Sherwood Point BY N SHORE LONG ISL SOUND-STRATFORD TO SHERWOOD PT CT. I	Page/Side: A	32/23
		Lower Left of Chart: This is the Last Edition of this chart. It will be	NOS	
A	ADD	canceled on 31-Jan-24.	NOS	- -
L	AST EDITION	No new editions of chart 12369 will be published. It will be canceled on 31-Jan-24. Comparable or larger scale Electronic Navigational Chart (ENC) coverage is available. See "Cancellation of NOAA Paper and Raster Nautical Charts" in Section I of this LNM for details. A list of all canceled NOAA charts is at https://www.charts.noaa.gov/MCD/Dole.shtml.		
		e of Long Island Sound Housatonic River and Milford Harbor	N/A	32/23
		S N SHR LONG I SND-HOUSATONIC R AND MILFORD HBR. Page/Sid	e: N/A NOS	
А	ADD	Lower Left of Chart: This is the Last Edition of this chart. It will be canceled on 31-Jan-24.	NOS	
L	AST EDITION	No new editions of chart 12370 will be published. It will be canceled on 31-Jan-24. Comparable or larger scale Electronic Navigational Chart (ENC) coverage is available. See "Cancellation of NOAA Paper and Raster Nautical Charts" in Section I of this LNM for details. A list of all canceled NOAA charts is at https://www.charts.noaa.gov/MCD/Dole.shtml.		
		Harbor;New Haven Harbor (Inset)		32/23
N	/lain Panel 218	3 NEW HAVEN HARBOR. Page/Side: N/A	NOS	
А	ADD	Lower Left of Chart: This is the Last Edition of this chart. It will be canceled on 31-Jan-24.		
L	AST EDITION	No new editions of chart 12371 will be published. It will be canceled on 31-Jan-24. Comparable or larger scale Electronic Navigational Chart	NOS 	

(ENC) coverage is available. See "Cancellation of NOAA Paper and Raster Nautical Charts" in Section I of this LNM for details. A list of all canceled NOAA charts is at https://www.charts.noaa.gov/MCD/Dole.shtml.

12372 38th Ed. 32/23 01-MAY-19 Last LNM: 46/20 **NAD 83** ChartTitle: Long Island Sound-Watch Hill to New Haven Harbor Main Panel 2164 LONG ISLAND SOUND - RI CONN - -. Page/Side: -NOS **CANCELED** Chart 12372 is canceled. No Print-on Demand or digital raster formats of this chart are available. Comparable or larger scale Electronic Navigational Chart (ENC) coverage is available. See "Cancellation of NOAA Paper and Raster Nautical Charts" in Section I of this LNM for details. A list of all canceled NOAA charts is at https://www.charts.noaa.gov/MCD/Dole.shtml. Main Panel 2180 LONG IS SOUND -SEA VIEW BEACH TO WEST HAVEN - -. Page/Side: -CGD01 **DELETE** Quarry Range Rear Daybeacon and delete dashed Range Lines to Rear 41-16-16.400N 072-45-40.200W Range Light 12373 17th Ed. 32/23 01-APR-19 Last LNM: 17/19 **NAD 83** ChartTitle: North Shore of Long Island Sound Guilford Harbor to Farm River Main Panel 2163 N SHR LONG I SND-GUILFORD HBR TO FARM RIVER RI - -. Page/Side: -DELETE 41-16-16.400N 072-45-40.200W Quarry Range Rear Daybeacon and delete dashed Range Lines to Rear Range Light NOS ADD Lower Left of Chart: This is the Last Edition of this chart. It will be canceled on 31-Jan-24. NOS LAST EDITION No new editions of chart 12373 will be published. It will be canceled on 31-Jan-24. Comparable or larger scale Electronic Navigational Chart (ENC) coverage is available. See "Cancellation of NOAA Paper and Raster Nautical Charts" in Section I of this LNM for details. A list of all canceled NOAA charts is at https://www.charts.noaa.gov/MCD/Dole.shtml. 12374 01-FEB-19 Last LNM: 48/20 32/23 ChartTitle: North Shore of Long Island Sound Duck Island to Madison Reef Main Panel 2162 N SHR LONG I SND-DUCK ISLAND TO MADISON REEF - -. Page/Side: -NOS ADD Lower Left of Chart: This is the Last Edition of this chart. It will be canceled on 31-Jan-24. NOS LAST EDITION No new editions of chart 12374 will be published. It will be canceled on 31-Jan-24. Comparable or larger scale Electronic Navigational Chart (ENC) coverage is available. See "Cancellation of NOAA Paper and Raster Nautical Charts" in Section I of this LNM for details. A list of all canceled NOAA charts is at https://www.charts.noaa.gov/MCD/Dole.shtml. 12375 32/23 23rd Ed. 01-APR-19 Last LNM: 18/19 **NAD 83** ChartTitle: Connecticut River Long Island Sound to Deep River Main Panel 2161 CONNECTICUT RIVER LONG ISLAND SOUND TO DEEP RIVER - -. Page/Side: -NOS ADD Lower Left of Chart: This is the Last Edition of this chart. It will be canceled on 31-Jan-24. NOS LAST EDITION No new editions of chart 12375 will be published. It will be canceled on 31-Jan-24. Comparable or larger scale Electronic Navigational Chart (ENC) coverage is available. See "Cancellation of NOAA Paper and Raster Nautical Charts" in Section I of this LNM for details. A list of all canceled NOAA charts is at https://www.charts.noaa.gov/MCD/Dole.shtml. 12377 32/23 15th Ed. 01-SEP-12 Last LNM: 48/20 **NAD 83** ChartTitle: Connecticut River Deep River to Bodkin Rock Main Panel 2157 CONNECTICUT RIVER-DEEP RIVER TO BODKIN ROCK. Page/Side: N/A NOS Lower Left of Chart: This is the Last Edition of this chart. It will be ADD canceled on 31-Jan-24. NOS LAST EDITION No new editions of chart 12377 will be published. It will be canceled on 31-Jan-24. Comparable or larger scale Electronic Navigational Chart (ENC) coverage is available. See "Cancellation of NOAA Paper and Raster

Nautical Charts" in Section I of this LNM for details. A list of all canceled NOAA charts is at https://www.charts.noaa.gov/MCD/Dole.shtml.

12378 Chart		it River Bodkin Rock to	Last LNM: 39/19 Hartford R BODKIN ROCK TO HAI	NAD 83	N/A	32/23
	ADD	Lower Left of Chart: This canceled on 31-Jan-24.	s is the Last Edition of this	chart. It will be	NOS 	
	LAST EDITION	No new editions of chart 31-Jan-24. Comparable (ENC) coverage is availa Nautical Charts" in Section	12378 will be published. It or larger scale Electronic Na ble. See "Cancellation of No on I of this LNM for details. //www.charts.noaa.gov/MC	avigational Chart DAA Paper and Raster A list of all canceled	NOS 	-
12401 <i>Chart</i>		Ed. 01-OCT-18 Lower Bay Southern par	Last LNM: 38/19	NAD 83		32/23
	Main Panel 224	46 NEW YORK LOWER	BAY-SOUTHERN PART -	Page/Side: -	NOS	
	ADD	Lower Left of Chart: This canceled on 31-Jan-24.	s is the Last Edition of this	chart. It will be		
	LAST EDITION	31-Jan-24. Comparable (ENC) coverage is availal Nautical Charts" in Section	12401 will be published. It or larger scale Electronic Na ble. See "Cancellation of No on I of this LNM for details. //www.charts.noaa.gov/MC	ovigational Chart DAA Paper and Raster A list of all canceled	NOS 	-
13205 Chart		d Sound and Approache	Last LNM: 20/20 es ND AND APPROACHES.	NAD 83		32/23
		No new editions of chart 30-Aug-23. Comparable (ENC) coverage is availa Nautical Charts" in Section	13205 will be published. It or larger scale Electronic Noble. See "Cancellation of Noble I of this LNM for details."	will be canceled on avigational Chart DAA Paper and Raster A list of all canceled	NOS 	
13218 <i>Chart</i>	44th I Fitle: Marthas Vii	Ed. 01-NOV-18 neyard to Block Island	Last LNM: 38/20	NAD 83		32/23
	Title: Marthas Vi	neyard to Block Island		NAD 83	CCD01	32/23
	Title: Marthas Vi	neyard to Block Island 39 MARTHAS VINEYAR South Fork WTG AM05 Yellow Q Y	Last LNM: 38/20	NAD 83	CGD01 at 41-06-31.782N	32/23 071-11-23.401W
	Fitle: Marthas Vii Main Panel 21:	neyard to Block Island 39 MARTHAS VINEYAR South Fork WTG AM05 Yellow	Last LNM: 38/20	NAD 83		
	Title: Marthas Vin Main Panel 213 ADD	neyard to Block Island 39 MARTHAS VINEYAR South Fork WTG AM05 Yellow QY 70 Ft South Fork WTG AM06 Yellow	Last LNM: 38/20	NAD 83	at 41-06-31.782N CGD01 at 41-06-33.151N	071-11-23.401W
	Title: Marthas Vin Main Panel 213 ADD	neyard to Block Island 39 MARTHAS VINEYAR South Fork WTG AM05 Yellow Q Y 70 Ft South Fork WTG AM06 Yellow Q Y 70 Ft South Fork WTG AM08 Yellow Q Y	Last LNM: 38/20	NAD 83	at 41-06-31.782N CGD01	071-11-23.401W
	Title: Marthas Vii Main Panel 21: ADD ADD	neyard to Block Island 39 MARTHAS VINEYAR South Fork WTG AM05 Yellow Q Y 70 Ft South Fork WTG AM06 Yellow Q Y 70 Ft South Fork WTG AM08 Yellow Q Y 70 Ft South Fork WTG AM08 Yellow Q Y 70 Ft South Fork WTG AM08 Yellow Q Y 70 Ft	Last LNM: 38/20	NAD 83	at 41-06-31.782N CGD01 at 41-06-33.151N	071-11-23.401W 071-10-09.129W
	Title: Marthas Vii Main Panel 213 ADD ADD ADD	neyard to Block Island 39 MARTHAS VINEYAR South Fork WTG AM05 Yellow Q Y 70 Ft South Fork WTG AM06 Yellow Q Y 70 Ft South Fork WTG AM08 Yellow Q Y 70 Ft South Fork WTG AN05 Yellow Q Y 70 Ft South Fork WTG AN05 Yellow Q Y 70 Ft South Fork WTG AN05 Yellow Q Y 70 Ft South Fork WTG AP07 Yellow Q Y	Last LNM: 38/20	NAD 83	at 41-06-31.782N CGD01 at 41-06-33.151N CGD01 at 41-06-33.610N	071-11-23.401W 071-10-09.129W 071-07-30.140W
	Title: Marthas Vii Main Panel 21: ADD ADD ADD	South Fork WTG AM05 Yellow Q Y 70 Ft South Fork WTG AM06 Yellow Q Y 70 Ft South Fork WTG AM08 Yellow Q Y 70 Ft South Fork WTG AM08 Yellow Q Y 70 Ft South Fork WTG AN05 Yellow Q Y 70 Ft South Fork WTG AN05 Yellow Q Y 70 Ft South Fork WTG AN05 Yellow Q Y 70 Ft South Fork WTG AN05 Yellow Q Y 70 Ft South Fork WTG AP07 Yellow	Last LNM: 38/20	NAD 83	at 41-06-31.782N CGD01 at 41-06-33.151N CGD01 at 41-06-33.610N CGD01 at 41-05-31.652N	071-11-23.401W 071-10-09.129W 071-07-30.140W 071-11-25.986W

LAST EDITION No new editions of chart 13218 will be published. It will be canceled on 30-Aug-23. Comparable or larger scale Electronic Navigational Chart (ENC) coverage is available. See "Cancellation of NOAA Paper and Raster Nautical Charts" in Section I of this LNM for details. A list of all canceled NOAA charts is at https://www.charts.noaa.gov/MCD/Dole.shtml. 13221 63rd Ed. 01-JUN-19 32/23 Last LNM: 39/19 **NAD 83** ChartTitle: Narragansett Bay Main Panel 2137 NARRAGANSETT BAY RI-MA - -. Page/Side: -NOS **CANCELED** Chart 13221 is canceled. No Print-on Demand or digital raster formats of this chart are available. Comparable or larger scale Electronic Navigational Chart (ENC) coverage is available. See "Cancellation of NOAA Paper and Raster Nautical Charts" in Section I of this LNM for details. A list of all canceled NOAA charts is at https://www.charts.noaa.gov/MCD/Dole.shtml. 13223 45th Fd 01-APR-20 Last LNM: 38/19 32/23 **NAD 83** ChartTitle: Narragansett Bay, Including Newport Harbor Main Panel 2134 NARRAGANSETT BAY INCL NEWPORT HARBOR RI - -. Page/Side: -NOS LAST EDITION No new editions of chart 13223 will be published. It will be canceled on 30-Aug-23. Comparable or larger scale Electronic Navigational Chart (ENC) coverage is available. See "Cancellation of NOAA Paper and Raster Nautical Charts" in Section I of this LNM for details. A list of all canceled NOAA charts is at https://www.charts.noaa.gov/MCD/Dole.shtml. 13229 34th Ed. 01-NOV-18 Last LNM: 33/22 **NAD 83** 32/23 ChartTitle: South Coast of Cape Cod and Buzzards Bay CHART SOUTH COAST OF CAPE COD AND BUZZARDS BAY. Page/Side: N/A CGD01 from 41-39-48.636N 070-03-39.871W RELOCATE Saguatucket Harbor East Jetty Light 6 070-03-39.570W 41-39-48.640N Main Panel 2113 SOUTH COAST OF CAPE COD TO BUZZARDS BAY MA - -. Page/Side: -NOS **CANCELED** Chart 13229 is canceled. No Print-on Demand or digital raster formats of this chart are available. Comparable or larger scale Electronic Navigational Chart (ENC) coverage is available. See "Cancellation of NOAA Paper and Raster Nautical Charts" in Section I of this LNM for details. A list of all canceled NOAA charts is at https://www.charts.noaa.gov/MCD/Dole.shtml. Main Panel 2123 BUZZARDS BAY MA - -. Page/Side: -CGD01 from 41-38-54.400N RELOCATE 070-48-49.740W Mattapoisett Town Landing Buoy 1 41-38-53.640N 070-48-51.990W CGD01 RELOCATE Mattapoisett Town Landing Buoy 2 from 41-38-57.060N 070-48-48.840W 41-38-56.270N 070-48-48.900W 13230 53rd Ed. 01-FFR-19 NAD 83 32/23 Last LNM: 20/20 ChartTitle: Buzzards Bay; Quicks Hole CHART MA - BUZZARDS BAY. Page/Side: N/A CGD01 RELOCATE from 41-38-54.400N 070-48-49.740W Mattapoisett Town Landing Buoy 1 070-48-51.990W 41-38-53.640N CGD01 from 41-38-57.060N RELOCATE 070-48-48.840W Mattapoisett Town Landing Buoy 2 41-38-56.270N 070-48-48.900W Main Panel 2112 BUZZARDS BAY - -. Page/Side: -NOS **CANCELED** Chart 13230 is canceled. No Print-on Demand or digital raster formats of this chart are available. Comparable or larger scale Electronic Navigational Chart (ENC) coverage is available. See "Cancellation of NOAA Paper and Raster Nautical Charts" in Section I of this LNM for details. A list of all canceled NOAA charts is at https://www.charts.noaa.gov/MCD/Dole.shtml. 13232 5th Ed. 32/23 01-NOV-09 Last LNM: 20/20 **NAD 83** ChartTitle: New Bedford Harbor and Approaches

Extension 2915 CONTINUATION OF APPONAGANSETT BAY. Page/Side: N/A

	RELOCATE	Mattapoisett Town Landi	ng Buoy 1		CGD01 from 41-38-54.400N to 41-38-53.640N	8-49.740W 8-51.990W
	RELOCATE	Mattapoisett Town Landi	ng Buoy 2		CGD01 from 41-38-57.060N to 41-38-56.270N	8-48.840W 8-48.900W
		Ed. 01-NOV-19 neyard;Menemsha Pond IO MARTHAS VINEYARI		NAD 83		32/23
	CANCELED	Chart 13233 is canceled. this chart are available. (Navigational Chart (ENC)	No Print-on Demand or di Comparable or larger scale coverage is available. See Il Charts" in Section I of th charts is at	Electronic "Cancellation of NOAA	NOS 	
13237 ChartTi	44th E	Ed. 01-AUG-19 Sound and Approaches	Last LNM: 33/22	NAD 83		32/23
		• • •	AND APPROACHES MA	A Page/Side: -	NOS	
	CANCELED	this chart are available. (Navigational Chart (ENC)		Electronic "Cancellation of NOAA	 	
13241	18th E	• • • • • • • • • • • • • • • • • • • •	Last LNM: 44/21	NAD 83		32/23
	itle: Nantucket I Main Panel 210	Sland)1 NANTUCKET ISLAND	MA. Page/Side: N/A			
	CANCELED	this chart are available. (Navigational Chart (ENC)		Electronic "Cancellation of NOAA	NOS 	
		trance to Nantucket Sou	Last LNM: 29/17 nd E TO NANTUCKET SOU!	NAD 83		32/23
	CANCELED	Chart 13244 is canceled. this chart are available. (Navigational Chart (ENC)	No Print-on Demand or di Comparable or larger scale coverage is available. See Il Charts" in Section I of th charts is at	gital raster formats of Electronic "Cancellation of NOAA	NOS 	
	40th E itle: Cape Cod E Main Panel 209		Last LNM: 02/22	NAD 83		32/23
	CANCELED	Chart 13246 is canceled. this chart are available. On Navigational Chart (ENC)	No Print-on Demand or di Comparable or larger scale coverage is available. See Il Charts" in Section I of th charts is at	Electronic "Cancellation of NOAA	NOS 	
13250 ChartTi	9th Ed	d. 01-DEC-10 arbor; Sesuit Harbor	Last LNM: 02/22	NAD 83		32/23
		94 WELLFLEET HARBO	R MA. Page/Side: N/A		Nos	
	CANCELED	this chart are available. (Navigational Chart (ENC)		Electronic "Cancellation of NOAA	NOS 	

13267 Chart		ı Ed. ısetts Ba	01-SEP-19 y; North River	Last LNM: 49/20	NAD 83			32/23
	Main Panel 2	088 MAS	SACHUSETTS E	BAY MA Page/Side:	-			
	CANCELED	this cha Navigat Paper a list of a	art are available. tional Chart (ENC and Raster Nautic all canceled NOAA	al Charts" in Section I of	le Electronic ee "Cancellation of NOAA	NOS 		
13274		Ed.	01-NOV-18	Last LNM: 49/20	NAD 83			32/23
Chart				oor; Merrimack River Ex PTON HARBOR SIDE A		Nos		
	CANCELED	this cha Navigat Paper a list of a	art are available. tional Chart (ENC and Raster Nautic all canceled NOAA	al Charts" in Section I of	le Electronic ee "Cancellation of NOAA	NOS 		
13276		l Ed.	01-OCT-10 d and Beverly Ha	Last LNM: 25/18	NAD 83			32/23
Criaiti	•		-	AD AND BEVERLY HAR	BORS. Page/Side: N/A			
						NOS		
	LAST EDITION	03-Jan- (ENC) (Nautica	-24. Comparable coverage is availa al Charts" in Secti	t 13276 will be published or larger scale Electronic lble. See "Cancellation of on I of this LNM for detai //www.charts.noaa.gov/N	Navigational Chart NOAA Paper and Raster Is. A list of all canceled	-		
13278	29th	Ed.	01-JAN-20	Last LNM: 49/20	NAD 83			32/23
Chart			e Ann; Hamptor					
	Main Panel 2	069 POR	тѕмоитн то с	APE ANN NH-MA-ME -	Page/Side: -	NOS		
	CANCELED	this cha Navigat Paper a list of a	art are available. tional Chart (ENC and Raster Nautic all canceled NOAA	al Charts" in Section I of	le Electronic ee "Cancellation of NOAA			
13285	12th	Ed.	01-FEB-13	Last LNM: 38/20	NAD 83			32/23
Chart			er and Exeter					
	Main Panel 2	060 POR	TSMOUTH TO D	OVER AND EXETER. P	age/Side: N/A	NOS		
	LAST EDITION	03-Jan- (ENC) (Nautica	-24. Comparable coverage is availa al Charts" in Secti	t 13285 will be published. or larger scale Electronic ible. See "Cancellation of on I of this LNM for detai //www.charts.noaa.gov/N	Navigational Chart NOAA Paper and Raster Is. A list of all canceled			
13286	34th	Ed.	01-MAR-19	Last LNM: 33/20	NAD 83			32/23
Chart	•			oe Porpoise Harbor; We O PORTSMOUTH Pa	lls Harbor; Kennebunk l age/Side: -	River; Perkins Cove		
	LACT EDITIO	N. N	u adikiana -£ -l-	. 1220Cill b	Though he envisable as	NOS		
	LAST EDITION	29-Nov (ENC) (Nautica	7-23. Comparable coverage is availa al Charts" in Secti	t 13286 will be published. or larger scale Electronic ble. See "Cancellation of on I of this LNM for detai //www.charts.noaa.gov/N	Navigational Chart NOAA Paper and Raster Is. A list of all canceled	-		
13287 Chart	13th Fitle: Saco Bay	Ed.	01-JUN-13	Last LNM: 17/19	NAD 83			32/23
Jilaiti	•		•	INITY ME. Page/Side:	N/A			
	LACT EDITIO	M N =	u oditiona af -l-	ا عادالدارية مما النبي 19307	It will be senseled as	NOS		
	LAST EDITION	29-Nov (ENC) (Nautica	7-23. Comparable coverage is availa al Charts" in Secti	t 13287 will be published. or larger scale Electronic ble. See "Cancellation of on I of this LNM for detai //www.charts.noaa.gov/N	Navigational Chart NOAA Paper and Raster Is. A list of all canceled			

•	Ed. 01-FEB-16 Island to Cape Elizabeth 53 MONHEGAN ISLAND	Last LNM: 24/20 TO CAPE ELIZABETH.	NAD 83 Page/Side: A		32/23
LAST EDITION	No new editions of chart 29-Nov-23. Comparable of (ENC) coverage is availab Nautical Charts" in Section NOAA charts is at https://	r larger scale Electronic le. See "Cancellation of North In I of this LNM for details	Navigational Chart NOAA Paper and Raster s. A list of all canceled	NOS 	
13290 41st ChartTitle: Casco Bay	0.001.10	Last LNM: 02/20	NAD 83		32/23
Main Panei 20	52 CASCO BAY Page	e/Side: -		NOS	
LAST EDITION	No new editions of chart 29-Nov-23. Comparable of (ENC) coverage is availab Nautical Charts" in Section NOAA charts is at https://	r larger scale Electronic le. See "Cancellation of North In I of this LNM for details	Navigational Chart NOAA Paper and Raster s. A list of all canceled	11 11	
13292 42nd ChartTitle: Portland H		Last LNM: 37/19	NAD 83		32/23
Main Panel 20	51 PORTLAND HARBOR	AND VICINITY ME	Page/Side: -	Nec	
LAST EDITION	No new editions of chart 29-Nov-23. Comparable of (ENC) coverage is availab Nautical Charts" in Section NOAA charts is at https://	r larger scale Electronic le. See "Cancellation of North Idea (1986) of this LNM for details	Navigational Chart NOAA Paper and Raster s. A list of all canceled	NOS 	
	Ed. 01-MAR-16 tta, Sheepscot and Kenno 47 DAMARISCOTTA AND	•	•		32/23
LAST EDITION	No new editions of chart 29-Nov-23. Comparable of (ENC) coverage is availab Nautical Charts" in Section NOAA charts is at https://	r larger scale Electronic le. See "Cancellation of North In I of this LNM for details	Navigational Chart NOAA Paper and Raster s. A list of all canceled		
	Ed. 01-MAY-13 and Sheepscot River Ent 41 KENNEBEC AND SHE		NAD 83	s: N/A	32/23
Walli Fallet 20	41 RENNEDEC AND SHE	EFSCOT RIVER ENTRA	ANCES ME. Page/Side	NOS	
LAST EDITION	No new editions of chart 29-Nov-23. Comparable of (ENC) coverage is availab Nautical Charts" in Section NOAA charts is at https://	r larger scale Electronic le. See "Cancellation of North In I of this LNM for details	Navigational Chart NOAA Paper and Raster s. A list of all canceled		
•	Ed. 01-JAN-12 Harbor to Bath, Including 40 BOOTHBAY HARBOR		NAD 83 C RIVER. Page/Side: N	/A	32/23
			· ·	NOS	
LAST EDITION	No new editions of chart 29-Nov-23. Comparable o (ENC) coverage is availab Nautical Charts" in Section NOAA charts is at https://	r larger scale Electronic le. See "Cancellation of North In I of this LNM for details	Navigational Chart NOAA Paper and Raster s. A list of all canceled		
13297 12th	Ed. 01-FEB-16	Last LNM: 06/16	NAD 83		32/23
ChartTitle: Kennebec	River Courthouse Point to 38 KENNEBEC RIVER-CO	o Augusta			
LAST EDITION	No new editions of chart 29-Nov-23. Comparable o (ENC) coverage is availab Nautical Charts" in Section NOAA charts is at https://	r larger scale Electronic le. See "Cancellation of North In I of this LNM for details	Navigational Chart NOAA Paper and Raster s. A list of all canceled	NOS	
13298 11th ChartTitle: Kennebec	Ed. 01-JUN-13 River Bath to Courthouse	Last LNM: 49/15 Point	NAD 83		32/23

Main Panel 20	36 KENNEBEC RIVER-B	ATH TO COURTHOUSE	POINT ME. Page/Side	e: N/A NOS	
LAST EDITION	(ENC) coverage is availal Nautical Charts" in Section	13298 will be published. I or larger scale Electronic N ole. See "Cancellation of N on I of this LNM for details /www.charts.noaa.gov/MG	Navigational Chart IOAA Paper and Raster s. A list of all canceled		-
•	Ed. 01-DEC-18 s Bay;New Harbor;Thom 33 MUSCONGUS BAY M		NAD 83		32/23
LAST EDITION	(ENC) coverage is availal Nautical Charts" in Section	13301 will be published. I or larger scale Electronic Nole. See "Cancellation of Non I of this LNM for details /www.charts.noaa.gov/M	Navigational Chart IOAA Paper and Raster s. A list of all canceled	NOS 	
13302 25th	Ed. 01-APR-19 Bay and Approaches	Last LNM: 23/20	NAD 83		32/23
	32 PENOBSCOT BAY A	ND APPROACHES ME -	Page/Side: -	NOC	
LAST EDITION	(ENC) coverage is availal Nautical Charts" in Section	13302 will be published. I or larger scale Electronic Noble. See "Cancellation of Noble. See "Cancellation of Noble. See "Cancellation of Noble. LNM for details /www.charts.noaa.gov/Mo	Navigational Chart IOAA Paper and Raster s. A list of all canceled	NOS 	
	Ed. 01-NOV-17 Bay;Carvers Harbor and 29 PENOBSCOT BAY M		NAD 83		32/23
LAST EDITION	(ENC) coverage is availal Nautical Charts" in Section	13305 will be published. I or larger scale Electronic N ole. See "Cancellation of N on I of this LNM for details //www.charts.noaa.gov/M	Navigational Chart IOAA Paper and Raster s. A list of all canceled	NOS 	
•	Ed. 01-JUL-12 lockport and Rockland H 25 CAMDEN-ROCKPOR		NAD 83 PRS ME. Page/Side: N	/A	32/23
LAST EDITION	(ENC) coverage is availal Nautical Charts" in Section	13307 will be published. I or larger scale Electronic N ole. See "Cancellation of N on I of this LNM for details //www.charts.noaa.gov/M	Navigational Chart IOAA Paper and Raster s. A list of all canceled	NOS 	
13308 13th ChartTitle: Fox Islands	s Thorofare	Last LNM: 26/19	NAD 83		32/23
	24 FOX ISLANDS THOR	-		NOS	
LAST EDITION	(ENC) coverage is availal Nautical Charts" in Section	13306 Will be published. I or larger scale Electronic N ole. See "Cancellation of N on I of this LNM for details (/www.charts.noaa.gov/MG	Navigational Chart IOAA Paper and Raster s. A list of all canceled	_	
	Ed. 01-FEB-16 River;Belfast Harbor 21 PENOBSCOT RIVER	Last LNM: 23/20 ME. Page/Side: A	NAD 83		32/23
	No new editions of chart 29-Nov-23. Comparable (ENC) coverage is availal Nautical Charts" in Section	· ·	Navigational Chart IOAA Paper and Raster s. A list of all canceled	NOS 	
	Ed. 01-NOV-17 n and Blue Hill Bays and 16 FRENCHMAN AND B	• •	NAD 83	Pana/Sido: -	32/23
mani r andi 20	IO I RENOTHMAN AND B	EGE THEE DATO AND AF	I ROADILO ML F	NOS	

LAST EDITION	No new editions of chart 29-Nov-23. Comparable (ENC) coverage is availa Nautical Charts" in Section NOAA charts is at https:/	or larger scale Electronic ble. See "Cancellation of on I of this LNM for detai	November 1 November 1 November 2		
	Ed. 01-AUG-14 I Thorofare and Casco P 13 DEER ISLAND THOR	•	NAD 83 ASSAGE. Page/Side: A	NOS	32/23
LAST EDITION	No new editions of chart 29-Nov-23. Comparable (ENC) coverage is availa Nautical Charts" in Section NOAA charts is at https:/	or larger scale Electronic ble. See "Cancellation of on I of this LNM for detai	November 1 November 1 November 2		
13316 24th ChartTitle: Blue Hill Ba		Last LNM: 19/19	NAD 83		32/23
Main Panel 20	11 BLUE HILL BAY ME.	. Page/Side: A			
LAST EDITION	No new editions of chart	13316 will be published	It will be canceled on	NOS	
LAST EDITION	29-Nov-23. Comparable (ENC) coverage is availa Nautical Charts" in Section NOAA charts is at https://	or larger scale Electronic ble. See "Cancellation of on I of this LNM for detai	November 1 November 1 November 2	_	
13318 19th		Last LNM: 14/17	NAD 83		32/23
	n Bay and Mount Desert 10 FRENCHMAN BAY A		LAND ME Bogo/Sido	N/A	
Walli Pallel 20	IU FRENCHWAN BATA	IND MOUNT DESERT IS	CAND WE. Page/Side.	NOS	
LAST EDITION	No new editions of chart				
	29-Nov-23. Comparable (ENC) coverage is availal				
	Nautical Charts" in Section	on I of this LNM for detail	ls. A list of all canceled		
	NOAA charts is at https:/	//www.charts.noaa.gov/l	MCD/Dole.shtml.		
	Harbor and Approaches		NAD 83	ND ME Davidolda A	32/23
ChartTitle: Southwest		3		•	32/23
ChartTitle: Southwest Main Panel 20	Harbor and Approaches	DR AND APPROACHES 13321 will be published or larger scale Electronic ble. See "Cancellation of on I of this LNM for detail	S-MOUNT DESERT ISLANDES IS A WAY ISLAND ISLA	ND ME. Page/Side: A NOS 	 32/23
ChartTitle: Southwest Main Panel 20	Harbor and Approaches 9 SOUTHWEST HARBO No new editions of chart 29-Nov-23. Comparable (ENC) coverage is availal Nautical Charts" in Section NOAA charts is at https://	DR AND APPROACHES 13321 will be published or larger scale Electronic ble. See "Cancellation of on I of this LNM for detail	S-MOUNT DESERT ISLANDES IS A WAY ISLAND ISLA	NOS	 32/23
ChartTitle: Southwest Main Panel 20 LAST EDITION 13322 10th ChartTitle: Winter Har	Harbor and Approaches 9 SOUTHWEST HARBO No new editions of chart 29-Nov-23. Comparable (ENC) coverage is availal Nautical Charts" in Section NOAA charts is at https://	DR AND APPROACHES 13321 will be published or larger scale Electronic ble. See "Cancellation of on I of this LNM for deta!//www.charts.noaa.gov/ILast LNM: 30/12	S-MOUNT DESERT ISLAND. It will be canceled on Navigational Chart NOAA Paper and Raster Is. A list of all canceled MCD/Dole.shtml.	NOS	
ChartTitle: Southwest Main Panel 20 LAST EDITION 13322 10th ChartTitle: Winter Hart Main Panel 20	Harbor and Approaches O9 SOUTHWEST HARBO No new editions of chart 29-Nov-23. Comparable (ENC) coverage is availal Nautical Charts" in Section NOAA charts is at https:// Ed. 01-JUN-12 bor O8 WINTER HARBOR M	DR AND APPROACHES 13321 will be published or larger scale Electronic ble. See "Cancellation of on I of this LNM for detai//www.charts.noaa.gov/I Last LNM: 30/12 IE. Page/Side: N/A	S-MOUNT DESERT ISLANDES IS A Will be canceled on Navigational Chart NOAA Paper and Raster Is. A list of all canceled MCD/Dole.shtml. NAD 83	NOS	
ChartTitle: Southwest Main Panel 20 LAST EDITION 13322 10th ChartTitle: Winter Hart Main Panel 20	Harbor and Approaches 09 SOUTHWEST HARBO No new editions of chart 29-Nov-23. Comparable (ENC) coverage is availa Nautical Charts" in Section NOAA charts is at https:// Ed. 01-JUN-12 bor	DR AND APPROACHES 13321 will be published or larger scale Electronic ble. See "Cancellation of on I of this LNM for detai//www.charts.noaa.gov/I Last LNM: 30/12 IE. Page/Side: N/A 13322 will be published or larger scale Electronic ble. See "Cancellation of on I of this LNM for detain of the control of	S-MOUNT DESERT ISLAI It will be canceled on Navigational Chart NOAA Paper and Raster Is. A list of all canceled MCD/Dole.shtml. NAD 83 It will be canceled on Navigational Chart NOAA Paper and Raster Is. A list of all canceled	NOS 	
ChartTitle: Southwest Main Panel 20 LAST EDITION 13322 10th ChartTitle: Winter Hart Main Panel 20	Harbor and Approaches O9 SOUTHWEST HARBO No new editions of chart 29-Nov-23. Comparable (ENC) coverage is availa Nautical Charts" in Sectic NOAA charts is at https:// Ed. 01-JUN-12 bor O8 WINTER HARBOR M No new editions of chart 29-Nov-23. Comparable (ENC) coverage is availa Nautical Charts" in Sectic NOAA charts is at https:// d. 01-APR-15	DR AND APPROACHES 13321 will be published or larger scale Electronic ble. See "Cancellation of on I of this LNM for detai//www.charts.noaa.gov/I Last LNM: 30/12 IE. Page/Side: N/A 13322 will be published or larger scale Electronic ble. See "Cancellation of on I of this LNM for detain of the control of	S-MOUNT DESERT ISLAI It will be canceled on Navigational Chart NOAA Paper and Raster Is. A list of all canceled MCD/Dole.shtml. NAD 83 It will be canceled on Navigational Chart NOAA Paper and Raster Is. A list of all canceled	NOS 	
ChartTitle: Southwest Main Panel 20 LAST EDITION 13322 10th ChartTitle: Winter Harl Main Panel 20 LAST EDITION 13323 9th E ChartTitle: Bar Harbor	Harbor and Approaches O9 SOUTHWEST HARBO No new editions of chart 29-Nov-23. Comparable (ENC) coverage is availa Nautical Charts" in Sectic NOAA charts is at https:// Ed. 01-JUN-12 bor O8 WINTER HARBOR M No new editions of chart 29-Nov-23. Comparable (ENC) coverage is availa Nautical Charts" in Sectic NOAA charts is at https:// d. 01-APR-15	DR AND APPROACHES 13321 will be published or larger scale Electronic ble. See "Cancellation of on I of this LNM for detai//www.charts.noaa.gov/I Last LNM: 30/12 IE. Page/Side: N/A 13322 will be published or larger scale Electronic ble. See "Cancellation of on I of this LNM for detai//www.charts.noaa.gov/I Last LNM: 15/15	S-MOUNT DESERT ISLAI It will be canceled on Navigational Chart NOAA Paper and Raster Is. A list of all canceled MCD/Dole.shtml. NAD 83 It will be canceled on Navigational Chart NOAA Paper and Raster Is. A list of all canceled MCD/Dole.shtml. NAD 83	NOS 	 32/23
ChartTitle: Southwest Main Panel 20 LAST EDITION 13322 10th ChartTitle: Winter Har Main Panel 20 LAST EDITION 13323 9th E ChartTitle: Bar Harbor Main Panel 20 Main Panel 20	No new editions of chart 29-Nov-23. Comparable (ENC) coverage is availa Nautical Charts" in Sectic NOAA charts is at https://bor 08 WINTER HARBOR M No new editions of chart 29-Nov-23. Comparable (ENC) coverage is availa Nautical Charts" in Sectic NOAA charts is at https://ocentre.	DR AND APPROACHES 13321 will be published or larger scale Electronic ble. See "Cancellation of on I of this LNM for detai//www.charts.noaa.gov/I Last LNM: 30/12 IE. Page/Side: N/A 13322 will be published or larger scale Electronic ble. See "Cancellation of on I of this LNM for detai//www.charts.noaa.gov/I Last LNM: 15/15 NT DESERT ISLAND M	S-MOUNT DESERT ISLAI It will be canceled on Navigational Chart NOAA Paper and Raster Is. A list of all canceled MCD/Dole.shtml. NAD 83 It will be canceled on Navigational Chart NOAA Paper and Raster Is. A list of all canceled MCD/Dole.shtml. NAD 83 E. Page/Side: A	NOS 	 32/23
ChartTitle: Southwest Main Panel 20 LAST EDITION 13322 10th ChartTitle: Winter Har Main Panel 20 LAST EDITION 13323 9th E ChartTitle: Bar Harbor Main Panel 20 Main Panel 20	Harbor and Approaches O9 SOUTHWEST HARBO No new editions of chart 29-Nov-23. Comparable (ENC) coverage is availa Nautical Charts" in Sectic NOAA charts is at https:// Ed. 01-JUN-12 bor O8 WINTER HARBOR M No new editions of chart 29-Nov-23. Comparable (ENC) coverage is availa Nautical Charts" in Sectic NOAA charts is at https:// d. 01-APR-15 Mount Desert Island	DR AND APPROACHES 13321 will be published or larger scale Electronic ble. See "Cancellation of on I of this LNM for detai//www.charts.noaa.gov/I Last LNM: 30/12 IE. Page/Side: N/A 13322 will be published or larger scale Electronic ble. See "Cancellation of on I of this LNM for detai//www.charts.noaa.gov/I Last LNM: 15/15 NT DESERT ISLAND M 13323 will be published or larger scale Electronic ble. See "Cancellation of on I of this LNM for detai/www.charts.noaa.gov/I	S-MOUNT DESERT ISLAI It will be canceled on Navigational Chart NOAA Paper and Raster Isl. A list of all canceled MCD/Dole.shtml. NAD 83 It will be canceled on Navigational Chart NOAA Paper and Raster Isl. A list of all canceled MCD/Dole.shtml. NAD 83 E. Page/Side: A It will be canceled on Navigational Chart NOAA Paper and Raster Isl. A list of all canceled MCD/Dole.shtml.	NOS	 32/23
ChartTitle: Southwest Main Panel 20 LAST EDITION 13322 10th ChartTitle: Winter Har Main Panel 20 LAST EDITION 13323 9th E ChartTitle: Bar Harbor Main Panel 20 Main Panel 20	No new editions of chart 29-Nov-23. Comparable (ENC) coverage is availa Nautical Charts" in Section NOAA charts is at https:// Bd. 01-JUN-12 (ENC) coverage is availa Noak charts is at https:// Bd. 01-JUN-12 (ENC) coverage is availa No new editions of chart 29-Nov-23. Comparable (ENC) coverage is availa Nautical Charts" in Section NOAA charts is at https:// Bd. 01-APR-15 (ENC) coverage is availa Noak Charts is at https:// Mo new editions of chart 29-Nov-23. Comparable (ENC) coverage is availa Nautical Charts" in Section NOAA charts is at https://	DR AND APPROACHES 13321 will be published or larger scale Electronic ble. See "Cancellation of on I of this LNM for detai//www.charts.noaa.gov/I Last LNM: 30/12 IE. Page/Side: N/A 13322 will be published or larger scale Electronic ble. See "Cancellation of on I of this LNM for detai//www.charts.noaa.gov/I Last LNM: 15/15 NT DESERT ISLAND M 13323 will be published or larger scale Electronic ble. See "Cancellation of on I of this LNM for detai/www.charts.noaa.gov/I	S-MOUNT DESERT ISLAI It will be canceled on Navigational Chart NOAA Paper and Raster Isl. A list of all canceled MCD/Dole.shtml. NAD 83 It will be canceled on Navigational Chart NOAA Paper and Raster Isl. A list of all canceled MCD/Dole.shtml. NAD 83 E. Page/Side: A It will be canceled on Navigational Chart NOAA Paper and Raster Isl. A list of all canceled MCD/Dole.shtml.	NOS	 32/23
ChartTitle: Southwest Main Panel 20th LAST EDITION 13322 10th ChartTitle: Winter Hart Main Panel 20th LAST EDITION 13323 9th E ChartTitle: Bar Harbor Main Panel 20th LAST EDITION 13324 15th ChartTitle: Tibbett Nat	No new editions of chart 29-Nov-23. Comparable (ENC) coverage is availa Nautical Charts" in Sectic NOAA charts is at https://bor 08 WINTER HARBOR M No new editions of chart 29-Nov-23. Comparable (ENC) coverage is availa Nautical Charts" in Sectic NOAA charts is at https://occept.coverage is availa Nautical Charts" in Sectic NOAA charts is at https://occept.coverage is availa Nautical Charts in Sectic NOAA charts is at https://occept.coverage is availa Nautical Charts" in Sectic No new editions of chart 29-Nov-23. Comparable (ENC) coverage is availa Nautical Charts in Sectic NOAA charts is at https://occept.coverage.	DR AND APPROACHES 13321 will be published or larger scale Electronic ble. See "Cancellation of on I of this LNM for detai//www.charts.noaa.gov/I Last LNM: 30/12 IE. Page/Side: N/A 13322 will be published or larger scale Electronic ble. See "Cancellation of on I of this LNM for detai//www.charts.noaa.gov/I Last LNM: 15/15 NT DESERT ISLAND M 13323 will be published or larger scale Electronic ble. See "Cancellation of on I of this LNM for detai//www.charts.noaa.gov/I Last LNM: 15/15 NT DESERT ISLAND M 13323 will be published or larger scale Electronic ble. See "Cancellation of on I of this LNM for detai//www.charts.noaa.gov/I Last LNM: 19/19	S-MOUNT DESERT ISLAI It will be canceled on Navigational Chart NOAA Paper and Raster Is. A list of all canceled MCD/Dole.shtml. NAD 83 It will be canceled on Navigational Chart NOAA Paper and Raster Is. A list of all canceled MCD/Dole.shtml. NAD 83 E. Page/Side: A It will be canceled on Navigational Chart NOAA Paper and Raster Is. A list of all canceled MCD/Dole.shtml. NAD 83 It will be canceled on Navigational Chart NOAA Paper and Raster Is. A list of all canceled MCD/Dole.shtml. NAD 83	NOS	 32/23 32/23
ChartTitle: Southwest Main Panel 20 LAST EDITION 13322 10th ChartTitle: Winter Hart Main Panel 20 LAST EDITION 13323 9th E ChartTitle: Bar Harbor Main Panel 20 LAST EDITION 13324 15th ChartTitle: Tibbett Nar Main Panel 20	No new editions of chart 29-Nov-23. Comparable (ENC) coverage is availa Nautical Charts" in Section NOAA charts is at https:// Bd. 01-JUN-12 (ENC) coverage is availa NoAA charts is at https:// Bd. 01-JUN-12 (ENC) coverage is availa No new editions of chart 29-Nov-23. Comparable (ENC) coverage is availa Nautical Charts" in Section NOAA charts is at https:// d. 01-APR-15 (Mount Desert Island O7 BAR HARBOR-MOUNT Desert Island O7 BAR HARBOR-MOUNT No new editions of chart 29-Nov-23. Comparable (ENC) coverage is availa Nautical Charts" in Section NOAA charts is at https://	DR AND APPROACHES 13321 will be published or larger scale Electronic ble. See "Cancellation of on I of this LNM for detai//www.charts.noaa.gov/I Last LNM: 30/12 IE. Page/Side: N/A 13322 will be published or larger scale Electronic ble. See "Cancellation of on I of this LNM for detai//www.charts.noaa.gov/I Last LNM: 15/15 NT DESERT ISLAND M 13323 will be published or larger scale Electronic ble. See "Cancellation of on I of this LNM for detai//www.charts.noaa.gov/I Last LNM: 15/15 NT DESERT ISLAND M 13323 will be published or larger scale Electronic ble. See "Cancellation of on I of this LNM for detai//www.charts.noaa.gov/I Last LNM: 19/19 TO SCHOODIC ISLANI	S-MOUNT DESERT ISLAI It will be canceled on Navigational Chart NOAA Paper and Raster Isl. A list of all canceled MCD/Dole.shtml. NAD 83 It will be canceled on Navigational Chart NOAA Paper and Raster Isl. A list of all canceled MCD/Dole.shtml. NAD 83 E. Page/Side: A It will be canceled on Navigational Chart NOAA Paper and Raster Isl. A list of all canceled MCD/Dole.shtml. NAD 83 E. Page/Side: A It will be canceled on Navigational Chart NOAA Paper and Raster Isl. A list of all canceled MCD/Dole.shtml. NAD 83 D. ME. Page/Side: N/A	NOS	 32/23 32/23

29-Nov-23. Comparable or larger scale Electronic Navigational Chart (ENC) coverage is available. See "Cancellation of NOAA Paper and Raster Nautical Charts" in Section I of this LNM for details. A list of all canceled NOAA charts is at https://www.charts.noaa.gov/MCD/Dole.shtml.

13325 16th Ed. 01-JUL-13 **NAD 83** 32/23 Last LNM: 22/20 ChartTitle: Quoddy Narrows to Petit Manan Island Main Panel 2005 QUODDY NARROWS TO PETIT MANAN ISLAND MAINE. Page/Side: N/A LAST EDITION No new editions of chart 13325 will be published. It will be canceled on 29-Nov-23. Comparable or larger scale Electronic Navigational Chart (ENC) coverage is available. See "Cancellation of NOAA Paper and Raster Nautical Charts" in Section I of this LNM for details. A list of all canceled NOAA charts is at https://www.charts.noaa.gov/MCD/Dole.shtml. 13326 32/23 14th Ed. 01-AUG-14 Last LNM: 21/17 ChartTitle: Machias Bay to Tibbett Narrows Main Panel 2004 MACHIAS BAY TO TIBBETT NARROWS MAINE. Page/Side: A NOS LAST EDITION No new editions of chart 13326 will be published. It will be canceled on 29-Nov-23. Comparable or larger scale Electronic Navigational Chart (ENC) coverage is available. See "Cancellation of NOAA Paper and Raster Nautical Charts" in Section I of this LNM for details. A list of all canceled NOAA charts is at https://www.charts.noaa.gov/MCD/Dole.shtml. 13392 3rd Ed. **NAD 83** 32/23 01-FEB-11 Last LNM: 24/18 ChartTitle: Grand Manan Channel Southern Part Main Panel 2894 GRAND MANAN CHANNEL SOUTHERN PART. Page/Side: N/A NOS LAST EDITION No new editions of chart 13392 will be published. It will be canceled on 29-Nov-23. Comparable or larger scale Electronic Navigational Chart (ENC) coverage is available. See "Cancellation of NOAA Paper and Raster Nautical Charts" in Section I of this LNM for details. A list of all canceled NOAA charts is at https://www.charts.noaa.gov/MCD/Dole.shtml. 13394 01-AUG-13 Last LNM: 22/20 32/23 ChartTitle: Grand Manan Channel Northern Part; North Head and Flagg Cove Main Panel 2895 U.S. & CANADA MAINE NEW BRUNSWICK N.GRAND MANAN CHNL. Page/Side: N/A NOS LAST EDITION No new editions of chart 13394 will be published. It will be canceled on 29-Nov-23. Comparable or larger scale Electronic Navigational Chart (ENC) coverage is available. See "Cancellation of NOAA Paper and Raster Nautical Charts" in Section I of this LNM for details. A list of all canceled NOAA charts is at https://www.charts.noaa.gov/MCD/Dole.shtml. 13396 7th Ed. 01-NOV-15 Last LNM: 22/20 **NAD 83** 32/23 ChartTitle: Campobello Island; Eastport Harbor Main Panel 2248 CAMPOBELLO ISLAND. Page/Side: A NOS LAST EDITION No new editions of chart 13396 will be published. It will be canceled on 29-Nov-23. Comparable or larger scale Electronic Navigational Chart (ENC) coverage is available. See "Cancellation of NOAA Paper and Raster Nautical Charts" in Section I of this LNM for details. A list of all canceled NOAA charts is at https://www.charts.noaa.gov/MCD/Dole.shtml. 13398 32/23 4th Ed. 01-NOV-12 Last LNM: 48/12 **NAD 83** ChartTitle: Passamaquoddy Bay and St. Croix River; Beaver Harbor; Saint Andrews; Todds Point Main Panel 2896 PASSAMAQUODDY BAY AND ST. CROIX RIVER. Page/Side: N/A NOS LAST EDITION No new editions of chart 13398 will be published. It will be canceled on 29-Nov-23. Comparable or larger scale Electronic Navigational Chart (ENC) coverage is available. See "Cancellation of NOAA Paper and Raster

SECTION V - ADVANCE NOTICES

Nautical Charts" in Section I of this LNM for details. A list of all canceled NOAA charts is at https://www.charts.noaa.gov/MCD/Dole.shtml.

This section contains advance notice of approved projects, changes to aids to navigation, or upcoming temporary changes such as dredging, etc.

Mariners are advised to use caution while transiting these areas.

SUMMARY OF ADVANCED APPROVED PROJECTS

Approved Project(s) Project Date Ref. LNM
None

Advance Notice(s)

RI-NARRAGANSETT BAY (CHART 13221)-MOUNT HOPE BAY-KICKAMUIT RIVER

The U.S. Coast Guard is considering making the following changes to Aids to Navigation to this waterway:

CHANGE the seasonal status of the following aids in the Kickamuit River from Permanently maintained to Remove for the winter season from 15 November to 1 May. Steel hulls will be permanently changed to foam hulls to compensate for shoaling in the river.

Kickamuit River Buoy 1 (LLNR 18970)

Kickamuit River Buoy 2 (LLNR 18975)

Kickamuit River Buoy 4 (LLNR 18980) Kickamuit River Buoy 6 (LLNR 18985)

Kickamuit River Buoy 7 (LLNR 18987)

Previously advertised as a Proposal in LNM 20/22 Refer to Project No. 01-22-014.

E-mail can be sent to: D01-SMB-DPWPublicComments@uscg.mil.

Charts: 13221 13226 LNM: 20/23

ME-FRENCHMAN AND BLUE HILL BAYS AND APPROACHES-FRENCHMAN BAY

The U.S. Coast Guard is considering making the following changes to Aids to Navigation to facilitate navigation in this waterway:

DISESTABLISH Turtle Island Ledge Gong Buoy 2 (LLNR 1855).

Previously advertised as a Proposal in LNM 18/23 Refer to Project No. 01-23-030.

E-mail can be sent to: D01-SMB-DPWPublicComments@uscg.mil.

Charts: 13312 13318 13322 LNM: 18/23

MA-SEACOAST- GEORGES BANK AND NANTUCKET SHOALS (Chart 13200)-BOSTON HARBOR APPROACH

The U.S. Coast Guard will be making the following changes to Aids to Navigation to facilitate navigation in this waterway:

REMOVE the RACON and WHISTLE from Boston Lighted Whistle Buoy B (LLNR 410/10676) and ADD an AIS signal to the aid.

Previously advertised as a Proposal in LNM 01/23 Refer to Project No. 01-23-003. E-mail can be sent to: D01-SMB- DPWPublicComments@uscg.mil.

Charts: 13003 13006 13009 13260 13267 LNM: 01/23

ME-FRENCHMAN AND BLUE HILL BAYS AND APPROACHES-FRENCHMAN BAY

The U.S. Coast Guard will be making the following changes to Aids to Navigation to facilitate navigation in this waterway:

DISESTABLISH Frenchman Bay Lighted Buoy FB (LLNR 1860) and ADD an AIS virtual signal to the assigned position.

Previously advertised as a Proposal in LNM 35/22 Refer to Project No. 01-22-063. E-mail can be sent to: D01-SMB- DPWPublicComments@uscg.mil.

LNM: 35/22

ME-SEACOAST- BAY OF FUNDY TO CAPE COD (Chart 13260)-PORTLAND HARBOR APPROACH

The U.S. Coast Guard will be making the following changes to Aids to Navigation to facilitate navigation in this waterway:

REMOVE the RACON and WHISTLE from Portland Lighted Whistle Buoy P (LLNR 45/7480) and ADD an AIS signal to the aid.

Previously advertised as a Proposal in LNM 01/23 Refer to Project No. 01-23-002. E-mail can be sent to: D01-SMB- DPWPublicComments@uscg.mil.

Charts: 13003 13006 13009 13286 13288 LNM: 01/23

NY AND NJ-NEW YORK HARBOR (Chart 12327)-SANDY HOOK CHANNEL

The U.S. Coast Guard will be making the following changes to Aids to Navigation to facilitate navigation in this waterway:

REMOVE the RACON and WHISTLE from Scotland Lighted Whistle Buoy S (LLNR 35085) and ADD an AIS signal to the aid.

Previously advertised as a Proposal in LNM 01/23 Refer to Project No. 01-23-007. E-mail can be sent to: D01-SMB- DPWPublicComments@uscg.mil.

Charts: 12300 13326 LNM: 01/23

NY-BLOCK ISLAND SOUND AND GARDINERS BAY (Chart 13209)

The U.S. Coast Guard will be making the following changes to Aids to Navigation to facilitate navigation in this waterway:

REMOVE the RACON and WHISTLE from Valiant Rock Lighted Whistle Buoy 11 (LLNR 19825) and ADD an AIS signal to the aid.

Previously advertised as a Proposal in LNM 01/23 Refer to Project No. 01-23-005. E-mail can be sent to: D01-SMB- DPWPublicComments@uscg.mil.

Charts: 12300 12354 12372 13205 13212 LNM: 01/23

NY-NEW YORK HARBOR (Chart 12327)-AMBROSE CHANNEL

The U.S. Coast Guard will be making the following changes to Aids to Navigation to facilitate navigation in this waterway:

REMOVE the RACON and WHISTLE from Ambrose Channel Lighted Whistle Buoy A (LLNR 34785) and ADD an AIS signal to the aid.

Previously advertised as a Proposal in LNM 01/23 Refer to Project No. 01-23-006. E-mail can be sent to: D01-SMB- DPWPublicComments@uscq.mil.

Charts: 12300 12326 13006

LNM: 01/23

MA-BOSTON INNER HARBOR (Chart 13272)-PRESIDENT ROADS-BOSTON MAIN CHANNEL-Revised

MA-BOSTON INNER HARBOR (Chart 13272)-PRESIDENT ROADS-BOSTON MAIN CHANNEL

The U.S. Coast Guard will be making the following changes to Aids to Navigation to this waterway:

RELOCATE Boston Main Channel Lighted Buoy 10 (LLNR 10910) to (PA) 42-20-39.847N 071-00-38.042W.

ESTABLISH Boston Harbor Main Channel Lighted Buoy 10A Red, Quick Flash Red in (PA) 42-20-44.921N 071-00-44.222W.

ESTABLISH a Virtual AIS signal in (PA) 42-20-50.259N 071-00-52.976W.

Previously advertised as a Proposal in LNM 09/23 Refer to Project No. 01-23-014. E-mail can be sent to: D01-SMB-DPWPublicComments@uscq.mil .

Chart 13272 LNM: 09/23

MAINE-PENOBSCOT BAY AND APPROACHES (Chart 13302)-WEST PENOBSCOT BAY-INNER BAY LEDGES

The U.S. Coast Guard will be making the following changes to Aids to Navigation to this waterway:

PERMANENTLY DISCONTINUE Shag Rock Daybeacon 9 (LLNR 4115).

Aid was destroyed by a storm. Aid was on a rock that is part of the shoreline with no navigable water between Owls Head and the rock. Shag Rock is well marked on all electronic and paper charts.

Previously advertised as a Proposal in LNM 11/22 Refer to Project No. 01-22-014.

E-mail can be sent to: D01-SMB-DPWPublicComments@uscg.mil

Charts: 13303 13305 13307 LNM: 11/22

MAINE-PENOBSCOT BAY AND APPROACHES (Chart 13302)-WEST PENOBSCOT BAY-INNER BAY LEDGES

The U.S. Coast Guard will be making the following changes to Aids to Navigation to this waterway:

PERMANENTLY DISCONTINUE Drunkard Ledge Daybeacon (LLNR 4100).

Aid has been destroyed in a storm. Aid does not have any navigational significance and does not mark a navigable channel. Drunkard Ledge is well marked on all electronic and paper charts.

Previously advertised as a Proposal in LNM 13/22 Refer to Project No. 01-22-018.

E-mail can be sent to:

D01-SMB-DPWPublicComments@uscg.mil .

Charts: 13302 13305 13308 LNM: 13/22

MAINE-PENOBSCOT BAY-FOX ISLAND THOROFARE

The U.S. Coast Guard will be making the following changes to Aids to Navigation to this waterway:

PERMANENTLY DISCONTINUE Fiddler Ledge Daybeacon (LLNR 3985).

Aid is redundant and has no navigational significance and is not marking a navigable waterway. Fiddler Ledge is well marked on electronic and paper charts.

Previously advertised as a Proposal in LNM 13/22 Refer to Project No. 01-22-017.

E-mail can be sent to:

D01-SMB-DPWPublicComments@uscg.mil .

Charts: 13302 13305 13308 LNM: 13/22

MA-SEACOAST (Massachusetts)-First District- GEORGES BANK AND NANTUCKET SHOALS (Chart 13200)-APPROACHES TO BOSTON HARBOR

The U.S. Coast Guard will be making the following changes to Aids to Navigation to this waterway:

CHANGE The Graves Light (LLNR 390/10679) light signal from Flashing (2) White every 12 seconds to Group Flashing (3) White every 15 seconds. Nominal range of 15NM will not decrease. This change encompasses a new lens and LED light source in the cupola.

This change will occur in the fall.

Previously advertised as a Proposal in LNM 23/21 Refer to Project No. 01-20-073.

E-mail can be sent to:

D01-SMB-DPWPublicComments@uscg.mil

13003 13006 13009 13200 13260 13267 13274 LNM: 23/21

RI-SEACOAST-NARRAGANSETT BAY (Chart 13221)-EASTERN APPROACH

The U.S. Coast Guard will be making the following changes to Aids to Navigation to facilitate navigation in this waterway:

REMOVE the RACON and WHISTLE from Narragansett Bay Entrance Lighted Whistle Buoy NB (LLNR 17675) and ADD an AIS signal to the aid.

Previously advertised as a Proposal in LNM 01/23 Refer to Project No. 01-23-004. E-mail can be sent to: D01-SMB- DPWPublicComments@uscq.mil.

Charts: 12300 13218 13221 LNM: 48/22

ME-CASCO BAY (CHART 13290)-MERRICONEAG SOUND APPROACH

The U.S. Coast Guard will be making the following changes to this waterway:

PERMANENTLY DISESTABLISH Little Mark Island Monument Daybeacon (LLNR 6700).

Previously advertised as a Proposal in LNM 43/21 Refer to Project No. 01-21-020.

E-mail can be sent to:

D01-SMB-DPWPublicComments@uscg.mil .

Charts: 13288 13290 LNM: 43/21

SECTION VI - PROPOSED CHANGES

Periodically, the Coast Guard evaluates its system of aids to navigation to determine whether the conditions for which the aids to navigation were established have changed. When changes occur, the feasibility of improving, relocating, replacing, or discontinuing aids are considered. This section contains notice(s) of non-approved, proposed projects open for comment. SPECIAL NOTE: Mariners are requested to respond in writing to the District office unless otherwise noted (see banner page for address).

PROPOSED WATERWAY PROJECTS OPEN FOR PUBLIC COMMENT

Closing Docket No. Ref. LNM Proposed Project(s)

None

Proposed Change Notice(s)

NY-LONG ISLAND)-SHELTER ISLAND SOUND AND PECONIC BAYS (Chart 12358)-FLANDERS BAY

The U.S. Coast Guard is considering making the following changes to Aids to Navigation to this waterway:

CHANGE the seasonal status date from Seasonally installed on 1 April to installed 15 April.

Flanders Bay Lighted Buoy 4 (LLNR 28910) Flanders Bay Lighted Buoy 2 (LLNR 28905) Flanders Bay Buoy 5 (LLNR 28915) Flanders Bay Buoy 7 (LLNR 28920)

Flanders Bay Lighted Buoy 8 (LLNR 28925) Flanders Bay Lighted Buoy 9 (LLNR 28930)

Interested Mariners are strongly encouraged to comment on this proposal in writing, either personally or through their organization. All comments will be carefully considered and are requested prior to 18 August 2023 to complete the process. To most effectively consider your feedback and improve or data collection when responding to this proposal, please include size and type of vessel, recreational or commercial, and distance from aid that you start looking for it, and if and how you use the signal. Please do not call the Coast Guard via telephone or other means, only written responses to this proposal will be accepted. Refer to Project No. 01-23-055. E-mail can be sent to: D01-SMB-DPWPublicComments@uscq.mil.

Chart 12352 LNM: 27/23

NY-LONG ISLAND)-SHINNECOCK BAY TO EAST ROCKAWAY INLET (Chart 12352)-HEMPSTEAD BAY-REYNOLDS CHANNEL

The U.S. Coast Guard is considering making the following changes to Aids to Navigation to this waterway:

CHANGE the seasonal status date from Seasonally installed on 1 April to installed 15 April.

Reynolds Channel Lighted Buoy 14 (LLNR 32090) Reynolds Channel Buoy 15 (LLNR 32530) Reynolds Channel Buoy 16 (LLNR 32305) Reynolds Channel Lighted Buoy 21 (LLNR 32550)

Reynolds Channel Lighted Buoy 24 (LLNR 32555)

Interested Mariners are strongly encouraged to comment on this proposal in writing, either personally or through their organization. All comments will be carefully considered and are requested prior to 18 August 2023 to complete the process. To most effectively consider your feedback and improve or data collection when responding to this proposal, please include size and type of vessel, recreational or commercial, and distance from aid that you start looking for it, and if and how you use the signal. Please do not call the Coast Guard via telephone or other means, only written responses to this proposal will be accepted. Refer to Project No. 01-23-055. E-mail can be sent to: D01-SMB-DPWPublicComments@uscg.mil.

LNM: 27/23 Chart 12352

NY-LONG ISLAND- SHINNECOCK BAY TO EAST ROCKAWAY INLET (Chart 12352)-GREAT SOUTH BAY

The U.S. Coast Guard is considering making the following changes to Aids to Navigation to this waterway:

CHANGE the seasonal status date from Seasonally installed on 1 April to installed 1 May.

Farm Shoals Channel Buoy 7 (LLNR 29230)

East Channel Lighted Buoy 8 (LLNR 29245)
East Channel Lighted Buoy 12 (LLNR 29270)
East Channel Lighted Buoy 12 (LLNR 29295)
East Channel Lighted Buoy 21 (LLNR 29295)
East Channel Lighted Buoy EN (LLNR 29335)
Range Channel Lighted Buoy 4 (29370)

East Channel Lighted Buoy 24 (LLNR 29300)

Great South Bay Lighted Buoy 34 (LLNR 29344) Great South Bay Lighted Buoy 35 (LLNR 29345)

Great South Bay Lighted Buoy 36 (LLNR 29350)

West Channel Lighted Buoy 4 (LLNR 29380)
West Channel Lighted Buoy 7 (LLNR 29395)
West Channel Lighted Buoy 10 (LLNR 29405)
West Channel Lighted Buoy 10 (LLNR 29405)

North Channel Lighted Buoy 1 (LLNR 29449)
North Channel Lighted Buoy 3 (LLNR 29450)
North Channel Lighted Buoy 4 (LLNR 29455)
North Channel Lighted Buoy 8 (LLNR 29465)

Bay Shore Lighted Buoy 2 (LLNR 29670) Patchogue Bay Entrance Lighted Buoy 1 (LLNR 29740)

Interested Mariners are strongly encouraged to comment on this proposal in writing, either personally or through their organization. All comments will be carefully considered and are requested prior to 18 August 2023 to complete the process. To most effectively consider your feedback and improve or data collection when responding to this proposal, please include size and type of vessel, recreational or commercial, and distance from aid that you start looking for it, and if and how you use the signal. Please do not call the Coast Guard via telephone or other means, only written responses to this proposal will be accepted. Refer to Project No. 01-23-056. E-mail can be sent to: D01-SMB-DPWPublicComments@uscq.mil.

Chart 12352 LNM: 27/23

NY-LONG ISLAND- SHINNECOCK BAY TO EAST ROCKAWAY INLET (Chart 12352)-GREAT SOUTH BAY-DICKERSON CHANNEL

The U.S. Coast Guard is considering making the following changes to Aids to Navigation to this waterway:

CHANGE the seasonal status date from Seasonally installed on 1 April to installed 15 April.

Dickerson Channel Buoy 2 (LLNR 29420)
Dickerson Channel Buoy 4 (LLNR 29430)
Dickerson Channel Buoy 5 (LLNR 29435)
Dickerson Channel Buoy 5 (LLNR 29435)

Dickerson Channel Buoy 6 (LLNR 29440)

Interested Mariners are strongly encouraged to comment on this proposal in writing, either personally or through their organization. All comments will be carefully considered and are requested prior to 18 August 2023 to complete the process. To most effectively consider your feedback and improve or data collection when responding to this proposal, please include size and type of vessel, recreational or commercial, and distance from aid that you start looking for it, and if and how you use the signal. Please do not call the Coast Guard via telephone or other means, only written responses to this proposal will be accepted. Refer to Project No. 01-23-051. E-mail can be sent to: D01-SMB-DPWPublicComments@uscg.mil.

Chart 12352 LNM: 27/23

NY-LONG ISLAND- SHINNECOCK BAY TO EAST ROCKAWAY INLET (Chart 12352)-MORICHES INLET

The U.S. Coast Guard is considering making the following changes to Aids to Navigation to this waterway:

CHANGE the seasonal status from Seasonally Removed to Removed when endangered by ice. (This will leave the summer hull on scene throughout the year if no ice is present).

Moriches Inlet Danger Rock Buoy West (LLNR 29107.4) Moriches Inlet Danger Rock Buoy East (LLNR 29107.5)

CHANGE the seasonal status from Seasonally Removed when endangered to Removed from 1 November to 15 April.

Moriches Bay Lighted Buoy 30 (LLNR 30370) Moriches Bay Lighted Buoy 34 (LLNR 30385) Moriches Bay Lighted Buoy 37 (LLNR 30415)

Interested Mariners are strongly encouraged to comment on this proposal in writing, either personally or through their organization. All comments will be carefully considered and are requested prior to 18 August 2023 to complete the process. To most effectively consider your feedback and improve or data collection when responding to this proposal, please include size and type of vessel, recreational or commercial, and distance from aid that you start looking for it, and if and how you use the signal. Please do not call the Coast Guard via telephone or other means, only written responses to this proposal will be accepted. Refer to Project No. 01-23-050. E-mail can be sent to: D01-SMB-DPWPublicComments@uscg.mil.

Chart 12352 LNM: 27/23

NY-LONG ISLAND- SHINNECOCK BAY TO EAST ROCKAWAY INLET (Chart 12352)-SHINNECOCK BAY

The U.S. Coast Guard is considering making the following changes to Aids to Navigation to this waterway:

CHANGE the seasonal status from Seasonally Replaced to Replaced when endangered by ice. (This will leave the summer hull on scene throughout the year if no ice is present).

Shinnecock Bay Lighted Buoy 29 (LLNR 30865)

Interested Mariners are strongly encouraged to comment on this proposal in writing, either personally or through their organization. All comments will be carefully considered and are requested prior to 18 August 2023 to complete the process. To most effectively consider your feedback and improve or data collection when responding to this proposal, please include size and type of vessel, recreational or commercial, and distance from aid that you start looking for it, and if and how you use the signal. Please do not call the Coast Guard via telephone or other means, only written responses to this proposal will be accepted. Refer to Project No. 01-23-053. E-mail can be sent to: D01-SMB-DPWPublicComments@uscg.mil.

Chart 12352 LNM: 27/23

NY-LONG ISLAND- SHINNECOCK BAY TO EAST ROCKAWAY INLET (Chart 12352)-SLOOP CHANNEL-OAK ISLAND CHANNEL

The U.S. Coast Guard is considering making the following changes to Aids to Navigation to this waterway:

CHANGE the seasonal status date from Seasonally installed on 1 April to installed 15 April.

Oak Island Channel Junction Light SO (LLNR 31380)
Oak Island Channel Buoy 2 (LLNR 31385
Oak Island Channel Buoy 3 (LLNR 31390)
Oak Island Channel Buoy 5 (LLNR 31400)
Oak Island Channel Buoy 7 (LLNR 31400)
Oak Island Channel Buoy 7 (LLNR 31400)
Oak Island Channel Buoy 8 (LLNR 31400)
Oak Island Channel Buoy 8 (LLNR 31400)

Interested Mariners are strongly encouraged to comment on this proposal in writing, either personally or through their organization. All comments will be carefully considered and are requested prior to 18 August 2023 to complete the process. To most effectively consider your feedback and improve or data collection when responding to this proposal, please include size and type of vessel, recreational or commercial, and distance from aid that you start looking for it, and if and how you use the signal. Please do not call the Coast Guard via telephone or other means, only written responses to this proposal will be accepted. Refer to Project No. 01-23-052. E-mail can be sent to: D01-SMB-DPWPublicComments@uscg.mil.

Chart 12352 LNM: 27/23

NY-LONG ISLAND- SHINNECOCK BAY TO EAST ROCKAWAY INLET (Chart 12352)-STATE BOAT CHANNEL

The U.S. Coast Guard is considering making the following changes to Aids to Navigation to this waterway:

CHANGE the seasonal installation date to installed by 15 April.

State Boat Channel Buoy 5 (LLNR 31125)
State Boat Channel Buoy 16 (LLNR 31180)
State Boat Channel Buoy 54 (LLNR 31295)
State Boat Channel Buoy 54 (LLNR 31295)
State Boat Channel Buoy 56 (LLNR 31305)
State Boat Channel Buoy 56 (LLNR 31315)
State Boat Channel Buoy 58 (LLNR 31315)
State Boat Channel Buoy 58 (LLNR 31315)
State Boat Channel Buoy 59 (LLNR 31320)
State Boat Channel Buoy 59 (LLNR 31340)
State Boat Channel Buoy 64 (LLNR 31340)
State Boat Channel Buoy 76 (LLNR 31436)
State Boat Channel Buoy 76 (LLNR 31445)
State Boat Channel Buoy 78 (LLNR 31445)
State Boat Channel Buoy 78 (LLNR 314460)

Interested Mariners are strongly encouraged to comment on this proposal in writing, either personally or through their organization. All comments will be carefully considered and are requested prior to 18 August 2023 to complete the process. To most effectively consider your feedback and improve or data collection when responding to this proposal, please include size and type of vessel, recreational or commercial, and distance from aid that you start looking for it, and if and how you use the signal. Please do not call the Coast Guard via telephone or other means, only written responses to this proposal will be accepted. Refer to Project No. 01-23-054. E-mail can be sent to: D01-SMB-DPWPublicComments@uscg.mil.

Chart 12352 LNM: 27/23

NY-LONG ISLAND-SHELTER ISLAND SOUND AND PECONIC BAYS (Chart 12358)-PECONIC BAY

The U.S. Coast Guard is considering making the following changes to Aids to Navigation to this waterway:

CHANGE the seasonal status from Seasonally Replaced by an ice resistant hull to Replaced by an ice resistant hull when endangered by ice. (This will leave the summer hull on scene throughout the year if no ice is present).

Little Peconic Bay Lighted Buoy 17 (LLNR 28505) Little Peconic Bay Lighted Buoy 18 (LLNR 28510) Little Peconic Bay Lighted Buoy 20 (LLNR 28570) North Race Lighted Buoy 3 (LLNR 28690)

Great Peconic Bay Lighted Buoy 22 (LLNR 28750)

Interested Mariners are strongly encouraged to comment on this proposal in writing, either personally or through their organization. All comments will be carefully considered and are requested prior to 18 August 2023 to complete the process. To most effectively consider your feedback and improve or data collection when responding to this proposal, please include size and type of vessel, recreational or commercial, and distance from aid that you start looking for it, and if and how you use the signal. Please do not call the Coast Guard via telephone or other means, only written responses to this proposal will be accepted. Refer to Project No. 01-23-047. E-mail can be sent to: D01-SMB-DPWPublicComments@uscg.mil.

Charts: 12354 12358 LNM: 27/23

NY-LONG ISLAND-SHELTER ISLAND SOUND AND PECONIC BAYS (Chart 12358)-SHELTER ISLAND SOUND NORTH AND SOUTH CHANNEL

The U.S. Coast Guard is considering making the following changes to Aids to Navigation to this waterway:

CHANGE the seasonal status from Seasonally Replaced by an ice resistant hull to Replaced by an ice resistant hull when endangered by ice. (This will leave the summer hull on scene throughout the year if no ice is present).

Shelter Island Sound South Channel Lighted Buoy 11 (LLNR 28315) Shelter Island Sound South Channel Lighted Buoy 15 (LLNR 28405)

Shelter Island Sound South Channel Lighted Buoy 16 (LLNR 28450)

Shelter Island Sound North Channel Lighted Buoy 10 (LLNR 28052)

Shelter Island Sound North Channel Lighted Buoy 11 (LLNR 28135)

Shelter Island Sound North Channel Lighted Buoy 12 (LLNR 28180)

Interested Mariners are strongly encouraged to comment on this proposal in writing, either personally or through their organization. All comments will be carefully considered and are requested prior to 18 August 2023 to complete the process. To most effectively consider your feedback and improve or data collection when responding to this proposal, please include size and type of vessel, recreational or commercial, and distance from aid that you start looking for it, and if and how you use the signal. Please do not call the Coast Guard via telephone or other means, only written responses to this proposal will be accepted. Refer to Project No. 01-23-049. E-mail can be sent to: D01-SMB-DPWPublicComments@uscq.mil.

Charts: 12354 12358 LNM: 27/23

MA-NANTUCKET SOUND AND APPROACHES (Chart 13237)-NANTUCKET HARBOR, HYANNIS HARBOR, WAQUOIT BAY, WEST FALMOUTH AND WILD HARBOR

The U.S. Coast Guard is considering making the following change to Aids to Navigation:

CHANGE the seasonal relief dates (information changing is in parenthesis after the aid name) to "Removed when endangered by ice" on the following aids;

NANTUCKET HARBOR CHANNEL LIGHTED BUOY 2 (LLNR 15145) (Replaced by LIB from Nov. 15 to May 1.)

HYANNIS HARBOR LIGHTED BUOY 4 (LLNR 14525) (Replaced by LIB from Dec. 1 to Apr. 1.)

WAQUOIT BAY ENTRANCE LIGHTED BELL BUOY 2 (LLNR 14825) (Maintained from Apr. 1 to Dec. 1.)

WEST FALMOUTH HARBOR ENTRANCE LIGHTED BELL BUOY 2 (LLNR 16385) (Replaced by nun from Dec. 1 to Apr. 1.)

WILD HARBOR LIGHTED BUOY 1 (LLNR 16450) (Maintained from Apr. 1 to Dec. 1.)

Interested Mariners are strongly encouraged to comment on this proposal in writing, either personally or through their organization. All comments will be carefully considered and are requested prior to 18 August 2023 to complete the process. In order to most effectively consider your feedback and improve the data collection, when responding to this proposal, please include size and type of vessel, recreational or commercial, and distance from aid that you start looking for it, and if and how you use the signal. Please do not call the Coast Guard via telephone or other means, only written responses to this proposal will be accepted. Refer to Project No. 01-23-042. E-mail can be sent to: D01-SMB-DPWPublicComments@uscg.mil .

Charts: 13229 13230 13237 13241 LNM: 26/23

SECTION VII - GENERAL

This section contains information of general concern to the Mariners. Mariners are advised to use caution while transiting these areas.

MAINE GENERAL NOTICES

Information for Mariners using the Waterways of the State of Maine.

ME-KENNEBEC RIVER-LONG ISLAND

There is an abandoned sailboat aground in the Kennebec River, south of Bath, off the northwest side of Long Island, in the approximate position of 43-46.20N, 069-46.869W, in the vicinity of Kennebec River Lighted Buoy 8. Mariners are advised to use caution when transiting the area and to contact Coast Guard Sector Northern New England Command Center, on VHF FM CH 16 with any navigational, hazardous concerns.



NEW HAMPSHIRE GENERAL NOTICESInformation for Mariners using the Waterways of the State of New Hampshire. Newest on top.

NH- PISCATAQUA RIVER-NEWINGTON

CDM Constructors Inc. will be dismantling a former fuel pier, on the Piscataqua River, in Newington, NH, in position 43-6-27.16N, 070-47-52.85W, from July 19, 2022 through May 2024. Equipment on scene will be sporadic depending on phase of project. Two working barges will be mobilized for crews and heavy equipment (excavator and Lull). Miscellaneous support vessels may also be present, monitoring VHF/CH-13 and 16. Work barges will be centralized to work areas only and will not impede navigation. Mariners are urged to transit at their slowest safe speed to minimize wake and proceed with caution.

Chart 13285 LNM: 29/22

MASSACHUSETTS GENERAL NOTICES

Information for Mariners using the Waterways of the State of Massachusetts. Newest on top.

MA-MYSTIC RIVER

XOCEAN will be conducting operations of remotely piloted Uncrewed Surface Vehicles (USV) out of the Mystic River, boat ramp, from August 14, 2023, to August 16, 2023. The equipment will be engaged in a turbine inspection testing. A support vessel will escort the USV at all times. Although the equipment is uncrewed, it will be manned, throughout the 24-hour operation, piloted remotely using 360-degree cameras and other navigational aids. The USV has a yellow painted superstructure and is equipped with AIS, a flashing yellow light, sound signal, active radar reflector, retroreflective markings, and the words "UNCREWED" will be displayed on the vehicle, to make it conspicuous to other marine traffic. Mariners may contact the USV on VHF-FM CH 16 or the 24-hour command center at (206) 800-0747, for any additional information. Mariners are advised to use caution and keep a sharp lookout when transiting the area.

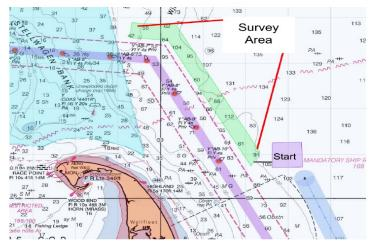


LNM: 32/23

MA-NORTHEAST OF CAPE COD

SAILDRONE, INC. is conducting passive acoustics research with Uncrewed Surface Vehicles (USVs), in an operating area northeast of the Boston Harbor Traffic Lanes, northeast of Cape Cod, MA. Saildrone will deploy two vehicles on or around July 28, 2023. The USVs will be towed from Falmouth Inner Harbor, MA, and will transit through Nantucket Sound and continue to an operating area northeast of the Boston Harbor Traffic Lanes, beginning operations approximately 12 nm east of Highland Light and continuing to survey north, up to 42-23-17N and 070-4-46W. The vehicles will operate no closer than 2.5 miles from the center of the separation zone, for up to 30 days of data collection, from August 7, 2023 to August 28, 2023. From August 29, 2023 to September 15, 2023 the USVs will transit to a holding station offshore, awaiting specific recovery timing. Exact recovery timing will be conditions-dependent and can be communicated after survey start. While operating, the two vehicles will remain within 2 -10 nautical miles of one another, on the northeastern side of the lanes. SAILDRONEs are 23 ft in length, 16 ft tall, orange in color, have a yellow flashing light on top of the wing, and are marked "SAILDRONE". SAILDRONEs are Uncrewed Surface Vehicles (USVs) that are wind propelled and solar powered. The vehicles will have limited maneuverability during operations. Mariners are requested to remain greater than 500 meters away from the research equipment. Questions regarding this notice can be directed to Saildrone Mission Control at missioncontrol@saildrone.com or via phone at +1-(510)-722-6070.





LNM: 30/23

MA-MARTHA'S VINEYARD

Ocean Tech Services, LLC, will be deploying a temporary lighted research buoy south of Martha's Vineyard, in position 41-19-21.150N, 070-34-12.200W, from August 9, 2023, to October 31, 2023. The lighted meteorological and oceanographic buoy will be moored to the seafloor via all-chain mooring and a 4 second flash pattern every 20 seconds. Mariners are advised to use caution and keep a sharp lookout when transiting the area.

LNM: 30/23

MA-MERRIMACK RIVER-NEWBURYPORT HARBOR-PLUM ISLAND SOUND

Due to high river levels, Merrimack River Buoy 34 to Merrimack River Buoy 76 may be unreliable and not marking the navigable channel correctly. Aids to Navigation Team Boston will verify the buoys, once the river returns to normal level. Mariners are advised to contact Coast Guard Sector Boston's Command Center at (617) 223-5761, for any navigational, hazardous conditions and are urged to use caution while transiting the area.

LNM: 19/23

RHODE ISLAND GENERAL NOTICES

Information for Mariners using the Waterways of the State of Rhode Island. Newest on top.

RI-BLOCK ISLAND

XOCEAN will be conducting operations of remotely piloted Uncrewed Surface Vehicles (USV) out of Block Island, New Harbor, from August 21, 2023, to August 23, 2023. The equipment will be engaged in a turbine inspection testing. A support vessel will escort the USV at all times. Although the equipment is uncrewed, it will be manned, throughout the 24-hour operation, piloted remotely using 360-degree cameras and other navigational aids. The USV has a yellow painted superstructure and is equipped with AIS, a flashing yellow light, sound signal, active radar reflector, retroreflective markings, and the words "UNCREWED" will be displayed on the vehicle, to make it conspicuous to other marine traffic. Mariners may contact the the USV on VHF-FM CH 16 or the 24-hour command center at (206) 800-0747, for any additional information. Mariners are advised to use caution and keep a sharp lookout when transiting the area.





NEW YORK GENERAL NOTICES

Information for Mariners using the Waterways of the State of New York including Lake Champlain, NY side. Newest on top.

NY-LONG ISLAND-FIRE ISLAND-MORICHES

Great Lakes Dredge and Dock Company, LLC., will be removing offshore pipe in Moriches and Fire Island Inlets, from August 4, 2023, to September 30, 2023, 24 hours a day, seven days a week. Equipment on scene will be Tugs: McCormick Boys, Bayou Brave, Bayou Warrior, Crew boats: Cooper River, Muskegon River. 4 strings of subline (4000 feet), monitoring VHF-FM CH 13 and 16 for any concerned traffic. Mariners are advised to use caution and operate at slowest speed possible to avoid wake.

LNM: 32/23

NY-HUDSON RIVER-TOMKINS COVE

Caldwell Marine International, LLC will be conduction HDPE pipe fusing operations in support of the Stony Point Horizontal Directional Drill, on the Hudson River, adjacent to Tomkins Cove seven days a week, between 6:00 am and 6:00 pm, between August 7, 2023, to August 18, 2023. The HDPE pipe fusing Marine support operations will be fabricating and fusing 12" HDPE pipe for the Stony Point HDD beginning adjacent to 41-15.653N, 073-58.699W. The fused pipe length will extend into the water along the embankment and extend to 41-16.049N, 073-58.573W. The fused HDPE pipe will be marked along the embankment with white spherical marker buoys. Each anchor buoy will be equipped with high visibility reflective tape and illuminated with fixed white lights with a visible range of 2 nautical miles. On or about August 15, 2023, the 2,400-foot length of HDPE pipe will be towed to 41-14.493N, 073-58.321W, under the escort of a tugboat and tending sentry vessels. Equipment on the scene will be a Support Tug: 'Gavin' (25ft 6" length x 14ft beam), AIS equipped, Crew Transfer/Work Vessel: 'Patty C' (26ft length x 10ft beam), 'Little Johnny' (26ft length x 10ft beam). Monitoring Hailing Channel VHF CH13 and CH16, Working Channel VHF CH73. Wide berth requested. Transit of the HDPE pipe will be coordinated with Vessel Traffic prior to and during the movement. Mariners are advised to use caution and operate at slowest speed possible to avoid wake.

LNM: 32/23

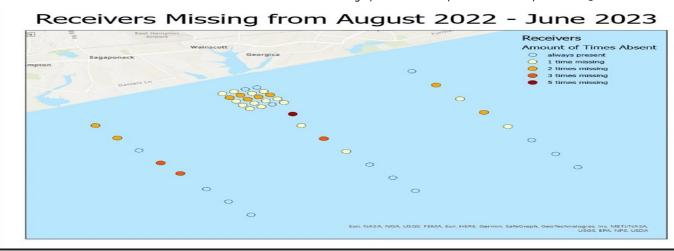
NY-FIRE ISLAND

Stony Brook University will be conducting physical oceanography research and will be deploying two moorings to collect temperature data throughout the water column, on the inner shelf south of Fire Island, between 35- and 50-meter water depths, in position 40-28.309N, 072-21.952W. The project is scheduled to begin on July 18 to September 17, 2023. Equipment on scene will be a surface SPAR buoys with a light. Underneath it, there is line with instruments about every meter. The point of contact for this project is Jacqueline (Jack) McSweeney who can be reached at (805) 338-8968 or jack.mcsweeney@stonybrook.edu, for any additional details.

LNM: 30/23

NY-LONG ISLAND OFFSHORE-WAINSCOTT BEACH AREA

ORSTED will be deploying a fisheries research array on 01 September 2021 for an indefinite time in an area bounded on the east by moorings located at 40° 56' 33.0612"N, 72°10' 40.9188"W (inshore) and 40° 51' 41.5188"N, 72° 6' 52.6212"W (offshore) and on the west by moorings located at 40° 54' 6.3612"N, 72°17' 2.8788"W (inshore) and 40° 49' 34.5"N, 72°13' 27.9588"W (offshore). Concerns and for more information, see South Fork Wind below or contact Orsted Northeast Marine Affairs Manager, John Mansolillo, at 401-450-5467, or JOMAN@Orsted.com



LNM: 29/23

NY - BROOKLYN-NEWTOWN CREEK

A 30-foot sailboat is submerged in approximate position 40-44-20.803N 073-57-18.558W. The vessel is secured to the Newtown Creek's southeastern shoreline concrete bulkhead, adjacent to Manhattan Ave. Park, Brooklyn, NY. Mariners are urged to exercise extreme caution while in the area.

Chart 12327 LNM: 13/23

NY-UPPER BAY-MANHATTAN (REVISED)

A sheet pile has partially detached from the western face of the concrete pier located at the Coast Guard building at Battery Park in Manhattan. The pier is marked with a dayboard marked DANGER DO NOT MOOR. All mariners are advised to transit the area with caution.

LNM: 51/19

ATLANTIC OCEAN GENERAL NOTICES

Information for Mariners using the Waterways of the Atlantic Ocean. Newest on top.

ATLANTIC OCEAN-OFFSHORE RHODE ISLAND-SOUTH FORK WIND FARM PROJECT AREA-SAFETY ZONE(S) ENFORCEMENT NOTIFICATION-Update 8/8/2023

South Fork Wind is actively engaged in construction within the lease area. The project's 13 foundations have been installed and include temporary navigation lights, though construction activity for the installation of platforms and secondary steel continues, as well as preparation for laying interarray cables. Safety Vessels and Liaison Officers are standing by to inform mariners on-scene. Installation schedule this week includes positions AN06, AN09, AP05, AP06, AP07, A 500-meter Safety Zone will be in enforced around each tower installation operation from 8:00am, August 9, 2023, to 8:00am, August 16, 2023, where construction and support vessels are actively engaged in construction activities. Mariners should monitor U.S. Coast Guard marine safety broadcasts on VHF channel 81A to learn where safety zones are being enforced in the South Fork lease area. Mariners are strongly encouraged to operate with extreme caution and to maintain a safe distance, at least 500 meters, from construction vessels and associated equipment when not located within one of the above-mentioned safety zone locations. Mariners are to avoid transiting within 500-meters of the following positions:

AN06: 41-5-31.04N, 071-10-4.38W; AN08: 41-5-36.11N, 071-7-27.99W; AN09: 41-5-37.56N, 071-6-8.65W; AP05: 41-4-31.63N, 071-11-23.98W; AP06: 41-4-33.13N, 071-10-4.68W; AP07: 41-4-34.62N, 071-8-45.37W; AP08: 41-4-36.09N, 071-7-26.05W.

AP06, the substation location, may see a concentration of vessels, including the jack up vessel JILL, which will be on scene until approx. mid December. Mariners should proceed with caution in this area.

The Vessel BOKALIFT 2 will transfer major components at sea: during transfer and installation keep well clear as the vessel will be Restricted in its ability to maneuver. As many as 24 vessels will be in the South Fork Wind Lease area, and in transit between Quonset/Davisville and Provport. LIVINGSTONE will lay and then bury the inter-array cables as foundations are installed. Fishing gear should not be set or towed atop these inter-array locations until the array cables are fully buried and surveyed: these updates will be posted in the Ørsted Mariners Brief. Details can be found at Ørsted Mariner's Briefings us.orsted.com/mariners.

South Fork Wind export electrical cable is complete, with several small areas of cable potentially not to complete burial depth. Pending survey results, safety vessels are on scene.

Charted features: South Fork Wind Towers and the near shore half of the export cable are on the NOAA chart. Mariners are encouraged to update their charting software. Plotter files with up-to-date information (including future tower locations) area available free at Ørsted's Website: available chart types include Loran-C coordinates, Garmin, TimeZero, P-SEA Windplot, and others.

Mariners should monitor VHF radio channels 13 and 16 and may contact the on-scene safety vessel, on-water Fishing Liaison Officers, or Marine Affairs staff for questions and updates. Details can be found at Ørsted Mariner's Briefings us orsted com/mariners.

LNM: 32/23

ATLANTIC OCEAN-OFFSHORE MASSACHUSETTS-VINEYARD WIND 1 WIND FARM PROJECT AREA – SAFETY ZONE(S) ENFORCEMENT NOTIFICATION UPDATE-Update 8/8/2023

Vineyard Wind, LLC., continues construction activities on the offshore substation at position AT39 and AS39 A 500-meter Safety Zone will be enforced around this foundation installation operation from 8:00am, August 09, 2023, to 8:00am, August 16, 2023. Mariners are strongly encouraged to operate with extreme caution and to maintain a safe distance from construction vessels and associated equipment when not located within one of the above-mentioned safety zone locations. Construction vessels will include the Cable Laying Vessel GIULIO VERNE, accommodations vessels – CADE CANDIES & SEACOR HAWK, and a safety and scout vessel from the local fishing fleet, all monitoring VHF FM CH 13 and 16 for any concerned traffic. All Mariners are requested to give a 0.5 NM wide berth to the GIULIO VERNE, CADE CANDIES and SEACOR HAWK as they are extremely limited in their ability to maneuver. Passing arrangement can be made via VHF with any construction vessels. Mariners are to avoid transiting within 500-meters of the following position:

AT39: 41-1-13.98N, 070- 26-21.4152W; AS39: 41- 2-14.0202N, 070-26-22.7214W.

Additionally, the installation vessel ORIÓN will be conducting installation of Monopile Foundations and Transition Pieces at positions: AT39 and AS39. They will be supported by the ATLANTIC OCEANIC and NORTHSTAR NAVIGATOR.

LNM: 32/23

ATLANTIC OCEAN-WESTERN GULF OF MAINE

Jasco Applied Sciences will be conducting underwater acostic monitoring, in the Western Gulf of Maine, in position 43-48-22.56N, 067-40-48.42W from December 12, 2022, to December 12, 2023. Equipment on scene will be two bottom-moored ODAS systems with no surface impression. The systems extend 1.75 meters from the sea floor and are autonomously recording acoustics.

LNM: 05/23

ATLANTIC OCEAN-WESTERN GULF OF MAINE-CAPE COD BAY

NOAA fisheries reminds fishermen and boaters to keep a safe distance from whales. Whales can get hooked and tangled in fishing gear, including monofilament. This poses a serious risk to the whales, gear, and mariners. NOAA recommends boaters keep a distance of at least 500 yards from endangered north Atlantic Right Whales, as required by law and as precaution should assume any whale sighted may be a Right Whale. Please report all whale entanglements, dead or injured whales, and identified right whale sightings to 866-755-6622 or to the Coast Guard via channel 16.

LNM: 31/23

SECTION VIII - LIGHT LIST CORRECTIONS

An Asterisk *, indicates the column in which a correction has been made to new information

(1) No.	(2) Name and Location	(3) Position	(4) Characteristic	(5) Height	(6) Range	(7) Structure	(8) Remarks	
600.07	VINEYARD WIND 1 WTG AQ38	41-04-13.102N 070-27-44.676W	QY	70		Mono pile.	Private aid.	32/23
	VW1 WEA.							
*	*	* 41-06-33.151N	*	*	*	*	*	22/22
601.07	SOUTH FORK WTG AM06 South Fork WEA.	071-10-09.129W	QΥ	70		Mono pole.	Private AID	32/23
*	*	*	*	*	*	*	*	
601.08	SOUTH FORK WTG AP09 South Fork WEA.	41-04-39.001N 071-06-06.796W	QY	70		Mono pole.	Private Aid.	32/23
*	*	*	*	*	*	*	*	
601.09	SOUTH FORK WTG AP07	41-04-34.616N	QY	70		Mono pole.	Private aid.	32/23
	South Fork WEA.	071-08-45.373W						
*	*	*	*	*	*	*	*	
601.1	SOUTH FORK WTG AM05 South Fork WEA.	41-06-31.782N 071-11-23.401W	QΥ	70		Mono pole.	Private aid.	32/23
*	*	*	*	*	*	*	*	
601.11	SOUTH FORK WTG AM08	41-06-33.610N	QΥ	70		Mono pole.	Private aid.	32/23
	South Fork WEA.	071-07-30.140W						
*	*	*	*	*	*	*	*	
601.12	SOUTH FORK WTG AN05 South Fork WEA.	41-05-31.652N 071-11-25.986W	QΥ	70		Mono pole.	Private aid.	32/23
*	*	*	*	*	*	*	*	
14050	SAQUATUCKET HARBOR EAST JETTY LIGHT 6	41-39-48.640N 070-03-39.570W	FIR 4s	20	6	TR on white skeleton tower.		32/23
		*						
14875	Seapit River Buoy 1	41-34-22.580N				Green can.	Private Aid.	32/23
		070-31-45.340W						
		*						
14895	Seapit River Buoy 6	41-34-26.430N 070-31-41.930W				Red nun.	Private Aid.	32/23
		*						
14900	Seapit River Buoy 7	41-34-27.000N 070-31-42.190W				Green can.	Private Aid.	32/23
		*						
14965	Eel Pond Buoy 15	41-33-22.760N 070-32-31.690W				Green can.	Private Aid.	32/23

Coast Guard District 1

SECTION VIII - LIGHT LIST CORRECTIONS (Continued)

(1) No.	(2) Name and Location	(3) Position	(4) Characteristic	(5) Height	(6) Range	(7) Structure	(8) Remarks	
17096	Mattapoisett Town Landing Buoy 1	41-38-53.640N 070-48-51.990W				Green can.	Seasonal 01 Apr - 15 Nov. Private Aid.	32/23
17097	Mattapoisett Town Landing Buoy 2	* 41-38-56.270N 070-48-48.900W				Red nun.	Seasonal 01 Apr - 15 Nov. Private Aid.	32/23
17297.8	Weweantic River Buoy 16	* 41-44-01.290N 070-44-43.970W				Red nun.	Private Aid.	32/23
23940	QUARRY RANGE REAR LIGHT 40 yards, 028° from front light.	* 41-15-56.300N 072-45-55.500W	FR			KRW attached to loading chute.	Private Aid.	32/23
	*							
23945	Quarry Range Rear Daybeacon						Remove from list.	32/23
26235	Stonybrook Channel Buoy 1	40-55-26.500N 073-08-55.000W				Green can.	Private Aid.	32/23
* 34335	* OUTFALL GATE HOUSE LIGHT	* 40-33-57.973N 073-55-50.851W	* F W	* 24	*	* Tower on gate house.	* Private Aid.	32/23
	On shoal northerly of Rockaway Point.							
			*					

PUBLICATION CORRECTIONS

None

ENCLOSURES

EXISTING SHOALING

Summary of areas expiriencing shoaling that still exists and has been previously advertised.

DREDGING AND MARINE CONSTRUCTION

Summary of ongoing Dredging and Marine Construction projects

OFFSHORE RENEWABLE ENERGY INSTALLATION (OREI) WORK

Summary of ongoing work for OREI.

BRIDGES

Ongoing Bridge projects throughout the District

MARINE EVENTS

Marine Events happening this week.

UNEXPLODED ORDANCES (UXO)

Summary of Unexploded Ordances found during survey operations.

WHALE SLOW ZONES

Summery of Northern Right Whale sightings throughout the District.

MSIB 2023-001

Port of New York and Vicinity Anchorage Areas

John W. Mauger Rear Admiral, U.S. Coast Guard Commander, First Coast Guard District

FIRST COAST GUARD DISTRICT

Updated 8/8/2023.

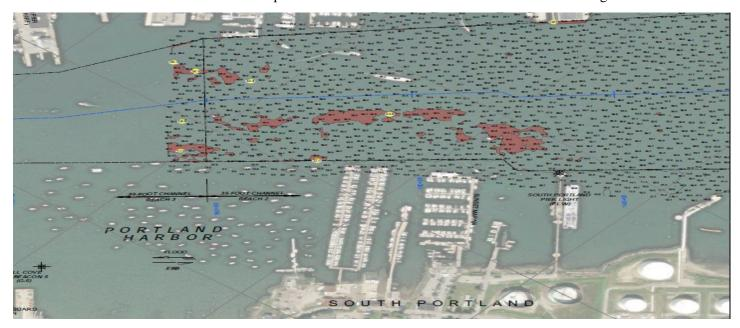
SUMMARY OF SHOALING REPORTED

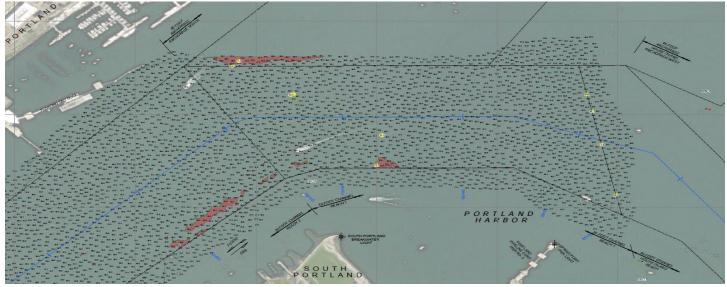
New, updated or very important information in this enclosure will be highlighted in yellow.

MAINE SHOALING

ME-CASCO BAY -PORTLAND-SOUTH PORTLAND-Update 6/23/23

Shoaling has been reported in the inner harbor of Casco Bay's federal channel. Shoaling could impede the approach to the Gulf Oil Terminal in South Portland, and significantly reduces the available channel where large passenger ships regularly maneuver on and off berths in Portland. Deep draft vessels are advised to use caution when transiting the area.

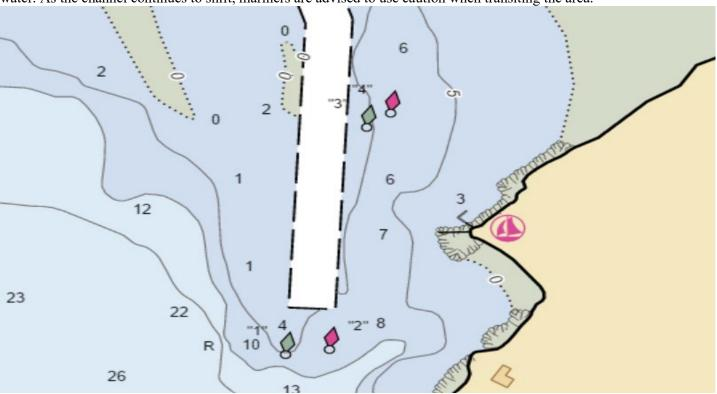




LNM 17/23 Chart 13292

ME-SACO BAY AND VICINITY (Chart 13287) –RICHMOND ISLAND HARBOR-PROUTS NECK-SCARBOROUGH RIVER-Updated 2/8/22

Dredging is completed at the entrance to the Scarborough River. Aids to navigating have been repositioned to mark best water. As the channel continues to shift, mariners are advised to use caution when transiting the area.



13286 13287 LNM 42/21

ME-THOMASTON-SAINT GEORGE RIVER-Shoaling

The St. George River in the vicinity of Thomaston Harbor has experienced heavy shoaling. Shoaling in spots has reduced the channel depth to less than 2 ft. at MLLW. Mariners are advised to use caution when transiting St. George River north of nun buoy #16 to Brooklyn Heights Bridge. For further information please contact Clayton Franklin, 207-767-0393.

13301

LNM 28/21

NEW HAMPSHIRE SHOALING NONE REPORTED

MASSACHUSETTS SHOALING

MA-CAPE COD-MASHPEE-POPPONESSET

Shoaling has been reported throughout the channel, in the area of the Popponesset Approach Channel within Mashpee waters. Boaters are advised to use extreme caution while transiting the area.

Chart 13229 LNM 22/23

MA-CAPE COD CANAL-CAPE COD CANAL DEEP DRAFT UPDATE

The maximum deep draft for transiting the Cape Cod Canal has been restored to 32 feet, effective September 21, 2022. Due to sand shoaling in two locations, vessels drawing greater than 25 feet should consult well in advance with the Marine Traffic Controller on duty at 978-318-8500. One sand shoal at 30 feet MLLW is located at station 05, east entrance of the Canal in the vicinity of GC "7" and one at 29 feet MLLW is located at station 155, ½ mile west of the Sagamore Bridge. Mariners are advised to continue to monitor the Local Notice to Mariners for updates.

LNM: 38/22 Chart 12326

MA-WESTPORT CHANNEL

Westport Channel has experienced increase shoaling, with considerable narrowing of the channel. Aids to navigation have been relocated outside the federal channel, to mark best water. Mariners are advised that shoaling has been identified and extends the entire width of the channel, affecting both commercial and recreational vessels. Mariners should proceed with caution while transiting the area.

Chart 13228 LNM 30/22

MA-ESSEX BAY

Essex Bay entrance has experienced increased shoaling from Essex Bay Buoy 3 in approximate position 42-40.4N 070-42.7W to Essex Bay Buoy 3A in approximate position 42-40.3N 070-43.3W. Mariners are advised that shoaling has been identified and extends the entire width of the channel to a least depth of 2 feet mean low water (MLW). Mariners without local knowledge are advised to transit with extreme caution and only during plus tides.

Essex Bay Channel Buoy 16 has been reported having increased shoaling. Mariners are urged to use caution while transiting the area.

Chart 13274 LNM 24/22

MA-NEWBURYPORT HARBOR AND PLUM ISLAND SOUND-SHOALING

Shoaling exists in Plum Island Sound between Plum Island Sound Entrance buoy 4 (LLNR 9310) and Plum Island Sound Entrance buoy 6 (LLNR 9320), aids are not properly marking best water. Mariners are advised to use caution while navigating this area. All of Plum Island is particularly susceptible to shoaling, the area between 4 and 6 being the worst at the mouth of the channel. Last year the unit partnered with the harbor Master moving the aids to mark the best water. Even though the aids are in the best possible locations that water is still shallow at low tide and mariners should use caution while navigating in this area.

Newburyport Harbor and Plum Island Sound – Plum Island Sound Entrance has experienced an increase in shoaling between Plum Island Sound Entrance Buoy 6 and 8. The shoaling was observed in approx. position 42-41.365N /070-45.169W and extends 100 yards west following the channel. Mariners are advised that at MLLW depths of 3' could be seen. Mariners without local knowledge are advised to transit with extreme caution and monitor tidal stations prior to transiting.

Chart 13274 13279 13282 LNM 25/22

MA-ANNISQUAM RIVER

Severe shoaling has been reported in the Annisquam River. Annisquam River channel buoy 24 (LLNR 9690) has been relocated due to recent shoaling in the area to mark best water. Mariners should proceed with caution while transiting the area.

Chart 13274 LNM 24/22

MA-LYNN HARBOR

Increased shoaling has been reported between Sandy Point Light 11 (LLNR 10595) - Lynn Harbor Channel Lighted Buoy 14 (10610). Mariners should proceed with caution while transiting the area.

Chart 13274 LNM 02/14

MA-SALEM AND LYNN HARBORS (Chart 13275)-SAUGUS RIVER APPROACH CHANNEL

Severe shoaling has been reported in the Saugus River in the vicinity of Saugus River Approach Channel Lighted Buoy 5 (LLNR 10655). Mariners should proceed with caution while transiting the area.

Chart 13274 13275 LNM 15/21

MA-SALEM AND LYNN HARBORS (CHART 13275)-BASS RIVER

Severe shoaling has been reported between Bass River Channel Buoy 2 (LLNR 10325)-Bass River Channel Buoy 9 (LLNR 10355) and there is a severe decrease in the channel's width. Mariners should proceed with caution while transiting the area.

Chart 13275 LNM 02/14

MA-MARSHFIELD-NEW INLET

Shoaling has been reported from the North River junction buoy towards the #2 buoy South River. This area is reported as approx. 3.0 feet during the low tide. Mariners should use caution while transiting the area, especially during astronomical low tides.

Chart 13267 LNM 15/16

MA-NUMMET CHANNEL (REVISED)

The Coast Guard has received a report of shoaling in the vicinity of The Nummet Channel Buoy 7 (LLNR 12760). Mariners are advised to proceed with caution when transiting the area.

Chart 13253 LNM 38/10

MA – BARNSTABLE HARBOR – SHOALING

Mariners be advised that shoaling exists in the Barnstable Harbor Entrance channel. Shoaling extends approximately 200 feet into the channel north of Barnstable Harbor Entrance Lighted Buoy 6, in the vicinity of position 41-.43.5 N, 070-16.3W. Water depth is estimated to be 2 feet at low tide in this area. All mariners are requested to use caution while transiting the area.

Chart 13238 LNM 40/18

MA-NANTUCKET SOUND AND APPROACHES (Chart 13237)-POLLOCK RIP CHANNEL

The entrance to Pollock Rip Channel from the East continues to have SEVERE shoaling East of Pollock Rip Lighted Buoy 4 (LLNR 13535). Mariners should not attempt to transit the area without local knowledge of the shoals and use the channel at their own risk. If transiting the channel, Mariners are urged to transit at their slowest safe speed and proceed with extreme caution.

Chart 13237, 13244 LNM 41/21

MA-MARTHA'S VINEYARD TO BLOCK ISLAND (Chart 13218)-WESTPORT HARBOR

Shoaling exists in Westport Harbor in the vicinity of Westport Harbor Channel LB 14 (LLNR 17490) and Westport Harbor Channel Buoy 17 (LLNR 17505). There are other areas of shoaling throughout the Westport Harbor Channel reducing the available depth of water. Mariners are advised to use caution while navigating this area.

Chart 13228 LNM 31/20

MA – CUTTYHUNK HARBOR – ENTRY CHANNEL

Mariners are advised that the navigable width of the entry channel into Cuttyhunk Harbor has decreased to approximately 15 feet wide. This may cause navigability issues and restrict movement for two-way traffic. Mariners are urged to maintain a proper lookout and use extreme caution while transiting the area. You may contact the local harbormaster by phone at (508) 990-7578.

Chart 13230 LNM 29/19

RHODE ISLAND SHOALING

RI-NARRAGANSETT BAY (CHART 13221)-GREENWICH BAY-WARWICK COVE

Shoaling has been observed within the federal navigation channel to a least depth of 3 FT MLW. Shoaling is encroaching from the west and has impacted the western part of the channel, reducing the authorized project width from 150 feet to approx. 90 feet between Warwick Cove Buoy 3 (LLNR 19360) and Warwick Cove Buoy 7 (LLNR 19375).

Chart 13224 LNM 02/22

RI-BLOCK ISLAND SOUND AND APPROACHES (CHART 13205)-POINT JUDITH POND

Shoaling has been observed within the channel to a least depth of 5.5 feet MLW in approximate position 41 22'48"N, 071 33'55"W between Point Judith Pond Channel Buoy 2 (LLNR 19555) and Point Judith Pond Channel Buoy 4 (LLNR #19560). Shoal is encroaching from the East side of the channel and protruding west.

Chart 13219 LNM 02/22

RI-NARRAGANSETT BAT (CHART 13221)-MOUNT HOPE BAY-KICKAMUIT RIVER

Shoaling has been reported in the Kickamuit River in the vicinity of Kickamuit River Buoy 2. Mariners are advised to proceed with caution while transiting the area.

Chart 13221 LNM 12/21

CONNECTICUT SHOALING

CT-STONINGTON-SANDY POINT-Update 5/29/2023

Shoaling has been reported in the vicinity of the western tip of Sandy Point Island, Stonington, CT in vicinity of little Narragansett Bay Entrance Lighted Buoy 5 (LLNR 20210) and Buoy 7 (LLNR 20215). Stonington Police Department's Marine Unit have observed significant narrowing of the channel, which may impact vessels transiting the area. Mariners should exercise extreme caution when navigating the channel.

Chart 13214 LNM 06/23

NEW YORK SHOALING

NY-SHINNECOCK BAY-EAST ROCKAWAY INLET

Shoaling has been identified in East Rockaway Inlet in the area between buoys Narrows Bay Lighted Buoy 6 and Narrows Bay Buoy 7. Mariners are urged to maintain a sharp lookout and transit the area with extreme caution.

Chart 12352 LNM 23/23

NY-FIRE ISLAND INLET

Shoaling has been identified in Fire Island Inlet in the area between buoys 3, 7, 13, and 15. Mariners are urged to use caution while transiting the area.

Chart 12352 LNM 21/23

NY-HUDSON RIVER-CATSKILL CREEK-ESOPUS CREEK-ROUNDOUT CREEK

Significant shoaling has been reported at the mouth of Catskill Creek, that may impact commercial traffic, along the southern portion of the channel. In Esopus Creek, shoaling has occurred faster than anticipated at the mouth of the creek when passing between Saugerties Lighthouse and Hudson River Lighted Buoy 93. In Roundout Creek, there is shoaling at the mouth of the creek. Mariners should exercise caution when navigating these areas.

Chart 12347 LNM 06/23

NY-GREAT KILLS HARBOR

Shoaling has been reported in in the vicinity of Great Kills Harbor, between buoys 6 and 8. Mariners are advised to proceed with caution while transiting the area.

Chart 12327 LNM 49/22

NY-BLOCK ISLAND SOUND AND GARDINERS BAY-GARDINERS BAY SOUTH ENRANCE-ACABONACK HARBOR

Mariners are advised that dangerous shoaling conditions exist in Acabonack Harbor and vicinity which cause dangerous conditions when transiting the channel. Acabonack Harbor Buoys 1-4 (Private aids have been temporarily discontinued until the harbor is dredged. Mariners should exercise extreme caution when navigating the channel.

Chart 13209 LNM 30/22

NY-SAYVILLE-BROWNS CREEK

Mariners be advised, dangerous shoaling conditions exist east of Browns Creek and vicinity which cause dangerous conditions when transiting the channel. Mariners should exercise extreme caution when navigating the channel.

Chart 12352 LNM30/22

NY-SHEEPSHEAD BAY TO NEW YORK

Increased shoaling found in the vicinity of Sheepshead Bay Channel, specifically near Sheepshead Bay Buoys 6 and 7. Aids marking the channel may be unreliable. All mariners are urged to use extreme caution when transiting this area.

Chart 12350 LNM 29/22

NY-RAUNT CHANNEL (Booklet Chart 12350 JAMAICA BAY

Recent surveys have shown significant shoaling in the Raunt Channel. Shoaling exists in the vicinity of Buoy 6, in approximate position 40-36.17N 073-50.47W. Depths of less than 5 feet in the middle of the channel. Navigation of the area requires extreme caution due to the encroaching nature of the shoal.

Chart 12350 LNM 12/22

NY-LONG ISLAND SOUND (Eastern Part) (Chart 12354)-SOUTH SIDE-MATTITUCK INLET

Shoaling has been reported in the Mattituck Inlet. Mariners are advised to proceed with caution while transiting the area.

Chart 12358 LNM 12/21

NY-SHINNECOCK BAY TO EAST ROCKAWAY INLET (Chart 12352)-MORICHES BAY-Update 2/8/22

Severe shoaling is present in Moriches Bay along the Long Island Intracoastal Waterway in the vicinity of Moriches Bay Buoys 21, 24, 26, 27, 28, and 29 extending the entire width of the channel at nearly all tide levels. The area from Buoys 24 to 29 is only navigable at the operator's risk. The most severe area of shoaling can be found between buoys 26 and 28 and is less than half the charted channel depth in some areas. Mariners should be aware that the Aids to Navigation in these areas are unreliable due to shoaling and mariners are strongly advised to seek alternate routes. Moriches Bay dredging has been completed.

Chart 12352 LNM 16/20

NY-MORICHES BAY, SHINNECOCK BAY AND STATE BOAT CHANNEL- Update 2/8/22

Shoaling has been reported in Moriches Bay along the Long Island Intercoastal Waterway in the vicinity of Moriches Bay Buoy 17, 18, 21, 26, 27, 28 and 29 extending the entire width of the channel and at any tide level. The most severe area of shoaling can be found between buoys 26 and 27 and is less than 3 ft. Shoaling is also reported in Moriches Inlet in the vicinity of Moriches Inlet East Cut Buoys 3E and 5E. Mariners should be aware that the Aids to Navigation in these areas have been deemed unreliable due to shoaling and mariners are advised to seek alternate routes. If transiting these areas, do so only at high tide and proceed slowly and with extreme caution. In addition, shoaling exists west of Moriches Bay Buoy 23 and East of Moriches Bay Buoy 27.

Chart 12352 LNM 39/16

NY-SHINNECOCK BAY TO EAST ROCKAWAY INLET-SLOOP CHANNEL

Shoaling has been reported in the vicinity of Sloop Channel Beacon 21 (LLNR - 31100). All mariners are requested to use caution when transiting the area.

Chart 12352 LNM 49/17

NY-LONG ISLAND SOUND -MILTON HARBOR

Severe Shoaling has been reported in Milton Harbor. Mariners are advised to proceed with caution while transiting the area.

Chart 12364

NEW JERSEY SHOALING

NJ-NAVESINK RIVER

Recent surveys have shown significant shoaling in the Navesink River. Shoaling exists across the entire reach beginning at the entrance to the Navesink River to Navesink River Buoy 24. Least depths of 2.3 feet to 5.8 feet extending into channel and throughout the waterway. Navigation of the area requires extreme caution due to the encroaching nature of the shoal.

Chart 12325 LNM 01/22

NJ-SHREWSBURY RIVER

Shoaling has been reported in the vicinity of Shrewsbury River Channel Lighted Buoy 5 (LLNR - 35755). All mariners are requested to use caution when transiting the area.

Chart 12325 LNM 50/21

SUMMARY OF ONGOING DREDGING AND MARINE CONSTRUCTION PROJECTS

Arranged by State, North to South, and newest information on top (for each State).

Updated 8/8/2023.

NEW OR UPDATED INFORMATION

New, updated or very important information in this enclosure will be highlighted in yellow.

MAINE

ME-PENOBSCOTT-RIVER-KENDUSKEAG RIVER

The University of Maine, Department of Civil & Environmental Engineering, will be conducting a study of tidal hydrodynamics at an engineered river confluence combined with a storm surge flood modeling of Penobscot River, from **August 15, 2023, to November 15, 2023**, 24 hours a day, seven days a week, in position 44-47-48.688N, 069-46-3.644W. Equipment on scene will be a coastal research instrumentation with accompanying moorings and flotation buoys. The point of contact for this project is, Dr. Kimberly Huguenard who can be reached at kimberly.huguenard@maine.edu. Mariners are advised to use caution and transit at slow speed to minimize wake when transiting the area and are requested to avoid transiting in between the instrumentation and accompanying flotation buoys.

Chart 13309 LNM 28/23

ME-WEST PENOBSCOT BAY

Northeastern University will be deploying a wave amplitude measurement and tidal surge monitoring buoy in position 44-11-60N 069-1-58W, in West Penobscot Bay, from **June 12**, **2023**, **to May 30**, **2024**. The university will be servicing the buoy for 6 hours, every 21 days. Mariners are requested to give adequate clearance to the equipment at all times and transit at their slowest safe speed to minimize wake.





LNM 25/23

NEW HAMPSHIRE

NH-ISLE OF SHOALS-KITTERY-GOSPORT HARBOR

Lucianos Excavation, Inc. will be conducting breakwater repair operations in three breakwaters which connect star Island, Cedar Island, Smuttynose Island and Malaga Island from **June 2023 to August 2024**, Monday through Friday, between 7:00am to 5:00pm. Equipment on scene will be JMC 141 ABS spud barge, tug Lucinda Smith, monitoring VHF-FM CH 13 and 16 for any concerned traffic. Winter shutdown is TBD but assumed to be Dec 2023 through March 2024. The remaining scows are scheduled to arrive **March 2024 through August 2024**. One day needed per stone transfer from material scow onto Cedar Island or Smuttynose Island. Kittery Maine Harbor master to provide security detail to ensure haul route is clear during offshore stone transfer. Mariners are urged to transit at their slowest safe speed to minimize wake and proceed with caution after passing arrangements have been made.

LNM 19/23

MASSACHUSETTS

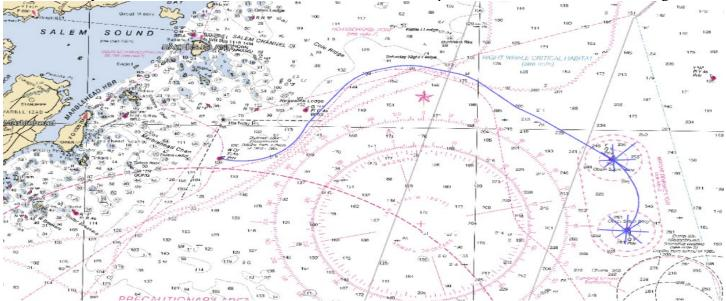
MA-BOSTON HARBOR-HINGHAM BAY-WEYMOUTH FORE RIVER

PAKOV Contracting Co., will be conducting repair operations on Weymouth Fore River Ch LT 16 (LLNR 11715) from **August 10 to August 30, 2023**, Monday through Friday, between 7:00am to 5:00pm. Equipment on scene will be a spud barge and tug, monitoring VHF-FM CH 13 and 16 for any concerned traffic. Mariners are urged to transit at their slowest safe speed to minimize wake and proceed with caution after passing arrangements have been made.

Chart 13270 LNM 32/23

MA-MASSACHUSETTS BAY

Alpine Ocean Seismic Survey Inc. will be conducting geophysical surveys in Massachusetts Bay, along the Neptune deep water pipeline route and port infrastructure from **July 27, 2023, to October 20, 2023**, seven days a week, during daylight hours. Equipment on scene will be the RV Shearwater, towing geophysical equipment, and ROV operations, and will be monitoring VHF-FM CH 13 and 16 for any concerned traffic. During operations, the vessel will have limited maneuverability. Mariners are advised to use caution and transit at slow speed to minimize wake when transiting the area.



LNM 29/23

MA-BOSTON HARBOR-HINGHAM BAY-WEYMOUTH FORE RIVER

PAKOV Contracting Co., will be conducting repair operations on Harry's Rock Light HR (LLNR 11675) from **July 17 to August 8, 2023**, Monday through Friday, between 7:00am to 5:00pm. Equipment on scene will be a spud barge and tug, monitoring VHF-FM CH 13 and 16 for any concerned traffic. Mariners are urged to transit at their slowest safe speed to minimize wake and proceed with caution after passing arrangements have been made.

Chart 13270 LNM 29/23

MA-NEWBURYPORT HARBOR

Smith Marine Inc. will be conducting bridge fender repairs, on the Merrimack River Swing Bridge, in position 42-48.997N, 070-52.400W, from **July 15 to September 15, 2023**, weekdays from 7:00am to 7:00pm. Equipment on scene will be crane barge and the push boat Red Hook, monitoring VHF-FM CH 13 for any concerned traffic and is requesting a 15-minute notification for any movement requests. Mariners are advised to use caution and transit at slow speed to minimize wake when transiting the area.

Chart 13282 LNM 26/23

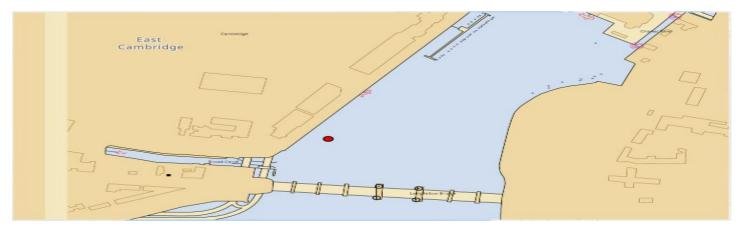
MA-MARTHA'S VINEYARD-VINEYARD HAVEN

AGM Marine Contractors will be conducting piling driving operations at the Vineyard Wind Terminal in position 41-27.20N, 070-35.40W, from **March 16, 2023, to December 31, 2023**, between 7:00am to 6:00pm. Equipment on scene will be a crane barge and a material barge, monitoring VHF-FM CH 13, 16, 67, and 68, for any concerned traffic and will require a 45-minute notice for all vessel movement requests.

Chart 13233 LNM 11/23

MA-BOSTON-CHARLES RIVER

Charles River Conservancy will be installing seasonal floating, vegetated, moorings in position 42-21-47.58N 071-04-36.72 W from **March 7 to December 1, 2023**.



LNM 10/23

MA-SCITUATE HARBOR-Update 9/27/22

Scituate Historical Society will be conducting a restoration project of the lantern room on Old Scituate Light from **October 3, 2022, to August 30, 2023**. During this time, the light will be temporarily disestablished and extinguished. Mariners are advised to use caution when transiting the area. Information on the Scituate Historical Society can be found at scituatehistoricalsociety.org or by calling 781-545-1083.

Chart 13269 LNM 38/22

RHODE ISLAND

RI-NEWPORT-GOULD ISLAND

Cavanagh Marine, Inc., will be conducting surface pile jacket repairs and anode installation and underdeck repairs, at Building 35, Gould Island, Newport, Rhode Island, in position, 41-32.373N 071-20.715W, from **July 12, 2023, to October 30, 2023**. Operations will run Monday through Friday, between, 6:00am to 6:00pm. Equipment on scene will be a Floating Barge/Work Platform, Push Boat and Support Vessel, monitoring VHF-FM CH 16 for any concerned traffic. Barge/work platform on site not impeding navigation. Requesting vessels in the vicinity keep their wake down so we can have safe diving operations underneath the pier.

LNM 29/23

RI- NEWPORT- GOULD ISLAND

Naval Undersea Warfare Center will be conducting continued testing using surface and subsurface devices north and east of Gould Island in the vicinity of the torpedo test range restricted area marked on NOAA Chart 13223 and the Newport Bridge Monday – Friday from **January 2023 through December 2023**. Mariners are requested to cooperate with participating vessels for the safety of all. Any concerned traffic can contact Navy support craft on VHF channels 13 and 16.

Chart 13223 LNM 05/23

RI-NARRAGANSETT BAY

Regent Craft Inc. will be testing a prototype wing-in-ground-effect (WIG) craft in Narragansett Bay beginning **July 7**, **2022, until approximately August 31, 2023**. The testing areas include the waters of Narragansett Bay, west of Prudence Island. Testing of the prototype will last approximately 2-4 hours, Monday through Friday with occasional tests on weekends and occur during daylight hours only. All mariners are advised to use caution when transiting through these areas and avoid these areas if possible while testing is ongoing to deconflict traffic conditions. The vessel can be reached on VHF channel 13/16. For further information, please contact U.S. Coast Guard Sector Southeast New England at (508) 457-3211.



LNM 48/22

CONNECTICUT

CT-THAMES RIVER-GALES FERRY

Sterling Equipment, Inc, will be storing rental fleet barges in position 41-26-39.5N 072-05-04.0W, until **May 2024.** Equipment on scene will be Spud Barges, Hopper Barge and Deck Barges, which will be outside the navigable channel and will not impede navigation. Point of contact for this operation is Mark Quinn, who can be reached at (617) 984-0022 or at mark@sterlingequipment.com. Mariners are requested to give adequate clearance to the equipment and transit at their slowest safe speed to minimize wake.

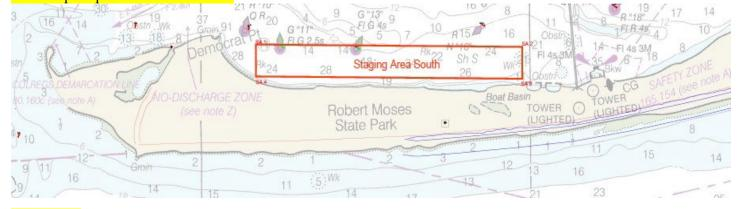


LNM 22/23

NEW YORK

NY-LONG ISLAND-FIRE ISLAND- MORICHES

Great Lakes Dredge and Dock Company, LLC., will be removing offshore pipe in Moriches and Fire Island Inlets, from **August 4, 2023, to September 30, 2023**, 24 hours a day, seven days a week. Equipment on scene will be Tugs: McCormick Boys, Bayou Brave, Bayou Warrior, Crew boats: Cooper River, Muskegon River. 4 strings of subline (4000 feet), monitoring VHF-FM CH 13 and 16 for any concerned traffic. Mariners are advised to use caution and operate at slowest speed possible to avoid wake.



LNM 32/23

NY – HUDSON RIVER – SPRAGUE ENERGY MAINTENANCE DREDGE RENSSELAER

Sprague Dredge event located at 58 Riverside Avenue, Rensselaer, NY to commence on or about **September 1, 2023 and expected completion date of September 30, 2023**. Work hours are 6:00 am to 6:00 pm. The vessels to be on-scene are 1250 Dredge Platform, Tug Three Sisters, and Pontoon Safety Boat. The VHF radio channels the vessels will monitor are Security Channels 13 and 16, Hudson River Pilots Channel 74, and Working Channel 81 and 82. The project's 24/7 point of contact is Richard Robinson (518-812-3312). Mariners are advised to use caution and operate at slowest speed possible to avoid wake.

Chart 12348 LNM 32/23

NY-HUDSON RIVER-TOMKINS COVE

Caldwell Marine International, LLC will be conduction HDPE pipe fusing operations in support of the Stony Point Horizontal Directional Drill, on the Hudson River, adjacent to Tomkins Cove seven days a week, between 6:00 am and 6:00 pm, between **August 7, 2023, to August 18, 2023**. The HDPE pipe fusing Marine support operations will be fabricating and fusing 12" HDPE pipe for the Stony Point HDD beginning adjacent to 41-15.653N, 073-58.699W. The fused pipe length will extend into the water along the embankment and extend to 41-16.049N, 073-58.573W. The fused HDPE pipe will be marked along the embankment with white spherical marker buoys. Each anchor buoy will be equipped with high visibility reflective tape and illuminated with fixed white lights with a visible range of 2 nautical miles. On or about **August 15, 2023**, the 2,400-foot length of HDPE pipe will be towed to 41-14.493N, 073-58.321W, under the escort of a tugboat and tending sentry vessels. Equipment on the scene will be a Support Tug: 'Gavin' (25ft 6' length x 14ft beam), AIS equipped, Crew Transfer/Work Vessel: 'Patty C' (26ft length x 10ft beam), 'Little Johnny' (26ft length x 10ft beam). Monitoring Hailing Channel VHF CH13 and CH16, Working Channel VHF CH73. Wide berth requested. Transit of the HDPE pipe will be coordinated with Vessel Traffic prior to and during the movement. Mariners are advised to use caution and operate at slowest speed possible to avoid wake.

LNM-32-23

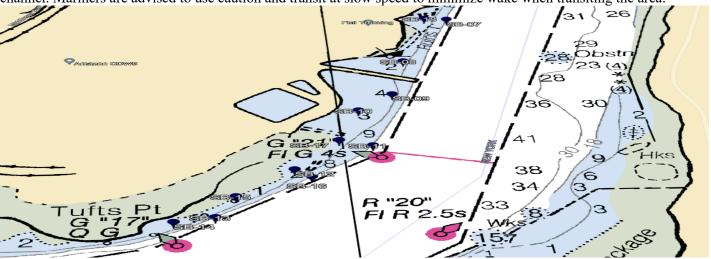
NY-JAMAICA BAY-BERGIN BASIN-Update 8/4/2023

Haugland Marine Service will be offloading marine construction material to a 180' x 60' barge spudded down 24 hours per day south of the charted security zone boundary crossing Bergen Basin at 40-39-26.4N. Work hours are Mon-Fri from 7 am to 3 pm through July 20, 2028. Material will be offloaded from a hopper barge (190' x 35') to the spud barge which will then be offloaded to JFK Airport property. Other sized vessels may be used. The assist tug will be monitoring VHF-FM CH 13, 16 and 68. Mariners are advised to use caution and transit at slow speed to minimize wake when transiting the area.

Chart 12350 LNM 32/23

NY-STATTEN ISLAND-TUFTS POINT

Aquifer Drilling & Testing, will be conducting soil boring investigations at Tufts Point, south of Fresh Kills, from **August 14, 2023, to August 29, 2023**, seven days a week, between 6:00am to 6:00pm. Equipment on scene will be, (1) 28'B x 65' LOA Spud Barge, (1) Shallow Draft Push Boat (1) crew boat, monitoring VHF-FM CH 9, 13, and 16, lights will be deployed on all equipment, when left unattended, at night. A few borings will be on the fringe of the west side of the channel. Mariners are advised to use caution and transit at slow speed to minimize wake when transiting the area.



LNM 31/23

NY-QUEENS-FLUSHING CREEK

Reicon Group, LLC, will be conducting demolition and construction operations, in Flushing Creek, Queens, in position 40-45-57.788N, 073-50-28.77W, from **August 1, 2023, to September 15, 2023**, between 6:00am to 4:00pm. Equipment on scene will be a working barge, VHF will not be monitored, any concerned party please contact John O'Neil at 917-831-0350. Mariners are advised to use caution and transit at slow speed to minimize wake when transiting the area.



Chart 12339 LNM 30/23

NY-ROCKAWAY

Aries Marine will be conducting pipeline work and diving operations Rockaway, NY in position 40-31.4126N, 073-51.663W from **August 1, 2023, to September 6, 2023,** 24 hours a day. Equipment on scene will be a lift boat, survey vessel, and a dive boat, monitoring VHF-FM CH 13 and 16 for any concerned traffic. Mariners are advised to use caution and transit at slow speed to minimize wake when transiting the area.

LNM 30/23

NY-HUDSON RIVER- STONY POINT

Caldwell Marine International, LLC will be conducting operations in support of the Stony Point Horizontal Directional Drill, on the Hudson River, at Stony Point seven days a week, between 6:00am and 6:00pm, between **July 29, 2023, and September 30, 2023**. The marine support operation will include a crane support barge on spuds and a drill support barge on anchors, at 41-14.610N 073-58.303W. The marine assets will mobilize from Greens Cove at 41-14.827N, 073-57.287W. All anchor positions will be marked with white spherical marker buoys. Each anchor buoy will be equipped with high visibility reflective tape and illuminated with fixed white lights with a visible range of 2 nautical miles. Equipment on scene will be the CMI Crane Support Barge: 'Alexandra' (120ft length x 55ft beam), CMI Marine Drill Rig Barge 'Weeks 62' (104ft length x 40ft beam), Support Tug: 'Madeline Marie' (25ft 6" length x 14ft beam), Crew Transfer/Work Vessel: 'Patty C' (26ft length x 10ft beam), 'Little Johnny' (26ft length x 10ft beam. Monitoring VHF CH 13 and 16, and 73. Wide berth requested. Marine assembly will remain stationary from the entire schedule work period. Mariners are urged to transit at their slowest safe speed to minimize wake and proceed at a wide berth as divers will frequently be in the water.

Chart 12343 LNM 30/23

NY-NJ-PORT OF NEW YORK

Jay Cashman Inc., will be conducting, maintenance dredging, at the Port Newark and Port Elizabeth, Port Authority Marine Terminals, at Berths 24, 26, 66, 68, 70, 72, 74, 76, 78, 80, 82, 84, 86, 88, 90, 92, 94, And 96, in position 40-40-50.81N and 074-8-32.18W. Operations will run from **July 31, 2023, to October 31, 2023**, Monday through Saturday and Sundays as needed, between 6:00am to 6:00pm. Equipment on scene will be Clamshell Dredge Wood 1, Tender Tug Ava Jude, Towing Tug, Jay Michael, Crew Boat David Auld Scudder, and Survey 2, monitoring VHF-FM CH 13 and 16 for any concerned traffic and are requesting a 15 minute notice for all vessel movement, requests. Mariners are advised to use caution and transit at slow speed to minimize wake when transiting the area.

LNM 29/23

NY-EAST RIVER-UN INTERNATIONAL SCHOOL

Reicon Group, LLC, will be conducting pier rehabilitation, operations at the United Nations International School, East River, NY, in position 40-44-9.067N 073-58-20.881W, from **July 17, 2023, to August 31, 2023**, Monday through Friday between 7:00am to 3:30pm. Equipment on scene will be the CB SUSSEX, RTC 20, monitoring cell phone number 917-560-6100, for any concerned traffic.

Chart 12335 LNM 29/23

NY-LAKE CHAMPLAIN

Caldwell Marine will be conducting concrete mattress installation from **August 15, 2023, to November 7, 2023**, 24 hours a day seven days a week, in the following positions: 44-59.951N, 073-20.815W to 44-56.201N, 073-20.554W; 44-42.834N, 073-21.913W to 44-40.768N, 073-22.708W; 43-52.090N, 073-22.758W to 43-48.123N, 073-22.686W. Equipment on scene will be a 60' x 180' sectional crane barge with spuds, 46' x 160' 'Hughes 866' mattress feeder barge, Tug Gavin, Vessel Patty C, and Carolina Skiff, monitoring VHF-FM CH 13,16, and 73 for any concerned traffic and are requesting a 30-60 minute notice for any vessel movements. During extreme weather events, marine assets will be moved to safe mooring or safe harbor. All barges will be illuminated when moored during nighttime hours. Mariners are advised to use caution and transit at slow speed to minimize wake when transiting the area.

LNM 29/23

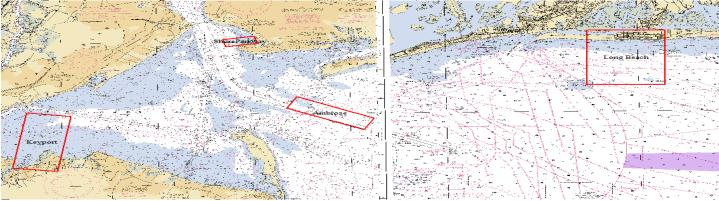
NY-NEW YORK HARBOR

Tetra Tech: on behalf of Equinor, vessel operator subcontractor Northstar Marine, will be conducting sediment sampling in New York Harbor (upper and lower), Ambrose Channel, in position 40-39-50.330N, 074-02-59.180W; 40-16-45.870N, 073-13-26.530W, from **July 24, 2023 to August 24, 2023**, Monday through Friday 5:00am to 9:00pm. Equipment on scene will be the NORTHSTAR'S VOYAGER lift boat with sediment sampling payload and will be monitoring VHF-FM CH 10 and 16, for any concerned traffic. Mariners are urged to use extreme caution and transit the area at their slowest safe speed to create minimum wake after passing arrangements have been made.

LNM 28/23

NY-NJ-LOWER NEW YORK BAY

S. T. Hudson Engineers, Inc. (Hudson) will be conducting geophysical surveys from approximately **July 14th through August 14, 2023,** in the Raritan Bay, Ambrose Channel and Long Beach areas. Survey operations will be conducted from the MV BELLA MARIE during daylight hours only, 7 days a week. The MV BELLA MARIE is a 38-ft aluminum hulled catamaran and will be monitoring VHF-FM CH 16 for any concerned traffic. Geophysical survey equipment will be towed behind the vessel and maneuverability of the vessel will be restricted. Please note that some of the equipment will be towed subsurface at a distance of up to 500ft behind the vessel. Mariners are advised to use caution when transiting near the survey vessel and give a wide berth and slow bell.



NY-LITTLE NECK BAY AT THE HAGUE BASIN

H & L Contracting LLC will be conducting pier maintenance in Little Neck Bay at the Hague Basin (United States Merchant Marine Academy, Kings Point, NY), in position 40 48-48.43N - 073 45-53.47W, 40 48-49.34N - 073-45-56.26W, 40 48-38.30N, 073-45-57.10W and 40 48-38N - 073-45-51.04W, from **June 26 to November 30,2023**, seven days a week, between 6:00am to 6:00pm. Equipment on scene will be Multiple barges and unnamed vessels, monitoring VHF-FM CH 16 and 65 and will require a 30 minute notice for all vessel movement, requests. Mariners are advised to use caution and transit at slow speed to minimize wake when transiting the area.

LNM 25/23

NY-NJ- NEW YORK HARBOR

Donjon Marine Co., Inc. will be conducting dredging operations in Arthur Kill Reach NY&NJ Harbor, in position 40-38-30.2028N, 074-9-48.0528W, from **July 24 to Oct 10, 2023**, 7 days a week, 24 hours a day. Equipment on scene will be (1) Dredge, (1) tending tug, hopper scows, (1) towing tug for loaded scows, (1) crew boat, monitoring VHF-FM CH 13 and 14 for any concerned traffic. This is a move on demand dredge project, Donjon will maintain a tending tug on the dredge site to move the dredge & scow if needed. Mariners are requested to give adequate clearance to the equipment and transit at their slowest safe speed to minimize wake.

LNM 24/23

NY-LONG ISLAND-HEMPSTEAD BAY

Breakwater Marine, LLC, will be conducting bridge maintenance and pile jacket installation, operations approximately 1 nautical mile north of Coast Guard Station Jones Beach, in position 40-36.17N, 073-33.13W, from **July 5 to September 1, 2024**, between 6:00am to 6:00pm. Equipment on scene will be a 25' "Bridge Builder" Tug "Pushillico", 38' x 110' spudded Crane Barge, 32' x 110' spudded deck barge and miscellaneous sectional work floats, monitoring VHF FM CH 13 and 16 for any concerned traffic. A "No Wake Zone" is requested 500 yards either side of bridges. Minimal impact to navigation is anticipated as the majority of work will take place outside navigational channels. Individual Bridge Sections outside channel will be blocked over the course of this project. Mariners are requested to give adequate clearance to the equipment and transit at their slowest safe speed to minimize wake.

Chart 12352 LNM 23/23

NY-EAST RIVER

JT Cleary Inc. will be conduction construction and diving operations at the SUNY Maritime Pier, on the East River, from **August 14 to October 3, 2023**, between 6:00am to 5:00pm. Equipment on scene will be, JTC 54'x250' Spud Barge, JTC 35200A Hopper Barge, 50 x150 Material Barge, F24 – Skippy 250hp Single Screw Outboard Push boat x 24', Tully Time III 600hp tugboat, and Various float stages and work platforms. Point of contact for this operation is Chris Despo (732) 693-3060. Mariners, please transit the area with caution and transit at slow speed to minimize wake when transiting the area.

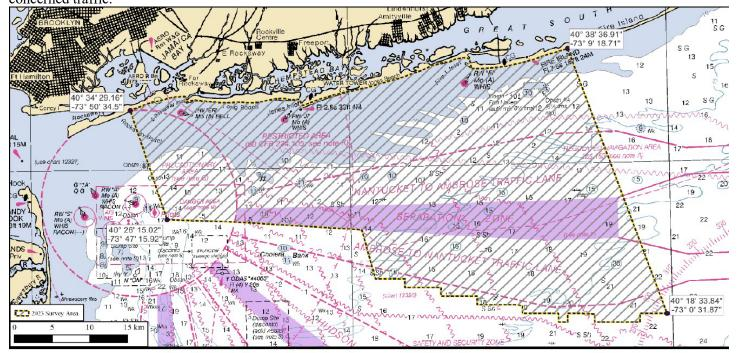
LNM 21/23

NY-BERGEN BASIN-JAMAICA BAY

The New York City Department of Environmental Protection, with support from the Science and Resilience Institute at Jamaica Bay, will be conducting in-water research in Bergen Basin, Jamaica Bay, in position 40-39-38.600N 073-49-18.300W from **May 15, 2023, to October 31, 2024**, seven days a week 24 hours a day. Equipment on scene will be a 56 X 19 series of cage systems, suspended under plastic buoys and secured in place by anchors. The area will be clearly demarcated and marked with four white and orange regulatory buoys. Mariners are advised to use caution and transit at slow speed to minimize wake when transiting the area. Booklet Chart 12350 LNM 18/23

NY-OFFSHORE LONG ISLAND

TDI-Brooks International vessel RV Brooks McCall (Radio Call Sign: WDZ 7811) will be conducting geophysical operations offshore Long Island, New York from approximately **April 15th to October 31st, 2023**, weather permitting. The Vineyard Mid-Atlantic Wind project is being developed by Vineyard Offshore. Geophysical data will be collected along potential cable routes in support of the project. The survey vessel will be obtaining analog data of the ocean seabed. The vessel will be working with restricted/limited maneuverability with Geophysical equipment being towed astern. The master requests a CPA of 0.5 - 1.0 mile to accommodate operations and will be monitoring VHF FM CH 16 for any concerned traffic.



Survey area is marked by black dotted outline

LNM 16/23

NY-UPPER BAY-BROOKLYN

JT Cleary will be demolishing the existing low-level relieving platform and construct a new relieving platform at a higher elevation, at the Owls Head water treatment facility, in Brooklyn, in position 40-38-31.423N 074-2-11.177W, until **March 31, 2024**, Monday through Friday, 7:00am to 3:30pm. Equipment on scene will be 2 crane barges, monitoring VHF FM CH 16 for ant concerned traffic.

Chart 12327 LNM 14/23

NY-BROOKLYN

Trevcon Construction Co., Inc. will be demolishing existing pier and installing steel piles and concrete structures at the Brooklyn Navy Yard in position 40-42-12.31N 073-58-21.88W from **April 3 to August 30, 2023**, Monday through Saturday, between 5:00am to 5:00pm. Equipment on scene will be a 140x60 Crane Barge, 140x39' Material scow, monitoring VHF-FM CH 5 for any concerned traffic. Mariners are advised to use caution and transit at slow speed to minimize wake when transiting the area.

LNM 12/23

NY-STATEN ISLAND-RARITAN BAY

Weeks Marine will be constructing 8 rubble mound breakwaters, north of Ward Point, East Reach approximately halfway between the shipping channel and the shoreline, in position 40-29-37.9841N 074-14-48.6976W and 40-29-54.3500N, 074-13-56.6352W. Equipment and construction activities are anticipated onsite until **June 2024**, Mon-Friday 5:00am to 5:00 pm. Equipment on scene will be W537 (250'x64'x16'), W70 (150'x80'x13'), W201-205 (130'x40'x11') W291/W293 (180'x54'x14'), W297 (250'x75'x16'), W263 (160'x 54'x12'), LISA D. Crew boat (47'x13'x4'), JESSE O. Workboat (25'x11'x6'). The barges will remain on scene overnight and on weekends and will be properly marked and lit. W537 and W263 may be on anchors or spuds, W70 will be on spuds and all other barges will be moored alongside. Mariners operating or transiting in the area, are requested to give a 0.5 nautical mile closest point of approach and are urged to transit at their slowest safe speed to minimize wake and proceed with caution after passing arrangements have been made with the dredge. All vessels will be monitoring VHF CH 16 and 82.

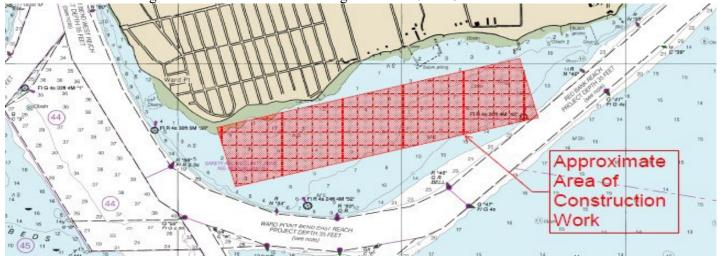


Chart 12331 LNM/20/22

NY-NYC-EAST RIVER

IPCP will be conducting esplanade, bulkhead, and park reconstruction, on the East River, Montgomery St to East 14th Street, from **January 2022 to December 2026**, 5-7 days a week, between 6:00am to 6:00pm. Equipment on scene will be Tugboat DEBRA QUINN, Inspection Boat, 290 x 40 Mooring Barges, 250 x 62 Gantry Crane Barge, Crawler Crane Barge, 150 x 60 Deck Barges, 140 x 40 Hopper Barges All moving of vessels to occur by tugboat; vessels will be moved at all times of day and night and will be monitoring VHF-CH 13 and 66. Mariners are urged to transit at their slowest safe speed to minimize wake and proceed with caution after passing arrangements have been made.

Chart 12339 LNM 20/22

NY-UPPER NEW YORK HARBOR, BROOKLYN

JT Cleary, Inc. will be conducting reconstruction of West Berth Platform, Installation of piles/ precast concrete work and demolition and reconstructive work of North Berth Platform and Inshore Return Platform in Brooklyn NY, at the Owl's Head Wastewater Treatment Plant 6700 Shore Rd. West Sludge pumping dock. In position 40-38-39.53N and 74-02-02.84W, 40-38-37.14N and 074-02-05.40W, 40-38-40.16N and 074-02-03.86W, 40-38-37.65N and 074-02-06.50W. Work will be done from **21 March 2022 to 30 December 2024**, Monday through Friday 6:00am - 6:00pm. Equipment of scene will be a Crane on barges with Spuds, material barge, hopper barges, work boats. The crew boat will be monitoring VHF-FM Channel 13 and 16 during working hours. Barges/equipment will not impede passage of any vessel. However, barges may be staged 50ft into east edge of The Bay Ridge Channel. Barges will be spudded down along shoreline. All moving of vessels to occur by tugboat. Mariners are urged to travel slowest safe speed to minimize wake.

Chart 12334 LNM: 11/22

NY-EAST RIVER-MONGOMERY STREET TO E 14 STREET

IPCRP will be conducting Esplanade, bulkhead and park reconstruction work on the East River at Montgomery and East 14th Streets, in position 40-42-54.0N/ 073-58-27.7W from **01 January 2022 to 31 December 2026**, Monday to Friday from 6:00am to 5:00pm. Equipment on scene will be tugboat, mooring barges, material handling barges, a crane barge and deck barge. Vessels will be on scene monitoring CH 13 and 66. Vessels will need a one-hour notification to move. Mariners are urged to transit at their slowest safe speed to minimize wake.

Chart 12335 LNM 50/21

NY-GOWANUS CANAL

The Gowanus Canal is closed to all recreational boating between 9th Street and Butler Street, including use of the 2nd Street public boat launch, at the direction of the U.S. Environmental Protection Agency (USEPA), the lead federal agency for the Gowanus Canal Superfund Site, due to the ongoing construction of the dredging and capping remedy of the canal until further notice unless specific advance written authorization is granted by USEPA. Contact: (212) 637-3639. For further information: https://gowanussuperfund.com.

Chart 12334 LNM 20/21

NEW JERSEY

NJ-PORT OF NEWARK

DONJON/SMIT LLC will be conducting salvaging operations for the ship casualty GRANDE COSTA D'AORIO in the Port of Newark, in position 40-41-30.937N, 074-8-48.011W from July 21, 2023, to August 31, 2023, seven days a week, 24 hours a day. Operations will include offloading vehicles and containers from the ship's port side. Equipment on scene will be a crane barge, tending tug, deck barge and a spud barge, all monitoring VHF-FM CH 13, 16, and 78 for any concerned traffic. A spud-barge will be setup on portside of the Vessel in the vicinity of the containers. The spud barge will serve as a positioning and mooring vessel, allowing the crane barge to moor in work location on the outside of the Vessel. The Deck barge will then be moored alongside the crane barge to receive containers that have been inspected and cleared for offloading. Donjon-SMIT will maintain a 'Move on Demand 'system for vessel traffic to pass by the ship and the craft used to offload the containers. Two tugboats will be on site at all times for safety reasons but also in order to shift and maneuver the salvage vessels should a vessel require to pass during offloading operations. Mariners are advised to use caution and transit at slow speed to minimize wake when transiting the area.

LNM 30/23

NJ-RARITAN BAY

Rioux Engineering LLC., will be conducting maintenance dredging for the New Jersey Department of Transportation, in Waackaack Creek Channel & Thorns Creek Channel, Keansburg, New Jersey, in position 40-25-55.87N and 074-08-49.97W, from July 19, 2023, to November 25, 2023, between 6:00am to 6:00pm. Equipment on scene will be a Dredge #1 (20' wide x 73' cutter suction dredge), Dredge #1 will work outside of the flood gate approximately until September 1, 2023 and then demobilize, on or about September 6, 2023 Dredge #3 will be brought to the site, to work inside of the flood gate within Waackaack Creek and Thorns Creek, Dredge #3 (20'wide x 70 'long cutter suction dredge), tugboat "Richie", 1 small work skiff and a 30'x60' barge with an excavator. All equipment will be monitoring VHF-FM CH 13 and 16 for any concerned traffic. Typically, movement of the dredge to allow for passage will require a minimum of 45 minutes. Outside of the flood gate, vessels will typically be required to pass along the west side (Starboard side) of the Dredge #1. A discharge pipeline will extend from the dredge southward to beach along the east side of the channel. When Dredge #1 is working close to the tide gate, the channel will be closed to vessel movements. When Dredge #3 is working inside of the flood gate, vessels will typically be required to pass along the east side (Starboard side) of the Dredge #3. A discharge pipeline will extend from the dredge along the west side of the channels and cross the channels near the tide gate. The pipeline will then cross over the east bulkhead and proceed on land. Mariners are advised to use caution and transit at slow speed to minimize wake when transiting the area.



LNM 29/23

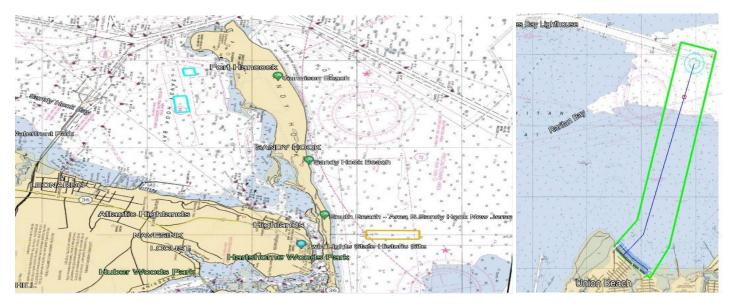
NJ- UNION BEACH, RARITAN BAY-SANDY HOOK BAY

Weeks Marine will be conducting submerged pipeline operations in Union Beach, Raritan Bay and Sandy Hook Bay, as part of the New Jersey Coastal Storm Risk Management Project, from **July 1, 2023 to July 31, 2023**, pipeline will be mobilized in the vicinity of Sandy Hook Bay, in the following positions: 40°25'46.28"N, 74° 0'53.74"W, 40°25'21.32"N, 074° 0'24.38"W; 40°25'14.95"N, 074° 0'33.26"W; 40°25'40.074"N, 74° 1'2.30"W and, Anchorage Area 49F: 40°27'10.50"N, 074° 1'29.72"W; 40°27'11.48"N, 074° 1'15.36"W; 40°26'49.43"N, 074° 1'11.03"W; 40°26'48.38"N, 074° 1'26.91"W.

From approximately **11 July 2023 and continuing until approximately 26 July 2023**, Weeks Marine will install a submerged dredge pipeline for the above referenced project. The pipeline corridor will be bound by the following approximate positions: 40°27'18.80"N, 074°10'29.90"W; 40°26'51.63"N, 074° 9'50.46"W; 40°27'17.67"N, 074° 9'28.75"W; 40°30'2.61"N, 074° 8'37.45"W; 40°30'10.40"N, 074° 9'16.35"W; 40°27'40.68"N, 074°10'4.37"W.

Starting approximately **27 July 2023 and continuing until approximately 1 November 2023**, Hopper Dredge "R.B. Weeks" will be operating 1.5 Nautical Miles offshore of South Beach (Sandy Hook Area). The borrow area will be bound by the following approximate positions:40°24'6.03"N, 73°57'49.50"W; 40°24'5.74"N, 73°56'48.70"W; 40°23'53.88"N, 73°56'48.69"W; 40°23'54.17"N, 73°57'49.59"W.

Dredged material will be transported from the borrow area to a pump out station located 3 nautical miles offshore of Union Beach placement site. Dredged material will be pumped out to placement sites through a combination of floating and submerged lines reaching over 3 miles offshore of the beach placement sites. Weeks "3302 Booster" will be located near GPS position: 40°29'23.96"N, 074° 9'12.64"W. Operations will continue on a twenty-four (24) hours per day, seven days per week basis. Dredge, Tugs and vessels will monitor marine VHF channels 13 and 16Pipeline and equipment will have all required U.S. Coast Guard lighting for night operations. Mariners are urged to use extreme caution and transit the area at their slowest safe speed to create minimum wake after passing arrangements have been made.



LNM 28/23

NJ-AURTHUR KILL

Agate Construction Co., Inc., will be conducting marina wave screen repair at the Carteret Marina, in position 40-34-10.20N and 74-12-46.92W, from **July 10, 2023, to October 10, 2023**, Monday through Friday, between 6:00am to 4:30pm. 180x54x12 Spud barge with Manitowic 4100 Crane on deck, Paul Ledwell 110'x32'x10' Deck barge. Mariners are advised to use caution and transit at slow speed to minimize wake when transiting the area.

LNM 26/23

NJ-SANDY HOOK BAY-COMPTON CREEK-BELFORD HARBOR

H & L Contracting LLC will be conducting dredging operations in Compton Creek, NJ in position 40-26-04.23N 074-04-58.61W and in Belford Harbor at, 40-26-03.81N to 074-04-26.81W, from **July 1 to October 31,2023**, 24 hours a day seven days a week. Equipment on scene will be the Dredge GREAT GUN, Dredge SCROD, tug DIXIE, tug NIXON, unnamed skiffs and a barge, monitoring VHF-FM CH 16 and 65 for any concerned traffic. During the dredging project in Compton creek a dredge pipe will be connected aft of the dredge pumping to a CDF (Confined Disposal Site) in Middletown Township, NJ. During the dredging project in Belford Harbor a pipe will be connected aft of the dredge in the harbor placing material at Bay Shore Waterfront Park beach shoreline. The superintendents on-site, Keith Johnson 631-553-1034 and Jason Faria774-406-7881, both superintendents can be reached 24 hours a day. Mariners are requested to give adequate clearance to the equipment and transit at their slowest safe speed to minimize wake.

LNM 24/23

NJ-JERSEY CITY

Trevcon Construction Company Inc. will be installing precast concrete elements, placement of stone and structural concrete work at the Global Container Terminal, Jersey City, in position 40-40-8.900N 074-4-30.312W, from **October 24, 2022, to December 31, 2024,** between 5:00am to 7:00pm. Equipment on scene will be multiple barges and work vessels, monitoring VHF-FM CH 13 and 16 for any vessel passing or movement request. Mariners are urged to transit at their slowest safe speed to produce no wake and proceed with caution.

Chart 12316 LNM 39/22

OFFSHORE WIND ENERGY/ONGOING WORK

Updated 8/8/2023.

New information highlighted in Yellow.

This guidance is for Private Aids to Navigation (AtoN) applicants requesting Coast Guard approval to provide navigational markings on offshore wind energy area structures in First District-area waters. The following structure label identification, lighting, sound, and Automatic Identification System (AIS) signals are strongly recommended, to be included in the USCG/BOEM/BSEE-accepted Marking Labeling and Signaling Plan (ML&SP). Applicants should plan to apply for one Private Aid Permit per structure (to include all labels, light(s), sound and AIS signals per the accepted ML&SP). Private AtoN Permit applications should be submitted using the "as designed" position, between 60 and 30 days prior to the start of construction, when they will be processed. Additional specific recommendations, to allow sufficient time for vessel operators to detect and make any necessary course or speed alterations, include:

Tower/Electrical Service Platform (ESP) Identification:

- The foundation base of all towers should be painted yellow, RAL 1023, all around from the level of Mean Higher High Water (MHHW) to 50 ft above MHHW.
- Uniquely lettered and numbered in an organized pattern as near to rows and columns as possible to enable quick recognition and reference by mariners and agencies for search and rescue, law enforcement, and other purposes.
- (Tower) Letters and numbers, visible at night, labelled uniformly to at least 2.5 m (8.2 ft) and as close to 3 m (9.8 ft) in height as possible, rendered through use of retro-reflective or high contrast black, comparable to MilSpec #17038 or RAL 9005, to maximize visual range for nearby mariners.
- (ESP) Letters and numbers labelled to 1 meter high to maximize visual range for nearby mariners.
- The bottom of the 2.5m to 3m alphanumeric characters should be located at least 30 ft above MHHW and should be visible above any service platforms throughout a 360-degree arc from the water's surface. If feasible, each unique alphanumeric designation should be duplicated below any servicing platform.
- It is strongly recommended to use retro-reflective paint and lettering/numbering materials to enhance visibility at night, and that an all-around band, retro-reflective material (white, yellow, or silver), visible through a 360-degree arc, at least 2 feet high, be applied to structures no less than 30 ft above MHHW.

Lighting:

- Located on all structures, preferably on the servicing platform, visible throughout a 360-degree arc from the water's surface.
- Corner Towers/Significant Peripheral Structures (SPSs): Quick flashing yellow (QY), visible at a 5 nautical mile range.
- Intermediate Perimeter Structures (IPS) are those located along a wind energy facility's outside boundary between SPSs: 2.5 sec flashing yellow (Fl Y 2.5s), visible at a 3 nautical mile range.
- Interior Towers, those inside the line of IPS and SPS towers: 6 second or 10 second flashing yellow (Fl Y 6/Fl Y 10), visible at a 2 nautical mile range.
- All lights serving the same function (SPS, IPS, inner boundary, etc.) should be synchronized within the field of structures.

Note: All base, tower and construction components preceding the final structure completion must be marked with Quick Flashing Yellow (QY) obstruction lights visible throughout 360 degrees at a 5 nautical mile range. These interim lights do not require additional PATON applications and will be accounted for by the First District Waterways staff through BOEM/USCG/BSEE acceptance of the Marking, Labeling and Signaling Plan. Coast Guard notification is required when a structure is first lighted, with a QY after it breaks the water's surface, and again when the final ML&SP is operational.

Sound Signals:

• All SPS should be fitted with a Mariner Radio Activated Sound Signal (MRASS) which when activated--by multiple (5x) keying on VHF channel 83A within 10 seconds--should sound every 30 seconds (4s Blast, 26s off) and audible for at least 2 NM, for 45 minutes from its last VHF activation.

Automated Information System (AIS) Transponder Signals:

- At a minimum, FCC-certified AIS Aids to Navigation signals should mark all SPS or other significant locations within the wind energy facility. The structures may be marked with either physical or synthetic AIS message 21 as circumstances warrant.
- AIS broadcasts should be made at sufficient antenna height and power to provide a relatively uniform coverage strongly recommended to extend at least 8 nautical miles beyond the periphery of the wind farm.

Note: AIS stations must be FCC type-certified and granted appropriate FCC licensing prior to broadcasting. See our USCG AIS Frequently Asked Questions #21 for more information and additional instructions on submitting an AIS PATON application.

AIS FAQ#21: https://www.navcen.uscg.gov/ais-frequently-asked-questions#21 PATON Application Website: https://www.usharbormaster.com/

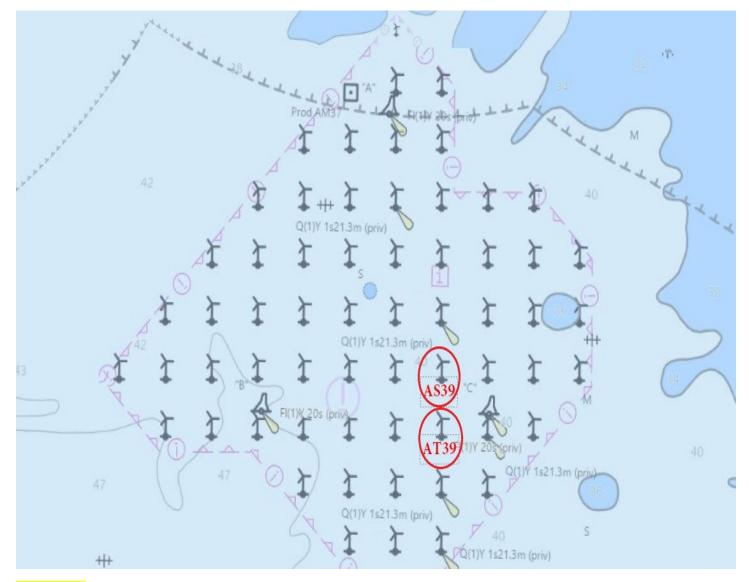
Please forward questions or feedback in an e-mail to:

D01-SMB-DPWPublicComments@uscg.mil

ATLANTIC OCEAN-OFFSHORE MASSACHUSETTS-VINEYARD WIND 1 WIND FARM PROJECT AREA – SAFETY ZONE(S) ENFORCEMENT NOTIFICATION UPDATE-Update 8/8/2023

Vineyard Wind, LLC., continues construction activities on the offshore substation at position AT39 and AS39 A 500-meter Safety Zone will be enforced around this foundation installation operation from 8:00am, August 09, 2023, to 8:00am, August 16, 2023. Mariners are strongly encouraged to operate with extreme caution and to maintain a safe distance from construction vessels and associated equipment when not located within one of the above-mentioned safety zone locations. Construction vessels will include the Cable Laying Vessel GIULIO VERNE, accommodations vessels – CADE CANDIES & SEACOR HAWK, and a safety and scout vessel from the local fishing fleet, all monitoring VHF FM CH 13 and 16 for any concerned traffic. All Mariners are requested to give a 0.5 NM wide berth to the GIULIO VERNE, CADE CANDIES and SEACOR HAWK as they are extremely limited in their ability to maneuver. Passing arrangement can be made via VHF with any construction vessels. Mariners are to avoid transiting within 500-meters of the following positions: AT39: 41-1-13.98N, 070- 26-21.4152W; AS39: 41- 2-14.0202N, 070-26-22.7214W.

Additionally, the installation vessel ORION will be conducting installation of Monopile Foundations and Transition Pieces at positions: AT39 and AS39. They will be supported by the ATLANTIC OCEANIC and NORTHSTAR NAVIGATOR.



LNM 22/23

ATLANTIC OCEAN-OFFSHORE RHODE ISLAND-SOUTH FORK WIND FARM PROJECT AREA-SAFETY ZONE(S) ENFORCEMENT NOTIFICATION-Update 8/8/2023

South Fork Wind is actively engaged in construction within the lease area. The project's 13 foundations have been installed and include temporary navigation lights, though construction activity for the installation of platforms and secondary steel continues, as well as preparation for laying inter-array cables. Safety Vessels and Liaison Officers are standing by to inform mariners on-scene. Installation schedule this week includes positions AN06, AN08, AN09, AP05, AP06, AP07, and AP08. A 500-meter Safety Zone will be in enforced around each tower installation operation from August 9, 2023, to 8:00am, August 16, 2023, where construction and support vessels are actively engaged in construction activities. Mariners should monitor U.S. Coast Guard marine safety broadcasts on VHF channel 81A to learn where safety zones are being enforced in the South Fork lease area. Mariners are strongly encouraged to operate with extreme caution and to maintain a safe distance, at least 500 meters, from construction vessels and associated equipment when not located within one of the above-mentioned safety zone locations. Mariners are to avoid transiting within 500-meters of the following positions:

AN06: 41-5-31.04N, 071-10-4.38W; AN08: 41-5-36.11N, 071-7-27.99W; AN09: 41-5-37.56N, 071-6-8.65W; AP05: 41-4-31.63N, 071-11-23.98W; AP06: 41-4-33.13N, 071-10-4.68W; AP07: 41-4-34.62N, 071-8-45.37W; AP08: 41-4-36.09N, 071-7-26.05W.

AP06, the substation location, may see a concentration of vessels, including the jack up vessel JILL, which will be on scene until approx. mid December. Mariners should proceed with caution in this area.

The Vessel BOKALIFT 2 will transfer major components at sea: during transfer and installation keep well clear as the vessel will be Restricted in its ability to maneuver. As many as 24 vessels will be in the South Fork Wind Lease area, and in transit between Quonset/Davisville and Provport. LIVINGSTONE will lay and then bury the inter-array cables as foundations are installed. Fishing gear should not be set or towed atop these inter-array locations until the array cables are fully buried and surveyed: these updates will be posted in the Ørsted Mariners Brief. Details can be found at Ørsted Mariner's Briefings us.orsted.com/mariners.

South Fork Wind export electrical cable is complete, with several small areas of cable potentially not to complete burial depth. Pending survey results, safety vessels are on scene.

Charted features: South Fork Wind Towers and the near shore half of the export cable are on the NOAA chart. Mariners are encouraged to update their charting software. Plotter files with up-to-date information (including future tower locations) area available free at Ørsted's Website: available chart types include Loran-C coordinates, Garmin, TimeZero, P-SEA Windplot, and others.

Mariners should monitor VHF radio channels 13 and 16 and may contact the on-scene safety vessel, on-water Fishing Liaison Officers, or Marine Affairs staff for questions and updates. Details can be found at Ørsted Mariner's Briefings us.orsted.com/mariners.

Encl 3

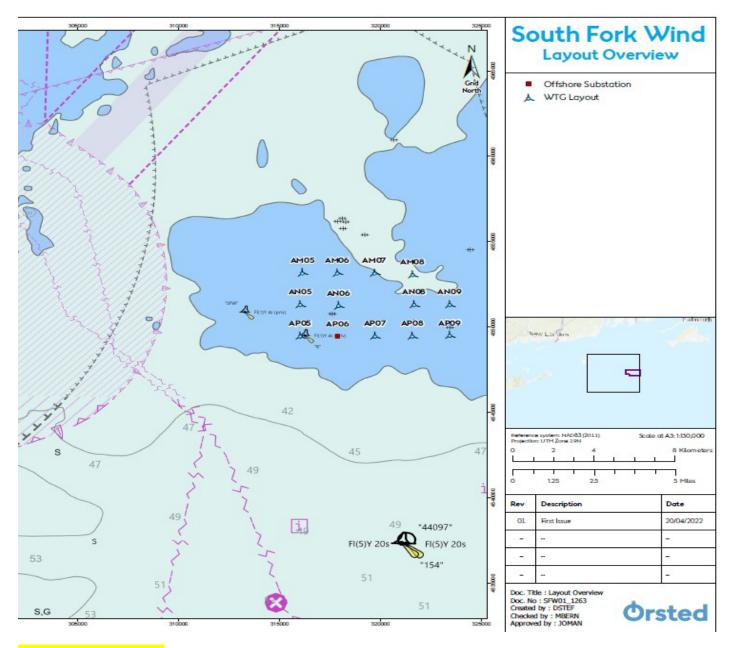
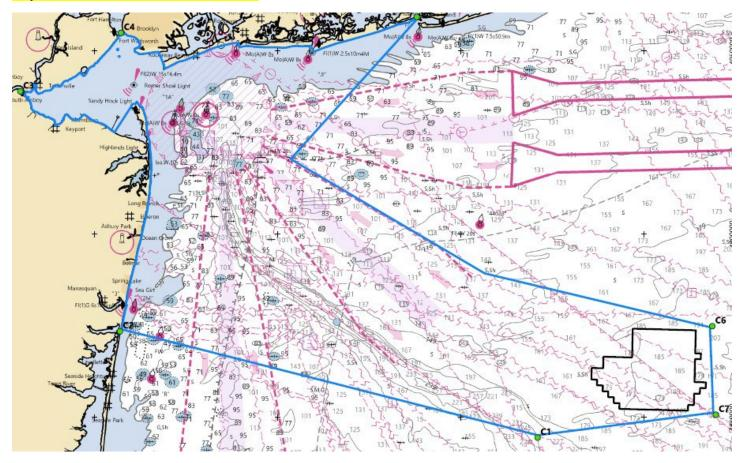


Chart 12300 LNM 26/23

ATLANTIC OCEAN-NEW YORK-NEW JERSEY COAST

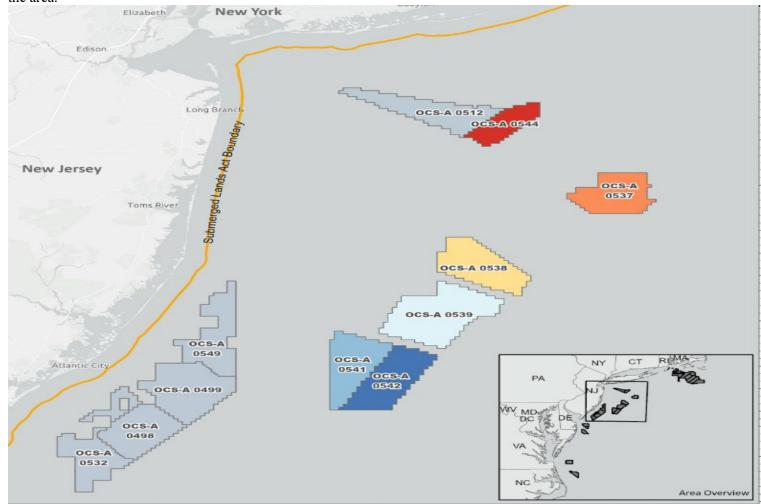
TerraSond will be conducting geotechnical investigations from the GO Adventurer vessel within a survey area in state and offshore waters, from approximately **August 21, 2023, through approximately October 30, 2023**, 24 hours a day, 7 days a week. Equipment on the vessel includes geotechnical drilling equipment including a 6-meter vibra-core unit, ROSON 100 CPT unit, and Fielax thermal Resistivity test system. GO Adventurer will have restricted to no maneuverability during survey operations for extended periods of time and is requesting mariners operating in or transiting in the area to give a 0.5 NM passing clearance. Mariners, please transit the area with extreme caution. GO Adventurer will be monitoring VHF-FM CH 16 for any concerned traffic. Trevor Jones (Vessel Operations Manager for Bluepoint Wind) may also be contacted at 1-857-972-4328.



LNM 32/23

ATLANTIC OCEAN-NEW JERSEY COAST-OCS-A-0544 LEASE AREA

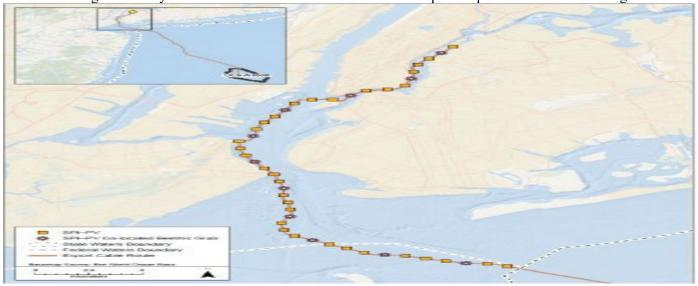
Geoquip Marine, will be conducting geotechnical and soil boring site survey for offshore windfarm, in the BOEM lease area OCS-A-0544, **June 10, 2023, to September 1, 2023**, 24 hours a day, seven days a week. Equipment on scene will be the GEOQUIP SAENTIS, monitoring VHF-FM CH 16 for any concerned traffic and request a one nautical mile separation wherever possible from other vessels and will require 24hrs notice to relocate as drilling equipment will need to be recovered. Mariners are advised to use caution and operate at slowest speed possible to avoid wake, when transiting the area.



LNM 32/23

ATLANTIC OCEAN-NY-NJ COAST

Bordelon Marine will be conducting geotechnical surveys in the OCS-A-0538 lease are from **July 10, 2023, to October 1, 2023**, 24 hours a day seven days a week. Equipment on scene will be the MARCELLE BORDELON (ON 1175352) Call Sign WDJ2038, monitoring VHF-FM CH 13 and 16 for any concerned traffic. The MARCELLE BORDELON will conduct geotechnical surveys proceeding on a north northeastern heading towards Ambrose Channel; thence following adjacent to the eastward side of the Ambrose Channel into the Upper Bay; thence around the northern side of Governor's Island; thence upbound on a north-northeast heading along the East River; until a final destination between Roosevelt Island and Long Island City. Mariners are advised to use caution and keep a sharp lookout when transiting the area.



LNM 31/23

RI- RHODE ISLAND SOUND-NARRAGANSET BAY

Ørsted – Revolution Wind will be engaged in pre-construction survey operations in the REV Lease area and the cable route, from **July 28, 2023, to September 1, 2023**, 24 hours a day seven days a week. Equipment on scene will be the with the M/V Danielle Miller, monitoring VHF-FM CH 13 and 16, for any concerned traffic. Details can be found at Ørsted Mariner's Briefings can be found here, or from the fishing liaison on scene.



LNM 30/23

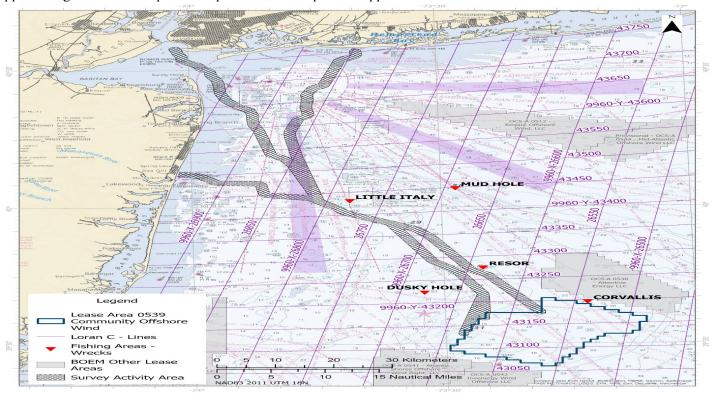
ATLANTIC OCEAN-SOUTH OF BLOCK ISLAND

CSA Ocean Sciences will be conducting surveys, 18 nautical miles south of Block Island, RI, in positions: 41-16-44.988N, 71-8-5.783W; 41-7-18.79N, 70-49-47.294W; 41-3-52.805N, 71-4-13.301W; 41-5-37.688N, 71-15-26.824W, from **July 24, 2023, to August 31, 2023,** 24 hours a day, seven days a week. Equipment on scene will be the M/V DANIELLE MILLER side scan sonar, multibeam echo sounder, ultra short baseline, monitoring VHF-FM CH 16 and is requesting 1000-yard CPA, from all vessels, while actively engaged in surveying operations. Mariners are advised to use caution and transit at slow speed to minimize wake when transiting the area.

Chart 12300 LNM 27/23

ATLANTIC OCEAN-NJ COAST

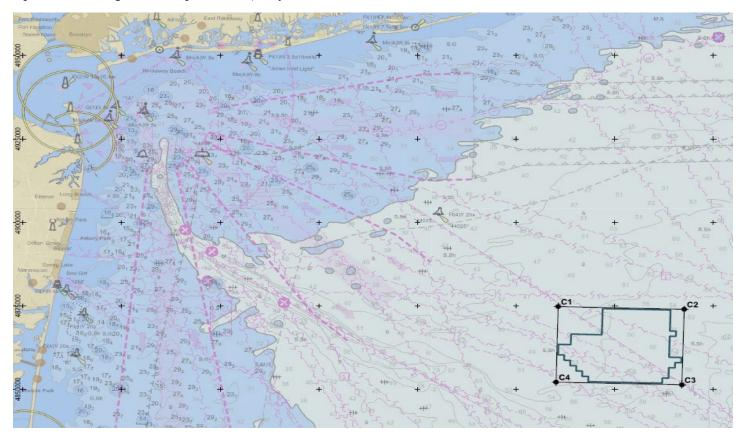
Fugro USA Marine Inc. will be conducting marine remote sensing with acoustic sources, multibeam bathymetry, side scan sonar, magnetometer, and high frequency sub-bottom profilers; to map the seafloor and near-surface sub-bottom conditions. Offshore vessel operations are planned within the Community Offshore Wind potential export cable corridors within Offshore and State waters, from **May 30, 2023, to August 31, 2023**, 24 hours a day, seven days a week. Equipment on scene will be the survey vessel, GO Pursuit; operating multibeam bathymetry; side scan sonar; marine magnetometer, and high frequency sub-bottom profiler, monitoring VHF-FM CH 16, for any concerned traffic. The average vessel speed will be 5 knots with towed sensors up to 430 feet (130 m) behind vessel, maximum vessel speed is 10 knots during transits when not towing sensors. Vessel will be restricted in its ability to maneuver when towing and approaching vessels are requested to pass at a closest point of approach of 0.5 nautical miles.



LNM 26/23

ATLANTIC OCEAN-NJ COAST

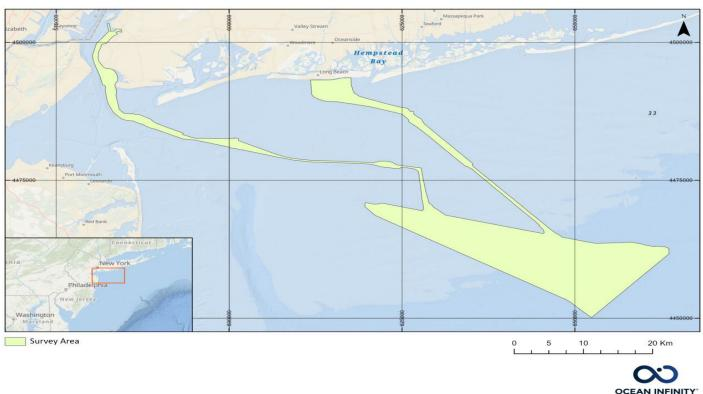
Fugro will be conducting geotechnical investigations from the Regulus and/or Explorer vessel(s) within offshore waters, specifically within Lease Area OCS-A-0537, from approximately **July** 7th, **2023**, **through September 30th**, **2023**, 24 hours a day, 7 days a week. Equipment on the vessel(s) includes geotechnical drilling equipment including C25 drill rig, API drill pipe, WISON geotechnical sampling equipment and P&S logging equipment. Regulus and/or Explorer will have restricted to no maneuverability during survey operations for extended periods of time and is requesting mariners operating in or transiting in the area to give a 0.5 NM passing clearance. Mariners, please transit the area with extreme caution. Regulus and/or Explorer will be monitoring VHF-FM CH 16 for any concerned traffic. Trevor Jones (Vessel Operations Manager for Bluepoint Wind) may also be contacted at 1-857-972-4328.



LNM 25/23

NY-NJ-ATLANTIC OCEAN

Ocean Infinity will be conducting marine geophysical survey operations, in the Atlantic Ocean, off the coast of New York and New Jersey, from **June 14 to December 12, 2023**, 24 hours a day, seven days a week. Equipment on scene will be the **R/V DEEP HELDER**, monitoring VHF-FM 16 for any concerned traffic. During the survey the vessels will be deploying subsurface survey equipment along the route corridor and in the Lease Area and will be restricted in their ability to maneuver. Approaching vessels are requested to pass at a safe speed and distance.



LNM 24/23

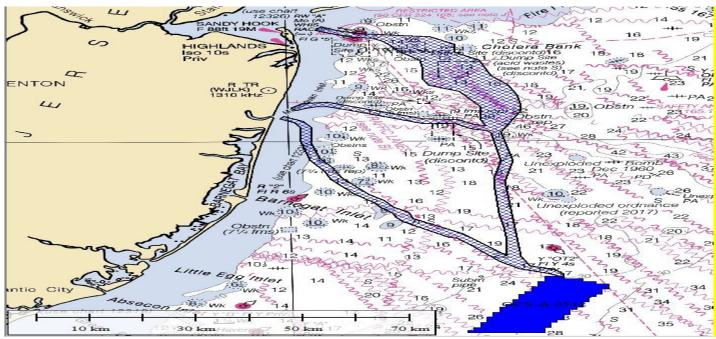
NY-NJ-ATLANTIC OCEAN

Ocean Infinity will be conducting marine geophysical survey operations, in the Atlantic Ocean, off the coast of New York and New Jersey, from **June 14 to December 12, 2023**, 24 hours a day, seven days a week. Equipment on scene will be the R/V DEEP HELDER, monitoring VHF-FM 16 for any concerned traffic. During the survey the vessels will be deploying subsurface survey equipment along the route corridor and in the Lease Area and will be restricted in their ability to maneuver. Approaching vessels are requested to pass at a safe speed and distance.

LNM 24/23

ATLANTIC OCEAN- NY-NJ COAST

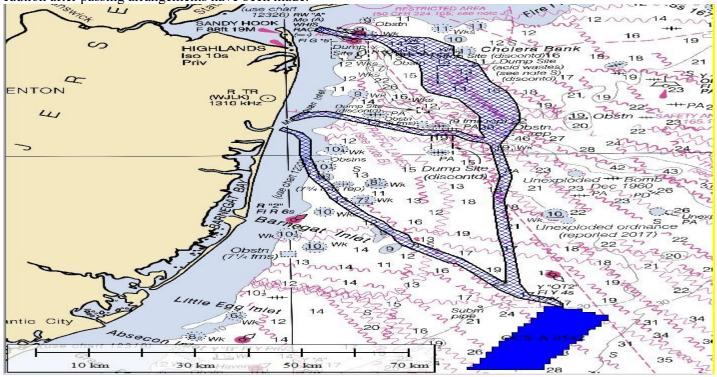
Fugro USA Marine, Inc. will be conducting benthic sampling and marine remote sensing with acoustic sources, operations in OCS-A-0542 and along the export cable routes and terminating outside Lower New York Bay and offshore Manasquan, from **May to September 2023**. Equipment on scene will be the R/V GO SEEKER, operating with multibeam, side scan sonar, operating with an Average vessel speed will be 4.5 knots with towed sensors up to 600-feet behind vessel, maximum vessel speed is 10 knots during transits when not towing sensors and monitoring VHF-FM CH 16, for any concerned traffic. Mariners are urged to transit at their slowest safe speed to minimize wake and proceed with caution after passing arrangements have been made.



LNM 21/23

ATLANTIC OCEAN- NY-NJ COAST

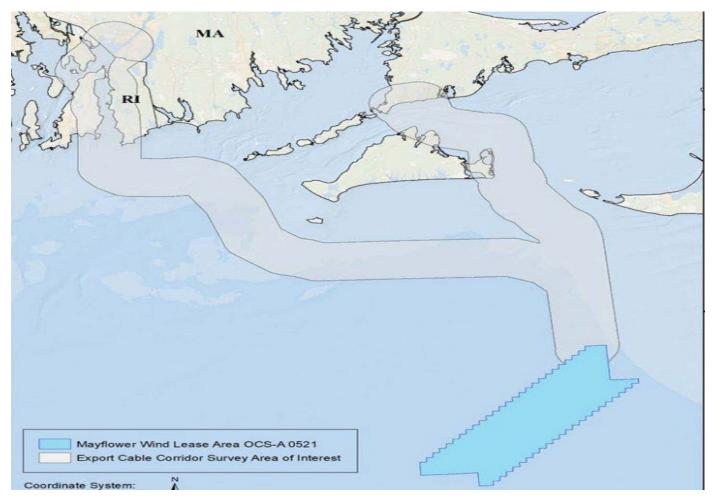
Fugro USA Marine, Inc. will be conducting benthic sampling and marine remote sensing with acoustic sources, operations in OCS-A-0542 and along the export cable routes and terminating outside Lower New York Bay and offshore Manasquan, from **April to November 2023**. Equipment on scene will be the R/V GO EXPLORER, operating with multibeam, side scan sonar, operating with an Average vessel speed will be 4.5 knots with towed sensors up to 600-feet behind vessel, maximum vessel speed is 10 knots during transits when not towing sensors and monitoring VHF-FM CH 16, for any concerned traffic. Mariners are urged to transit at their slowest safe speed to minimize wake and proceed with caution after passing arrangements have been made.



LNM 21/23

SOUTH OF NANTUCKET-MARTHA'S VINEYARD-Update 7/31/2023

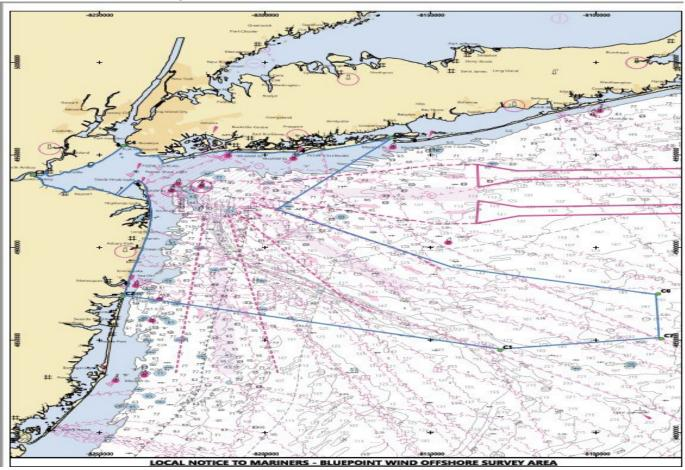
Fugro USA Marine, Inc. will be conducting geotechnical site investigation, comprised of drilling and performance of seabed Piezo Cone Penetration Testing within Federal waters, within OCA-A-0521, from **April 15 to September 1, 2023**, 24 hours a day seven days a week. The OCA-A-0521 lease area is bounded by the following positions: 40-56-42.00N, 070-16-12.00W, 40-49-37.20N, 070-11-34.80W, 40-34-40.80N, 070-30-57.60W, 40-37-33.60N, 070-41-9.60W. Equipment on scene will be M/V FUGRO EXPLORER, monitoring VHF-FM CH 16, for any concerned traffic. Mariners are advised to use caution when transiting the area.



LNM 13/23

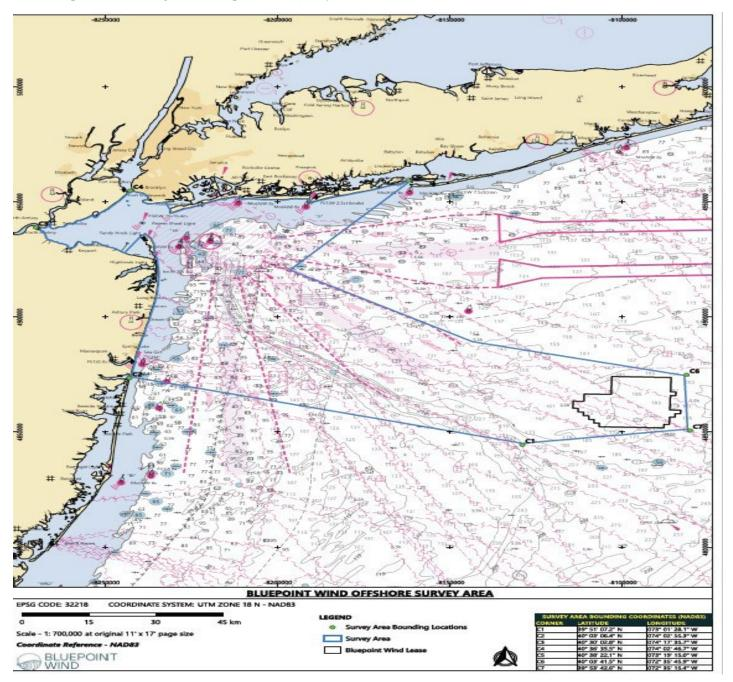
ATLANTIC OCEAN -NY-NJ COAST

Blue Point Wind will be conducting geophysical survey activities from the TIME & TIDE survey vessel within an offshore and nearshore survey area, between lease area OCS-A 0537 and nearshore waters of New Jersey and New York, from **April 1 to September 30, 2023**, the TIME & TIDE will operate during daylight hours, only. Equipment on scene will be monitoring VHF-FM CH 16 and will be operating with Sidescan sonar (SSS), multibeam bathymetry echo sounder (MBES), cesium vapor magnetometer (MAG), parametric sub-bottom profiler (SBP), single channel seismic boomer (S-UHRS) and ultra-short base line (USBL) acoustic transceiver. Vessels will have restricted maneuverability during survey operations when towing equipment. Mariners, please transit the area with extreme caution and transit at slow speed to minimize wake when transiting the area.



ATLANTIC OCEAN-WIND LEASE AREA OCS-A 0537-Updated 6/5/2023.

TerraSond will be conducting geophysical survey activities within offshore waters including Lease Area OCS-A-0537 and nearshore waters of NY and NJ, from **March 1 through September 30, 2023**, 24 hours a day, seven days a week. Equipment on scene will be the GO Adventurer survey vessel, utilizing side scan sonar (SSS), multibeam bathymetry echo sounder (MBES), cesium vapor magnetometer (MAG), parametric sub bottom profiler (SBP) and ultrashort base line (USBL) acoustic transceiver, and marine multi-tip sparker seismic system (MCS). In addition, the vessel will be towing an ultra-high-resolution streamer. GO Adventurer will have restricted maneuverability during survey operations when towing equipment. Mariners, please transit the area with extreme caution and transit at slow speed to minimize wake when transiting the area. GO Adventurer will be monitoring VHF-FM CH 16 for any concerned traffic. Trevor Jones (Vessel Operations Manager for Bluepoint Wind) may also be contacted at 1-857-972-4328.



MA- SOUTHEAST OF MARTHA'S VINEYARD-SOUTHWEST OF NANTUCKET- OCS-A-501

Vineyard Wind will be utilizing the F/V BEAST OF BURDEN to deploy one Passive Acoustic Monitoring (PAM) device as part of the University of New Hampshire multi-year study to record ambient sound and marine mammal species vocalizations in OCS-A 501 lease area, in position 41-3-45.18N 070-28-27.768W from **January 2023 to 2025**. The PAM device is approximately 2 meters high and 1.7 meters wide and weighs 800 kg with anchor. The device consists of the body and four arms that extend vertically to a central lift point. The device is connected via acoustic releases to the anchor, which consists of a steel triangle assembly with five 20 kg weight plates on each point of the triangle. The BEAST OF BURDEN will be monitoring VHF-FM CH 16 for any concerned traffic. More information about this project can be found on the following link: PASSIVE ACOUSTIC MONITORING DEVICE DEPLOYMENT — Vineyard Wind

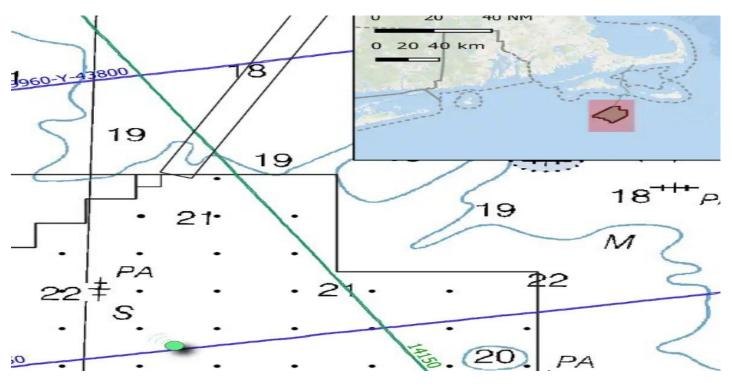


Chart 12300 LNM 02/23


ATLANTIC OCEAN-COMMONWEALTH WIND-OSC-A 0534

Avangrid Renewables was informed by its contractor that an 11 m length of coiled rod, seismic cone, and 2 sections of casing were lost in the seafloor, in position 40-52-59.905N 070-43-19.333W. The loss occurred on **August 23, 2022**, while performing routine geotechnical surveys (cone penetration testing) in Lease OCS-A 0534. The available evidence suggests that the marine debris is 0.78 m below the seabed. There are no hazardous materials or oil within the debris. Therefore, the lost gear is not reasonably recoverable and should not interfere with other OCS uses or the environment.

LNM 37/22

Acoustic Monitoring of Highly Migratory Fish Species in RI/MA Wind Energy Areas

The New England Aquarium and INSPIRE Environmental are conducting research on the movements of highly migratory fish species (sharks, tunas, and marlins) in the southern New England wind energy area. Part of this research requires acoustic receivers to be placed on the sea floor in the locations shown as colored circles in the below map. To reduce the risk of entangling protected species, receivers have no surface buoys and are connected to a mooring system weighing approximately 75 pounds that extends 2 to 3 meters (6 to 9 feet) off the sea floor, as shown in the below photo. To reduce risk of interaction with mobile fishing gear, receivers have been placed near obstructions to the extent possible. All receivers will be deployed in these locations until December 15, 2023.



For more information on the research, please contact the New England Aquarium or INSPIRE Environmental. For information on activities in a particular offshore wind lease area, please contact the developer staff listed below.

New England Aquarium Jeff Kneebone, Senior Scientist 603-969-2138 jkneebone@neaq.org

INSPIRE Environmental Brian Gervelis, Senior Scientist 401-608-2735 brian@inspireenvironmental.com Ørsted Claire Hodson Marine Affairs Specialist Fisheries Liaison 857-260-1007 claho@orsted.com

Julia Prince Marine Affairs Specialist Caela Howard 857-348-3263 julpr@orsted.com

Equinor Wind US Elizabeth Marchetti 401-954-2902 emarc@equinor.com

Avangrid Renewables Fisheries Liaison 860-575-3501 Caela.howard@avangrid.com TLowery@

Vineyard Wind Crista Bank Fisheries Liaison 508-525-0421 cbank@vineyardwind.com

Vineyard Offshore **Travis Lowery** Fisheries Liaison 508-728-4529 vineyardoffshore.com

LOCAL NOTICE TO MARINERS

BRIDGE SECTION

Week: 32/23 08 August 2023

BRIDGE DEVIATIONS, REPAIRS AND CONSTRUCTION

BRIDGE/WATERWAY	MILE	33 CFR Sect.	DEVIATION/RULE	EFF. DATE
Pelham Bay Railroad Bridge/ Hutchinson River	0.5	117.793(a)	Temporary Deviation	4/20/2023-9/3/2023
Hunters Point Ave Bridge/Dutch Kills	1.4	117.801(f)	Temporary Deviation	8/1/2023-12/15/2023
MNR Park Ave Bridge/Harlem River	2.1	117.789(c)	Temporary Deviation	8/12/2023-8/15/2023
PATH Bridge/Hackensack River	3.0	117.723(b)	Temporary Deviation	3/24/2023-9/18/2023
Point No Point Bridge/Passaic River	2.6	117.739(c)	Temporary Deviation	6/7/2023-8/31/2023
Marine Parkway Bridge/Jamaica Bay	3.0	117.795 (a)	Temporary Deviation	5/29/2023-11/24/2023
Fore River, Casco Bay Bridge, Portland, ME	2.1	117.7	Temporary Deviation	6/26/2023 - 8/142023
East Haddam Swing Bridge Rte 82/Connecticut River	16.8	117.205(c)	Temporary Deviation	7/17/2023-10/31/2023
Washington Ave (Rte1) Bridge/ Housatonic River	3.5	117.207(a)	Temporary Deviation	8/1/2023-12/31/2023

MAINE – DAMARISCOTTA, SHEEPSCOT AND KENNEBEC RIVERS – <u>Bridge Painting</u> – Painting of the Bridge Road Bridge which carries SR 144 over Cowseagan Narrows will commence on June 16, 2023. Hours of operation are from 7 am to 7 pm. The Contractor will set up a temporary work platform which hangs below the low steel of the bridge on a section of the bridge, perform all work necessary for painting, move the enclosure to the next section of the bridge, and repeat this process until they have finished the entire bridge. The vertical clearance under the bridge will be reduced by five feet. The horizontal clearance will be unchanged. This project is to be completed by **August 31, 2023.** Mariners requesting additional information may contact the project Superintendent Michael Monokandilos at 727-510-8722 or ME DOT Resident Engineer Silas Fitzgerald at 207-446-4982. Chart 13293 LNM 32/23 (CGD1)

MAINE – CASCO BAY – Notice of Temporary Deviation - The Coast Guard has issued a temporary deviation from the regulation governing the operation of the Casco Bay Bridge over the Fore River from Portland to South Portland, ME at mile 2.1. Maine Department of Transportation will be conducting maintenance work during which time the bridge will be unable to open for marine traffic. The work is scheduled to occur during the weeks of June 26th and July 31st (with the week of August 14th as a backup date). ME DOT will coordinate with the Portland Docking Pilots, Portland Pilots and Portland Harbormaster to identify an eight hour window during each of those weeks when the maintenance can be completed with minimal disruption to marine traffic. The bridge will be required to open upon request at all other times when maintenance is not being conducted. Sector Northern New England will broadcast a Broadcast Notice to Mariners to alert mariners when the maintenance work will take place. Vessels able to pass under the bridge while it is in the closed position may continue to do so. The vertical clearance is 55.0 feet at MHW and the horizontal clearance is 195 feet. Draw Tenders will be present during the closure and will be monitoring radio communications. Mariners are advised to plan their transits accordingly Chart 13290 LNM 32/23 (CGD1)

LAKE CHAMPLAIN - VERMONT - NEW YORK - RIVIERE RICHELIEU TO SOUTH HERO ISLAND - Bridge

Construction – Demolition and construction work on the VT Route 2 bridge between North Hero Island and South Alburg, VT will be conducted from March 29 through October 11, 2023. During this time, the vertical clearance of the bridge will be reduced by 1.5 feet and the horizontal clearance will be reduced by 8.7 feet. Work will be conducted during daylight hours only Monday through Saturday. Two barges and attending workboats will be on scene conducting the demolition and repair work. Workboats can be contacted on VHF Channel 13 to arrange passage if needed. The on-scene superintendent for the Kubricky Construction Company is Cale Gleason at 518-378-9619. Mariners are advised to proceed at slow speed and exercise caution.

Chart 14781 LNM 32/23 (CGD1)

MAINE - NEW HAMPSHIRE - MASSACHUSETTS - PORTSMOUTH TO CAPE ANNE - NEIL R. UNDERWOOD

MEMORIAL BRIDGE – Bridge Replacement: New Hampshire Department of Transportation is proposing to replace the existing movable Neil R. Underwood Bridge over Hampton River at mile 0.0 in Hampton, NH with a fixed bridge. The proposed bridge will increase the horizontal clearance from 40.0 feet to 150.0 feet. The vertical clearance of the existing bridge when closed is 18.0 feet at Mean High Water (MHW) and unlimited when open. The proposed bridge will have a vertical clearance of 48.2 feet at MHW. The attached Public Notice solicits public comment on the proposed replacement. Interested parties are requested to provide their input to the Coast Guard on the impacts of the proposal to navigation. Comments may be submitted to the office of the Commander (dpb), First Coast Guard District Bridge Branch, or by email to SMB-D1Boston-Bridges-PublicNotices@uscg.mil through **September 3**, **2023**. The Public Notice will also be posted to the Coast Guard Navigation Center website at Public Notices for Bridges | Navigation Center (uscg.gov).

Chart 13278 LNM 32/23 (CGD1)

MASSACHUSETTS— CHARLES RIVER – ELIOT BRIDGE – Bridge Inspection – Jacobs Engineering will inspect the Eliot Bridge from Monday August 28th through Wednesday August 30th, 2023. Work hours are 8:00 a.m. to 5:00 p.m. An Aqualift work barge and lift will conduct the inspection. The equipment will be in the navigable channel during the inspection and will move on demand for vessel traffic if requested. For more information contact Anthony Richardson at (978) 886-1164. On scene equipment may be contacted via VHF-FM Ch 13/16. Mariners are advised to plan accordingly and use caution when transiting the area. LNM 32/23 (CGD1)

MASSACHUSETTS – BOSTON INNER HARBOR – LOWER CHARLES RIVER – <u>Bridge Construction</u> - Demolition and construction are ongoing at the North Washington Street Bridge through the **Summer of 2023**. Work hours are 6 a.m. to 9 p.m. Vessels may transit through the work site in the open channel. Multiple barges, cranes and other equipment are on-scene. Work boats and push boats can be contacted on VHF Channel 13 to arrange passage if needed. If access to the commercial lock is required and work barges are in the channel, 24 hour notice to J.F. White is required to clear access to the commercial lock. The on-scene foreman for the J.F. White Contracting Company is Patrick Wilson at 617-680-7537. Mariners are advised to proceed at slow speed and exercise caution.

Chart 13272 LNM 32/23 (CGD1)

MASSACHUSETTS – BOSTON INNER HARBOR – MYSTIC RIVER – Bridge Repairs – Repairs will be conducted at the Tobin Bridge, mile 0.1, across the Mystic River between Boston and Chelsea through December, 2023. Working hours are from 0600 to 1500 and from 1900 to 0400, Monday through Friday. Work will be conducted outside of the 600 foot navigation channel with the exception of Under Bridge Inspection Units which will reduce the vertical clearance over the 600 foot navigation channel by approximately 10 feet for two to three weeks at the beginning of the project and for two to three weeks at the end of the project. Coast Guard Sector Boston will coordinate with the pilots and SPS New England so the Under Bridge Inspection Units are not operating over the navigation channel during the passage of deep draft vessels. Temporary scaffolding and work platforms will at times be installed around the bridge piers and lighted with constant red lights. Except when barges are relocated, barges will operate outside of the 600 foot channel. The barges will be lit with constant burning white lights on all four corners. Barge operators will monitor VHF channels 13/16. Questions may be directed to Darren Saunders, Project Manager for SPS New England at 508-982-4652; Patrick Blais, Project Superintendent for SPS New England at 978-994-2741 or Tim Chase, Coast Guard Sector Boston at 617-447-1620. Mariners should use caution while transiting the area Chart 13272 LNM 32/23 (CGD1)

MASSACHUSETTS - SAUGUS AND LYNN HARBORS - GENERAL EDWARDS DRAWBRIDGE - Bridge Closure -

The General Edwards Drawbridge over the Saugus River between Revere and Lynn is closed to vessel traffic due to structural repairs. Vessels able to pass under the bridge in the closed position may do so. Questions may be directed to Christopher Leahy or Elias Demissie, MassDOT Highway Division at 617-892-3643 or 781-570-6051. Mariners are urged to transit with caution. Chart 13275 LNM 32/23 (CGD1)

MASSACHUSETTS- SALEM AND LYNN HARBORS- ROUTE 1A - ESSEX HIGHWAY BRIDGE - <u>Bridge Inspection</u> - From August 7, 2023 to **September 30, 2023**, National Grid will install conduit beneath the Essex Highway Bridge which carries Route 1A between Salem and Beverly, Massachusetts. Work hours are 9 a.m. to 7 p.m. Monday through Saturday. The work will be conducted from the roadway with a snooper truck. A harbormaster boat will be on-scene to assist with communications. Mariners should contact the harbormaster boat on VHF Channel 13/16 if the mariners believe the truck should be moved to allow safe passage. Questions may be addressed to Dan Flint, MassDOT at 857-368-4116. Mariners are advised to exercise caution when transiting the area.

Chart 13275 LNM 32/23 (CGD1)

MASSACHUSETTS – SALEM, MARBLEHEAD AND BEVERLY HARBORS – Bridge Construction - MassDOT is conducting geotechnical borings to advance the design of the replacement Hall Whitaker (Bridge Street) Bridge (mile 0.6) over the Bass River in Beverly, MA. Test borings will be conducted from August 16 to September 8, 2023. Mariners may incur a delay of up to 60 hours after making a request for an opening to allow the drilling barge to move out of the channel. Requests for openings may be made by calling the MassDOT contracted Bridge Tender at 978-922-7042. The bridge will open on Saturdays, Sundays and Labor Day with 24 hours advance notice. When the barge is in the channel and the bridge is capable of opening, the horizontal width of the channel will be reduced to approximately 35 feet. Vessels that can pass under the bridge in the closed to navigation position may do at all times. When the drilling barge is in the channel it will monitor VHF Channels 13/16. The New England Boring Contractors point of contact is Steven Garside at 603-437-1610. Mariners are advised to plan accordingly and exercise caution. Chart 13276 LNM 32/23 (CGD1)

CONNECTICUT – NORTH SHORE OF LONG ISLAND SOUND STRATFORD TO SHERWOOD POINT – YELLOW MILL POND– Bridge Inspections – From July 31, 2023 to September 15, 2023 between 9:00 a.m. to 3:00 p.m., inspections will be performed at the I-95 across Yellow Mill Pond at mile 0.4, in Bridgeport, Connecticut. Contractor will be utilizing an aluminum dive boat and dive team will be performing diving inspection and a 60' under bridge inspection unit (UBIU). Mariners requiring full vertical clearance can contact the contractor via marine radio VHF-FM Ch 13/16 or call William Kristoff, Project manager at 860-471-0606 or 860-257-2409. Mariners are advised to exercise caution and reduce wake when transiting the area. Charts 12369 LNM 23/23 (CGD1)

CONNECTICUT – NORTH SHORE OF LONG ISLAND SOUND STRATFORD TO SHERWOOD POINT – YELLOW MILL POND– Bridge Inspections – From July 31, 2023 to September 15, 2023 between 9:00 a.m. to 3:00 p.m., inspections will be performed at the US Route 130 across Yellow Mill Pond at mile 0.3, in Bridgeport, Connecticut. Contractor will be utilizing an aluminum dive boat and dive team will be performing diving inspection and a 60' under bridge inspection unit (UBIU). Mariners requiring full vertical clearance can contact the contractor via marine radio VHF-FM Ch 13/16 or call William Kristoff, Project manager at 860-471-0606 or 860-257-2409. Mariners are advised to exercise caution and reduce wake when transiting the area. Charts 12369 LNM 23/23 (CGD1)

CONNECTICUT – NEW LONDON HARBOR - <u>Bridge Repairs</u> – From April 1, 2022 to <u>June 25, 2025</u>, between 7 a.m. and 5:30 p.m., the Connecticut Department of Transportation will conduct repairs on the Gold Star I-95 Northbound Bridge over the Thames River, mile 3.1. Work will be performed from hanging platforms on the bridge structure. The platforms will extend over the river approximately 420 feet from the shoreline on the New London side and 290 feet from the shoreline on the Groton side and will not be over federal channel. The reduction in vertical clearance caused by the platforms will not exceed 3 feet below the current bridge vertical clearances of 135 feet (MHW). A safety boat will be in the water and will monitor VHF Channel 16 when work is performed over the water. Questions may be addressed to Scott Thompson, Project Manager Aetna Bridge Company, at 401-663-6052 or Keith Schoppe, CT DOT, at 860-213-2360.

Chart 13213 LNM 32/23 (CGD1)

CONNECTICUT – NEW LONDON HARBOR – <u>Bridge Inspections</u> – From July 17, 2023 to December 29, 2023 between 9:00 a.m. to 3:00 p.m., inspections will be performed at the Gold Star I-95 Northbound Bridge over the Thames River, mile 3.1. Contractor will be utilizing an aluminum dive boat and dive team will be performing diving inspection and a 60' under bridge inspection unit (UBIU). Mariners requiring full vertical clearance can contact the contractor via marine radio VHF-FM Ch 13/16 or call William Kristoff, Project manager at 860-471-0606 or 860-257-2409. Mariners are advised to exercise caution and reduce wake when transiting the area.

Charts 13213 LNM 32/23 (CGD1)

CONNECTICUT - CONNECTICUT RIVER DEEP RIVER TO BODKIN ROCK - CONNECTICUT RIVER - Notice of

<u>Temporary Deviation</u> - The Coast Guard has issued a temporary deviation from the regulation governing the operation of the East Haddam Route 82 Bridge across the Connecticut River at mile 16.8. The deviation is needed to minimize further structural and mechanical damage under permanent repairs that are scheduled to be performed in November 2023. Under this temporary deviation, the Route 82 Bridge will open manually under the following conditions from July 17, 2023 through **October 31, 2023:**

- Monday through Thursday at 10 am, 1 pm, and 4 pm.
- Friday though Sunday at 10 am, 1pm, 4pm, and 6pm

Vessels able to pass under the bridge in the closed position will be allowed to do so. Mariners are advised to exercise caution when transiting the area.

Chart 12377 LNM 32/23 (CGD1)

CONNECTICUT – NEW HAVEN HARBOR – QUINNIPIAC RIVER- Emergency Bridge Closure — The Grand Ave Bridge over Quinnipiac River at mile 1.3, is experiencing mechanical failure. Bridge repairs are expected to take approximately 3 to 4 months to complete. The City of New Haven will provide 2 openings daily, 8 am and 3 pm. Vessels that can pass under the bridge without an opening may do so. Mariners with any questions or concerns may contact Zach Shapiro, P.E., S.E. at 203-589-2262. Mariners are advised to exercise caution when transiting the area. Charts 12371 LNM 32/23 (CGD1)

CONNECTICUT – NEW HAVEN HARBOR – QUINNIPIAC RIVER – <u>Bridge Inspections</u> – From August 9, 2023 to **January 31, 2024** between 8:00 a.m. to 5:00p.m., a barge with 2 manlift and UBIU will be utilized to inspect the Pearl Harbor Bridge (I-95) across Quinnipiac River at mile 0.1, in New Haven, Connecticut. This bridge inspection will not affect the navigational channel. Mariners with any questions may contact the contractor via marine radio VHF-FM Ch 13/16 or call Dan Colavecchio (860) 214-5694. Mariners are advised to exercise caution and reduce wake when transiting the area. Charts 12371 LNM 32/23 (CGD1)

CONNECTICUT – NEW HAVEN HARBOR – QUINNIPIAC RIVER– <u>Bridge Inspections</u> – From August 14, 2023 to **August 16, 2023** between 8:30 a.m. to 4:00p.m., a raft and scaffolding will be utilized to inspect the Grand Ave Bridge across Quinnipiac River at mile 1.3, in New Haven, Connecticut. This bridge inspection will not affect the navigational channel. Mariners with any questions may contact the contractor via marine radio VHF-FM Ch 13/16 or call Ed Greener (908) 279-4612. Mariners are advised to exercise caution and reduce wake when transiting the area. Charts 12371 LNM 32/23 (CGD1)

CONNECTICUT – NORTH SHORE OF LONG ISLAND SOUND - HOUSATONIC RIVER AND MILFORD HARBOR – HOUSATONIC RIVER – Temporary Deviation — Construction to the Washington Ave (Route 1) Bridge over Housantonic River at mile 3.5 will commence on January 4, 2022. Hours of operation are from Sunday to Saturday between 12:01 a.m. and 10 p.m. A barge and an underbridge inspection unit will be operated under one closed draw span. A minimum of 62.5 feet navigation channel will be free of obstruction at all times. A floating causeway will be installed from the vicinity of the west abutment to pier 3 (outside the navigation channel). This access will be in place for the majority of the project scope providing access to pier 3 and a docking point for the safety and work boats and platforms. This floating causeway will be secured using heavy dock lines and land anchors as needed fixed to the existing piers. Hinged ramps will be utilized to transition from the causeway to land and the pier. From August 1, 2023 to December 31, 2023 the draw shall operate on single leaf operations. Mariners requiring full horizontal clearance can contact the contractor via marine radio VHF-FM Ch 13/16 or call DOT Resident Engineer Stacey Epps (203) 913-4489. This project is to be completed by December 31, 2023. Mariners are advised to exercise caution and reduce wake when transiting the area. Chart 12370 LNM 32/23 (CGD1)

CONNECTICUT – NORTH SHORE OF LONG ISLAND SOUND - HOUSATONIC RIVER AND MILFORD HARBOR – HOUSATONIC RIVER – Bridge Rehabilitation – Beginning April 1, 2021 until **December 2023** Connecticut Department of Transportation will be performing bridge rehabilitation work at the Bridge Street Bridge across Housatonic River at mile point 13.8. Any questions regarding construction can contact Ms. Heather Falzano at (203) 389-3126. Mariners are advised to exercise caution when transiting the area.

Chart 12370 LNM 32/23 (CGD1)

CONNECTICUT – NORTH SHORE OF LONG ISLAND SOUND SHERWOOD POINT TO STAMFORD HARBOR-NORWALK RIVER - General Inspections — Connecticut Department of Transportation will begin preliminary work for the new Norwalk Bridge construction. Beginning June 1, 2023 to March 1, 2026, a safety vessel and a combination of twelve (12) 10' x 20' and 10' x 40' modular flexi barges will be arranged to create a larger 40' x 80' barge. The barge will have a Linkbelt 228 crane onboard and will be used for numerous construction activities and it's position will change daily at the Walk Bridge over the Norwalk River at mile 0.1. Construction equipment will be in one side (east or west) channel at a time leaving the remaining side available for mariners to transit. Mariners are advised to exercise caution and reduce wake when transiting the area. Mariners with questions or concerns can contact the contractor via marine radio VHF-FM Ch 13/16 or call Megan Tower at (860) 560-6629 or Jason Rourke (860) 250-1020.

Chart 12368 LNM 32/23 (CGD1)

CONNECTICUT – NORTH SHORE OF LONG ISLAND SOUND – GREENWICH POINT TO NEW ROCHELLE – SAUGATUCK RIVER - Inspection – From May 18, 2023 to August 11, 2023 between 9:00 a.m. and 3:00 p.m., a safety boat performing general bridge inspections will be operating at the Metro-North Saga Railroad Bridge across Saugatuck River at mile 1.1, in Westport, CT. Mariners requiring full horizontal clearance can contact the contractor via marine radio VHF-FM Ch. 13/16 or call Mike Elza (TSC)/813-205-9095. Mariners are advised to exercise caution and reduce wake when transiting the area. Chart 12367 LNM 32/23 (CGD1)

CONNECTICUT – NORTH SHORE OF LONG ISLAND SOUND – GREENWICH POINT TO NEW ROCHELLE – PEQUONNOCK RIVER - Inspection – From May 18, 2023 to August 11, 2023 between 9:00 a.m. and 3:00 p.m., a safety boat performing general bridge inspections will be operating at the Peck Railroad Bridge across Pequonnock River at mile 0.3, in Bridgeport, CT. Mariners requiring full horizontal clearance can contact the contractor via marine radio VHF-FM Ch. 13/16 or call Mike Elza (TSC)/ 813-205-9095. Mariners are advised to exercise caution and reduce wake when transiting the area. Chart 12367 LNM 32/23 (CGD1)

CONNECTICUT – NORTH SHORE OF LONG ISLAND SOUND SHERWOOD POINT TO STAMFORD HARBOR – NORWALK RIVER – Inspection – From May 18, 2023 to August 11, 2023 between 9:00 a.m. and 3:00 p.m., a safety boat performing general bridge inspections will be operating at the Walk Railroad Bridge over the Norwalk River at mile 0.1. Mariners contact the contractor via marine radio VHF-FM Ch 13/16 or call Mike Elza (TSC)/ 813-205-9095. . Mariners are advised to exercise caution and reduce wake when transiting the area. Charts 12368 LNM 32/23 (CGD1)

CONNECTICUT – NORTH SHORE OF LONG ISLAND SOUND – GREENWICH POINT TO NEW ROCHELLE – HOUSATONIC RIVER - Inspection – From May 18, 2023 to August 11, 2023 between 9:00 a.m. and 3:00 p.m., a safety boat performing general bridge inspections will be operating at the Devon Railroad Bridge across Housatonic River at mile 3.9, in Stratford, CT. Mariners requiring full horizontal clearance can contact the contractor via marine radio VHF-FM Ch. 13/16 or call Mike Elza (TSC)/ 813-205-9095. Mariners are advised to exercise caution and reduce wake when transiting the area. Chart 12367 LNM 32/23 (CGD1)

CONNECTICUT – NORTH SHORE OF LONG ISLAND SOUND – GREENWICH POINT TO NEW ROCHELLE – COS COB HARBOR - Inspection – From May 18, 2023 to August 11, 2023 between 9:00 a.m. and 3:00 p.m., a safety boat performing general bridge inspections will be operating at the Metro-North New Haven Railroad Bridge over the Cos Cob Harbor at mile 0.0. Mariners requiring full horizontal clearance can contact the contractor via marine radio VHF-FM Ch. 13/16 or call Mike Elza (TSC)/813-205-9095. Mariners are advised to exercise caution and reduce wake when transiting the area. Chart 12367 LNM 32/23 (CGD1)

NEW YORK – EAST RIVER NEWTOWN CREEK – DUTCH KILLS – <u>Bridge Closure</u> – The Borden Ave Bridge, mile 1.2, is closed due to vandalism. Vessels able to pass under the bridge in the closed position may do so. Mariners with questions may contact Keith Burrows at (212) 839-3741, NYCDOT Director of Bridge & Tunnel Operations. Mariners are advised to plan their transits accordingly.

Chart 12338 LNM 32/23 (CGD1)

NEW YORK – EAST RIVER NEWTOWN CREEK – DUTCH KILLS - <u>Bridge repairs</u> -The Coast Guard has issued a temporary deviation from the regulation governing the operation of the Borden Ave Bridge across Dutch Kills at mile point 1.2. During this deviation New York City Department of Transportation, will install a work platform that will reduce the vertical clearance to 4 feet. While the work platform is in place the bridge may not open to marine traffic. The deviation is needed to perform bridge repairs. Under this temporary deviation, the Borden Ave Bridge may stay in the closed position from April 17, 2023 through **October 15, 2023.** For any questions or concerns mariner may contact Khalil Rouchdy at (914) 206-9996. Mariners are advised to exercise caution and reduce wake when transiting the area. Chart 12338 LNM 32/23 (CGD1)

NEW YORK – NORTH SHORE OF LONG ISLAND SOUND GREENWICH POINT TO NEW ROCHELLE – MILL NECK CREEK – <u>Temporary Deviation</u> – The Nassau County Department of Public Works is performing bridge rehabilitation at the Bayville Highway Bridge at mile 0.1, across Mill Neck Creek. During this work the bridge will have a reduced vertical clearance and only open one leaf for transits. Single leaf operations are as follows:

- North Leaf CLOSED: June 06, 2023 through September 1, 2023.
- South Leaf CLOSED: September 01, 2023 through **December 31, 2023.**

Mariners with any questions or concerns can contact Nassau County Department of Public Works Project Manager Juan Medina at (516) 571-6818. Mariners are advised to exercise caution and reduce wake when transiting the area. Chart 12367 LNM 32/23 (CGD1)

NEW YORK - EAST RIVER - NEWTOWN CREEK - DUTCH KILLS- Notice of Temporary Deviation/ Bridge repairs- The

Coast Guard has issued a temporary deviation from the regulation governing the operation of the Hunters Point Ave Bridge across Dutch Kills at mile point 1.4. During this deviation New York City Department of Transportation, will install a work platform that will reduce the vertical clearance to 4 feet. While the work platform is in place the bridge may not open to marine traffic. Under this temporary deviation, the Hunters Point Bridge may stay in the closed position from August 1, 2023 through **December 15, 2023.** For any questions or concerns mariner may contact Khalil Rouchdy at (914) 206-9996. Mariners are advised to exercise caution and reduce wake when transiting the area.

Chart 12338 LNM 32/23 (CGD1)

NEW YORK – LONG ISLAND SOUND – HEMPSTEAD HARBOR TO TALLMAN ISLAND – WESTCHESTER CREEK –

<u>Bridge Replacement</u> – New York City Department of Transportation will be performing work on the fenders at Unionport Bridge across Westchester Creek at mile 1.7. Working hours are from 7 a.m. to 3 p.m. From September 1, 2022 to February 13, 2023 to the south span will be erected. From February 13, 2023 to **December 30, 2023** the north span will be erected. During this time the vertical clearance will be reduced by 14 feet. A minimum of 10ft horizontal clearance will be maintained at all times. Mariners requiring full horizontal clearance can contact Abdi Hedayati at (347) 885-8613 or Rocco Cerami (973) 715-7820 or via marine radio VHF CH 13/16 with one hour advance notice during working hours and six hour advance notice after work hours. Mariners are advised to exercise caution and reduce wake when transiting the area.

Chart 12366 LNM 32/23 (CGD1)

NEW YORK – LONG ISLAND SOUND AND EAST RIVER - HEMPSTEAD HARBOR TO TALLMAN ISLAND - HUTCHINSON RIVER – Bridge Repairs – From July 1, 2023 through August 31, 2023. New York City Department of

Transportation will be performing flag repairs at the Pelham Bay Parkway Bridge across Hutchinson River at mile 0.4. Mariners with any questions may contact Mohsin Rizvi at (212) 839-3946. Mariners are advised to exercise caution and reduce wake when transiting the area.

Chart 12366 LNM 32/23 (CGD1)

NEW YORK - LONG ISLAND SOUND AND EAST RIVER - HEMPSTEAD HARBOR TO TALLMAN ISLAND -

HUTCHINSON RIVER – Temporary Deviation – The Coast Guard has issued a temporary deviation from the regulation governing the operation of the Amtrak Pelham Bay Railroad Bridge at mile point 0.5. Under this temporary deviation, the Amtrak Pelham Bay Railroad Bridge beginning 6 am April 20, 2023 until 10 pm September 3, 2023, may open upon request if at least a 12-hour advance notice is provided prior to the opening. This temporary deviation will be in affect each day from 7:30 am to 7:30 pm. From 7:31 pm to 7:29 am the bridge will operate under normal operating regulation. Mariners with any questions may contact Juan Salinas at 267-608-8262. Mariners requiring an opening can call the dispatch at (212) 630-7424. Mariners are advised to exercise caution and reduce wake when transiting the area.

Chart 12366 LNM 32/23 (CGD1)

NEW YORK - LONG ISLAND SOUND AND EAST RIVER - HEMPSTEAD HARBOR TO TALLMAN ISLAND -

HUTCHINSON RIVER – <u>Bridge Repairs</u> – From April 6, 2023 through **September 30, 2023.** New York City Department of Transportation will be performing repairs at the Pelham Bay Parkway Bridge across Hutchinson River at mile 0.4. Repairs will be performed from 11pm to 1 pm. Mariners with any questions may contact Mohsin Rizvi at (212) 839-3946. Mariners are advised to exercise caution and reduce wake when transiting the area.

Chart 12366 LNM 32/23 (CGD1)

NEW YORK - LONG ISLAND SOUND AND EAST RIVER - HEMPSTEAD HARBOR TO TALLMAN ISLAND -

HUTCHINSON RIVER – <u>Bridge Repairs</u> – From 11:00 p.m. April 6, 2023 through 5:00 a.m. **September 30, 2023**. New York City Department of Transportation will be performing repairs at the Hutchinson River Parkway Bridge across Hutchinson River at mile 0.9. Mariners with any questions may contact Mohsin Rizvi at (212) 839-3946. Mariners are advised to exercise caution and reduce wake when transiting the area.

Chart 12366 LNM 32/23 (CGD1)

NEW YORK - LONG ISLAND - SHINNECOCK BAY TO FIRE ISLAND LIGHT - QUOGUE CANAL - Emergency Bridge

<u>Deviation</u> – The Post Lane Bridge across Quogue Canal at mile 1.1, is experiencing mechanical failure. Bridge repairs are expected to be completed the week of **September 4, 2023**, until repairs are complete the bridge will be operating under single leaf openings. Vessels that can pass under the bridge without an opening may do so as well. Mariners with any questions or concerns may contact Kyle Swaringen, P.E. at 631-852-4010. Mariners are advised to exercise caution when transiting the area. Charts 12353 LNM 32/23 (CGD1)

NEW YORK – SHINNECOCK BAY TO EAST ROCKAWAY INLET- REYNOLDS CHANNEL – <u>Bridge Repairs</u> - From July 5, 2023 to **September 1, 2024**, the New York State Department of Transportation will conduct pile repairs at the Loop Parkway Bridge across Swift Creek, mile 11.9. Work will be performed from barges that will be moving from span to span. This work will NOT be in the navigable channel. Questions may be addressed to Chris Gardella, Project Manager of Breakwater Marine LLC, at (516) 252-2545. Mariners are advised to exercise caution when transiting the area. Chart 12352 LNM 32/23 (CGD1)

NEW YORK – SHINNECOCK BAY TO EAST ROCKAWAY INLET – SHINNECOCK BAY – <u>Bridge Inspections</u> – From July 24, 2023 to **September 25, 2023** between 8 a.m. and 4 p.m., an under bridge inspection unit will be operating at the Sunrise Highway Bridge over Shinnecock Bay at mile point 0.6. Mariners requiring full vertical clearance can contact the contractor via marine radio VHF-FM Ch 13/16 or call Steve Bertos at (631) 891-9721 or Pak So (347) 860-3214. Mariners are advised to exercise caution and reduce wake when transiting the area. Chart 12352 LNM 32/23 (CGD1)

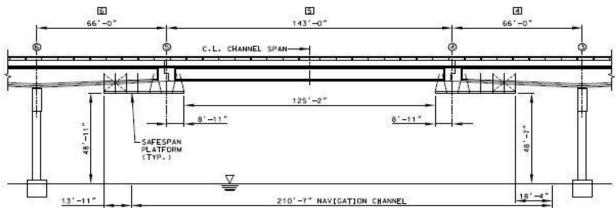
NEW YORK – HUDSON AND EAST RIVERS – GOVERNORS ISLAND TO 67TH STREET – GOWANUS CANAL - <u>Bridge Inspections</u> – From July 31, 2023 to **August 4, 2023** during work hours from 8:30 a.m. to 6:30 p.m., a barge and manlift will be performing bridge inspections at the Hamilton Ave Bridge across Gowanus Canal at mile 1.2. Mariners requiring full vertical and horizontal clearance can contact the contractor via marine radio VHF-FM Ch 13/16 or call Joseph Piccolo (718) 482-4723. Mariners are advised to exercise caution and reduce wake when transiting the area. Chart 12352 LNM 32/23 (CGD1)

NEW YORK – JAMAICA BAY AND ROCKAWAY INLET – FRESH CREEK - <u>Bridge Inspections</u> – From July 31, 2023 to August 4, 2023 during work hours from 8:30 a.m. to 6:30 p.m., a barge and manlift will be performing bridge inspections at the Shore Parkway across Hendrix Creek at mile 0.1. Mariners requiring full vertical and horizontal clearance can contact the contractor via marine radio VHF-FM Ch 13/16 or call Joseph Piccolo (718) 482-4723. Mariners are advised to exercise caution and reduce wake when transiting the area.

Chart 12352 LNM 32/23 (CGD1)

NEW YORK – JAMAICA BAY AND ROCKAWAY INLET- JAMAICA BAY - Notice of Temporary Deviation - The Coast Guard has issued a temporary deviation from the regulation governing the operation of the Marine Parkway Bridge across Jamaica Bay at mile 3.0 to accommodate steel painting. Under this temporary deviation, the Marine Parkway Bridge may reduce the vertical clearance in the open position from 152 feet to 100 feet MHW beginning May 29, 2023 through November 24, 2023. Questions may be directed to the Derek Guenther at (201) 931-8207. Chart 12350 LNM 32/23 (CGD1)

NEW YORK – JAMAICA BAY AND ROCKAWAY INLET –JAMAICA BAY – <u>Structural Repairs</u> – From April 6, 2023 to November 30, 2024, MTA will install a temporary work platform to perform steel repairs at the Cross Bay Bridge over Jamaica Bay at mile 6.0. The current navigational channel is 210 feet horizontal and 50 feet vertical. This work platform will temporarily change the navigational channel. In the center of the navigational channel 125 feet of horizontal clearance will have full 50 feet vertical clearance while the remaining channel will be reduced to 48 feet, please refer to the diagram below. Beginning July 31, 2023 to **December 29, 2023**, barges will be placed in the waterway during working hours to install the work platform under the Cross Bay Blvd Bridge.



Any questions or comments can be addressed to John Montemarano at (732) 861-8906. Mariners are advised to exercise caution when transiting the area.

Chart 12350 LNM 32/23 (CGD1)

NEW YORK - HUDSON RIVER TO WAPPPINGER CREEK - HUDSON RIVER - RONDOUT CREEK - Bridge

Rehabilitation – Construction to the Wurts St. Bridge (Old 9W Bridge) Bridge across Rondout Creek at mile 1.3 is in progress. Temporary safe span platforms will be installed under the low steel across the entire span which will reduce vertical clearance by approximately 3 feet. Hot work will be performed at this location. For construction related questions, please contact Jordan Strack at 845-264-5716. This project is to be completed by **October 30, 2023**. Mariners are advised to exercise caution when transiting the area. Chart 12347 LNM 32/23 (CGD1)

NEW YORK – HUDSON RIVER TO WAPPPINGER CREEK – HUDSON RIVER – Bridge Steel Repairs – Repairs to the Kingston-Rhincliff Bridge across Hudson River at mile 94.3 will commence on June 12, 2023. All work is limited to bearing repairs on the west approach piers. These structures are on land and, no work or equipment in the waterway. For all construction related questions, please contact William Bruno at 518-378-1349 or Ronald Fernett at 518-488-1375. Winter shutdown from November 18, 2023 to March 17, 2024. This project is to be completed by **June 14, 2024.** Chart 12347 LNM 32/23 (CGD1)

NEW YORK – **HUDSON RIVER TO WAPPPINGER CREEK** – **HUDSON RIVER** – **Bridge Steel Repairs** – Repairs to the Walkway over The Hudson (WOTH) Bridge across Hudson River at mile 76.1 will commence on June 12, 2023. A localized access platform will be installed the bottom chord near Pier 3 and will not reduce vertical clearance by more than 3ft-6in. For all construction related questions, please contact William Bruno at 518-378-1349 or Ronald Fernett at 518-488-1375. Winter shutdown from November 18, 2023 to March 17, 2024. This project is to be completed by **June 14, 2024.** Mariners are advised to exercise caution when transiting the area.

Chart 12347 LNM 32/23 (CGD1)

NEW YORK – HUDSON RIVER TO WAPPPINGER CREEK – HUDSON RIVER – <u>Bridge Steel Repairs</u> – Repairs to the Mid-Hudson Bridge across Hudson River at mile 75.6 will commence on June 12, 2023. A bridge traveler will be operated under the Mid-Hudson Bridge to perform steel repairs. Mariners requiring full vertical clearance can contact the contractor via marine radio VHF-FM CH 13/16 or call William Bruno at 518-378-1349 or Ronald Fernett at 518-488-1375. Winter shutdown from November 18, 2023 to March 17, 2024. This project is to be completed by **June 14, 2024.** Mariners are advised to exercise caution when transiting the area.

Chart 12347 LNM 32/23 (CGD1)

NEW YORK – HUDSON RIVER TO WAPPPINGER CREEK – HUDSON RIVER – <u>Bridge Pier Repairs</u> – Repairs to the Mid-Hudson Bridge, mile 75.6 and Poughkeepsie Walkway Bridge, mile 76.1 over Hudson River will commence on May 29, 2023. A 30ft by 90ft work barge, 32ft aluminum work boat and 26ft steel work boat will be operating IVO the bridge piers. Mariners requiring full horizontal clearance can contact Mike Antinore at 856-649-6260 or via marine radio VHF-FM CH 13/16. This project is to be completed by **November 17, 2023**. Mariners are advised to exercise caution when transiting the area. Chart 12347 LNM 32/23 (CGD1)

NEW YORK – NEW YORK TO WAPPINGER CREEK - HUDSON RIVER – Main Cable Rehabilitation and Sidewalk Modification — Construction to the main cable rehabilitation and sidewalk modification at the George Washington Bridge across the Hudson River at mile 11.0 is in progress. There will not be any obstruction in the Channel. Welding (hot work) may be performed during working hours. The resident engineer or contractor will be equipped with a VHF-FM marine radio and will be monitoring Channel 13/16 during hours of operation. Mariners can contact Marc Helman at 212-435-6112 for construction details. This project is to be completed by **February 15, 2026**. Mariners are advised to exercise extreme caution when transiting the area. Chart 12343 LNM 32/23 (CGD1)

NEW YORK – NEW YORK TO WAPPINGER CREEK - HUDSON RIVER – Lower Level Structural Steel Priority Repairs – Construction to the the George Washington Bridge across the Hudson River at mile 11.0 will commence on June 1, 2022. Five localized temporary work platforms will be installed under the bridge and will not reduce vertical clearance in the navigation channel more than 3'-9". Welding (hot work) may be performed during working hours. The resident engineer or contractor will be equipped with a VHF-FM marine radio and will be monitoring Channel 13/16 during hours of operation. Mariners can contact Marc Helman at 212-435-6112 for construction details. This project is to be completed by **December 31, 2024**. Mariners are advised to exercise extreme caution when transiting the area. Chart 12343 LNM 32/23 (CGD1)

NEW YORK – NEW YORK TO WAPPINGER CREEK - HUDSON RIVER – Biennial Inspection – Inspection to the the George Washington Bridge across the Hudson River at mile 11.0 will commence on June 28, 2023. During daylight hours, a bridge traveler will be operated under the George Washington Bridge to perform biennial bridge inspection. Mariners requiring full vertical clearance can contact the contractor via marine radio VHF-FM Ch. 13/16 or call 862-345-4670. The traveler platform will be moved out of the navigable channel after work hours or when not in use.

From July 10, 2023 to July 28, 2023 between 6 A.M. to 4 P.M., a 250ft Parker/25ft Sea Wolf Cabin will be operating IVO NJ Tower Base to perform diving inspection. After work hours, the boat will be moored outside the navigational channel. Mariners requiring full horizontal clearance can contact the contractor via marine radio VHF-FM Ch 13/16 or 201-803-7371/845-629-3760. This project is to be completed by **August 30, 2023.** Mariners are advised to exercise extreme caution when transiting the area. Chart 12343 LNM 32/23 (CGD1)

NEW YORK - EAST RIVER TALLMAN ISLAND TO QUEENSBORO BRIDGE - FLUSHING CREEK -Bridge

<u>Maintenance</u> – Starting July 5, 2023 until **December 31, 2024**, NYCDOT will be performing bridge maintenance at the Northern Blvd Bridge across Flushing Creek at mile 0.4. During this work the bridge owner will install a work platform that will reduce the navigational channel 4 feet leaving the remaining vertical clearance at 32 feet MHW. Mariners with questions or concerns may contact David M. Hatherill at (330) 536-2133. Mariners are advised to exercise caution when transiting the area. Charts 12339 LNM 32/23 (CGD1)

NEW YORK – LONG ISLAND SOUND AND EAST RIVER – HEMPSTEAD HARBOR TO TALLMAN ISLAND – EAST RIVER – Misc. Structural Repairs – Construction to the Throgs Neck Bridge across East River at mile 15.8 will commence on June 1, 2023. Contractor will be operating UBIU, Stripping Buggy, Two-Point Scaffold (for access to Piers), and push-boat outside the main navigation channel. Any questions regarding construction can contact Brain Patak via marine radio VHF-FM Ch. 13/16 or 917-806-5874. This project is to be completed by **July 22, 2024.** Mariners are advised to exercise caution when transiting the area. Chart 12366 LNM 32/23 (CGD1)

NEW YORK – LONG ISLAND SOUND AND EAST RIVER – HEMPSTEAD HARBOR TO TALLMAN ISLAND – EAST RIVER – Deck Replacement – Construction to the Throgs Neck Bridge across East River at mile 15.8 is in progress. Temporary work platform will be installed under the main span over navigation channel. The temporary work platform will reduce the vertical clearance by 4ft 6in max. (Including deflection) from the low steel of the bridge. Hot work operations will be performed at various locations. A barge and safety boat will be operating IVO the bridge. Any questions regarding construction can contact Jeff Brugge via marine radio VHF-FM Ch. 13/16 or 516-445-3495. This project is to be completed by December 31, 2023. Mariners are advised to exercise caution when transiting the area.

Chart 12366 LNM 32/23 (CGD1)

NEW YORK – LONG ISLAND SOUND AND EAST RIVER – HEMPSTEAD HARBOR TO TALLMAN ISLAND – EAST RIVER – Rehabilitation Approach Spans – Construction to the Throgs Neck Bridge across East River at mile 15.8 is in progress. Temporary work platform will be installed under the Bronx and Queens approach spans. The temporary work platform will reduce the vertical clearance by 3ft max. (Including deflection) from the low steel of the bridge. Any questions regarding construction can contact Herbert Negron via marine radio VHF-FM Ch. 13/16 or 718-904-4364. This project is to be completed by **September 30**, **2024.** Mariners are advised to exercise caution when transiting the area. Chart 12366 LNM 32/23 (CGD1)

NEW YORK – LONG ISLAND SOUND AND EAST RIVER – HEMPSTEAD HARBOR TO TALLMAN ISLAND – EAST RIVER – Misc. Bridge Repairs and Painting – Repairs to the Bronx Whitestone Bridge over East River at mile 13.8 is in progress. Hours of operation are from 7 a.m. to 3 p.m. and from 11 p.m. to 5 a.m. A 40ft temporary work platform and traveler will be operating under the main span and will reduce vertical clearance by approximately 5ft. A safety boat will be operating IVO the bridge. Mariners requiring full vertical clearance can contact the contractor via marine radio VHF-FM Ch. 13/16 or call Resident Engineer Robert Leo at 646-201-2451 with one hour in advance notice. This project is to be completed by September 30, 2024. Mariners are advised to exercise caution when transiting the area. Chart 12366 LNM 32/23 (CGD1)

NEW YORK – LONG ISLAND SOUND AND EAST RIVER – HEMPSTEAD HARBOR TO TALLMAN ISLAND – EAST RIVER – Misc. Structural Repairs — Repairs and painting to the Bronx Whitestone Bridge over East River at mile 13.8 will commence on June 26, 2023. Hours of operation are from 5 a.m. to 3 p.m. A 290ft by 50ft, 55ft by 22ft and 120ft by 25ft barges will be operating at the Queens Tower. Any questions regarding to the barges please contact Resident Engineer Robert Leo at 646-201-2451. This project is to be completed by **December 31, 2023**. Mariners are advised to exercise caution when transiting the area. Chart 12366 LNM 32/23 (CGD1)

NEW YORK – LONG ISLAND SOUND AND EAST RIVER – HEMPSTEAD HARBOR TO TALLMAN ISLAND – EAST RIVER – Bridge Preservation – From August 13, 2021 to February 26, 2024, between 7 a.m. and 3:30 p.m., a bridge traveler will be operated under the Bronx Whitestone Bridge over East River at mile 13.8 to perform maintenance inspection. Mariners requiring full vertical clearance can contact the contractor via marine radio VHF-FM Ch. 13/16 or call Resident Engineer Robert Leo at 646-201-2451. The traveler platform will be moved out of the navigable channel after work hours or when not in use. Mariners are advised to exercise caution when transiting the area.

Chart 12366 LNM 32/23 (CGD1)

NEW YORK – TALLMAN ISLAND TO QUEENSBORO BRIDGE - EAST RIVER – RIKERS ISLAND CHANNEL – <u>Bridge Fender Repairs</u> – Fender repairs to the Rikers Island Bridge across Rikers Island Channel will commence on or about May 25, 2023. Hours of operation are Monday to Friday between 6 A.M. and 3:30 P.M. One JT Cleary 120ft by 39ft crane barge and one 30ft by 90ft material barge will be operating IVO of fender system. Mariners can contact the contractor via marine radio VHF-FM Ch 13/16 or call 917-502-4546 for barge location. This project is to be completed by **December 31, 2023**. Mariners are advised to exercise caution when transiting the area. Chart 12339 LNM 32/23 (CGD1)

NEW YORK – TALLMAN ISLAND TO QUEENSBORO BRIDGE - EAST RIVER – <u>Bridge Maintenance</u> – On August 17, 2023 between 9:30 a.m. and 2 p.m., a bridge traveler will be operated under the Queensboro Bridge over East River at mile 5.5 to perform bridge maintenance. Mariners requiring full vertical clearance can contact the contractor via marine radio VHF-FM Ch. 13/16 or call 917-295-1856 or 917-471-2257. The traveler platform will be moved out of the navigable channel after work hours or when not in use. Mariners are advised to exercise caution when transiting the area. Chart 12339 LNM 32/23 (CGD1)

NEW YORK – TALLMAN ISLAND TO QUEENSBORO BRIDGE – EAST RIVER – Replacement of Upper Roadways – Construction to the Queensboro Bridge over East River at mile 5.5 is in progress. All construction activities are on top of the bridge. Hot work operations will be performed through April 27, 2024. A safety boat will be operating IVO the bridge. Any questions regarding the construction please contact Anthony Grosso at 718-685-3990 or 347-242-6442. This project is to be completed by April 27, 2024. Mariners are advised to exercise caution when transiting the area. Chart 12339 LNM 32/23 (CGD1)

NEW YORK – HUDSON AND EAST RIVERS – GOVERNORS ISLAND TO 67TH STREET - EAST RIVER – <u>Bridge</u>

<u>Maintenance</u> – On August 16, 2023 between 9:30 a.m. and 2 p.m., a bridge traveler will be operated under the Williamsburg Bridge over East River at mile 2.3 to perform bridge maintenance. Mariners requiring full vertical clearance can contact the contractor via marine radio VHF-FM Ch. 13/16 or call 917-295-1856 or 917-471-2257. The traveler platform will be moved out of the navigable channel after work hours or when not in use. Mariners are advised to exercise caution when transiting the area. Chart 12335 LNM 32/23 (CGD1)

NEW YORK – HUDSON AND EAST RIVERS – GOVERNORS ISLAND TO 67TH STREET - EAST RIVER – <u>Biennial</u> <u>Bridge Inspection</u> – From July 5, 2023 to **November 30, 2023,** during daylight hours., a bridge traveler will be operated under the Williamsburg Bridge over East River at mile 2.3 to perform bridge inspection. Mariners requiring full vertical clearance can contact the contractor via marine radio VHF-FM Ch. 13/16 or call 347-865-3180 or 646-773-3352. The traveler platform will be moved out of the navigable channel after work hours or when not in use. Mariners are advised to exercise caution when transiting the area. Chart 12335 LNM 32/23 (CGD1)

NEW YORK – HUDSON AND EAST RIVERS – GOVERNORS ISLAND TO 67TH STREET - EAST RIVER – <u>Biennial</u> <u>Bridge Inspection</u> – From August 7, 2023 to <u>September 29, 2023</u>, between 8 a.m. and 4 p.m., a bridge traveler will be operated under the Manhattan Bridge over East River at mile 1.1 to perform bridge inspection. Mariners requiring full vertical clearance can contact the contractor via marine radio VHF-FM Ch. 13/16 or call 917-887-0772. The traveler platform will be moved out of the navigable channel after work hours or when not in use. Mariners are advised to exercise caution when transiting the area. Chart 12335 LNM 32/23 (CGD1)

NEW YORK – HUDSON AND EAST RIVERS – GOVERNORS ISLAND TO 67TH STREET - EAST RIVER – <u>Bridge</u> <u>Maintenance</u> – On August 15, 2023 between 9:30 a.m. and 2 p.m., a bridge traveler will be operated under the Manhattan Bridge over East River at mile 1.1 to perform bridge maintenance. Mariners requiring full vertical clearance can contact the contractor via marine radio VHF-FM Ch. 13/16 or call 917-295-1856 or 917-471-2257. The traveler platform will be moved out of the navigable channel after work hours or when not in use. Mariners are advised to exercise caution when transiting the area. Chart 12335 LNM 32/23 (CGD1)

NEW YORK – HUDSON AND EAST RIVERS – GOVERNORS ISLAND TO 67TH STREET – EAST RIVER – Bridge

<u>Rehabilitation</u> – Construction to the Brooklyn Bridge over East River at mile 0.8 is in progress. Hours of operations are from 6 a.m. to 4 p.m. No construction equipment will be operating in the navigation channel during rehabilitation. Mariners can contact Bill Ferdinandsen Resident Engineer at 347-242-6203 for construction status. This project is to be completed by **January 21, 2024**. Mariners are advised to exercise caution and reduce wake when transiting the area. Chart 12335 LNM 32/23 (CGD1)

NEW YORK – HUDSON AND EAST RIVERS – GOVERNORS ISLAND TO 67TH STREET - EAST RIVER – <u>Bridge</u>

<u>Maintenance</u> – On August 10, 2023 between 9:30 a.m. and 2 p.m., a bridge traveler will be operated under the Brooklyn Bridge over East River at mile 0.8 to perform bridge maintenance. Mariners requiring full vertical clearance can contact the contractor via marine radio VHF-FM Ch. 13/16 or call 917-295-1856 or 917-471-2257. The traveler platform will be moved out of the navigable channel after work hours or when not in use. Mariners are advised to exercise caution when transiting the area.

Chart 12335 LNM 32/23 (CGD1)

NEW YORK – HUDSON AND EAST RIVERS – GOVERNORS ISLAND TO 67TH STREET - EAST RIVER – <u>Biennial</u> <u>Bridge Inspection</u> – From June 5, 2023 to <u>December 31, 2023</u>, between 7 a.m. and 4 p.m., a bridge traveler will be operated under the Brooklyn Bridge over East River at mile 0.8 to perform bridge inspection. Mariners requiring full vertical clearance can contact the contractor via marine radio VHF-FM Ch. 13/16 or call 917-705-7435. The traveler platform will be moved out of the navigable channel after work hours or when not in use. Mariners are advised to exercise caution when transiting the area. Chart 12335 LNM 32/23 (CGD1)

NEW YORK – HARLEM RIVER – Temporary and Permanent Submarine Cables Installation – Installation of temporary and permanent submarine cables to the Spuyten Duyvil Bridge over Harlem River at mile 7.9 will commence on June 20, 2023. Hours of operations are from 6 a.m. to 4 p.m. There will be waterborne equipment blocking one draw of a swing bridge at a time and the other draw will be free and clear of any equipment for the passage of vessels. There's a approx. 4ft horizontal clearance reduction in the north and south channels due to temporary cable duct along the fender. These ducts will be removed once the permanent cable is installed. See the barge occupied in the channel as follows:

South Channel

 $0700\ 07/03/2023 - 1200\ 09/19/2023$

North Channel

1200 09/19/2023 - 1200 12/27/2023

Any questions regarding barge placement can contact Weeks Marine at (848) 304-2243. This project is to be completed by **March** 14, 2024. Mariners are advised to reduce wake and exercise caution when transiting the area. Chart 12342 LNM 32/23 (CGD1)

NEW YORK – **HARLEM RIVER** – **Biennial Inspection** – Inspection to the Henry Hudson Bridge across the Harlem River, mile 7.2 will commence on or about August 14, 2023. Hours of operations are from 6 a.m. to 3 p.m. At times, a movable scaffold will be operating at various locations over the navigation channel. Mariners requiring full vertical clearance can contact Vincent D'Alessandro at 718-767-0484 or via marine radio VHF-FM Ch. 13/16. This inspection is to be completed by **September 15, 2023**. Mariners are advised to exercise caution when transiting the area. Chart 12327 LNM 32/23 (CGD1)

NEW YORK – HARLEM RIVER – Emergency Bridge Closure – Broadway Bridge, mile 6.8, over across Harlem River was not able to open for marine traffic due to damaged electrical control system. New York City DOT is working diligently to repair the bridge. The bridge will be unable to open to marine traffic until repairs are completed. The vertical clearance in the closed position is approx. 24 feet at MHW. Vessels that can transit under the closed span may do so at any time. Mariners have questions regarding bridge operation information can contact Dennis Biegel at 646-689-6110. Mariners are advised to plan accordingly and exercise extreme caution when transiting the area.

Chart 12342 LNM 32/23 (CGD1)

NEW YORK – **HARLEM RIVER** - **Bridge Rehabilitation** – Construction to the Broadway Bridge across Harlem River at mile 6.8 is in progress. A temporary shielding is installed under the Broadway Bridge temporary shielding will reduce vertical clearance in the navigation channel by approximately 3ft 9in. A one half of navigation channel will be free of obstruction at all times. Mariners have questions regarding temporary shielding information can contact Joe Pollack via marine radio VHF-FM CH 13/16 or 917-656-6820. This project is to be completed by **December 31, 2023**. Mariners are advised to reduce wake and exercise caution when transiting the area.

Chart 12342 LNM 32/23 (CGD1)

NEW YORK – NEW YORK HARBOR – EAST RIVER - HARLEM RIVER – Bridge Maintenance – From July 17, 2023 to August 14, 2023 between 7 a.m. and 2 p.m. a barge and safety boat will be blocking one channel of the 207th Street (University Height) Bridge over Harlem River at mile 6.0 for maintenance repairs. One channel will remain open for vessel traffic. Mariners have question regarding the barge placement can contact Mohsin Rizvi at (646) 879-4050 or Dhruv Ray at 516-263-6952. Mariners are advised to exercise caution when transiting the area. Chart 12342 LNM 32/23 (CGD1)

NEW YORK - NEW YORK HARBOR - EAST RIVER - HARLEM RIVER - Diving Inspection — Diving inspection will commence at the Oak Point Rail (CSX) Bridge, mile 1.8 to 3.5, along Harlem River on July 3, 2023. Hours of operation are from 6:30 A.M. to 4 P.M. A 250ft Parker/25ft Sea Wolf Cabin will be operating IVO the bridge. This project is to be completed by September 29, 2023. Any questions regarding this project can contact the contractor via marine radio VHF-FM Ch 13/16 or 201-803-7371. Mariners are advised to exercise caution and reduce wake when transiting the area. Chart 12342 LNM 32/23 (CGD1)

NEW YORK – NEW YORK HARBOR – EAST RIVER – HARLEM RIVER – General Inspection – Inspection to the 145th Street Bridge across Harlem River at mile 2.8 will commence on July 10, 2023. Hours of operation are from 8 A.M. to 4 P.M. Daily. A 25ft boat and 20ft by 40ft barge will be operating under one draw span and the other draw will remain free of obstructions. After work hours, the boat will be moored outside the navigational channel. Mariners requiring full horizontal clearance can contact the contractor via marine radio VHF-FM Ch 13/16 or 631-891-9721. This project is to be completed by **September 25, 2023**. Mariners are advised to exercise caution when transiting the area. Chart 12342 LNM 32/23 (CGD1)

NEW YORK - HARLEM RIVER – Electrical/Mechanical Rehabilitation – Construction to the Madison Ave Bridge across Harlem River at mile 2.3 is in progress. Any questions to this project can contact Kambiz Riazi at 646-246-6666 or Steve Koch at 908-723-4355. This project is to be completed by **April 12, 2024**. Mariners are advised to exercise caution when transiting the area. Chart 12342 LNM 32/23 (CGD1)

NEW YORK - HARLEM RIVER – <u>Notice of Temporary Deviation</u> - The Coast Guard has issued a temporary deviation from the regulation governing the operation of the Metro North Park Ave Bridge across the Harlem River at mile 2.1. The deviation is to change from analog code lines to MNR DWDM fiber network.

Under this temporary deviation, from 12:01 a.m. on August 12, 2023 to 6 a.m. on August 14, 2023 the Park Ave Bridge need not open for the passage of vessel. The vertical clearance in the closed position is approx. 25ft at MHW. Vessels that can pass under the closed span without a bridge opening may do so at all times. Questions may be directed to Anamaria Bonilla at 646-208-8509. Mariners are advised to plan their transits accordingly and exercise extreme caution when transiting the area. Chart 12337 LNM 32/23 (CGD1)

NEW YORK – NEW YORK HARBOR – EAST RIVER - HARLEM RIVER – Fender Replacement – Construction to the 125th Street (RFK) Bridge across Harlem River at mile 1.3 will commence on October 1, 2022. Hours of operation are from 7 a.m. to 5 p.m. Two 180ft (crane and material) barges, a 150' x 37' hopper barge and 2 flexi float barges will be operating IVO bridge fender system. A minimum of unobstructed 100ft clear channel in the navigation channel will be available at all times. Mariners requiring full horizontal clearance can contact Peter Danyluk at 914-469-1909 (pdanyluk@walsh.com) or via marine radio VHF-FM CH 13/16 with 24 hour advance notice. This project is to be completed by **December 27, 2023.** Mariners are advised to reduce wake and exercise caution when transiting the area.

Chart 12342 LNM 32/23 (CGD1)

NEW YORK AND NEW JERSEY – NEW YORK HARBOR – ARTHUR KILL – <u>Bridge Inspection</u> – Inspection to the Goethals Bridge across the Arthur Kill, mile 11.5 is in progress. Hours of operations are from 7 a.m. to 4 p.m. At times, an underdeck traveler will be operating at various locations over the navigation channel. Mariners requiring full vertical clearance can contact Carlo Thompson via marine radio VHF-FM Ch. 13/16 or call 848-231-3359. This inspection is to be completed by **October 31, 2023**. Mariners are advised to exercise caution when transiting the area. Chart 12327 LNM 32/23 (CGD1)

NEW YORK AND NEW JERSEY – NEW YORK HARBOR – ARTHUR KILL – <u>Bridge Interim Rehabilitation Priority</u>
<u>Repairs</u> – Construction to the Outerbridge Crossing Bridge across the Arthur Kill, mile 2.0 will commence on June 1, 2022. A localized temporary work platform will be installed under the bridge and will not reduce vertical clearance in the navigation channel more than 3'-9". Welding (hot work) may be performed during working hours. Additional access platforms will be installed at the east and west catwalks which will reduce the vertical clearance by one foot at the bottom of the catwalk. The schedule for each catwalk is as follow:

- Rehabilitation of East catwalk June 20, 2023 August 31, 2023
- Rehabilitation of West catwalk September 1, 2023 September 30, 2023

The resident engineer or contractor will be equipped with a VHF-FM marine radio and will be monitoring Channel 13/16 during hours of operation. Mariners can contact Shawn Rafferty at 732 850 0446 for construction details. This project is to be completed by **December 31, 2024**. Mariners are advised to exercise extreme caution when transiting the area. Chart 12327 LNM 32/23 (CGD1)

NEW YORK AND NEW JERSEY – NEW YORK HARBOR – ARTHUR KILL – <u>Biennial Inspection</u> – Inspection to the Outerbridge Crossing Bridge across the Arthur Kill, mile 2.0 will commence on or about May 15, 2023. Hours of operations are from 6 a.m. to 3 p.m. At times, a 30ft long by 3ft wide movable scaffold will be operating at various locations over the navigation channel. When a movable scaffold in use, the unit will reduce the vertical clearance by approximately 5ft. Mariners requiring full vertical clearance can contact Sebastien at 301-974-1604 or via marine radio VHF-FM Ch. 13/16. This inspection is to be completed by **September 30, 2023**. Mariners are advised to exercise caution when transiting the area. Chart 12327 LNM 32/23 (CGD1)

NEW YORK AND NEW JERSEY – NEW YORK HARBOR – KILL VAN KULL – Biennial Inspection — Inspection to the Bayonne Bridge across Kill Van Kull at mile 1.5 will commence on June 5, 2023. Working hours are from Monday through Friday between 9 a.m. and 5 p.m. Rope access and under bridge inspection unit (UBIU) will be utilized to inspect the underside of the roadway deck and the lower portions of the arches below the roadway level. An 80ft manlift will be used to inspect the arches above the roadway deck. Mariners requiring full vertical clearance can contact Sahadeo Bhagwandin at (917) 681-3994 or via marine radio VHF-FM CH 13/16. From July 10, 2023 to July 14, 2023, a safety boat will be operating IVO the nearby Falcon Nesting Tower. Mariners can contact Marc Helman at 212-435-6112 for inspection status. The inspection will be completed by **September 30, 2023**. Mariners are advised to exercise caution when transiting the area. Chart 12327 LNM 32/23 (CGD1)

NEW YORK AND NEW JERSEY – NEW YORK HARBOR – NEWARK BAY – <u>Structural Steel Repairs</u> – Construction to the New Jersey Turnpike Newark Bay (I-78) Bridge, across Newark Bay at mile 4.0 is in progress. Safe span platforms will be installed under the main spans and will reduce vertical clearance by 5 feet. On or about April 12, 2023 through **March 14, 2024**, two spud barges and one push boat will be operating in the navigation channel to lift new structural steel and remove old steel from the barge to the underside of the bridge using a hydraulic tugger winch. A minimum of 200 feet horizontal clearance will be available in navigation channel at all times. POC for this project is William Ritter and can be reached at 973-390-7221. This project is to be completed by **June 30, 2024**. Mariners are advised to exercise caution when transiting the area. Chart 12327 LNM 32/23 (CGD1)

NEW JERSEY - PASSAIC RIVER AND HACKENSACK RIVER - HACKENSACK RIVER - Notice of Temporary

<u>Deviation</u> – The Coast Guard has issued a temporary deviation from the regulation governing the operation of the PATH Bridge across Hackensack River at mile 3.0 for replacement of motors and control system. Under this temporary deviation: From March 24, 2023 **to** July 16, 2023, the PATH Bridge need not open for the passage of vessel traffic Monday through Friday, from 6 a.m. and 10 a.m., and from 3 p.m. to 7:00 p.m. Additional bridge openings shall be provided for tide restricted commercial vessels between 6 a.m. and 7 a.m., and between 6 p.m. and 7 p.m. if at least a twenty-four (24) hours advance notice is given by calling US Coast Guard VTS at 718-354-4088 or Port Authority Trans-Hudson John Burkhard at 201-410-4260. All other times the bridge shall open on signal if at least twenty-four (24) hours advance notice is given.

From July 17, 2023 to September 4, 2023 the PATH bridge need not open for the passage of vessel traffic.

From September 5, 2023 to **September 18, 2023**, the PATH Bridge need not open for the passage of vessel traffic Monday through Friday, from 6 a.m. and 10 a.m., and from 3 p.m. to 7:00 p.m. Additional bridge openings shall be provided for tide restricted commercial vessels between 6 a.m. and 7 a.m., and between 6 p.m. and 7 p.m. if at least a seventy-two (72) hours advance notice is given by calling US Coast Guard VTS at 718-354-4088 or Port Authority Trans-Hudson John Burkhard at 201-410-4260. All other times the bridge shall open on signal if at least twenty-four (24) hours advance notice is given.

The vertical clearance in the closed position is approx. 40 feet at MHW. Vessels that can pass under the closed span without a bridge opening may do so at all times. Mariners are advised to plan their transits accordingly and exercise extreme caution when transiting the area.

Chart 12337 LNM 32/23 (CGD1)

NEW JERSEY – PASSAIC RIVER AND HACKENSACK RIVER – HACKENSACK RIVER - New Bridge Construction – Replacement of the new Witt Penn (Route 7) Bridge across the Hackensack River at mile 3.1 is in progress. Contractors are working on the punch list. There is no barge equipment in the navigation channel. Mariners can contact the personnel below regarding the project: Alexander Garcia 646-431-2185; Vicken Bedian 347-680-5191; Evan Raab 201-359-0906. This project is to be completed by August 30, 2023.

Chart 12337 LNM 32/23 (CGD1)

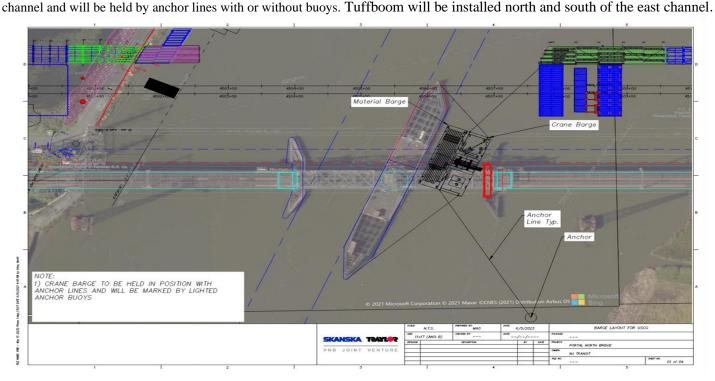
NEW JERSEY - PASSAIC RIVER AND HACKENSACK RIVER - HACKENSACK RIVER - Emergency Bridge Closure -

The Portal Bridge across the Hackensack River at mile 5.0 is unable to open for marine traffic due to underground signal cable has been severely damaged during construction. Amtrak is working diligently to replace the cable. The vertical clearance in the closed position is approx. 23ft at MHW.

Vessels that can transit under the closed span may do so at any times. Questions may be directed to Mr. Clive Bento at 267-521-3499. Mariners are advised to exercise extreme caution when transiting the area.

Chart 12337 LNM 32/23 (CGD1)

NEW JERSEY – PASSAIC RIVER AND HACKENSACK RIVER – HACKENSACK RIVER – Temporary Fender Repairs – Fender repairs at the Amtrak Portal Bridge at mile 5.0 across the Hackensack River at mile 5.0 will commence on July 1, 2023. While under the repair, the east channel will remain closed to marine traffic. A crane barge and material barge will be operating in the east



Emergency Contacts

- 1. Jack Phillips Main Span Superintendent (347) 924-5635
- 2. Martir Ortez Main Span Project Manager (562) 307-4916
- 3. Jim Hummel Main Span Area Lead (917) 417-4885

Horizontal clearance in the east channel (after temporary fender repairs) will be maintained at 88 ft until the existing bridge is demolished. This work will not affect operation of the bridge and will be completed by **September 30**, **2023**.

Mariners are advised to use west channel when transiting the area and exercise extreme caution. Questions concerning the repairs may be directed to Thomas Bruno at 215-983-9941.

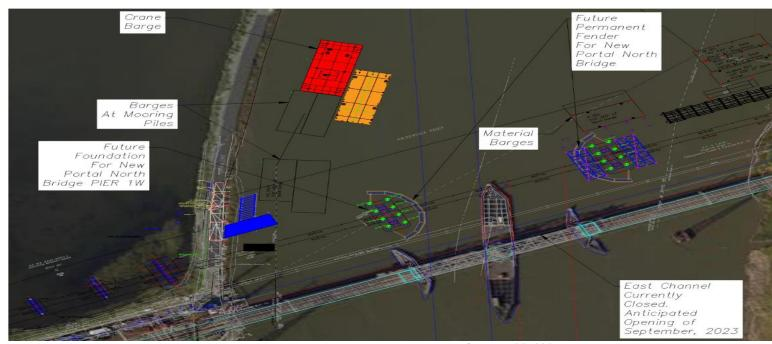
Chart 12337 LNM 32/23 (CGD1)

NEW JERSEY - PASSAIC RIVER AND HACKENSACK RIVER - HACKENSACK RIVER - Bridge Replacement -

Installation of temporary trestle and cofferdam, and testing borings to the Portal Bridge North, across Hackensack River at mile 5.04 is in progress. Hours of operations are from 6:30 a.m. to 4:30 p.m. daily. There will be barge equipment operating outside the navigation channel. Mariners can contact one of the three (3) provided telephone numbers/emails or via marine radio VHF-FM CH 13/16 advising of travel through the channel (including possible return trips):

- 1. Ernest Hamilton Main Span Superintendent (904) 451-2979, ehamilton@traylor.com
- 2. Martir Ortez Main Span Project Manager (562) 307-4916, mortez@traylor.com
- 3. Jim Hummel Main Span Area Lead (917) 417-4885, Jim. Hummel@skanska.com

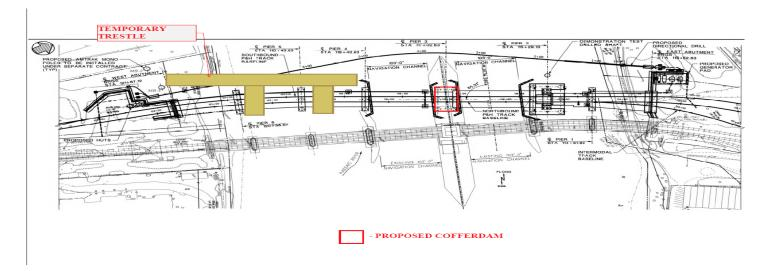
Skanska Traylor PNB JV has been awarded the construction of the New Portal North Bridge Project (NJT Contract No. 20-083X, WBS No. GC.02) with a Notice to Proceed of April 7, 2022. Specific to the Hackensack River work, mile 5.0, the project consists of constructing two bridge piers, demolition of the existing center pier north fender, erecting three tied-arch spans of approximately 400 LF (1,200 LF overall), and demolition of the existing bridge once railroad traffic is switched to the new bridge. The current barges are in place as shown below:



Trestle construction will continue on the East side. This project will be completed by **October 22, 2027**. Mariners are advised to exercise caution when transiting the area. Chart 12337 LNM 32/23 (CGD1)

NEW JERSEY – PASSAIC RIVER AND HACKENSACK RIVER – PASSAIC RIVER – Bridge Replacement – Installation of temporary trestle, test borings and partial fender removal to the Point No Point Bridge, across Passaic River at mile 2.6 is in progress. Hours of operations are from 6:30 a.m. to 4:30 p.m. daily. Construction equipment will be blocking one channel and the other channel will be open for vessel traffic.

All drilled shaft work required for the construction of piers 2 & 3 were completed in March. The contractor is postponing the start of the restriction for cofferdam work on or about June 7, 2023. During the cofferdam construction, the bridge will be unable to open for vessel traffic for a period of approximately 8 to 10 weeks. During this time, one side of the existing channel will remain open for travel, but with limited Height Restriction. Once the cofferdam is in place bridge openings can resume as normal with advanced notice. Anticipated completion of cofferdam installation is on or about **August 31, 2023.**



For barge placement details please contact Dan Post at 732-751-2091 or 732-618-6117. This project will be completed by **August 13**, **2025**. Mariners are advised to exercise caution when transiting the area and plan accordingly. Chart 12337 LNM 32/23 (CGD1)

NEW JERSEY - PASSAIC RIVER AND HACKENSACK RIVER - PASSAIC RIVER - Notice of Temporary Deviation - The Coast Guard has issued a temporary deviation from the regulation governing the operation of the Point No Point Bridge across the

Coast Guard has issued a temporary deviation from the regulation governing the operation of the Point No Point Bridge across the Passaic River at mile 2.6. The deviation is to replace rail lifters at the bridge.

Under this temporary deviation, from June 7, 2023 to **August 31, 2023** the Point No Point Bridge need not open for the passage of vessel. The vertical clearance in the closed position is approx. 16ft at MHW. Vessels that can pass under the closed span without a bridge opening may do so at all times. Questions may be directed to Mr. Dan Post at 732-751-2091. Mariners are advised to plan their transits accordingly and exercise extreme caution when transiting the area. Chart 12337 LNM 32/23 (CGD1)

NEW JERSEY - KILL VAN KULL AND NORTHERN PART OF ARTHUR KILL - PASSAIC RIVER - Emergency Bridge

<u>Closure</u> – The Jackson Street Bridge, mile 4.6, across Passaic River is unable to open for marine traffic. Essex County is working diligently to repair the bridge. The vertical clearance in the closed position is approx. 15ft at MHW. Vessels that can transit under the closed span may do so at any times. Questions may be directed to Mr. Luis Rodriguez at 973-332-7281. Mariners are advised to exercise extreme caution when transiting the area.

Chart 12337 LNM 32/23 (CGD1)

NEW JERSEY - PASSAIC RIVER AND HACKENSACK RIVER - PASSAIC RIVER - Walkway Replacement -

Construction to the Amtrak DOCK Bridge across Passaic River at mile 5.0 will commence on June 1, 2023. A 110ft by 30ft barge with manlift will be operating behind western side of the fender system. Mariners can contact project manager regarding construction equipment via radio VHF-FM 13/16 or call 202-815-7924. This work will be completed by **August 31, 2023**. Mariners are advised to transit the area with caution.

Chart 12337 LNM 32/23 (CGD1)

NEW JERSEY – PASSAIC RIVER AND HACKENSACK RIVER – PASSAIC RIVER – Priority Repairs — Repairs to the Clay Street Bridge, mile 6.0, Bridge Street Bridge, mile 5.6 and Jackson Street Bridge, mile 4.6, all across Passaic River between Essex and Hudson Counties, New Jersey will commence on July 1, 2022. Hours of operation are Monday to Friday, between 7 a.m. and 3:30 p.m. A 14ft by 40ft barge and 21ft push boat will be blocking one channel and the other channel will be open for vessel traffic. For barge placement details please contact Brian Fagersten at 973-390-6872 or via marine radio VHF-FM CH 13/16. This project is to be completed by **September 30, 2023**. Mariners are advised to exercise caution when transiting the area. Chart 12337 LNM 32/23 (CGD1)

NEW JERSEY – RARITAN RIVER TO NEW BRUNSWICK - RARITAN RIVER – <u>Bridge Replacement</u> – Installation of temporary trestle, test borings, drilled shafts, etc. to the Raritan River Railroad Bridge across Raritan River at mile 0.66 are in progress. Hours of operation are from 6:30 a.m. to 4 p.m. Construction equipment are operating outside the navigation channel. For construction details please contact Chris Alves via marine radio VHF-FM CH 13/16 or call 732-614-7153. This project is to be completed by **October 14, 2024**. Mariners are advised to exercise caution when transiting the area. Chart 12332 LNM 32/23 (CGD1)

NEW JERSEY – RARITAN RIVER TO NEW BRUNSWICK - RARITAN RIVER – <u>Deck and Structural Replacement</u> – Deck and structural replacement at the New Jersey Turnpike (Basilone) Bridge across Raritan River at mile 10.2 will commence on May 26, 2022. A safe span will be installed under the bridge across the entire span which will reduce the vertical clearance by approximate 5ft. Please contact Daniel Weissman of D'Annunzio Group or Mike Norris of WSP via marine radio VHF-FM CH 13/16 or call 732-877-3894/732-934-7535 for bridge construction. This project will be completed by **May 26, 2025**. Mariners are advised to exercise caution when transiting the area. Chart 12332 LNM 32/23 (CGD1)

NEW JERSEY – NAVESINK AND SHREWSBURY RIVERS – SHREWBURY RIVER – <u>Bridge Replacement</u> – Installation of temporary trestle to the S-32 (Rumson Road) Bridge over Shrewsbury River at mile 4.0 is in progress. There will be barge equipment operating IVO the bridge. From October 10, 2022 to **October 7, 2023**, navigation channel will be reduced from 75ft to 65ft due to two temporary cofferdams installation. For barge placement details, please contact David Nyarko, Resident Engineer at 646-334-2431 or via marine radio VHF-FM CH 13/16.

The bridge owner has **requested the following full closures** of the Federal navigation channel at the Rumson-Sea Bright Bridge during the following dates/times:

- First channel closure: From 6 am on Mon, 09/25/2023 through 5pm on Fri, 09/29/2023. The contingency date for this channel closure is from 6 am on Mon, 10/02/2023 through 5pm on Fri, 10/06/2023.

Encl 4

- Second channel closure: From 6 am on Mon, 11/13/2023 through 5pm on Fri, 11/17/2023. The contingency date for this channel closure is from 6 am on Mon, 11/20/2023 through 5pm on Mon, 11/27/2023.

During these times a 180' x 64' crane barge will be spudded down within the Federal navigation channel immediately south of the existing Rumson-Sea Bright Bridge. Four heavy lift operations will be conducted each week at the new bridge. Vessels and individuals would not be authorized within the federal navigation channel during these dates/times. The USCG published a Notice of Proposed Rulemaking (NPRM) in the Federal Register and is reviewing comments submitted at https://www.regulations.gov.

Partial/Half Channel Closure: The bridge owner has also requested a partial channel closure (Monday-Friday) when the available channel width is reduced from 75 feet to 37 feet 6 inches from 6 am Monday through 5pm Friday during the following dates/times:

- October 2nd, 2023, to November 10th, 2023 (West Half Closed, East Half Open to Marine Traffic)
- November 20th, 2023, to March 8th, 2024 (East Half Closed, West Half Open to Marine Traffic)
- March 11th, 2024, to May 16th, 2024 (West Half Closed, East Half Open to Marine Traffic)

 During the partial/half channel closure, a barge will be within the federal navigation channel under the span being erected and the other half of the channel will be open to marine vessels.

This project will be completed by March 17, 2025. Mariners are advised to exercise caution when transiting the area. (Additional project information is available at https://www.rumsonseabrightbridge.com. The dates/times listed for this work may be changed due to weather delays or other unforeseen circumstances. To receive email updates for this project select the "Contact Us" tab, then "E-mail List Sign Up" from the drop-down menu.)

Chart 12325 LNM 32/23 (CGD1)

NEW JERSEY - NAVESINK AND SHREWSBURY RIVERS - NAVESINK RIVER - Bridge Inspection -

Mechanical/Electrical/Structural inspections to the Bingham Avenue (CR 8A) Bridge over Navesink River at mile 4.5 will commence on July 20, 2023. Working hours are between 9 a.m. to 3:30 p.m. An underbridge inspection unit will be operated under the span for structural inspection from August 14, 2023 to August 25, 2023. Mariners requiring full vertical clearance can contact Krishna Mehta at 215-872-2347 or via marine radio VHF-FM CH 13/16. This project is to be completed by **September 30, 2023**. Chart 12325 LNM 32/23 (CGD1)

MARINE EVENTS WEEK OF August 8, 2023

SECTOR NORTHERN NEW ENGLAND

ME - BOOTHBAY HARBOR - Regatta

Mariners are advised that the Boothbay Harbor Yacht Club Maine State 420 Regatta is scheduled to be held in Outer Boothbay waters, in the vicinity of Squirrel Island and Mouse Island. The event will be held on **August 8 and 9, 2023** from 10:00 a.m. to 5:00 p.m. Approximately 130, under 16' sailing vessels will be participating. Chart number: 13293. For event information: Chris Liberti, (401) 487-3062.

ME - CASCO BAY - CLAPBOARD ISLAND - Boat Race

Mariners are advised that Etchells Fleet 27 Tuesday Night Race Series is scheduled to be held in Casco Bay in the vicinity of Clapboard Island, Long Island, and Mackworth Island, ME. The event will be held every Tuesday from **May 09, 2023 through September 12, 2023** from 5:00 p.m. to 8:00 p.m. Approximately 20, 30' sailboats will be participating. Chart number: 13290. For event information contact: Jack Zinn, (207) 776-2032.

VT - LAKE CHAMPLAIN - BURLINGTON - Lake Champlain Yacht Club Wednesday Night Racing

Mariners are advised that the LCYC Wednesday Night Racing will take place in Shelburne Bay near Burlington, VT. The event will be held on every Wednesday from **May 24, 2023, to September 27, 2023**, at 6:00 p.m. to 8:00 p.m., approximately 45 vessels will be participating. For event information: Robert Turnau, (802) 734-7578.

ME - CASCO BAY - PORTLAND - Boat Race

Mariners are advised that the Wednesday Night Race Series is scheduled to be held in Casco Bay in the vicinity of Portland, ME. The event will be held every Wednesday from May 17, 2023 through October 4, 2023 from 5:00 p.m. to 9:00 p.m. 40 sailboats 18'- 44' in length will be participating. All mariners are requested to exercise caution when transiting the area. Chart number: 13290. For event information contact: Justin Henderson, (207) 267-5810.

VT – LAKE CHAMPLAIN – BURLINGTON – Lake Champlain Yacht Club Single Handed Dinghy Racing Mariners are advised that the LCYC Etchells Class Racing will take place in Shelburne Bay near Burlington, VT. The event will be held on June 8, 15, 22, 29, July 6, 13, 20, 27, August 3, 10, 17, 24, 31 and September 7, 2023. Approximately 8-10 vessels will be participating. For event information: Robert Turnau, (802) 734-7578.

ME - CASCO BAY - Boat Race

Mariners are advised that the Portland Yacht Club Thursday Night Races are scheduled to be held in Casco Bay in the vicinity of Falmouth, ME. The event will be held every Thursday from **May 12, 2023 through September 29, 2023** from 6:00 p.m. to 9:00 p.m. Approximately forty 15'-50' sailboats will be participating. Chart number: 13290. For event information contact: Spencer Howe, 207-781-9820.

ME -SEAL HARBOR YACHT CLUB- SEAL HARBOR - Fireworks

Mariners are advised that the Seal Harbor Yacht Club Fireworks display is scheduled to be held in the vicinity of the Seal Harbor, ME. The fireworks display will be held on **August 10, 2023** from 08:45 p.m. to 09:15 p.m at approximate position 44° 17'42"N, 068° 14'55"W. Mariners are advised to exercise caution when transiting the area Chart number: 13307. For event information contact: Steven Marson, (207) 242-9013.

VT - LAKE CHAMPLAIN - BURLINGTON - Lake Champlain Yacht Club Weekend Racing

Mariners are advised that the LCYC Weekend Racing will take place in Shelburne Bay to Wilsboro Point near Burlington, VT. The event will be held every weekend from **May 27, 2023 to October 1, 2023** at 10:00 a.m. to 3:00 p.m., approximately 25 vessels will be participating. For event information: Robert Turnau, (802) 734-7578.

ME - CAPE NEDDICK - YORK - Swim

Mariners are advised that the Nubble Light Challenge is scheduled to be held around Cape Neddick in the vicinity of Cape Neddick Light, York, ME. The event will be held from 0800 a.m. to 1200 p.m. on **August 12, 2023**. 175 Swimmers and 20 Kayaks will be participating. A safety zone has been established within the following coordinates: 43°10′28″N, 070°36′26″W 43°10′34″N, 070°36′06″W 43°10′30″N, 070°35′45″W 43°10′17″N, 070°35′24″W 43°09′54″N, 070°35′18″W 43°09′42″N, 070°35′37″W, 43°09′51″N, 070°37′05″W. Chart number: 13283. For event information contact: Robert Reed, (207) 337-3456.

ME - KITTERY- PISCATAQUA RIVER - Fireworks

Mariners are advised that a fireworks display is scheduled to be held in the vicinity of Fishing Island in Kittery, ME. The fireworks display will be held on **August 12, 2023** from 9:00 p.m. to 9:30 p.m. from a barge in approximate position 43° 04'23.9" N, 070° 41'57.4"W. Mariners are advised to keep a safe distance from the launch site and transit the area with caution. Chart number: 13283. For event information contact: Steve Marson (207) 242-9013.

ME - PORTLAND - PORTLAND HARBOR - SailMaine 2023

Mariners are advised that the 2023 SailMaine Festival and Regatta is scheduled to be held in the main shipping channel inbound Portland Harbor, Maine. The event will be held on **August 12, 2023**. Approximately 50 ships of various lengths will be participating. Traffic from spectator craft is expected to be heavy. All mariners are advised to use caution when transiting the area. Chart number: 13292. For further information: Michael McAllister, Phone: (207) 800-7337.

ME - SACO RIVER - Saco - Fireworks

Mariners are advised that the Camp Ellis Fireworks display is scheduled to be held east of Camp Ellis on the Saco River in Saco, ME. The fireworks display will be held on **August 12, 2023** from 8:30 p.m. to 9:00 p.m. Mariners are advised to transit the area, 43° 27'47"N, 070° 23'24"W, with caution. Chart number: 13287. For event information: Steve Marson (207) 242-9013.

ME -WINTER HARBOR SOUND- WINTER HARBOR - RACE

Mariners are advised that the Winter Harbor Lobster Boat Race is scheduled to be held around Winter Harbor in the vicinity of Winter Harbor Sound, Winter Harbor, ME. The event will be held from 1100 a.m. to 1400 p.m. on **August 12, 2023**. 110 Vessels and 100 Spectating Vessels will be participating. A safety zone has been established within the following coordinates: 44° 22'06"N, 068° 05'13"W 44° 22'05"N, 068° 04'44"W 44° 23'04"N, 068° 04'37"W 44° 23'06"N, 068° 05'08"W Chart number: 13322. For event information contact: Christopher Byers, (207) 461-0943.

ME - PEMAQUID HARBOR - BRISTOL - Lobster Boat race

Mariners are advised that the Merritt Brackett Lobster Boat Races are scheduled to be held in Pemaquid Harbor in the vicinity of Bristol, ME. The event will be held on **August 13**, **2023** from 10:00 a.m. to 1:00 p.m. A Special Local Regulation will be enforced as per 33 CFR 100.120. All vessels operating within the regulated area must be at anchor in a designated spectator area. The regulated area includes all navigable waters within the following coordinates: 43° 52'16"N, 069° 32'10"W; 43° 52'41"N, 069° 31'43"W; 43° 52'35"N, 069° 31'29"W; 43° 52'09"N, 069° 31'56"W. Chart number: 13293. For event information: Shiela McLain, (207) 504-2031.

SECTOR BOSTON

SALISBURY – MASSACHUSETTS – SURFSIDE FIREWORKS – FIREWORKS – American Thunder and Salisbury Beach Partnership are hosting the Surfside Fireworks display, every Saturday from 9:30 PM to 10:30 PM from June 24, 2023, to September 2, 2023. The fireworks will be launched from a barge, 1000 feet off Salisbury Beach. The person in charge of on scene safety can be reached at 978-375-9780. For more information, please contact Warren Pearce at 978-375-9780

SANDY BAY - ROCKPORT - MASSACHUSETTS - WEDNESDAY NIGHT RACING SERIES -

REGATTA – The Sandy Bay Yacht Club is hosting their Wednesday Night Racing Series every Wednesday from **June 14, 2023, to August 30, 2023**, from 5:00 PM to 8:00 PM in the vicinity of Sandy Bay, Rockport. The event will consist of approximately 20 sailing vessels ranging from 16' to 19' in length. The person responsible for on scene safety can be reached on VHF Ch. 16 or 69. For more information please contact Ron Petoff at 978-479-4364.

MARBLEHEAD – MASSACHUSETTS – EYC PURSUIT RACE – REGATTA – The Eastern Yacht Club is hosting the EYC Pursuit Race every Friday, from June 16, 2023, to August 11, 2023, in and around Marblehead. The event will consist of approximately 25 sailing vessels all ranging from 25' to 50' in length. The person responsible for on scene safety can be reached at 617-818-4277. For more information, please contact Chris Lubeck at 716-818-4277.

Chart 13275 22/52

BOSTON INNER HARBOR - MASSACHUSETTS - COURAGEOUS SAILING SUMMER YOUTH

PROGRAM – **REGATTA** – Courageous Sailing is hosting their Sailing Summer Youth Program, every Monday **from June 26, 2023, to August 18, 2023**, from 8:30 AM to 4:00 PM in Boston Inner Harbor around Pier 4. The event will consist of approximately 40 sailboats practicing drills in a course, marked by bright inflatable buoys, all the vessels involved will be approximately 12' to 26' in length. The vessel responsible for on scene safety can be reached on VHF Ch. 13 or 69. For more information please contact Dave DiLorenzo at 917-282-7464. **Chart 13727**

GLOUCESTER - MASSACHUSETTS - SAIL GHS 400TH REGATTA - REGATTA

The Sail GHS Association is hosting the Sail GHS 400th Regatta in and around Gloucester Harbor on **August 26**, **2023**, from 9:00 AM to 4:00 PM. The event will consist of approximately 24 vessels, all of which are 14 feet in length. The person responsible for on scene safety can be reached at 978-884-4154. For more information, please contact Albert Roth at 978-884-4154.

Chart 13281 22/52

BOSTON HARBOR – MASSACHUSETTS – BOSTON LIGHT SWIM – SWIM – The Mass. Open Water Swimming Association is hosting the Boston Light Swim 2023 on August 19, 2023, from 8:00 AM to 1:00 PM. The event will consist of a swim following a complex course around several islands including Little Brewster Island, Georges Island, Long Island and North Island. The event will consist of approximately 36 swimmers and their safety paddle craft and will take approximately 5 hours to complete. Safety vessels will be on scene. The vessel responsible for on scene safety can be reached at 508-736-6268. For more information, please contact Elaine Howley at 508-736-6268.

Chart 13267 31/52

REVERE BEACH - MASSACHUSETTS - NEXT STOP REVERE FIREWORKS - FIREWORKS -

Pyrotecnico Fireworks is hosting the Next Stop Revere Fireworks event on **August 31, 2023**, from 9:00 PM to 10:00 PM from 2 barges off Revere Beach. The event will consist of a mini barge and a pontoon boat. The person responsible for on scene safety can be reached at 603-235-4656. For more information, please contact Tara Hughgill at 603-532-8324.

Chart 13270 32/52

${\bf BROAD\ SOUND\ /\ BOSTON\ HARBOR-MASSACHUSETTS-FLIP\ FLOP\ REGATTA-REGATTA$

Courageous Sailing is hosting the 2023 Flip Flop Regatta on **August 12, 2023**, from 10:00 AM to 5:00 PM in and around Broad Sound and Boston Harbor. The event will consist of approximately 70 sailing vessels ranging from 24' to 64' in length. The person responsible for on scene safety can be reached at 617-952-8033. For more information, please contact Nathan Peterson at 617-952-8033.

BROAD SOUND – MASSACHUSETTS – JFK REGATTA – REGATTA – The Cottage Park Yacht Club is hosting the JFK Regatta on **August 27, 2023**, from 11:00 AM to 4:00 PM in and around Broad Sound, MA. The event will consist of approximately 20 vessels ranging from 20' to 40' in length. The person responsible for on scene safety can be reached at 617-306-8287. For more information, please contact Suzanna Hardy at 617-306-8287.

Chart 13267 32/52

NANTASKEY / NAHANT – MASSACHUSETTS – NANTASKET TO NAHANT SWIM – REGATTA – The Mass. Open Water Swimming Association is hosting the Nantasket to Nahant Swim on August 10, 2023, from 7:00 AM to 12:00 PM, starting in Nantasket and ending at Great Ledge Beach in Nahant. The event will consist of 1 swimmer and 1 safety boat in the water. The person responsible for on scene safety can be reached at 508-736-6268. For more information, please contact Elaine Howley at 508-736-6268.

Chart 13267 30/52

MARBLEHEAD - MASSACHUSETTS - WEDNESDAY NIGHT RACING SERIES, FALL - REGATTA -

The Boston Yacht Club is hosting the Wednesday Night Racing Fall **Series every Wednesday from August 9, 2023, to September 13, 2023**, in and around Marblehead and Childrens Island. The event will consist of approximately 40 vessels ranging from 20' to 50' in length. The person responsible for on scene safety can be reached at 401-523-7056. For more information, please contact Leslie Rousseau at 401-523-7056.

Chart 13275 30/52

MARBLEHEAD – MASSACHUSETTS – TED HOOD REGATTA – REGATTA – The Eastern Yacht Club is hosting the Ted Hood Regatta from August 18, 2023, to August 20, 2023, from 8:00 AM to 6:00 PM in the vicinity of Marblehead. The event will consist of approximately 50 vessels ranging from 25' to 50' in length. The person responsible for on scene safety can be reached at 781-780-1631. For more information, please contact Chris Lubeck at 781-780-1631.

Chart 13275 31/52

MARBLEHEAD / MASS BAY – MASSACHUSETTS – MYC CLEMSON CHASE RACE – REGATTA – The Marblehead Yacht Club is hosting the Clemson Chase Race on August 27, 2023, from 1:00 PM to 3:00 PM in the vicinity of Marblehead and Massachusetts Bay. The event will consist of approximately 20 vessels ranging from 30' to 45' in length. The person responsible for on scene safety can be reached at 617-594-2542. For more information, please contact Marcel Nyffenegger at 617-594-2542.

Chart 13267 32/52

SANDY BAY / ROCKPORT – MASSACHUSETTS – NED HAY REGATTA – REGATTA – The Sandy Bay Yacht Club is hosting the Ned Hay Regatta from August 11, 2023, to August 13, 2023, from 11:00 AM to 4:30 PM in the vicinity of Sandy Bay, Rockport, MA. The event will consist of approximately 20 vessels, 22' in length. The vessel responsible for on scene safety can be reached on VHF Ch. 69 or 16. For more information please contact Ron Petoff at 978-479-4364.

Chart 13279 30/52

BOSTON HARBOR – MASSACHUSETTS – RUMBLE – REGATTA – Hingham Bay Racing is hosting the Rumble – Hingham Bay to Nantasket Roads Regatta on August 9, 2023, from 5:30 PM to 9:30 PM in the vicinity of Georges Island and Rainford Island. The event will consist of approximately 35 vessels ranging from 24' to 45' in length. The person responsible for on scene safety can be reached at 617-803-8344. For more information, please contact Geoffrey Roth at 617-803-8344.

Chart 13267 30/52

TOWN RIVER – MASSACHUSETTS – TOWN RIVER REGATTA – REGATTA – The Town River Yacht Club is hosting the Town River Regatta in the Town River on **August 12, 2023**, from 8:00 AM to 3:00 PM. The event will consist of approximately 90 vessels ranging from 10' to 15' in length. The vessel responsible for on scene safety can be reached at 781-635-6759. For more information, please contact JB Swan at 781-635-6759.

Chart 13267

GRANITE PIER – MASSACHUSETTS – ROCKPORT ILLUMINATION FIREWORKS – FIREWORKS – The Rockport Illumination Fund is hosting the Rockport Illumination Fireworks on August 12, 2023, from 9:00 PM to 9:30 PM at Granite Pier, Rockport. The event will consist of a 30-minute fireworks display launched from Granite Pier in Rockport. The person responsible for on scene safety can be reached at 508-641-2992. For more information, please contact Timothy Collins at 508-641-2992.

Chart 13281 30/52

SECTOR SOUTHEASTERN NEW ENGLAND

MA- NANTUCKET BAY/LEWIS BAY- HYANNIS YACHT CLUB YOUTH INVITATIONAL-RACE/REGATTA

Mariners are advised that the **Hyannis Yacht Club Youth Invitational** is scheduled to be held in three (3) separate locations; the south side of Lewis Bay, the north side of Lewis Bay, and south of Hyannis Port Breakwater on Nantucket Sound Hyannis Harbor. The event will take place on **August 9 and August 10, 2023, from 9:30 a.m. to 3:00 p.m.** Expect up to 200 vessels, 6-13 ft in length. Mariners are advised to transit the area with extreme caution. Mariners may contact the person in charge by VHF channel 68/69 or phone at (508) 778-6100. Chart 13229

MA - NANTUCKET SOUND - 12 METRE REGATTA - RACE/REGATTA

Mariners are advised that the **Edgartown Yacht Club 12** Metre **Regatta** is scheduled to be held in the vicinity of Edgartown Outer Harbor in Vinyeard Sound and Nantucket Sound, MA. The event will take place from **August 10 through 13, 2023 from 9:00 a.m. to 5:00 p.m. each day.** Expect up to 5 sailing vessels, 65-75ft in length. Mariners are advised to transit to the area with extreme caution. Mariners may contact the person in charge by phone at (952) 201-5726.

Chart 13241

RI - NARRAGANSETT BAY - AROUND BEAVERTAIL SWIM - BAY SWIM

Mariners are advised that the Around Beavertail Swim is scheduled to begin in Mackerel Cove and finishing at Fort Getty, Jamestown, RI. The event will take place on **August 10, 2023 from 7:00 a.m. to 2:00 p.m.** Expect up to 4 swimmers and 5 safety vessels 12-24ft in length. Mariners are advised to transit to the area with caution. Mariners may contact the person in charge by phone at (401) 741-7193 or by marine radio on channel 16. Chart 13221

RI – NARRAGANSETT BAY – HINMAN MASTERS TEAM RACE – RACE/REGATTA

Mariners are advised that the **HINMAN MASTERS TEAM RACE** is scheduled to take place in the East Passage of Narragansett Bay between Rose and Goat Island, RI from **August 11 to August 13, 2023 from 10:00 a.m. to 5:00 p.m.** Expect up to 20 sailing vessels, 23ft in length. Mariners are advised to transit the area with extreme caution. Mariners may contact the person in charge by phone at (312) 402-2105. Chart 13221

RI – NARRAGANSETT BAY – SAFE HARBOR RACE WEEKEND – RACE/REGATTA

Mariners are advised that the **Safe Harbor Race Weekend** is scheduled to be held in the vicinity of East Passage, Narragansett Bay, and Rhode Island Sound, RI. The event will take place from **August 11 through August 13**, **2023 from 10:00 a.m. to 4:00 p.m.** Expect up to 60 sailing vessels, 30-130ft in length. Mariners are advised to transit to the area with caution. Mariners may contact the person in charge by phone at (401) 855-0945. Chart 13223

MA – SOUTH YARMOUTH – 2023 LEA TELESMANICK – RACE/REGATTA

Mariners are advised that the **2023** Lea Telesmanick is scheduled to be held in the vicinity of Nantucket Sound near Bass River in Yarmouth, MA. The event will take place on **August 12 and August 13, 2023 from 9:00 a.m. to 2:00 p.m. each day.** Expect up to 30 sailing vessels, 12ft in length. Mariners are advised to transit to the area with extreme caution. Mariners may contact the person in charge by phone at (914) 409-2706. Chart 13229

RI – NARRAGANSETT BAY – NARRAGANSETT BAY YACHTING ASSOCIATION JUNIOR RACE WEEK – RACE/REGATTA

Mariners are advised that the Narragansett Bay Yachting Association Junior Race Week is scheduled to be held in the vicinity of Rose Island and Goat Island, East Passage Narragansett Bay, RI. The event will take place on August 14 through 16, 2023 from 10:00 a.m. to 5:00 p.m. each day. Expect up to 85 sailing vessels, 8-14 ft in length. Mariners are advised to transit to the area with extreme caution. Mariners may contact the person in charge by phone at (516) 641-6217.

Chart 13221

MA – SIPPICAN HARBOR – BEVERLY JUNIOR REGATTA – RACE/REGATTA

Mariners are advised that the **Beverly Junior Regatta** is scheduled to be held in the vicinity of the outer harbor off Silvershell beach, Sippican Harbor, Marion, MA. The event will take place on **August 15 and 16, 2023 from 8:00 a.m. to 4:00 p.m. each day.** Expect up to 250 sailing vessels, 8-11 ft in length. Mariners are advised to transit to the area with extreme caution. Mariners may contact the person in charge by phone at (508) 843-3460. Chart 13230

RECURRING EVENTS

MA- NANTUCKET SOUND- EDGARTOWN YACHT CLUB SUMMER SERIES- RACE/REGATTA

Mariners are advised that the **Edgartown Yacht Club Summer** Series is scheduled to be held in the vicinity of Edgartown Outer Harbor, Nantucket Sound, MA. The event will take place from **June 28 to August 27, 2023, from 1:00 p.m. to 5:00 p.m.** Expect up to 30 vessels, 7-30 ft in length. Mariners are advised to transit to the area with extreme caution. Mariners may contact the person in charge by phone at (952) 201-5726. Chart 13238

MA-BUZZARDS BAY-WEDNESDAY NIGHT KNOCKABOUT SERIES-RACE/REGATTA

Mariners are advised that the **Wednesday Night Knockabout Series** is scheduled to be held in the vicinity Great Harbor, Woods Hole, MA. The event will take place from **June 28 to October 11, 2023, from 4:30 p.m. to 7:30 p.m.** Expect up to 12 vessels, 18 ft in length. Mariners are advised to transit to the area with extreme caution. Mariners may contact the person in charge by phone at (508) 548-4228 or on VHF Channel 13. Chart 13230

MA - VINEYARD SOUND - LADIES KNOCKABOUT RACE SERIES - RACE/REGATTA

Mariners are advised that the **Ladies Knockabout Race Series** is scheduled to be held in the vicinity of Woods Hole Yacht Club in Great Harbor, MA. The event will take place **every Thursday evening starting June 29 through October 12, 2023, from 4:30 p.m. to 7:30 p.m. each day.** Expect approximately 12 sailing vessels, 18ft in length. Mariners are advised to transit to the area with caution. Mariners may contact the person in charge by marine radio on VHF channel 13.

Chart 13235

RI – NARRAGANSETT BAY – 2023 ILYC SHIELDS WEDNESAY NIGHT SERIES – RACE/REGATTA

Mariners are advised that the **2023 Ida Lewis Yacht Club Wednesday Night Series** is scheduled to be held in the vicinity of Rose Island and Goat Island in Narragansett Bay, RI. The event will take place **every Wednesday from May 17 through September 20, 2023, from 5:30 p.m. to 7:30 p.m. each day.** Expect up to 25 vessels, 30ft in length. Mariners are advised to transit the area with extreme caution. Mariners may contact the person in charge by phone at (401) 486-5318.

Chart 13221

MA - BUZZARDS BAY - SUNDAY SUMMER RACES SERIES - RACE/REGATTA

Mariners are advised that the **Beverly Yacht Club Sunday Summer Racing Series** is scheduled to be held in the vicinity of Outer Sippican Harbor, Buzzards Bay, MA. The event will take place every **Sunday starting June 4 through August 27, 2023, from 1:00 p.m. to 5:00 p.m. each day.** Expect up to 20 sailing vessels, 15ft in length. Mariners are advised to transit the area with extreme caution. Mariners may contact the person in charge by cellphone at (508) 728-3357.

Chart 13229

RI – NARRAGANSETT BAY – SHIELDS ALOHA CUP SERIES – RACE/REGATTA

Mariners are advised that the **Shields Aloha Cup Series** is scheduled to be held in the East Passage of Narragansett Bay from Gould Island to Goat Island. The event will take place monthly on **June 4**, **July 16**, **August 20**, **and September 23**, **2023 from 1:30 p.m. to 6:00 p.m.** Expect 12 sailing vessels, 30ft in length. Mariners may contact the person in charge by cell phone at (401) 486-5318. Chart 13223

MA- BUZZARDS BAY - BEVERLY YACHT CLUB SUMMER SERIES RACING - SATURDAY SHIELDS 2023- RACE/REGATTA

Mariners are advised that the Beverly Yacht Club Summer Series Racing – Saturday Shields 2023 is scheduled to be held in the vicinity the Outer Sippican Harbor in Buzzards Bay, MA. The event will take place on Saturdays from **June 3 to August 26, 2023, from 1:00 p.m. to 5:00 p.m.** Expect up to 8 vessels, 30 ft in length. Mariners are advised to transit the area with extreme caution. Mariners may contact the person in charge by phone at (508) 728-3357.

Chart 13230

RI- NARRAGANSETT BAY - M32 MIDTOWN SERIES- RACE/REGATTA

Mariners are advised that the **M32 Midtown Series** is scheduled to be held in the vicinity of Halfway Rock in Narragansett Bay, RI. The event will take place from **June 2 to October 1, 2023, from 12:00 p.m. to 4:30 p.m.** Expect up to 12 vessels, 32 ft in length. Mariners are advised to transit the area with extreme caution. Mariners may contact the person in charge by phone at (413) 364-0067. Chart 13221

MA – BUZZARDS BAY – THURSDAY AFTERNOON LADIES RACE SERIES -<u>RACE/REGATTA</u>

Mariners are advised that the **Beverly Yacht Club Thursday Afternoon Ladies Race series** is scheduled to be held in the vicinity of Outer Sippican Harbor, Buzzards Bay, MA. The event will take place every Thursday from **June 1 through August 31, 2023 from 1:00 p.m. to 4:00 p.m. each evening.** Expect up to 10 sailing vessels, 15ft in length. Mariners are advised to transit the area with caution. Mariners may contact the person in charge by phone at (508) 728-3357.

Chart 13229

MA – BUZZARDS BAY – TUESDAY TWILIGHT RACE SERIES -RACE/REGATTA

Mariners are advised that the **Beverly Yacht Club Tuesday Twilight Race series** is scheduled to be held in Outer Sippican Harbor, Buzzards Bay, MA in the vicinity of Centerboard Shoal/Buzzards Bay. The event will take place every Tuesday from **June 1 through August 31, 2023 from 5:00 p.m. to 8:30 p.m. each evening.** Expect up to 16 sailing vessels, up to 30ft in length. Mariners are advised to transit the area with caution. Mariners may contact the person in charge by phone at (508) 728-3357.

Chart 13229

MA – BUZZARDS BAY – WEDNESDAY PHRF RACE SERIES – RACE/REGATTA

Mariners are advised that the **Beverly Yacht Club Wednesday PHRF Race Series** is scheduled to be held in the vicinity of Outer Sippican Harbor, Buzzards Bay, MA near Centerboard Shoal. The event will take place every Wednesday starting **May 31 through August 30, 2023, from 4:00 p.m. to 9:00 p.m. each day.** Expect approximately 24 sailing vessels, 26-54ft in length. Mariners are advised to transit the area with caution. Mariners may contact the person in charge by cell phone at (508) 728-3357. Chart 13235

RI – BRISTOL HARBOR – BRISTOL YACHT CLUB MILLARD RACE SERIES– RACE/REGATTA

Mariners are advised that the **Bristol Yacht Club Millard Race Series** is scheduled to be held in the vicinity of Mt. Hope Bridge, Sandy Point, East Potter's Cove, and West Poppasquash Neck in Bristol Harbor. The event will take place **every Wednesday from May 24 through September 6, 2023, from 5:00 p.m. to 7:00 p.m. each day.** Expect up to 45 vessels, 23-45ft in length. Mariners are advised to transit the area with extreme caution. Mariners may contact the person in charge by phone at (508) 245-1192. Chart 13221

RI – NARRAGANSETT BAY – 2023 IDA LEWIS YACHT CLUB J24 FLEET 50 THURSDAY NIGHT SERIES– RACE/REGATTA

Mariners are advised that the **2023 Ida Lewis Yacht Club J24 Fleet 50 Thursday Night Series** is scheduled to be held in the vicinity of Rose Island and Goat Island in Narragansett Bay, RI. The event will take place **every Thursday from May 25 through August 31, 2023, from 6:00 p.m. to 8:00 p.m. each day.** Expect up to 10 vessels, 24ft in length. Mariners are advised to transit the area with extreme caution. Mariners may contact the person in charge by phone at (401) 486-5318. Chart 13221

MA-BUZZARDS BAY - BEVERLY YACHT CLUB SUMMER SERIES RACING-RACE/REGATTA

Mariners are advised that the **Beverly Yacht Club Summer Series Racing Tuesday Twilight 2023** is scheduled to be held in the vicinity of outer Sippican Harbor in Buzzards Bay, MA The event will take place from **May 30 through August 29, 2023, between 4:00 p.m. to 9:00 p.m.** Expect up to 12 vessels, 12-15ft in length. Mariners are advised to transit the area with extreme caution. Mariners may contact the person in charge by phone at (401) 529-5699.

Chart 13221

MA – BUZZARDS BAY – TUESDAY NIGHT ONE DESIGN– RACE/REGATTA

Mariners are advised that the **Tuesday Night One Design** is scheduled to be held in the vicinity the Buzzards Bay. The event will take place **every Tuesday from May 23 through September 12, 2023, from 5:00 p.m. to 7:00 p.m. each day.** Expect up to 26 vessels, 8-26ft in length. Mariners are advised to transit the area with extreme caution. Mariners may contact the person in charge by phone at (508) 843-4426. Chart 13230

RI – NARRAGANSETT BAY – WICKFORD YACHT CLUB WEDNESDAY NIGHT RACING-RACE/REGATTA

Mariners are advised that the **Wickford Yacht Club Wednesday Night Racing** is scheduled to be held in the vicinity the Jamestown Bridge and Prudence Island in the West Passage of Narragansett Bay, RI. The event will take place **every Wednesday from May 17 through September 6, 2023, from 4:00 p.m. to 7:30 p.m. each day.** Expect up to 25 vessels, 17-50ft in length. Mariners are advised to transit the area with extreme caution. Mariners may contact the person in charge by phone at (617) 510-0384. Chart 13221

MA – BUZZARDS BAY – WEDNESDAY NIGHT PHRF RACING– RACE/REGATTA

Mariners are advised that the **Wednesday Night PHRF Racing** is scheduled to be held in the vicinity the Buzzards Bay. The event will take place **every Wednesday from May 17 through September 13, 2023, from 4:00 p.m. to 8:00 p.m. each day.** Expect up to 50 vessels, 50ft in length. Mariners are advised to transit the area with extreme caution. Mariners may contact the person in charge by phone at (508) 843-4426. Chart 13230

RI - RHODE ISLAND SOUND - MAINTENANCE

Mariners are advised that the Block Island Windfarm will be conducting maintenance at the Block Island Wind Farm tower B4 in approximate position 41 06' 53''N; 071 31' 16.18''W from **May 14 through August 1, 2023**. Vessels are requested to maintain 100 yards from the B4 tower while the Lift Boat RAM XV conducts maintenance. Mariners may contact the person in charge by marine radio on channel 13.

RI – NARRAGANSETT BAY – RHODE ISLAND YACHT CLUB TUESDAY SERIES – <u>RACE/REGATTA</u> Mariners are advised that the **Rhode Island Yacht Club Tuesday Series** is scheduled to be held in the vicinity of the Upper Providence River in Narragansett Bay, RI. The event will take place **every Tuesday from May 16 through September 19, 2023, from 6:00 p.m. to 8:30 p.m. each day.** Expect up to 15 vessels, 25-50ft in length. Mariners are advised to transit the area with extreme caution. Mariners may contact the person in charge by phone at (401) 941-0220. Chart 13221

RI – NARRAGANSETT BAY – JAMESTOWN YACHT CLUB WEEKLY RACE SERIES – RACE/REGATTA

Mariners are advised that the **Jamestown Yacht Club Weekly Race Series** is scheduled to be held in the vicinity of Prudence Island to Beavertail Light in Narragansett Bay, RI. The event will take place **every Tuesday from May 09 through August 29, 2023, between 5:00 p.m. to 8:30 p.m. each day.** Expect up to 55 vessels, 20-66ft in length. Mariners are advised to transit the area with extreme caution. Mariners may contact the person in charge by phone at (401) 782-7271 or by marine radio on channel 72. Chart 13223

SECTOR LONG ISLAND SOUND

NY - GREAT SOUTH BAY - BABYLON - Regatta

Mariners advised that Babylon Yacht Club Corinthian Series # 3 scheduled on Great South Bay near Babylon, NY. The event occurs **August 11, 2023**, from 7:00 p.m. to 9:00 p.m. Approximately (20) boats will be participating. Chart number: 12352. For event information contact: Craig Stueber; parrotheadstueby@msn.com

CT – THAMES RIVER – NEW LONDON – Regatta

Mariners advised that Thames Yacht Club Oscar Kerman Series is scheduled on the Thames River near New London, CT. The event occurs on Saturday, **August 12, 2023** from 10:00 a.m. to 5:00 p.m. Approximately (12) boats will be participating. Chart number: 12352. For event information contact: Jeff LaMothe; jlamothe@slamcoll.com

CT - NIANTIC RIVER -WATERFORD - Regatta

Mariners advised that Save the Hills/River Regatta is scheduled on the Niantic River near Waterford, CT. The event occurs on Saturday, **August 12, 2023** from 10:00 a.m. to 2:00 p.m. Approximately (40) boats will be participating. Chart number: 12372. For event information contact: Deb Moshier-Dunn; debm0727@hotmail.com

NY - GREAT SOUTH BAY - BAY SHORE - Regatta

Mariners advised that West Island Race scheduled on Great South Bay near Bay Shore, NY. The event occurs Saturday, **August 12, 2023** from 12:00 p.m. to 5:00 p.m. Approximately (20) boats will be participating. Chart number: 12352. For event information contact: Charles Margeson, <u>imarg0618@aol.com</u>.

NY - ATLANTIC OCEAN - BABYLON - Fireworks Display

Mariners advised that Town of Babylon Fireworks Display scheduled on Atlantic Ocean near Babylon, NY. The event occurs Saturday **August 12, 2023** from 9:00 p.m. to 10:30 p.m. Mariners transiting near the area are reminded to remain vigilant. Contact nearby vessels via VHF Channel 13/16. Approximately (1) boat will be participating. Chart number: 12352. For event information contact: Jeff Ward; jward@santorefireworks.com

CT -LONG ISLAND SOUND - NIANTIC - Fireworks Display

Mariners advised that Old Black Point Beach Fireworks Display scheduled on Long Island Sound near Niantic, CT. The event occurs Saturday **August 12, 2023** from 6:30 p.m. to 9:30 p.m. Mariners transiting near the area are reminded to remain vigilant. Contact nearby vessels via VHF Channel 13/16. Approximately (1) boat will be participating. Chart number: 12372. For event information contact: Denise Hall; denisebhall@comcast.net

CT - CONNECTICUT RIVER - ESSEX - Regatta

Mariners advised that Essex YC Women's Championship Series scheduled on Connecticut River near Essex, CT. The event occurs **Tuesday**, **August 15**, **2023** from 4:00 p.m. to 7:00 p.m. Approximately (12) boats will be participating. Chart number: 12372. For event information contact: Valerie Shickel, <u>vshickel@snet.net</u>.

RECURRING MARINE EVENTS

CT - LONG ISLAND SOUND - DARIEN - Regatta

Mariners advised that Noroton YC Saturday Racing scheduled on Long Island Sound near Darien, CT. The event occurs **every Saturday beginning May 20, 2023 through September 16, 2023** from 1:30 p.m. to 6:00 p.m. Approximately (25) boats will be participating. Chart number: 12364. For event information contact: Paul Steinborn, Pstein2851@aol.com.

CT - LONG ISLAND SOUND - DARIEN - Regatta

Mariners advised that Noroton YC Sunday Racing scheduled on Long Island Sound near Darien, CT. The event occurs **every Sunday beginning May 21, 2023 through October 10, 2023** from 11:30 a.m. to 5:30 p.m. Approximately (30) boats will be participating. Chart number: 12364. For event information contact: Paul Steinborn, Pstein2851@aol.com.

NY - MORICHES BAY - REMSENBURG - Regatta

Mariners advised that Westhampton Yacht Squadron Summer Series scheduled on Moriches Bay near Remsenburg, NY. The event occurs **Monday through Friday from May 20, 2023, to August 26, 2023**, from 9:00 a.m. to 4:00 p.m. Approximately (40) boats will be participating. Chart number: 12352. For event information contact: Jim Schultz; cptjim3@aol.com.

CT - THAMES RIVER - NEW LONDON - Regatta

Mariners advised that Thames Yacht Club Weds Night Racing Series is scheduled on the Thames River near New London, CT. The event **occurs on Wednesdays beginning June 7, 2023, to September 6, 2023**, from 5:00 p.m. to 8:00 p.m. Approximately (12) boats will be participating. Chart number: 12352. For event information contact: Jeff LaMothe; jlamothe@slamcoll.com

NY - GREAT SOUTH BAY - SAYVILLE - Regatta

Mariners advised that Sunday Pursuit Series scheduled on Great South Bay near Sayville, NY. The event occurs **every Sunday from June 4, 2023 thru Sunday September 17, 2023** from 1:00 p.m. to 5:00 p.m. Approximately (5) boats will be participating. Chart number: 12352. For event information contact: Ted Cremer, teremer@optonline.net.

CT- CONNECTICUT RIVER- STONINGTON- Regatta

Mariners advised that Stonington Harbor Yacht Club Ladies Sailing scheduled on Long Island Sound near Stonington, CT. The event occurs **every Thursday from May 25, 2023, to October 5, 2023**, from 5:00 p.m. to 7:00 p.m. Approximately (10) boats will be participating. Chart number: 12372. For event information contact: Monica Hallisey office@shyc.us

CT - LONG ISLAND SOUND - DARIEN - Regatta

Mariners advised that Noroton YC Team Racing scheduled on Long Island Sound near Darien, CT. The event occurs **every Thursday beginning May 25, 2023 through September 14, 2023** from 6:00 p.m. to 9:00 p.m. Approximately (15) boats will be participating. Chart number: 12364. For event information contact: Paul Steinborn, Pstein2851@aol.com.

NY - PORT JEFFERSON HARBOR - Port Jefferson - Regatta

Mariners advised that PJYC Tuesday Evening Race Series scheduled on Port Jefferson Harbor near Port Jefferson, NY. The event occurs **every Tuesday May 30, 2023 through August 29, 2023** from 7:00 p.m. to 9:00 p.m. Approximately (15) boats will be participating. Chart number: 12363. For event information contact: David Hubbard, davechub@gmail.com.

NY - GREAT SOUTH BAY - BAY SHORE - Regatta

Mariners advised that Bay Shore Invitational Race scheduled on Great South Bay near Bay Shore, NY. The event occurs **every Tuesday May 30, 2023** through October 10, 2023 from 7:00 p.m. to 8:30 p.m. Approximately (20) boats will be participating. Chart number: 12352. For event information contact: Charles Margeson, jmarg0618@aol.com.

CT - CONNECTICUT RIVER - ESSEX - Regatta

Mariners advised that Essex YC Spinnaker Series scheduled on Connecticut River near Essex, CT. The event occurs every Thursday beginning June 1, 2023 to September 14, 2023 from 5:00 p.m. to 7:00 p.m. Approximately (12) boats will be participating. Chart number: 12372. For event information contact: Valerie Shickel, <u>vshickel@snet.net</u>.

CT - CONNECTICUT RIVER - ESSEX - Regatta

Mariners advised that Essex YC Women's Day Classes scheduled on Connecticut River near Essex, CT. The event occurs **every Monday beginning June 5, 2023 to September 11, 2023** from 10:00 a.m. to 12:00 p.m. Approximately (12) boats will be participating. Chart number: 12372. For event information contact: Valerie Shickel, vshickel@snet.net.

CT - CONNECTICUT RIVER - ESSEX - Regatta

Mariners advised that Essex YC Women's Evening Classes scheduled on Connecticut River near Essex, CT. The event occurs **every Monday beginning June 5, 2023 to September 11, 2023** from 5:00 p.m. to 7:00 p.m. Approximately (12) boats will be participating. Chart number: 12372. For event information contact: Valerie Shickel, yshickel@snet.net.

CT - CONNECTICUT RIVER - ESSEX - Regatta

Mariners advised that Essex YC Junior Sailing scheduled on Connecticut River near Essex, CT. The event occurs every Friday beginning **June 9, 2023 to September 15, 2023** from 5:00 p.m. to 7:00 p.m. Approximately (12) boats will be participating. Chart number: 12372. For event information contact: Valerie Shickel, vshickel@snet.net.

CT - CONNECTICUT RIVER - ESSEX - Regatta

Mariners advised that Essex YC Learn to Sail scheduled on Connecticut River near Essex, CT. The event occurs every Wednesday beginning **June 7, 2023 to September 13, 2023** from 5:00 p.m. to 7:00 p.m. Approximately (12) boats will be participating. Chart number: 12372. For event information contact: Valerie Shickel, <u>vshickel@snet.net</u>.

CT- LONG ISLAND SOUND- Guilford- Regatta

Mariners advised that Sachems Head Yacht Club Saturday Racing scheduled on Long Island Sound near Guilford, CT. The event occurs **June 17, 2023 to September 2, 2023** from 9:00 a.m. to 6:00 p.m. Approximately (20) boats will be participating. Chart number: 12372. For event information contact: Dan Fisher ddustinfisher@gmail.com

CT - LONG ISLAND SOUND - DARIEN - Regatta

Mariners advised that Noroton YC Junior Sailing Program scheduled on Long Island Sound near Darien, CT. The event occurs Monday through Friday beginning **June 19, 2023 through August 11, 2023** from 8:00 a.m. to 5:00 p.m. Approximately (60) boats will be participating. Chart number: 12364. For event information contact: Paul Steinborn, Pstein2851@aol.com.

CT - MYSTIC RIVER - MYSTIC - Regatta

Mariners advised that Ram Island Yacht Club Junior Sailing scheduled on Mystic River near Mystic, CT. The event occurs Monday through Friday beginning **June 19, 2023 through August 11, 2023** from 8:00 a.m. to 4:00 p.m. Approximately (20) boats will be participating. Chart number: 12358. For event information contact: Robert Warn; robwarn@yahoo.com

CT - LONG ISLAND SOUND - DARIEN - Regatta

Mariners advised that Noroton YC Informal Racing scheduled on Long Island Sound near Darien, CT. The event occurs every Friday beginning **June 23, 2023 through September 8, 2023** from 6:00 p.m. to 9:00 p.m. Approximately (10) boats will be participating. Chart number: 12364. For event information contact: Paul Steinborn, Pstein2851@aol.com.

NY- GREAT SOUTH BAY- NARRASKETUCK- Regatta

Mariners advised that Narrasketuck Yacht Club Junior Training scheduled on Great South Bay near Narrasketuck, NY. The event occurs Monday through Friday beginning **June 26, 2023, to August 18, 2023,** from 9:00 a.m. to 4:30 p.m. Approximately (10) boats will be participating. Chart number: 12352. For event information contact: Ed Smith; edsmith727@aol.com

CT - LONG ISLAND SOUND - DARIEN - Regatta

Mariners advised that Noroton YC Learn to Sail scheduled on Long Island Sound near Darien, CT. The event occurs every Tuesday and Wednesday beginning June 27, 2023 through August 16, 2023 from 11:30 a.m. to 7:30 p.m. Approximately (10) boats will be participating. Chart number: 12364. For event information contact: Paul Steinborn, Pstein2851@aol.com.

CT - LONG ISLAND SOUND - DARIEN - Regatta

Mariners advised that Noroton YC Women's Sailing scheduled on Long Island Sound near Darien, CT. The event occurs every Wednesday beginning **June 28, 2023 through September 27,** 2023 from 11:30 a.m. to 7:30 p.m. Approximately (30) boats will be participating. Chart number: 12364. For event information contact: Paul Steinborn, Pstein2851@aol.com.

NY – GREAT SOUTH BAY – BABYLON – Regatta

Mariners advised that Babylon Yacht Club Jr. Sailing Program scheduled on Great South Bay near Babylon, NY. The event occurs **Monday through Thursday beginning June 26, 2023 to August 11, 2023** from 8:00 a.m. to 2:00 p.m. Approximately (20) boats will be participating. Chart number: 12352. For event information contact: Craig Stueber; parrotheadstueby@msn.com

NY - GREAT SOUTH BAY - SAYVILLE - Regatta

Mariners advised that Thursday Twilight Sailing scheduled on Great South Bay near Sayville, NY. The event occurs **every Thursday from June 8, 2023 thru Thursday September 21, 2023** from 6:00 p.m. to 8:00 p.m. Approximately (7) boats will be participating. Chart number: 12352. For event information contact: Ted Cremer, tcremer@optonline.net.

NY – GREAT SOUTH BAY – BAY SHORE – Regatta

Mariners advised that Babylon Twilight Race scheduled on Great South Bay near Bay Shore, NY. The event occurs every other Thursday beginning **June 1, 2023 through September 7, 2023** from 6:30 p.m. to 8:30 p.m. Approximately (20) boats will be participating. Chart number: 12352. For event information contact: Charles Margeson, jmarg0618@aol.com.

NY - GREAT SOUTH BAY - SAYVILLE - Regatta

Mariners advised that Tuesday Twilight Sailing scheduled on Great South Bay near Sayville, NY. The event occurs Every Tuesday from **June 6**, **2023 until Tuesday September 19**, **2023** from 9:00 p.m. to 8:00 p.m. Approximately (7) boats will be participating. Chart number: 12352. For event information contact: Ted Cremer, tcremer@optonline.net.

CT- LONG ISLAND SOUND- Guilford- Regatta

Mariners advised that Sachems Head Yacht Club Wednesday Racing scheduled on Long Island Sound near Guilford, CT. The event occurs **Wednesday**, **July 5**, **2023 to Wednesday September 6**, **2023** from 5:00 p.m. to 7:30 p.m. Approximately (20) boats will be participating. Chart number: 12372. For event information contact: Dan Fisher ddustinfisher@gmail.com

SECTOR NEW YORK

HUDSON RIVER

(North of the George Washington Bridge to Whitehall Narrows)

NY - HUDSON RIVER- SOUTH NYACK- TARRYTOWN - Swim

Mariners are advised that the Lighthouse Swim event is scheduled for **Saturday**, **September 10**, **2023 from 8:45 a.m. to 11:45 a.m.** within the waters of the Hudson River. Approximately 150 swimmers, assisted by kayakers, power-driven vessels, and local law enforcement will transit from the western portion of the Village of Nyack Memorial Park, NY, proceeding eastward to Kingsland Park, Sleepy Hollow, NY, where the swimmers will egress. Mariners are requested to operate with extreme caution within the vicinity of the support craft and proceed at no wake speed near event participants. Interested mariners may contact the Swim Organizer on marine band radio channel 6 VHF-FM.

Chart 12346, 12343 LNM 12/23 (CGD1)

NY - HUDSON RIVER - NEWBURGH - Sailing Regatta

Mariners are advised that a regatta is scheduled to be held on the Hudson River in the vicinity of Newburgh NY, beginning **May 7, 2023 through October 8, 2023**. Races will occur on **Saturdays and Sundays** between 1:30 p.m. and 4:30 p.m. approximately 30 sailboats (12-36 feet in length) will participate on short-distance courses. Interested mariners may contact the Principal Race Officer on marine band radio channel 72 VHF-FM. Chart 12343 LNM 15/23 (CGD1)

NY - HUDSON RIVER - NEWBURGH - Sailing Regatta

Mariners are advised that a regatta is scheduled to be held on the Hudson River in the vicinity of Newburgh NY, beginning **May 10,2023 through September 27, 2023**. Races will occur on **Wednesdays** between 6:00 p.m. and 9:00 p.m. approximately 30 sailboats (12-36 feet in length) will participate on short-distance courses. Interested mariners may contact the Principal Race Officer on marine band radio channel 72 VHF-FM. Chart 12343 LNM 15/23 (CGD1)

NY – HUDSON RIVER – NEWBURGH - Sailing Regatta

Mariners are advised that a regatta is scheduled to be held on the Hudson River in the vicinity of Newburgh NY, beginning **Labor Day**, **September 4**, **2023**. Races will occur on **Monday** between 1:30 p.m. and 4:30 p.m. approximately 30 sailboats (12-36 feet in length) will participate on short-distance courses. Interested mariners may contact the Principal Race Officer on marine band radio channel 72 VHF-FM. Chart 12343 LNM 15/23 (CGD1)

UPPER NEW YORK BAY

(North of the Verrazano Bridge including Hudson River north to George Washington Bridge, East River West of the Throgs Neck Bridge)

NEW YORK, NY - EAST RIVER - SAFETY ZONE - Fireworks

Mariners are advised that a safety zone will be enforced for a fireworks display, scheduled to be held on the East River, **August 11, 2023, from 9:30 p.m. until 10:00 p.m.** The two fireworks barges will be located near pier 17 in approximate position 40° 42'06" N, 74° 00' 07" W and 40° 42'08" N, 74° 00' 02" W (NAD 83). The Safety Zone will encompass all waters within a 200-yard radius from each barge. Vessels may not enter, remain in, or transit through the Safety Zone during the enforcement period unless authorized by the Coast Guard Captain of the Port. Other Federal, State and local agencies may assist these personnel in the enforcement of the Safety Zone. Chart 12335. LNM 29/23 (CGD01)

NEW YORK, NY – UPPER BAY – EAST RIVER/HARLEM RIVER/HUDSON RIVER – Swim

Mariners are advised that multiple swim events are scheduled from **June 2**, **through October 29**, **2023**, **between 08:00 a.m.** – **06:30 a.m.** navigating around Manhattan, NY. Approximately two to five participating swimmers will be assisted by several power-driven vessels and a kayak. The swim events will begin at Pier A in Battery Park and Mill Rock, Manhattan, proceed up the East River, Harlem River down the Hudson River and end their perspective start positions. Interested mariners may contact the Principal Swim Safety Officer on marine band radio channels 6 VHF-FM. Chart 12335, 12339, 12341. LNM 28/23 (CGD01)

NY/NJ – UPPER/LOWER NY BAY – SANDY HOOK – Swim

Mariners are advised that the Ederle Burke swim event is scheduled for **September 27, between 11:00 a.m. and 5:00 p.m.** Three swimmers, assisted by various support vessels and kayaks will transit from Battery Park in Manhattan, through the Buttermilk Channel along the Brooklyn side of the Harbor, then cross the shipping channel in the Narrows north of the Verrazano Bridge and then stay on the outside of the channel as they transit in a straight line to Sandy Hook, NJ, where swimmers will egress. Mariners are urged to stay at a safe distance from the swim event and transit at a low wake speed while in the vicinity of this event. Interested mariners may contact the Swim Organizer on marine band radio channel 6 VHF-FM.

Chart 12327 LNM 23/23 (CGD01)

NY/NJ – UPPER/LOWER NY BAY – GOVERNORS ISLAND, NY – SANDY HOOK, NJ

— <u>Swim</u> Mariners are advised that swim events are scheduled for June 30, July 30, August 13, August 20, and September 16 from 8 a.m. until 6 p.m. Approximately four swimmers with multiple support craft will transit from the southern tip of Governors Island, NY, and proceed south through The Narrows, concluding at Sandy Hook, NJ. Interested mariners may contact the Principal Swim Safety Officer on marine band radio channels 6 VHF-FM. Chart 12327 LNM 24/23 (CGD1)

NY – UPPER/LOWER NY BAY – CONEY ISLAND – RED HOOK – <u>Swim</u> Mariners are advised that swim events are scheduled **for July 29**, **August 12**, **August 26**, **September 9**, **September 23**, **October 7**, **October 21**, at various times as stipulated in the table below. Approximately four swimmers with multiple support craft will transit from Coney Island Pier, NY, and proceed north-west through The Narrows, concluding at Valentino Pier, Red Hook, NY. Interested mariners may contact the Principal Swim Safety Officer on marine band radio channels 6 VHF-FM. Chart 12327 LNM 30/23 (CGD1)

Date	Start time	Finish
Saturday 7/29/2023	12:00 pm	6:00 pm
Saturday 8/12/2023	1:00 pm	6:00 pm
Saturday 8/26/2023	11:00 am	5:00 pm
Saturday 9/9/2023	10:00 am	4:00 pm
Saturday 10/7/2023	10:00 am	4:00 pm
Saturday 10/21/2023	9:00 am	3:00 pm

NY/NJ - UPPER BAY - ELLIS ISLAND/GOVERNORS ISLAND - Regatta

Mariners are advised that a weekly reoccurring regatta is scheduled on the New York Harbor, Upper Bay, New York, every **Tuesday** from **May 16, 2023 until October 10, 2023, at 6:30 pm until 8:00 pm**. Approximately 15 sailing vessels will maneuver on various courses on the Upper Bay, between Ellis Island and Governors Island. Interested mariners may contact the race coordinator on VHF-FM Channel 68 during the scheduled regattas for further information.

Chart 12327. LNM 19/23(CGD1)

NY/NJ - UPPER BAY - ELLIS ISLAND/GOVERNORS ISLAND - Regatta

Mariners are advised that a weekly reoccurring regatta is scheduled on the New York Harbor, Upper Bay, New York, every **Wednesday** from **May 17, 2023 until October 11, 2023, at 6:30 pm until 8:00 pm.** Approximately 15 sailing vessels will maneuver on various courses on the New York Harbor, Upper Bay between Ellis Island and Governors Island. Interested mariners may contact the race coordinator on VHF-FM Channel 68 during the scheduled regattas for further information.

Chart 12327. LNM 19/23(CGD1)

NY/NJ - UPPER BAY - ELLIS ISLAND/GOVERNORS ISLAND - Regatta

Mariners are advised that a weekly reoccurring regatta is scheduled on the New York Harbor, Upper Bay, New York, every **Thursday** from **May 18, 2023 until October 12, 2023, at 6:30 pm until 8:00 pm**. Approximately 10 sailing vessels will maneuver on various courses on the Upper Bay between Ellis Island and Governors Island. Interested mariners may contact the race coordinator on VHF-FM Channel 68 during the scheduled regattas for further information.

Chart 12327. LNM 19/23

NY/NJ - UPPER/LOWER NY BAY - GOVERNORS ISLAND - SANDY HOOK- Swim

Mariners are advised that swim events are scheduled for June 17, July 3, July 30, August 13, August 20, and September 16 from 8 a.m. until 6 p.m. Approximately four swimmers with multiple support craft will transit from the southern tip of Governors Island, NY, and proceed south through The Narrows, then conclude at Sandy Hook, NJ. Interested mariners may contact the Principal Swim Safety Officer on marine band radio channels 6 VHF-FM.

Chart 12327 LNM 17/23 (CGD1)

NY - UPPER NEW YORK HARBOR - Sailing Regatta

Mariners are advised that a regatta is scheduled to be held every Wednesday on the Upper New York Harbor south of Governors Island, near Morris Canal Inlet, on **April 26 - September 13**, **2023. Races will occur between 6:00 p.m. and 9:00 p.m.** approximately 30 sailboats (28-50 feet in length) and motorized support vessels will participate on consecutive Wednesdays. Interested mariners may contact the Principal Race Officer on marine band radio channel 63 VHF-FM.

Chart 12335 LNM 12/23 (CGD1)

NY - UPPER NEW YORK HARBOR - Sailing Regatta

Mariners are advised that a sailing regatta is scheduled to be held in the Upper New York Harbor south of Governors Island, near Bay ridge Flats, beginning April 26, 2023 through October 23, 2022, on every Wednesday and Thursday between the hours of 6:00 p.m. to 9:00 p.m.; on Saturdays and Sundays from 12:00 p.m. to 5:00 p.m. Approximately 13 sailboats, 24-26 feet in length, with multiple motorized support vessels will participate. Interested mariners may contact the Principal Race Officer on marine band radio channel 71 VHF-FM.

Chart 12343 LNM 12/23 (CGD1)

NY- UPPER BAY - LIBERTY ISLAND- Swim

Mariners are advised that the Statue of Liberty Swim event is scheduled for **Saturday**, **August 12**, **2023 from 8:00 a.m. to 10:00 a.m**. Approximately 50 swimmers, assisted by three power driven vessels and 15 kayaks, will swim around Liberty Island in a counter clockwise motion starting and finishing at red buoy #4 just outside of the security zone. Interested mariners may contact the Swim Organizer on marine band radio channel 6 VHF-FM. Chart 12335 LNM 12/23 (CGD1)

NY- UPPER AND LOWER BAY - Swim

Mariners are advised that the Rose Pitonof Swim event is scheduled for **Saturday, August 26, 2023 from 6:00 a.m. to 12:00 p.m.** approximately 6 swimmers, assisted by 6 power driven vessels and 6 kayaks will transit beginning in the East River from Skyport Marina, Manhattan and finish at Steeplechase Pier, Coney Island where swimmers will egress. Interested mariners may contact the Swim Organizer on marine band radio channel 6 VHF-FM. Chart 12335 LNM 12/23 (CGD1)

NY/NJ - HUDSON RIVER - UPPER BAY - Swim

Mariners are advised that the Liberty to Freedom Swim event is scheduled for **Saturday**, **September 9**, **2023 from 12:00 p.m. to 2:00 p.m.** approximately 30 swimmers, assisted by three power driven vessels and 30 kayaks will transit from the Hudson River through the Upper Bay to the Statue of Liberty. The swim begins at South Cove, Manhattan crossing into the New Jersey side of the Hudson River, and south through the Upper Bay to the Statue of Liberty where swimmers will egress. Interested mariners may contact the Swim Organizer on marine band radio channel 6 VHF-FM.

Chart 12327 LNM 12/23 (CGD1)

NY/NJ - UPPER BAY- Navy Seal Swim

Mariners are advised that a safety zone will be enforced for the Navy SEAL Swim on the New York Harbor, Upper Bay, August 19, 2023, from approximately 7:30 a.m. until 11:30 a.m. with a rain date of August 20, 2023, from approximately 8 a.m. until noon. Approximately 250 swimmers and various support vessels will transit from Liberty State Park, NJ, to a barge anchored southeast of Liberty Island, thence to a barge in the vicinity of Ellis Island, and then cross the main channel toward South Cove, Manhattan, NY, where the swimmers will egress. Mariners may not enter, remain in, or transit through the Safety Zone unless authorized by the Coast Guard Captain of the Port New York or a designated representative. Other Federal, State and local agencies may assist these personnel in the enforcement of the Safety Zone. Interested mariners may monitor VHF Channel 16 during the duration of the event.

Chart 12327 LNM 29/23 (CGD1)

NY – LONG ISLAND SOUND, UPPER BAY, EAST RIVER, HUDSON RIVER, HARLEM RIVER - $\underline{\text{Marine}}$ $\underline{\text{Event}}$

Mariners are advised that a marine event is scheduled to occur on **August 26, 2023, with a rain date of August 27, 2023 from noon until 5 p.m.** Approximately 30 vessels are expected to transit from Port Washington on the Long Island Sound toward the East River, up the Hudson River, through the Harem River, and back to the point of origin. Participants will transit at speeds up to 60kts. Mariners are urged to exercise caution in the vicinity of the event. Chart 12300. LNM 12/23 (CGD1)

NY - NEW YORK HARBOR - UPPER BAY - Sailing Regatta

Mariners are advised that a regatta is scheduled to be held on the New York Harbor, Upper Bay, between the areas of Bay Ridge Flats, Robbins Reef, and Ellis Island, on **September 9th and 10th, 2023, from 9 a.m. until 3 p.m.** Approximately 30 sailboats, (26-50 feet in length) along with and multiple support vessels will participate. Interested mariners may contact the Principal Race Officer on VHF Channel 63. Chart 12327 LNM 14/23 (CGD1)

LOWER NEW YORK BAY

(South of the Verrazano Bridge, west of Arverne, Rockaway Beach)

NY - LOWER NY BAY - CONEY ISLAND BEACH - Fireworks Display

Mariners are advised that a firework display has been scheduled to be held over the waters of Lower NY Bay from Coney Island Beach. The display will occur weekly every Friday starting **June 23 through September 8, 2023 between 9:30 p.m. and 10:30 p.m.** on Coney Island Beach, Brooklyn, New York between West 10th and West 12th Street. Mariners are advised to keep a safe distance of 150 yards from the shore launch site. Charts 12327, 12402 LNM 20/23 (CGD1)

NY - LOWER NY BAY - CONEY ISLAND BEACH - Fireworks Display

Mariners are advised that a firework display has been scheduled to be held over the waters of Lower NY Bay from Coney Island Beach. The display will occur weekly every Friday starting **June 23 through September 8, 2023 between 9:30 p.m. and 10:30 p.m.** on Coney Island Beach, Brooklyn, New York between West 10th and West 12th Street. Mariners are advised to keep a safe distance of 150 yards from the shore launch site. Charts 12327, 12402 LNM 19/23 (CGD1)

NY/NJ-LOWER NY BAY - RARITAN BAY - Sailing Regatta

Mariners are advised that regattas are scheduled to be held on Raritan Bay, in the vicinity North of Raritan Yacht Club and Great Beds Lighthouse. Races will take place every **Wednesday**, **Friday**, **most Saturdays**, **and Holidays from May 3**, **through October 18**, **2023** at various times stipulated in the table below. Approximately 30 sailboats 19-45 feet in length will participate in short-distance courses. Interested mariners may contact the Principal Race Officer on marine band radio channel 71 and 9 VHF-FM. Chart 12331. LNM 16/23 (CGD1)

Date	Start time	Finish
Wednesdays	5:45 pm	8:30 pm
Fridays	6:15 pm	8:30 pm
Saturdays	3:00 pm	6:00 pm
Sunday 6/18/2023 & 7/23/2023	2:30 pm	5:00 pm
Tuesday 7/4/2023	1:00 pm	5:00 pm
Monday 9/4/2023	1:00 pm	3:00 pm

NY/NJ-LOWER NY BAY - RARITAN BAY - Sailing Regatta

Mariners are advised that Raritan Yacht Club Frostbiting Series is scheduled to be held on Raritan Bay, in the vicinity North of Raritan Yacht Club and Great Beds Lighthouse. Races will take place every **Saturday, starting November 04, 2023, through December 30, 2023 from 11:00 am to 2:00 pm.** Approximately 30 sailboats 19-45 feet in length will participate in short-distance courses. Interested mariners may contact the Principal Race Officer on marine band radio channel 71 and 9 VHF-FM.

Chart 12331. LNM 16/23 (CGD1)

NY - ROCKAWAY INLET/CONEY ISLAND CHANNEL - BREEZY POINT, NY - Swim

Mariners are advised that the Breezy Point 5K swim event is scheduled for August 19, 2023 between 10:00 a.m. and 2:00 p.m. Fifty swimmers, assisted by various support vessels and kayaks will transit from Breezy Point Lighthouse in the Rockaways, crossing the Rockaway Inlet and Coney Island Channel to Manhattan Beach Park, transit along the shoreline toward Brighton Beach and ends in the vicinity of the New York Aquarium, where swimmers will egress. Mariners are urged to stay at a safe distance from the swim event and transit at a low wake speed, while in the vicinity of this event. Interested mariners may contact the Swim Organizer on marine band radio channel 6 VHF-FM.

Chart 12327 LNM 26/23 (CGD01)

LONG ISLAND SOUND

(East of Throgs Neck Bridge to west of Matinecock Point)

NEW YORK, NY - LONG ISLAND SOUND -Fireworks

Mariners are advised that a land-based fireworks display is scheduled on the southern shore of Manursing Island, Rye New York, from 9:15 p.m. until 9:30 on May 28th, June 19th, July 3rd, July 4th, and September 3rd, with a rain date on the following day of each scheduled display. The launch site is located on land in approximate position 40° 57' 44.68" N, 73° 40' 21.52" W, approximately 135 feet from the shore. The fallout radius will encompass all waters within a 240 yard from the launch site.

Chart 12367, LNM 25/23 (CGD1)

NY - LONG ISLAND SOUND - EASTCHESTER BAY - Sailing Regatta

Mariners are advised that a sailing regatta is scheduled to be held every Wednesday on the Long Island Sound in the vicinity of Eastchester Bay, City Island, and the Throgs Neck Bridge beginning **May 17, 2023 through September 6, 2023, from 6:30 p.m. until 9:00 p.m.** Approximately 35 sailboats (25-45 feet in length) will participate in short-distance races on the Western Long Island Sound. Several white flashing private aids will be temporarily placed at various locations throughout the race route. Interested mariners may contact the Principal Race Officer on marine band radio channel 72 VHF-FM during the event.

Chart 12366. LNM 22/23 (CGD1)

NEW JERSEY

(North of Long Branch)

Encl 5

NJ – SHREWSBURY RIVER – SEA BRIGHT – Fireworks Display

Mariners are advised that a land-based fireworks display will take place in the vicinity of the Shrewsbury River near Sea Bright, NJ, on **August 22, 2023** between the hours of **09:00 p.m. and 9:30 p.m.** The fireworks will be located in approximate position 40°22'15"N, 73°58'22"W (NAD 1983). Mariners are advised to remain vigilant while transiting the area.

Chart 12325. LNM 18/23 (CGD1)

NJ - BAYONNE - NEWARK BAY - Kayak Event

Mariners are advised that a kayak paddle event is scheduled for **September 16,2023, between 10:00 a.m. and 3:00 p.m.** held on Newark Bay between Rutkowski Park and the G. Thomas Domenico Park, Bayonne, NJ. Approximately 21 kayaks will participate in this paddle event. Numerous event support boats along with local enforcement and rescue vessels will be on scene to assist.

Chart 12333 LNM 31/22 (CGD1)

NEW JERSEY – LAURENCE HARBOR – Land Based Fireworks

Mariners are advised that a land-based fireworks display is scheduled near Laurence Harbor Beach, NJ from **9:00** p.m. until **9:30** p.m. on August **12, 2023**. The launch site is located on land in approximate position 40°27'44.0"N 74°15'00.3"W. The fallout radius will encompass all waters within 800 feet from the launch site. Chart 12331, LNM 32/23 (CGD01)

For Sector New York Marine Events information, reference our web link: http://homeport.uscg.mil/newyork > Waterways Management > 02 Marine Events and Firework Displays or email D01-SMB-SecNY-SPW-MarineEvents@uscg.mil . Additional contacts at Sector New York: MST1 Hughes, Melanie.a.hughes1@uscg.mil (718) 354-4352

REPORTED UNEXPLODED ORDANCES (UXO)

Updated 8/8/2023. New information highlighted in Yellow

The Coast Guard advertises this information through local, Sector Broadcast Notice to Mariners (BNMs) and through the weekly, First Coast Guard District LNM. BNMs are additionally available directly to mariners by email sign-up at the CG Navigation Center Web Site (Subscribe to Our RSS Feeds | Navigation Center (uscg.gov). Once identified NOAA will then chart the UXO location so they are available on electronic navigation chart updates. Information on proper reporting and safety procedures for UXOs can be found here.

RI- NARRANGANSETT BAY - WEST PASSAGE – UNEXPLODED ORDNANCE-UPDATE 9/2/2022

Sixteen (16) unexploded ordnances have been located via survey in Narragansett Bay – West Passage in positions:

(1.) 41-27-7.68N 071-24-35.64W; (2.) 41-27-25.74N 071-24-38.94W; (3.) 41-27-33.60N 071-24-38.34W (4.) 41-24-49.80N 071-22-58.14W (5.) 41-26-40.32N 071-24-42.54W (6.) 41-26-34.44N 071-24-8.22W; (7.) 41-26-00.18N 071-24-30.48W; (8.) 41-28-00.96N 071-24-28.68W; (9.) 41-24-43.74N 071-214.44W; (10.) 41-24-56.52N 071-21-59.64W; (11.) 41-24-52.62N 071-23-43.62W; (12.) 41-27-38.880N 071-24-6.978W; (13.) 41-26-4.324N 071-24-30.591W; (14.) 41-27-36.236N 071-24-37.026N; (15.)41-26-44.709N 071-24-38.974W; (16.) 41-24-45.927N 071-21-39.508W. Mariners are urged to avoid the ordnances and transit the area with caution.

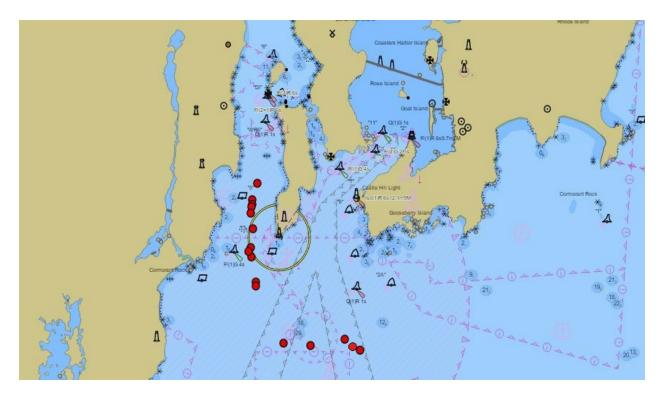


Chart 13223 LNM 27/22

ATLANTIC OCEAN- 22 MILES SOUTHEAST OF BLOCK ISLAND – UNEXPLODED ORDNANCE

An unexploded ordnance has been located via survey in 22 miles southeast of Block Island in position, 41-58-32.182N 071-11-13.534W, in approximately depth of 54 meters (see chartlet). Mariners are urged to avoid the ordnance and transit the area with caution.



Chart 13223 LNM 36/22

ATLANTIC OCEAN-SOUTH OF MARTHA'S VINEYARD

One unexploded ordnance has been located approximately 18NM south of Martha's Vineyard in position 41-04.044N, 070-26.470W in approximately, 41 meters of water. Mariners are urged to avoid the ordnance and transit the area with caution.



Chart 13006 LNM 27/22

Encl. 6

Don't Forget

- · Munitions are dangerous and may not be easily recognizable!
- · Avoid operational and former military ranges, and disposal areas!
- · Do not bring munitions on-board!
- Never bring a munition into port, unless directed to do so by USCG!

Follow the 3Rs

Recognize

When you may have encountered a munition and that munitions are dangerous.

Retreat

If you know or suspect you have encountered a munition, carefully return it to the water or secure it and keep the crew away from the immediate area.

Report

Immediately notify the USCG of the vessel's or munition's location and provide a description of the munition.

Emergency contacts:

- In port: Call 911
- At sea: Use Channel 16 (156.800 MHz)



Insert contact information here

For additional information call
U.S. Army Technical Center for Explosives Safety
at (918) 420-8919

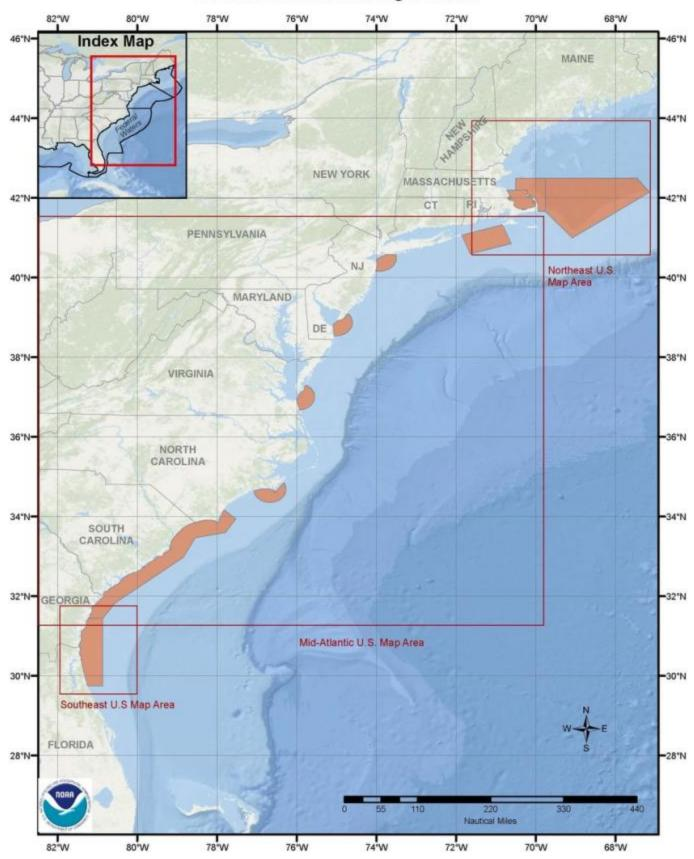
or see

the US Army's UXO Safety Education website www.denix.osd.mil/uxo

July 2013

Encl. 7

Ship Speed Rule Seasonal Management Areas to Protect North Atlantic Right Whales



Ocean Basemap from ArcGIS.com Sources: GEBCO, NOAA, National Geographic, Geonames.org, and other contributors



Coast Guard Sector New York Marine Safety Information Bulletin MSIB – (2023-001)



Port of New York and Vicinity Anchorage Areas

Since the release of Sector New York MSIB 2015-014, the Coast Guard received requests for clarification of anchorage regulations on the Hudson River and, specifically, their application in the "Port of New York" as listed in 33 CFR 110.155. Based on detailed research of the anchorage regulatory history for the "Port of New York," the term "Port of New York" was found to encompass the navigable waters within an approximately 25-mile radius of the Statue of the Liberty. The specific boundary points for the "Port of New York" for the purpose of anchorage regulations are the same as the "Port of New York District," created by a 1921 inter-state compact between New York and New Jersey. This area is now referred to as the "Port of New York and New Jersey." Accordingly, the anchorage regulations found in 33 CFR 110.155 for the "Port of New York" extend up the Hudson River to just south of the Governor Mario M. Cuomo Bridge. Mariners operating outside of this region therefore are not subject to 33 CFR 110.155 because they are not considered to be in the "Port of New York." The full boundaries from the 1921 inter-state compact are shown on the attached chartlet.

When anchoring within the "Port of New York," all mariners must comply with 33 CFR 110.155(l)(2). This section states that "except in cases of great emergency, no vessel shall be anchored in the navigable waters of the Port of New York outside of the anchorage areas established in this section, nor cast anchor within a cable or pipe line area shown on a Government chart, nor be moored, anchored, or tied up to any pier, wharf, or vessel in such manner as to obstruct or endanger the passage of any vessel in transit by, or to or from, adjacent wharves, piers, or slips." If a vessel must anchor within the Port of New York due to an emergency, the operator should first address all safety hazards and then contact either Vessel Traffic Service New York or the Sector New York Command Center to inform the Coast Guard of the nature of the emergency.

All regulations pertaining to anchorage grounds and special anchorage areas, to include for the "Port of New York" and vicinity, are located in 33 CFR 110.60 and 33 CFR 110.155. These regulations are available through http://www.ecfr.gov. All mariners must also comply with the Inland Navigation Rules as codified in 33 CFR Part 83. The Rules can be found at https://www.navcen.uscg.gov/ by selecting the "Nav Rules" tab near the top of the webpage.

Questions regarding any content in this MSIB should be directed to Sector New York's Waterways Management

Division at D01-SMB-SecNY-Waterways@uscg.mil, (718) 154-4117

ZPITA MERCHANT

Captain, U.S. Coast Guard
Captain of the Port, New York-New Jersey
Sector New York, 212 Coast Guard Drive, Staten Island, NY 10305
http://homeport.uscg.mil/newyork

