# LOCAL NOTICE TO MARINERS

**District: 11** 

CORRESPONDENCE TO: COMMANDER **DISTRICT ELEVEN (DPW)** COAST GUARD ISLAND BÙILDIŃG 50-2 ALAMEDA, CA 94501-5100

REFERENCES: COMDTPUB P16502.6, Light List Volume VI, 2017 Edition, U.S. Chart No.1 12th Edition, and Coast Pilot Volume 7 49th Edition. These publications, along with corrections, are available at: https://nauticalcharts.noaa.gov/

BROADCAST NOTICE TO MARINERS - Information concerning aids to navigation and waterway management promulgated through BNM HB-0003-24. SF-0020-24, LA-0024-24, and SD-0014-24 have been incorporated in this notice, or will continue if still significant.

## **SECTION I - SPECIAL NOTICES**

This section contains information of special concern to the Mariner.

### SUBMITTING INFORMATION FOR PUBLICATION IN THE LOCAL NOTICE TO MARINERS

A complete set of quidelines with examples and contact information can be found at http://www.pacificarea.uscq.mil/Our-Organization/District-11/Prevention-Division/LnmRequest/ or call Waterways Management Branch at 510-437-2929 or e-mail D11-SMB-D11-LNM@uscg.mil. Please provide all Local Notice to Mariners submissions 14 days prior to the start of operations

**BRIDGE INFORMATION- PROJECTS, DISCREPANCIES, CORRECTIONS & REGULATORY** For all bridge related issues, including lighting, operation, obstructions, construction, demolition, etc. contact the Eleventh Coast Guard District Bridge Administrator 24 hour cell phone at 510-219-4366. Flotsam may accumulate on and near bridge piers and abutments. Mariners should approach all bridges with caution. A vessel delay at a drawbridge may be reported to the District Bridge Administrator by telephone, or by using the Delay\_Report\_11-2017.pdf included in the Enclosures section of this Local Notice to Mariners.

### 2024 LIGHT LISTS ARE AVAILABLE ON THE USCG NAVIGATION CENTER'S WEBSITE

### 2024 Light Lists are available on the USCG Navigation Center's website at Light Lists | Navigation Center (uscq.gov) Coast Guard Light Lists are a means for communicating aids to navigation information to the maritime public. The last government printed Light Lists were the 2024 editions. While the Light Lists will no longer be available in government printed form, commercial reproductions may be available for purchase from maritime service providers. Local Notice to Mariners will continue to advise Light List corrections and NAVCEN will continue to publish a compilation of corrections. Complete versions of the 2024 Light Lists are updated weekly on the NAVCEN website and mariners should download applicable copies and updates as needed at: Weekly Light Lists | Navigation Center (uscq.gov) A summary of 2024 Light List corrections are available at: Light List Summary of Corrections | Navigation Center (uscq.gov) Guidance for use of electronic navigation publications onboard U.S. vessels can be found at: http://www.uscg.mil/hq/cgcvc/cvc/policy/policy\_letters/543/CG-543\_pol10-05.pdf. If the links above do not work, you should either copy and paste the links into your web browser or follow the LNM links from the Navigation Center LNM page. The Local Notice to Mariners, Light List, and Summary of Corrections are in Portable Document Format (PDF) and viewing them requires a PDF reader. PDF readers are readily available on the internet, generally free of charge. If you have questions regarding this message, please contact the Navigation Center (use "LNMs, Charts, Chart Corrections, or Light Lists" as the subject from the pull down menu).

LNM: 03/24

#### BRIDGE INFORMATION-COMMUNICATIONS PROTOCOL-BENICIA/MARTINEZ UPRR BRIDGE- CARQUINEZ STRAIT

All mariners requiring a bridge lift at the Benicia-Martinez Union Pacific Railroad Bridge, mile 7.0, over the Carquinez Strait, California, should follow the protocol in the document entitled "Coordination of Communications for Union Pacific Railroad Lift Operations." Mariners can download a copy of the document by selecting the link BENICIA-MARTINEZ RR BRIDGE under the QUICK LINKS section at https://www.pacificarea.uscg.mil/vtssf.

### CAUTION TO BE USED IN RELIANCE UPON AIDS TO NAVIGATION

The aids to navigation depicted on charts comprise a system of fixed and floating aids to navigation with varying degrees of reliability. Prudent mariners will not rely solely on any single aid to navigation, particularly a floating aid to navigation. With respect to buoys, the buoy symbol is used to indicate the approximate position of the buoy body and the sinker which secures the buoy to the seabed. The approximate position is used because of the practical limitations in positioning and maintaining buoys and their sinkers in precise geographical locations. These limitations include, but are not limited to, inherent imprecision in position fixing methods, prevailing atmospheric and sea conditions, slope of and the material making up the seabed, the fact that buoys are moored to sinkers by varying length of chain, and the fact that the buoy body and/or

# U.S. Department of Homeland Security **United States** Coast Guard



Week: 06/24

LNM: 17/21

Charts:

sinker positions are not under continuous surveillance, but are normally checked only during periodic maintenance visits which often occur more than a year apart. Due to the forces of nature, the position of the buoy body can be expected to shift inside and outside the charted symbol. The mariner is also cautioned that buoys may be extinguished or sound signals may not function as the result of natural causes, collisions, or other accidents. For the foregoing reasons, a prudent mariner must not rely completely upon the position or operation of floating aids to navigation. but will also utilize bearings from fixed objects and aids to navigation on shore. Furthermore, a vessel attempting to pass close aboard always risks collision with a yawing buoy or with the obstruction that the buoy marks.

### NAVIGATION CENTER WEBSITE TRANSITION

The U.S. Coast Guard Navigation Center is going to transition the Navigation Center website to a new, enhanced version in the first quarter of 2022. As part of this transition, URLs will be updated across the site including URLs linked to PDFs. Therefore, once the transition is complete, legacy site URLS will no longer function, including bookmarked URLs and URLs used in automatic downloading of data and/or products. Outdated URLs will automatically redirect to the home page of the site, and from there you will be able to easily navigate to your preferred page.

Below are a few of the "old"/new URL pairs listed for your convenience. Please note that the new URLs will not be active until we launch the new website. Of course, once it is launched, the new URLs will be available for re-bookmarking. As a reminder, these are top level URLs that may contain additional links that you use.

This notice will be updated when the final launch date is determined and another notice will be issued to notify you when the site goes live. Questions/concerns may be directed to the NAVCENWebTEAM@uscg.mil.

Local Notices to Mariners (LNMs) Current URLs: https://www.navcen.uscg.gov/?pageName=InmMain Replacement: https://www.navcen.uscg.gov/local-notices-to-mariners-by-cg-district

Light Lists Annual Publication Current URLs: https://navcen.uscg.gov/?pageName=lightLists Replacement: https://www.navcen.uscq.gov/light-list-annual-publication

Light List - Weekly Current URLs: https://navcen.uscq.gov/?pageName=lightListWeeklyUpdates Replacement: https://www.navcen.uscg.gov/weekly-light-lists

Light List - Corrections Current URLs: https://navcen.uscq.gov/?pageName=lightListCorrections Replacement: https://www.navcen.uscg.gov/light-list-summary-of-corrections

SAFETY NOTICE - NAVIGATIONAL RANGE AND SECTOR LIGHTS ON ELECTRONIC CHARTS "The U.S. Coast Guard has become aware that the Range and Sector Light Characteristic labels are not displayed on Electronic Navigational Charts (ENCs) when used in an Electronic Chart Display and Information System (ECDIS) due to limitations of the S-52 ECDIS display specification. Mariners may query the ENC data directly within ECDIS or refer to the Light List for complete information on Range and Sector Light Characteristics."

In November of 2022, the International Maritime Organization (IMO) issued an adopted amendment, which goes into effect June 1, 2023. The amendment describes changes to the existing Area To Be Avoided (ATBA) around the Channel Islands, CA. As a result of these changes, the Area To Be Avoided (ATBA) has been significantly increased in size. Please be advised that, per an agreement with the USCG Headquarters, NOAA cartographers used more accurate points expressed in degrees, minutes, seconds, and hundredths of seconds, rather than the derived IMO positions published in the IMO circular, which are slightly degraded in terms of accuracy. For details, please see Enclosure included in this Local Notice to Mariners.

### SOUTHERN CALIFORNIA-SAN DIEGO BAY-MINIMIZE WAKE The Navy Port Operations Manager requests that vessels slow to 7 kts when a vessel is moored in restricted area (33 CFR 334.865) located on the northeast side of North Island at 32-42-57N 117-11-22W, between San Diego Channel Lighted Buoy 20 (LLNR 1710) and San Diego Channel Lighted Buoy 22 (LLNR 1830). For more details or comments contact LT Rodriguez at 619-545-3232, Rigoberto.rodriguez3@navy.mil.

comments please contact District Eleven Waterways Management Branch at 510-437-2929 or e-mail D11-SMB-D11-LNM@uscg.mil. Coast Guard District Eleven requests all Local Notice to Mariners submissions be E-Mailed to our office at least 14 days prior to the start of operations for

SUBMITTING INFORMATION FOR PUBLICATION IN THE LOCAL NOTICE TO MARINERS Coast Guard District Eleven Waterways upgrade to E-Mail capabilities. All future requests for article submission in the District Eleven Local Notice to Mariners are requested to be E-Mailed to D11-SMB-SMB-D11-LNM@uscg.mil at least two weeks prior to the operation. For more details or

LNM: 06/22

LNM: 39/22

LNM: 21/23

LNM: 10/22

SOUTHERN CALIFORNIA - CHANNEL ISLANDS - AREA TO BE AVOIDED (ATBA) ENLARGED

18020 18022 18700 18720 18724 18725 18728 18729 18740

### **SECTION II - DISCREPANCIES**

This section lists all reported and corrected discrepancies related to Aids to Navigation in this edition. A discrepancy is a change in the status of an aid to navigation that differs from what is published or charted.

## DISCREPANCIES (FEDERAL AIDS)

LLNR	Aid Name	Status	Chart No.		LNM St	LNM End
240	Morro Bay West Breakwater Light	SS INOP	18703	LA-0018-24	04/24	
297	NOAA Environmental Lighted Buoy 46042	MISSING	18680	SF-0180-23	49/23	
330	Pillar Point Harbor Approach Lighted Buoy PP	DAYMK MISSING	18680	SF-0081-23	17/23	
365	Mile Rocks Light	LT EXT	18649	SF-0099-22	44/22	
370	Point Bonita Light	LT EXT	18649	SF-0020-24	06/24	
448	Dart Tsunami Warning Lighted Buoy Station 46411	ADRIFT	18010	SF-0017-24	06/24	
490	Humboldt Bay Entrance Lighted Whistle Buoy HB	REDUCED INT	18620	HB-0013-23	46/23	
1493	San Diego Bay Approach Lighted Bell Buoy 4	LT IMCH	18772	SD-0074-22	41/22	
1535	Zuniga Jetty Light W	STRUCT DEST	18773	SD-0038-23	26/23	
1545	San Diego Bay Channel Lighted Buoy 8	OFF STA	18773	SD-0070-23	39/23	
1619	San Diego North Island Shallow Water Habitat Light D	STRUCT DEST/TRLB	18773	SD-0009-24	05/24	
2635	Ship Rock Light	LT EXT	18757	LA-0095-21	26/21	
2641	Isthmus Cove Harbor Reefs Light	STRUCT DMGD	18757	LA-0018-21	05/21	
2670	Santa Catalina Island West End Light	LT EXT	18757	LA-0113-19	34/19	
2810	Anaheim Bay Channel Buoy 7	OFF STA	18749	LA-0062-22	30/22	
3132	Terminal Island Channel Lighted Buoy 1	STRUCT DMGD	18749	LA-0027-22	16/22	
3330	Redondo Beach West Jetty Light 3	STRUCT DEST	18744	LA-0021-23	09/23	
3835	Morro Bay West Breakwater Light	SS INOP	18703	LA-0018-24	04/24	
3855	Morro Bay Channel Lighted Buoy 4	LT EXT	18703	LA-0165-23	51/23	
3970	Monterey Harbor Light 6	SS INOP	18685	SF-0064-20	27/20	
4125	Southeast Reef Southern End Lighted Gong Buoy 1S	STRUCT DEST/SINKING	18680	SF-0004-24	02/24	
4130	Pillar Point Harbor Entrance Lighted Gong Buoy 1	SS INOP/STRUCT DMGD	18680	SF-0082-23	17/23	
4145	Pillar Point Harbor Entrance Light	LT EXT/SS INOP	18680	SF-0007-24	04/24	
4220	Point Bonita Light	LT EXT	18649	SF-0020-24	06/24	
4245	Mile Rocks Light	LT EXT	18649	SF-0099-22	44/22	
4315	Alcatraz Light	REDUCED INT	18650	SF-0151-23	41/23	
4610	Oakland Outer Harbor Range B Front Light	DAYMK MISSING	18650	SF-0070-23	14/23	
4625	Oakland Outer Harbor Range A Rear Light	LT EXT	18650	SF-0092-22	42/22	
4655	Oakland Outer Harbor Light 13	MISSING/TRLB	18650	SF-0067-23	14/23	
4680	Oakland Inner Harbor Light 10	MISSING/TRLB	18650	SF-0052-21	02/22	
4684	Oakland Inner Harbor Turn Basin Light B	STRUCT DMGD/TRLB	18650	SF-0097-21	29/21	
4740	San Leandro Bay Airport Channel Daybeacon 6	STRUCT DEST/TRUB	18650	SF-0033-22	15/22	
4830	San Leandro Marina Channel Light 1	LT EXT/SS INOP		SF-0012-23	02/23	

5225	Redwood Creek Light 11	STRUCT DEST/TRLB		SF-0148-23	41/23
5415	San Francisco Bay North Channel Lighted Bell Buoy 6	LT EXT	18650	SF-0186-23	51/23
5430	Berkeley Marina Channel Light 2	LT EXT	18650	SF-0086-22	40/22
5725	Richmond Harbor Channel Light 9	MISSING/TRLB	18649	SF-0098-22	43/22
5845	San Rafael Creek Light 3	STRUCT DEST	18653	SF-0109-23	48/23
5865	East Brother Light	SS INOP	18649	SF-0006-24	03/24
5890	San Pablo Bay Preferred Channel Lighted Buoy E	MISSING	18654	SF-0152-23	42/23
6095	Mare Island Strait Light 2	STRUCT DMGD/TRLB	18655	SF-0152-20	49/20
6100	Mare Island Strait Light 3	STRUCT DEST/TRLB	18655	SF-0173-23	47/23
6240	Carquinez Strait Light 23	LT EXT	18656	SF-0008-23	02/23
6557	Suisun Bay Channel Light 24A	STRUCT DEST/TRLB	18656	SF-0134-23	36/23
6685	San Joaquin River Light 8	STRUCT DMGD/TRLB	18656	SF-0109-21	02/22
6760	San Joaquin River Light 25	MISSING	18661	SF-0012-24	05/24
6830	San Joaquin River Light 39	STRUCT DMGD	18661	SF-0119-23	30/23
6920	Stockton Channel Light 3	LT EXT	18661	SF-0019-24	06/24
<b>6920</b> 7210	Stockton Channel Light 3 Sacramento River Deep Water Ship Channel Light 10	<b>LT EXT</b> MISSING/TRLB	<b>18661</b> 18656	<b>SF-0019-24</b> SF-0101-21	<b>06/24</b> 32/21
	Sacramento River Deep Water Ship		18656		
7210	Sacramento River Deep Water Ship Channel Light 10 Sacramento River Deep Water Ship	MISSING/TRLB	18656	SF-0101-21	32/21
7210 <b>7210</b>	Sacramento River Deep Water Ship Channel Light 10 Sacramento River Deep Water Ship Channel Light 10 Sacramento River Deep Water Ship	MISSING/TRLB <b>OFF STA</b>	18656 <b>18656</b>	SF-0101-21 SF-0014-24	32/21 <b>06/24</b>
7210 <b>7210</b> 7230	Sacramento River Deep Water Ship Channel Light 10 Sacramento River Deep Water Ship Channel Light 10 Sacramento River Deep Water Ship Channel Light 14 Sacramento River Deep Water Ship	MISSING/TRLB <b>OFF STA</b> MISSING/TRLB	18656 <b>18656</b> 18661	SF-0101-21 SF-0014-24 SF-0140-23	32/21 <b>06/24</b> 39/23
7210 <b>7210</b> 7230 7235	Sacramento River Deep Water Ship Channel Light 10 Sacramento River Deep Water Ship Channel Light 10 Sacramento River Deep Water Ship Channel Light 14 Sacramento River Deep Water Ship Channel Light 15 Sacramento River Deep Water Ship Channel Light 16 Sacramento River Deep Water Ship Channel Light 16 Sacramento River Deep Water Ship Channel Light 20	MISSING/TRLB OFF STA MISSING/TRLB MISSING/TRLB STRUCT DEST/TRLB MISSING/TRLB	18656 <b>18656</b> 18661 18661	SF-0101-21 SF-0014-24 SF-0140-23 SF-0100-20	32/21 <b>06/24</b> 39/23 42/23 34/18 05/23
7210 7210 7230 7235 7240	Sacramento River Deep Water Ship Channel Light 10 Sacramento River Deep Water Ship Channel Light 10 Sacramento River Deep Water Ship Channel Light 14 Sacramento River Deep Water Ship Channel Light 15 Sacramento River Deep Water Ship Channel Light 16 Sacramento River Deep Water Ship	MISSING/TRLB OFF STA MISSING/TRLB MISSING/TRLB STRUCT DEST/TRLB	18656 <b>18656</b> 18661 18661 18661	SF-0101-21 SF-0014-24 SF-0140-23 SF-0100-20 SF-0127-18	32/21 <b>06/24</b> 39/23 42/23 34/18
7210 7210 7230 7235 7240 7260	Sacramento River Deep Water Ship Channel Light 10 Sacramento River Deep Water Ship Channel Light 10 Sacramento River Deep Water Ship Channel Light 14 Sacramento River Deep Water Ship Channel Light 15 Sacramento River Deep Water Ship Channel Light 16 Sacramento River Deep Water Ship Channel Light 16 Sacramento River Deep Water Ship Channel Light 20	MISSING/TRLB OFF STA MISSING/TRLB MISSING/TRLB STRUCT DEST/TRLB MISSING/TRLB	18656 <b>18656</b> 18661 18661 18661	SF-0101-21 <b>SF-0014-24</b> SF-0140-23 SF-0100-20 SF-0127-18 SF-0108-21	32/21 <b>06/24</b> 39/23 42/23 34/18 05/23
<ul> <li>7210</li> <li>7210</li> <li>7230</li> <li>7235</li> <li>7240</li> <li>7260</li> <li>7810</li> </ul>	Sacramento River Deep Water Ship Channel Light 10 Sacramento River Deep Water Ship Channel Light 10 Sacramento River Deep Water Ship Channel Light 14 Sacramento River Deep Water Ship Channel Light 15 Sacramento River Deep Water Ship Channel Light 16 Sacramento River Deep Water Ship Channel Light 16 Sacramento River Deep Water Ship Channel Light 20 Bodega Harbor Channel Light 6	MISSING/TRLB OFF STA MISSING/TRLB MISSING/TRLB STRUCT DEST/TRLB MISSING/TRLB STRUCT DMGD/TRLB	18656 <b>18656</b> 18661 18661 18661	SF-0101-21 <b>SF-0014-24</b> SF-0140-23 SF-0100-20 SF-0127-18 SF-0108-21 SF-0028-21	32/21 06/24 39/23 42/23 34/18 05/23 08/23
7210 7210 7230 7235 7240 7260 7810 7815	Sacramento River Deep Water Ship Channel Light 10 Sacramento River Deep Water Ship Channel Light 10 Sacramento River Deep Water Ship Channel Light 14 Sacramento River Deep Water Ship Channel Light 15 Sacramento River Deep Water Ship Channel Light 16 Sacramento River Deep Water Ship Channel Light 16 Sacramento River Deep Water Ship Channel Light 20 Bodega Harbor Channel Light 6 Bodega Harbor Channel Daybeacon 7 Humboldt Bay Entrance Lighted Whistle	MISSING/TRLB OFF STA MISSING/TRLB MISSING/TRLB STRUCT DEST/TRLB STRUCT DMGD/TRLB STRUCT DMGD/TRLB	18656 <b>18656</b> 18661 18661 18661	SF-0101-21 <b>SF-0014-24</b> SF-0140-23 SF-0100-20 SF-0127-18 SF-0108-21 SF-0028-21 SF-00246-23	32/21 06/24 39/23 42/23 34/18 05/23 08/23

## DISCREPANCIES (FEDERAL AIDS) CORRECTED

LLNR	Aid Name	Status	Chart No. BNM Ref.	LNM St LNM En	nd
3750	Santa Barbara Harbor Breakwater Light	WATCHING PROPERLY	18725 LA-0029-23	14/23 06/24	

## DISCREPANCIES (PRIVATE AIDS)

LLNR	Aid Name	Status	Chart No. BNM Ref.	LNM St LNM End
20	Ocean Beach Pier Fog Sound Signal	SS INOP	18765 SD-0002-19	05/19
158	Scripps Waverider Lighted Research Buoy 092	OFF STA	18746	45/18
505	Scripps Waverider Lighted Research Buoy 168	LT EXT	18620 HB-0003-22	14/22
1665	Americas Cup Harbor Daybeacon 2	STRUCT DEST/TRUB	18773 SD-0001-22	02/22
1720	Navy San Diego Bay Mooring Buoy 19	LT EXT	18773 SD-0079-23	42/23
2054	Sweetwater Channel Light 4	LT EXT	18773 SD-0002-24	02/24
2056	Sweetwater Channel Light 6	LT EXT	18773 SD-0003-24	02/24
2070	Coronado Cays Channel Daybeacon 3	STRUCT DEST	18773 SD-0098-17	36/17
2090	Coronado Cays Channel Light 7	STRUCT DEST/TRUB	18773 SD-0046-22	31/22
2159.1	Chula Vista Channel Shoal Light B	STRUCT DEST	18773 SD-0021-23	14/23
2255	Chula Vista Channel Light 21	MISSING	18773 SD-0004-24	03/24

ne	Status		Position	BNM Ref.	LNM St	LNM En
FORM DISC	REPANCIES					
6363	Avon Turning Basin North Light	WATCHING PROPERLY	18658		39/23	
LLNR	Aid Name	Status	Chart No.	BNM Ref.	LNM St	LNM E
REPANCIES	(PRIVATE AIDS) CORRECTED					
8591.1	Lake Tahoe NASA-JPL Lighted Research Buoy TB2	Status Unreported			37/22	
8325	Pacific Gas and Electric Dike Light	LT EXT		HB-0009-21	20/21	
6678	Antioch Marina Entrance Light 2	LT IMCH	18656		39/23	
6677	Antioch Marina Entrance Light 1	LT IMCH	18656		18/23	
6645.5	Delta Diablo Outfall Lighted Buoy	LT EXT		SF-0005-22	02/22	
6624	New York Slough Koch East Light	LT EXT			39/18	
6623	C New York Slough Koch West Light	LT IMCH			39/18	
5877.2	San Rafael Rock Quarry Mooring Buoy	MISSING	18653		36/18	
5662	Southampton Shoal Outfall Lighted Buoy 2	LT EXT	18653	SF-0059-21	14/21	
5661	Southampton Shoal Outfall Lighted Buoy 1	SINKING/RAC INOP	18653	SF-0136-23	38/23	
4828.1	San Francisco Bay Anchorage 9 Lighted Mooring Buoy B	MISSING	18650		39/23	
4827.1	San Francisco Bay Anchorage 9 Lighted Mooring Buoy A	LT EXT	18650	SF-0012-20	04/20	
4578	South Beach Harbor South Entrance Light 1	LT EXT	18650	SF-0091-20	33/20	
4577	South Beach Harbor North Entrance	LT EXT	18650	SF-0046-21	10/21	
4576	South Beach Harbor North Entrance Light 2	LT EXT	18650	SF-0047-21	11/21	
4480.1	San Francisco Bay Anchorage 6 Lighted Mooring Buoy B	MISSING	18650		46/23	
4480	San Francisco Bay Anchorage 6 Lighted Mooring Buoy A	MISSING	18650		46/23	
4401	Richardson Bay Daybeacon 8	DAYMK DMGD	18653		15/20	
3420	Hyperion Lighted Gong Buoy 10 ES	LT EXT	18744		16/20	
3400	El Segundo NRG Energy Buoy 6ES	SINKING	18744	LA-0153-21	39/21	
3339.2	Mooring Buoy REDONDO HARBOR LIGHT	LT EXT	18744	LA-0181-18	52/18	
2871	Long Beach Harbor Brusco Lighted	LT EXT	18749	LA-0009-21	03/21	
2764.4	Buoy Catalina Sea Ranch SE Buoy	MISSING	18746	LA-0001-22	03/22	
2289.1 2289.4	Scripps Waverider Lighted Research Buoy 100 Scripps "CORDC" Lighted Research	OFF STA MISSING	18765 18765		22/20 22/20	
			10765		22/20	

#### PLATFORM DISCREPANCIES CORRECTED Name Status

None

# SECTION III - TEMPORARY CHANGES and TEMPORARY CHANGES CORRECTED

Position

BNM Ref.

This section contains temporary changes and corrections to Aids to Navigation for this edition. When charted aids are temporarily relocated for dredging, testing, evaluation, or marking an obstruction, a temporary correction shall be listed in Section IV giving the new position.

## **TEMPORARY CHANGES**

LNM St LNM End

	LLNR	Aid Name	Status	Cł	nart No.	BNM Ref.	LNM St	LNM End
None								
ТЕМРС	DRARY CHANG	ES CORRECTED						
	LLNR	Aid Name	Status	Cł	art No.	BNM Ref.	LNM St	LNM End
None								
PLATE	ORM TEMPORA	RY CHANGES						
Na	ame		Status	Position		BNM Ref.	LNM St	LNM End
None								
PLATFO	ORM TEMPORA	RY CHANGES CORREC	CTED					
N	ame		Status	Position		BNM Ref.	LNM St	LNM End
None								
		5	SECTION IV - CHART C	ORRECTIONS				
This so			federally and privately maintained chart(s). Corrections appear num				ort only	
			e to be corrected. The following e					tion.
Chart Number	Chart r Edition	Edition Last Local N Date to Mariners		Source of Curren Correction Notice	t Local to Marine	ers		
I 12327 Chart Ti		I I 19-APR-97 Last LNM YORK HARBOR - RARI		II 27/97				
N (Temp)	ADD NAT	NEW YORK HARBOR	BUOY 3	CGD01 at 40-41-09.001N 0	74-02-48.0	001W		
	rrective C ction	can I Deject of Corrective Action	· · · ·	I . Position				
			s temporary in nature. Courses a seaward. The nominal range of					noted.
18602 Chart		oint to Cape Sebastian;	Last LNM: 24/17 NA Chetco Cove;Hunters Cove CAPE SEBASTIAN. Page/Side	ND 83 9: N/A				06/24
	ADD	Lower Left of Chart: Th	is is the Last Edition of this chart.	NO	S -			
		canceled on 31-Jul-24.		NO				
	LAST EDITION	31-Jul-24. Comparable	rt 18602 will be published. It will or larger scale Electronic Navigati ee "Cancellation of NOAA Paper a	onal Chart (ENC)	-			
		Nautical Charts" in Sect	ion I of this LNM for details. A list ://www.charts.noaa.gov/MCD/Do	of all canceled				
18603	17th	Ed. 01-MAR-11	Last LNM: 44/08 NA	ND 83				06/24
Chart	•	•	Harbor; Crescent City Harbor AND CRESCENT CITY HARBO	R. Page/Side: N/A				
	ADD		is is the Last Edition of this chart.	It will be -				
	LAST EDITION	canceled on 31-Jul-24.	rt 18603 will be published. It will	NO be canceled on -	S -			
		31-Jul-24. Comparable coverage is available. S Nautical Charts" in Sect	or larger scale Electronic Navigati ee "Cancellation of NOAA Paper a ion I of this LNM for details. A list ://www.charts.noaa.gov/MCD/Do	onal Chart (ENC) nd Raster : of all canceled				
<b>18623</b> Chart	12th <i>Title:</i> Cape Meno	Ed. 01-JAN-12 locino and vicinity	Last LNM: 10/12 NA	ND 83				06/24

Main Panel 18	10 CAPE MENDOCINO AND VICII	NITY. Page/Side: N/A		
ADD	Lower Left of Chart: This is the La	st Edition of this chart. It will be	NOS	
	canceled on 31-Jul-24.		NOC	
LAST EDITION	31-Jul-24. Comparable or larger so coverage is available. See "Cancell	s LNM for details. A list of all cancele	NC)	
18649 68th		IM: 16/20 NAD 83		06/24
ChartTitle: Entrance to	<ul> <li>San Francisco Bay</li> <li>SAN FRANCISCO ENTRANCE</li> </ul>	Daga/Sida: N/A		
	23 SAN FRANCISCO ENTRANCE	. Fage/Side. N/A	NOS	
ADD	Lower Left of Chart: This is the Lascanceled on 31-Jul-24.	st Edition of this chart. It will be		
LAST EDITION	31-Jul-24. Comparable or larger so coverage is available. See "Cancell	s LNM for details. A list of all cancele	NC)	
18650 58th		IM: 09/21 NAD 83		06/24
	sco Bay Candlestick Point to Ang 24 SAN FRANCISCO BAY CANDI	LESTICK POINT TO ANGEL ISLAN	-	
ADD	Lower Left of Chart: This is the La	st Edition of this chart. It will be	NOS	
	canceled on 31-Jul-24.		NOC	
LAST EDITION	31-Jul-24. Comparable or larger so coverage is available. See "Cancell Nautical Charts" in Section I of this	s LNM for details. A list of all cancele	NC)	
	NOAA charts is at https://www.cha	arts.noaa.gov/MCD/Dole.shtml.		
	sco Bay-Angel Island to Point Sa			06/24
ChartTitle: San Franci	sco Bay-Angel Island to Point Sa			06/24
ChartTitle: San Franci	sco Bay-Angel Island to Point Sa	n Pedro L ISLAND TO POINT SAN PEDRO	D. Page/Side: N/A NOS 	06/24
ChartTitle: San Franci Main Panel 19 ADD	sco Bay-Angel Island to Point Sar 39 SAN FRANCISCO BAY ANGE Lower Left of Chart: This is the Las canceled on 31-Jul-24.	n Pedro L ISLAND TO POINT SAN PEDRO st Edition of this chart. It will be	NOS NOS	06/24
ChartTitle: San Franci Main Panel 19 ADD	sco Bay-Angel Island to Point Sar 39 SAN FRANCISCO BAY ANGE Lower Left of Chart: This is the Las canceled on 31-Jul-24. No new editions of chart 18653 wi 31-Jul-24. Comparable or larger sc coverage is available. See "Cancell	n Pedro L ISLAND TO POINT SAN PEDRO st Edition of this chart. It will be Il be published. It will be canceled o cale Electronic Navigational Chart (E ation of NOAA Paper and Raster s LNM for details. A list of all cancele	NOS  NOS on NC)	06/24
ChartTitle: San Franci Main Panel 19 ADD LAST EDITION 18654 45th	sco Bay-Angel Island to Point Sar 39 SAN FRANCISCO BAY ANGE Lower Left of Chart: This is the Lat canceled on 31-Jul-24. No new editions of chart 18653 wi 31-Jul-24. Comparable or larger sc coverage is available. See "Cancell Nautical Charts" in Section I of this NOAA charts is at https://www.cha Ed. 01-JAN-11 Last LM	n Pedro L ISLAND TO POINT SAN PEDRO st Edition of this chart. It will be Il be published. It will be canceled o cale Electronic Navigational Chart (E ation of NOAA Paper and Raster s LNM for details. A list of all cancele	NOS  NOS on NC)	06/24 06/24
ChartTitle: San Franci Main Panel 19 ADD LAST EDITION 18654 45th ChartTitle: San Pablo	sco Bay-Angel Island to Point Sar 39 SAN FRANCISCO BAY ANGE Lower Left of Chart: This is the Lat canceled on 31-Jul-24. No new editions of chart 18653 wi 31-Jul-24. Comparable or larger sc coverage is available. See "Cancell Nautical Charts" in Section I of this NOAA charts is at https://www.cha Ed. 01-JAN-11 Last LM	n Pedro L ISLAND TO POINT SAN PEDRO st Edition of this chart. It will be Il be published. It will be canceled o cale Electronic Navigational Chart (El ation of NOAA Paper and Raster s LNM for details. A list of all cancele arts.noaa.gov/MCD/Dole.shtml. IM: 09/21 NAD 83	NOS  NOS on NC)	
ChartTitle: San Franci Main Panel 19 ADD LAST EDITION 18654 45th ChartTitle: San Pablo Main Panel 18	sco Bay-Angel Island to Point Sa 39 SAN FRANCISCO BAY ANGE Lower Left of Chart: This is the Las canceled on 31-Jul-24. No new editions of chart 18653 wi 31-Jul-24. Comparable or larger sc coverage is available. See "Cancell Nautical Charts" in Section I of this NOAA charts is at https://www.cha Ed. 01-JAN-11 Last LN Bay 46 SAN PABLO BAY. Page/Side:	n Pedro L ISLAND TO POINT SAN PEDRO st Edition of this chart. It will be Il be published. It will be canceled of cale Electronic Navigational Chart (E ation of NOAA Paper and Raster s LNM for details. A list of all cancele arts.noaa.gov/MCD/Dole.shtml. IM: 09/21 NAD 83 N/A	NOS  NOS on NC)	
ChartTitle: San Franci Main Panel 19 ADD LAST EDITION 18654 45th ChartTitle: San Pablo	Sco Bay-Angel Island to Point Sar 39 SAN FRANCISCO BAY ANGE Lower Left of Chart: This is the Lat canceled on 31-Jul-24. No new editions of chart 18653 wi 31-Jul-24. Comparable or larger sc coverage is available. See "Cancell Nautical Charts" in Section I of this NOAA charts is at https://www.cha Ed. 01-JAN-11 Last LM Bay	n Pedro L ISLAND TO POINT SAN PEDRO st Edition of this chart. It will be Il be published. It will be canceled of cale Electronic Navigational Chart (E ation of NOAA Paper and Raster s LNM for details. A list of all cancele arts.noaa.gov/MCD/Dole.shtml. IM: 09/21 NAD 83 N/A	NOS  NOS NC) ed NOS 	
ChartTitle: San Franci Main Panel 19 ADD LAST EDITION 18654 45th ChartTitle: San Pablo Main Panel 18 ADD	sco Bay-Angel Island to Point Sar         39 SAN FRANCISCO BAY ANGE         Lower Left of Chart: This is the Later         canceled on 31-Jul-24.         No new editions of chart 18653 wir         No new editions of charts 18653 wir         Note: Charts is at https://www.char         Ed.       01-JAN-11         Bay         46 SAN PABLO BAY.       Page/Side:         Lower Left of Chart: This is the Later         canceled on 31-Jul-24.	I ISLAND TO POINT SAN PEDRO L ISLAND TO POINT SAN PEDRO st Edition of this chart. It will be Il be published. It will be canceled of cale Electronic Navigational Chart (E ation of NOAA Paper and Raster s LNM for details. A list of all canceled arts.noaa.gov/MCD/Dole.shtml. IM: 09/21 NAD 83 N/A st Edition of this chart. It will be	NOS  NOS on NC) ed NOS  NOS	
ChartTitle: San Franci Main Panel 19 ADD LAST EDITION 18654 45th ChartTitle: San Pablo Main Panel 18 ADD	<ul> <li>sco Bay-Angel Island to Point Sai 39 SAN FRANCISCO BAY ANGE</li> <li>Lower Left of Chart: This is the Last canceled on 31-Jul-24.</li> <li>No new editions of chart 18653 wi 31-Jul-24. Comparable or larger sci coverage is available. See "Cancell Nautical Charts" in Section I of this NOAA charts is at https://www.chartsis at https://www.chartsis</li> <li>Ed. 01-JAN-11 Last LN Bay</li> <li>46 SAN PABLO BAY. Page/Side:</li> <li>Lower Left of Chart: This is the Last canceled on 31-Jul-24.</li> <li>No new editions of chart 18654 wi 31-Jul-24. Comparable or larger sci coverage is available. See "Cancell</li> </ul>	n Pedro L ISLAND TO POINT SAN PEDRO st Edition of this chart. It will be ll be published. It will be canceled of cale Electronic Navigational Chart (E ation of NOAA Paper and Raster s LNM for details. A list of all cancele arts.noaa.gov/MCD/Dole.shtml. IM: 09/21 NAD 83 N/A st Edition of this chart. It will be ll be published. It will be canceled of cale Electronic Navigational Chart (E ation of NOAA Paper and Raster s LNM for details. A list of all canceled	NOS  NOS NOS ed NOS  NOS NOS  NOS NOS 	
ChartTitle: San Franci Main Panel 19 ADD LAST EDITION 18654 45th ChartTitle: San Pablo Main Panel 18 ADD	Sco Bay-Angel Island to Point Sar 39 SAN FRANCISCO BAY ANGE         Lower Left of Chart: This is the Last canceled on 31-Jul-24.         No new editions of chart 18653 with 31-Jul-24. Comparable or larger sco coverage is available. See "Cancell Nautical Charts" in Section I of this NOAA charts is at https://www.chartsis at https://www.chartsis at https://www.chartsis at https://www.chartsis at https://www.chartsis at https://www.chartsis bay         Ed.       01-JAN-11       Last LN Bay         46 SAN PABLO BAY. Page/Side:       Lower Left of Chart: This is the Last canceled on 31-Jul-24.         No new editions of chart 18654 wit 31-Jul-24. Comparable or larger sco coverage is available. See "Cancell Nautical Charts" in Section I of this NOAA charts is at https://www.chartsis         Ed.       01-OCT-06       Last LN	n Pedro L ISLAND TO POINT SAN PEDRO st Edition of this chart. It will be ll be published. It will be canceled of cale Electronic Navigational Chart (E ation of NOAA Paper and Raster s LNM for details. A list of all cancele arts.noaa.gov/MCD/Dole.shtml. IM: 09/21 NAD 83 N/A st Edition of this chart. It will be ll be published. It will be canceled of cale Electronic Navigational Chart (E ation of NOAA Paper and Raster s LNM for details. A list of all canceled	NOS  NOS NOS ed NOS  NOS NOS  NOS NOS 	
ChartTitle: San Franci Main Panel 19 ADD LAST EDITION 18654 45th ChartTitle: San Pablo Main Panel 18 ADD LAST EDITION 18655 59th ChartTitle: Mare Island	Sco Bay-Angel Island to Point Sar 39 SAN FRANCISCO BAY ANGE         Lower Left of Chart: This is the Last canceled on 31-Jul-24.         No new editions of chart 18653 with 31-Jul-24. Comparable or larger sco coverage is available. See "Cancell Nautical Charts" in Section I of this NOAA charts is at https://www.chartsis.         Ed.       01-JAN-11         Bay         46 SAN PABLO BAY. Page/Side:         Lower Left of Chart: This is the Last canceled on 31-Jul-24.         No new editions of chart 18654 with 31-Jul-24. Comparable or larger sco coverage is available. See "Cancell Nautical Charts" in Section I of this NOAA charts is at https://www.chartsis         Ed.       01-OCT-06       Last LM	ISLAND TO POINT SAN PEDRO         L ISLAND TO POINT SAN PEDRO         st Edition of this chart. It will be         II be published. It will be canceled of cale Electronic Navigational Chart (Eation of NOAA Paper and Raster s LNM for details. A list of all cancele arts.noaa.gov/MCD/Dole.shtml.         IM: 09/21       NAD 83         N/A         st Edition of this chart. It will be         II be published. It will be canceled of cale Electronic Navigational Chart (Eation of NOAA Paper and Raster s LNM for details. A list of all canceled of cale Electronic Navigational Chart (Eation of NOAA Paper and Raster s LNM for details. A list of all canceled arts.noaa.gov/MCD/Dole.shtml.         IM: 09/21       NAD 83	NOS             NOS             ed         NOS            NOS             ed         NOS            NOS             NOS             NOS             NOS             NOS             NOS             NOS             NC)             ed	06/24
ChartTitle: San Franci Main Panel 19 ADD LAST EDITION 18654 45th ChartTitle: San Pablo Main Panel 18 ADD LAST EDITION 18655 59th ChartTitle: Mare Island Main Panel 29	Sco Bay-Angel Island to Point Sar 39 SAN FRANCISCO BAY ANGE         Lower Left of Chart: This is the Last canceled on 31-Jul-24.         No new editions of chart 18653 wii 31-Jul-24. Comparable or larger sco coverage is available. See "Cancell Nautical Charts" in Section I of this NOAA charts is at https://www.chartsis. Ed. 01-JAN-11 Last LN Bay         Ed. 01-JAN-11 Last LN Bay         16 SAN PABLO BAY. Page/Side:         Lower Left of Chart: This is the Last canceled on 31-Jul-24.         No new editions of chart 18654 wii 31-Jul-24. Comparable or larger sco coverage is available. See "Cancell Nautical Charts" in Section I of this NOAA charts is at https://www.chartsis At https://www.chartsis         Ed. 01-OCT-06 Last LN Is Strait       01-OCT-06 Last LN Is Strait	ISLAND TO POINT SAN PEDRO         L ISLAND TO POINT SAN PEDRO         st Edition of this chart. It will be         II be published. It will be canceled or cale Electronic Navigational Chart (E ation of NOAA Paper and Raster is LNM for details. A list of all cancele arts.noaa.gov/MCD/Dole.shtml.         IM: 09/21       NAD 83         N/A         st Edition of this chart. It will be         II be published. It will be canceled or cale Electronic Navigational Chart (E ation of NOAA Paper and Raster is LNM for details. A list of all canceled arts.noaa.gov/MCD/Dole.shtml.         III be published. It will be canceled or cale Electronic Navigational Chart (E ation of NOAA Paper and Raster is LNM for details. A list of all canceled arts.noaa.gov/MCD/Dole.shtml.         IM: 09/21       NAD 83         //Side: N/A       NAD 83	NOS  NOS NOS ed NOS  NOS NOS  NOS NOS 	06/24
ChartTitle: San Franci Main Panel 19 ADD LAST EDITION 18654 45th ChartTitle: San Pablo Main Panel 18 ADD LAST EDITION 18655 59th ChartTitle: Mare Island	Sco Bay-Angel Island to Point Sa         39 SAN FRANCISCO BAY ANGE         Lower Left of Chart: This is the Last canceled on 31-Jul-24.         No new editions of chart 18653 with 31-Jul-24.         NoAA charts is at https://www.chartsis         Ed.       01-JAN-11         Bay         46 SAN PABLO BAY. Page/Side:         Lower Left of Chart: This is the Last canceled on 31-Jul-24.         No new editions of chart 18654 with 31-Jul-24.         No	ISLAND TO POINT SAN PEDRO         L ISLAND TO POINT SAN PEDRO         st Edition of this chart. It will be         II be published. It will be canceled or cale Electronic Navigational Chart (E ation of NOAA Paper and Raster is LNM for details. A list of all cancele arts.noaa.gov/MCD/Dole.shtml.         IM: 09/21       NAD 83         N/A         st Edition of this chart. It will be         II be published. It will be canceled or cale Electronic Navigational Chart (E ation of NOAA Paper and Raster is LNM for details. A list of all canceled arts.noaa.gov/MCD/Dole.shtml.         III be published. It will be canceled or cale Electronic Navigational Chart (E ation of NOAA Paper and Raster is LNM for details. A list of all canceled arts.noaa.gov/MCD/Dole.shtml.         IM: 09/21       NAD 83         //Side: N/A       NAD 83	NOS             NOS             on             ed         NOS            NOS             on         NOS            on         NOS            on         NOS            on             on             on             on             on             on             on             on             on	06/24
ChartTitle: San Franci Main Panel 19 ADD LAST EDITION 18654 45th ChartTitle: San Pablo Main Panel 18 ADD LAST EDITION 18655 59th ChartTitle: Mare Island Main Panel 29 ADD	<ul> <li>Sco Bay-Angel Island to Point Sat 39 SAN FRANCISCO BAY ANGE</li> <li>Lower Left of Chart: This is the Lat canceled on 31-Jul-24.</li> <li>No new editions of chart 18653 wi 31-Jul-24. Comparable or larger sc coverage is available. See "Cancell Nautical Charts" in Section I of this NOAA charts is at https://www.cha</li> <li>Ed. 01-JAN-11 Last LN Bay</li> <li>46 SAN PABLO BAY. Page/Side:</li> <li>Lower Left of Chart: This is the Lat canceled on 31-Jul-24.</li> <li>No new editions of chart 18654 wi 31-Jul-24. Comparable or larger sc coverage is available. See "Cancell Nautical Charts" in Section I of this NOAA charts is at https://www.cha</li> <li>Ed. 01-JAN-11 Last LN Bay</li> <li>46 SAN PABLO BAY. Page/Side:</li> <li>Lower Left of Chart: This is the Lat canceled on 31-Jul-24.</li> <li>No new editions of chart 18654 wi 31-Jul-24. Comparable or larger sc coverage is available. See "Cancell Nautical Charts" in Section I of this NOAA charts is at https://www.cha</li> <li>Ed. 01-OCT-06 Last LN I Strait</li> <li>14 MARE ISLAND STRAIT. Page/ Lower Left of Chart: This is the Lat canceled on 31-Jul-24.</li> <li>No new editions of chart 18655 wi</li> </ul>	I ISLAND TO POINT SAN PEDRO L ISLAND TO POINT SAN PEDRO st Edition of this chart. It will be Il be published. It will be canceled of cale Electronic Navigational Chart (E ation of NOAA Paper and Raster is LNM for details. A list of all canceled arts.noaa.gov/MCD/Dole.shtml. IM: 09/21 NAD 83 N/A st Edition of this chart. It will be Il be published. It will be canceled of cale Electronic Navigational Chart (E ation of NOAA Paper and Raster is LNM for details. A list of all canceled arts.noaa.gov/MCD/Dole.shtml. IM: 09/21 NAD 83 /Side: N/A st Edition of this chart. It will be Il be published. It will be canceled of arts.noaa.gov/MCD/Dole.shtml. IM: 09/21 NAD 83 /Side: N/A st Edition of this chart. It will be Il be published. It will be canceled of cale Electronic Navigational Chart (E	NOS             NOS             NOS             ed         NOS            NOS             NOS             NOS             NOS             NOS             NOS             NOS             NOS             NOS             NOS             NOS             NOS	06/24

Main Panel 1849SUISUN BAY. Page/SideADDLower Left of Chart: This is t canceled on 31-Jul-24.LAST EDITIONNo new editions of chart 186 31-Jul-24. Comparable or lar coverage is available. See "C Nautical Charts" in Section I	the Last Edition of this chart 556 will be published. It will ger scale Electronic Navigat ancellation of NOAA Paper a of this LNM for details. A lis ww.charts.noaa.gov/MCD/Dc ast LNM: 30/19	. It will be N be canceled on tional Chart (ENC) and Raster st of all canceled	IOS  IOS 	
canceled on 31-Jul-24. LAST EDITION No new editions of chart 186 31-Jul-24. Comparable or lar coverage is available. See "C Nautical Charts" in Section I	556 will be published. It will ger scale Electronic Navigat ancellation of NOAA Paper a of this LNM for details. A lis ww.charts.noaa.gov/MCD/Dc ast LNM: 30/19	t. It will be be canceled on cional Chart (ENC) and Raster st of all canceled ble.shtml.		
31-Jul-24. Comparable or lar coverage is available. See "C Nautical Charts" in Section I	rger scale Electronic Navigat Cancellation of NOAA Paper a of this LNM for details. A lis vw.charts.noaa.gov/MCD/Dc ast LNM: 30/19	be canceled on tional Chart (ENC) and Raster st of all canceled ble.shtml.	IOS 	
NOAA charts is at https://ww		AD 83		
ChartTitle: SUISUN BAY-Roe Island and vicinity	ND AND VICINITY. Page/Si			06/24
Main Panel 1851 SUISUN BAY ROE ISLAN				
ADD Lower Left of Chart: This is t canceled on 31-Jul-24.	he Last Edition of this chart		IOS 	
LAST EDITION No new editions of chart 186 31-Jul-24. Comparable or lar coverage is available. See "C Nautical Charts" in Section I NOAA charts is at https://ww	ger scale Electronic Navigat Cancellation of NOAA Paper a of this LNM for details. A lis	be canceled on tional Chart (ENC) and Raster st of all canceled	IOS 	
18661 30th Ed. 01-MAR-09 La <i>ChartTitle:</i> Sacramento and San Joaquin Rivers O Main Panel 1855 SACRAMENTO AND SAN	Id River, Middle River and	•	extension;Sherman Island	06/24
			IOS	
ADD Lower Left of Chart: This is t canceled on 31-Jul-24.	he Last Edition of this chart			
LAST EDITION No new editions of chart 186 31-Jul-24. Comparable or lar coverage is available. See "C Nautical Charts" in Section I NOAA charts is at https://ww	ger scale Electronic Navigat Cancellation of NOAA Paper a of this LNM for details. A lis	be canceled on tional Chart (ENC) and Raster st of all canceled	IOS 	
18662 22nd Ed. 01-MAY-09 La ChartTitle: Sacramento River Andrus Island to Sa		AD 83		06/24
Main Panel 1857 SACRAMENTO RIVER A	NDRUS ISLAND TO SACR	-	<b>le: N/A</b> IOS	
ADD Lower Left of Chart: This is t canceled on 31-Jul-24.	he Last Edition of this chart	. It will be		
LAST EDITION No new editions of chart 186 31-Jul-24. Comparable or lar coverage is available. See "C Nautical Charts" in Section I NOAA charts is at https://ww	ger scale Electronic Navigat Cancellation of NOAA Paper a of this LNM for details. A lis	be canceled on tional Chart (ENC) and Raster st of all canceled	IOS 	
18663 6th Ed. 01-APR-06 La <i>ChartTitle:</i> San Joaquin River Stockton Deep Wate Main Panel 1945 SAN JOAQUIN RIVER MI	er Channel Medford Island		: N/A	06/24
ADD Lower Left of Chart: This is t canceled on 31-Jul-24.	he Last Edition of this chart		IOS 	
LAST EDITION No new editions of chart 186 31-Jul-24. Comparable or lar coverage is available. See "C Nautical Charts" in Section I NOAA charts is at https://ww	ger scale Electronic Navigat Cancellation of NOAA Paper a of this LNM for details. A lis	be canceled on tional Chart (ENC) and Raster st of all canceled	IOS 	
18664 12th Ed. 26-AUG-00 La ChartTitle: Sacramento River Sacramento to Four Main Panel 1860 SACRAMENTO RIVER Sa	mile Bend	•	de: A IOS	06/24

ADD	Lower Left of Chart: This is the Last Edition of th canceled on 31-Jul-24.	is chart. It will be		
LAST EDITIO	No new editions of chart 18664 will be published 31-Jul-24. Comparable or larger scale Electronic I coverage is available. See "Cancellation of NOAA Nautical Charts" in Section I of this LNM for detai NOAA charts is at https://www.charts.noaa.gov/f	Navigational Chart (ENC) Paper and Raster Is. A list of all canceled	NOS 	
ChartTitle: Monterey	Ed. 01-SEP-12 Last LNM: 33/16 Bay;Monterey Harbor;Moss Landing Harbor;Sar 368 MONTEREY BAY. Page/Side: N/A	NAD 83 nta Cruz Small Craft Harl	bor	06/24
			NOS	
ADD	Lower Left of Chart: This is the Last Edition of th canceled on 31-Jul-24.	is chart. It will be		
LAST EDITIO	No new editions of chart 18685 will be published. 31-Jul-24. Comparable or larger scale Electronic l coverage is available. See "Cancellation of NOAA Nautical Charts" in Section I of this LNM for detai NOAA charts is at https://www.charts.noaa.gov/N	Navigational Chart (ENC) Paper and Raster Is. A list of all canceled	NOS 	
18703 26th ChartTitle: Estero Ba	Ed. 01-MAR-13 Last LNM: 05/21 y;Morro Bay	NAD 83		06/24
Main Panel 1	377 ESTERO BAY. Page/Side: N/A			
			NOS	
ADD	Lower Left of Chart: This is the Last Edition of th	is chart. It will be		
	canceled on 31-Jul-24.		NOS	
LAST EDITIO	No new editions of chart 18703 will be published	. It will be canceled on		
	31-Jul-24. Comparable or larger scale Electronic I coverage is available. See "Cancellation of NOAA Nautical Charts" in Section I of this LNM for detai NOAA charts is at https://www.charts.noaa.gov/f	Navigational Chart (ENC) Paper and Raster Is. A list of all canceled		
18724 3rd				06/24
	Ed. 01-JUN-13 Last LNM: 17/09 eme And Approaches;Port Hueneme	NAD 83		00/24
	ORT HUENEME. Page/Side: N/A			
INSEL 1002 P	ORT HOENEME. Page/Side. N/A		NOS	
ADD	Lower Left of Chart: This is the Last Edition of th canceled on 31-Jul-24.	is chart. It will be		
			NOS	
LAST EDITIO	No new editions of chart 18724 will be published 31-Jul-24. Comparable or larger scale Electronic I coverage is available. See "Cancellation of NOAA Nautical Charts" in Section I of this LNM for detai NOAA charts is at https://www.charts.noaa.gov/l	Navigational Chart (ENC) Paper and Raster Is. A list of all canceled		
40705 04-				00/04
ChartTitle: Port Huer	Ed. 01-OCT-20 Last LNM: 30/20 eme to Santa Barbara;Santa Barbara;Channel Is 384 PORT HUENEME TO SANTA BARBARA		lueneme;Ventura	06/24
	UNT I UNITIOLINE TO GANTA DANDARA	- age/olde	NOS	
ADD	Lower Left of Chart: This is the Last Edition of th canceled on 31-Jul-24.	is chart. It will be		
			NOS	
LAST EDITIO	No new editions of chart 18725 will be published 31-Jul-24. Comparable or larger scale Electronic I coverage is available. See "Cancellation of NOAA Nautical Charts" in Section I of this LNM for detail Note: A section I of this LNM for detail	Navigational Chart (ENC) Paper and Raster Is. A list of all canceled		
	NOAA charts is at https://www.charts.noaa.gov/			
10700				06/04
18728 9th ChartTitle: Santa Cru		NAD 83		06/24
	390 SANTA CRUZ CHANNEL. Page/Side: N/A		NOS	
ADD	Lower Left of Chart: This is the Last Edition of th	is chart. It will be		
	canceled on 31-Jul-24.			
			NOS	
LAST EDITIO	No new editions of chart 18728 will be published.			
	31-Jul-24. Comparable or larger scale Electronic l coverage is available. See "Cancellation of NOAA Nautical Charts" in Section I of this LNM for detai	Paper and Raster		

18729 13th I ChartTitle: Anacapa Pa	Ed. 01-OCT-05 assage;Prisoners Harbor	Last LNM: 49/18	NAD 83		06/24
Main Panel 18	91 ANACAPA PASSAGE	Page/Side: N/A			
ADD	Lower Left of Chart: This canceled on 31-Jul-24.	is the Last Edition of th	is chart. It will be	NOS 	
LAST EDITION	No new editions of chart 31-Jul-24. Comparable or coverage is available. See Nautical Charts" in Sectio NOAA charts is at https://	larger scale Electronic "Cancellation of NOAA n I of this LNM for deta	Navigational Chart (ENC) Paper and Raster ils. A list of all canceled	NOS 	
18744 33rd ChartTitle: Santa Moni	ica Bay;King Harbor	Last LNM: 16/09	NAD 83		06/24
Main Panel 18	94 SANTA MONICA BAY	Page/Side: N/A		NOS	
ADD	Lower Left of Chart: This canceled on 31-Jul-24.	is the Last Edition of th	is chart. It will be		
LAST EDITION	No new editions of chart 31-Jul-24. Comparable or coverage is available. See Nautical Charts" in Section NOAA charts is at https://	larger scale Electronic "Cancellation of NOAA n I of this LNM for deta	Navigational Chart (ENC) Paper and Raster ils. A list of all canceled	NOS 	
	Channel;Dana Point Hart		NAD 83		06/24
	97 SAN PEDRO CHANNE	L. Page/Side: A		NOS	
LAST EDITION	No new editions of chart 05-Jun-24. Comparable o (ENC) coverage is availab Nautical Charts" in Sectio NOAA charts is at https://	r larger scale Electronic le. See "Cancellation of n I of this LNM for deta	Navigational Chart NOAA Paper and Raster ils. A list of all canceled		
	Bay;Anaheim Bay Huntir	-	NAD 83		06/24
Main Panel 19	02 SAN PEDRO BAY. Pa	ge/Side: A		NOS	
ADD	Lower Left of Chart: This canceled on 31-Jul-24.	is the Last Edition of th	is chart. It will be		
LAST EDITION	No new editions of chart	18749 will be published	It will be canceled on	NOS	
	31-Jul-24. Comparable or coverage is available. See Nautical Charts" in Section NOAA charts is at https://	larger scale Electronic "Cancellation of NOAA n I of this LNM for deta	Navigational Chart (ENC) Paper and Raster ils. A list of all canceled		
	Ed. 01-SEP-04 lina Island;Avalon Bay;C 10 SANTA CATALINA ISI				06/24
		·		NOS	
ADD	Lower Left of Chart: This canceled on 31-Jul-24.	is the Last Edition of th	is chart. It will be	 NOS	
LAST EDITION	No new editions of chart 31-Jul-24. Comparable or coverage is available. See Nautical Charts" in Section NOAA charts is at https://	larger scale Electronic "Cancellation of NOAA n I of this LNM for deta	Navigational Chart (ENC) Paper and Raster ils. A list of all canceled		
18758 8th E ChartTitle: Del Mar Bo	•••••••••••••••••••••••••••••••••••••••	Last LNM: 06/12	NAD 83		06/24
	12 DEL MAR BOAT BASI	N CAMP JOSEPH H.	PENDLETON CALIFOR	NIA Page/Side: - NOS	
ADD	Lower Left of Chart: This canceled on 31-Jul-24.	is the Last Edition of th	is chart. It will be		
LAST EDITION	No new editions of chart	18758 will be published	. It will be canceled on	NOS 	

	31-Jul-24. Comparable or coverage is available. See Nautical Charts" in Section NOAA charts is at https:/	on I of this LNM for details	Paper and Raster s. A list of all canceled		
18765 17th	Ed. 01-NOV-10 s to San Diego Bay;Miss	Last LNM: 10/20	NAD 83		06/24
••	17 APPROACHES TO SA	•	ide: N/A		
			<b>T</b>	NOS	
LAST EDITION	No new editions of chart 05-Jun-24. Comparable c (ENC) coverage is availat Nautical Charts" in Sectic NOAA charts is at https:/	or larger scale Electronic N ole. See "Cancellation of N on I of this LNM for details	Navigational Chart NOAA Paper and Raster s. A list of all canceled		
18772 48th ChartTitle: Approache		Last LNM: 10/20	NAD 83		06/24
••	19 APPROACHES TO SA	AN DIEGO BAY. Page/S	ide: N/A		
ADD	Lower Left of Chart. This	is the Last Edition of this	s chart. It will be	NOS	
	canceled on 31-Jul-24.			Noc	
LAST EDITION	No new editions of chart	18772 will be published.	It will be canceled on	NOS 	
		r larger scale Electronic N e "Cancellation of NOAA P on I of this LNM for details	avigational Chart (ENC) Paper and Raster s. A list of all canceled		
18773 43rd		Loot   NM: 40/20			06/24
ChartTitle: San Diego	•••••••	Last LNM: 10/20	NAD 83		00/24
ChartTitle: San Diego Main Panel 19	•••••••		NAD 83		00/24
•	Вау	ge/Side: N/A		NOS 32-41-25.310N	117-09-15.970W
Main Panel 19	Bay 20 SAN DIEGO BAY. Pa Fixed Bridge Label; FIXEl NW-31425)	ge/Side: N/A	r vert cl 195 ft (Nos	32-41-25.310N NOS 32-41-31.160N	
Main Panel 19 CHANGE	Bay 20 SAN DIEGO BAY. Pa Fixed Bridge Label; FIXEl NW-31425) Fixed Bridge Label; FIXEl	<b>ge/Side: N/A</b> D BRIDGE HOR CL 600 FT D BRIDGE HOR CL 600 FT	Γ VERT CL 195 FT (NOS Γ VERT CL 214 FT (NOS	32-41-25.310N NOS 32-41-31.160N NOS 	117-09-15.970W
Main Panel 19 CHANGE CHANGE ADD	Bay 20 SAN DIEGO BAY. Pa Fixed Bridge Label; FIXEI NW-31425) Fixed Bridge Label; FIXEI NW-31425) Lower Left of Chart: This canceled on 31-Jul-24. No new editions of chart	ge/Side: N/A D BRIDGE HOR CL 600 FT D BRIDGE HOR CL 600 FT is the Last Edition of this 18773 will be published. larger scale Electronic N e "Cancellation of NOAA F on I of this LNM for details	F VERT CL 195 FT (NOS F VERT CL 214 FT (NOS s chart. It will be It will be canceled on avigational Chart (ENC) Paper and Raster s. A list of all canceled	32-41-25.310N NOS 32-41-31.160N NOS	117-09-15.970W
Main Panel 19 CHANGE CHANGE ADD LAST EDITION	Bay 20 SAN DIEGO BAY. Pa Fixed Bridge Label; FIXEI NW-31425) Fixed Bridge Label; FIXEI NW-31425) Lower Left of Chart: This canceled on 31-Jul-24. No new editions of chart 31-Jul-24. Comparable of coverage is available. See Nautical Charts" in Sectio NOAA charts is at https:/	ge/Side: N/A D BRIDGE HOR CL 600 FT D BRIDGE HOR CL 600 FT is the Last Edition of this 18773 will be published. r larger scale Electronic N e "Cancellation of NOAA F on I of this LNM for details /www.charts.noaa.gov/M Last LNM: 10/21	F VERT CL 195 FT (NOS F VERT CL 214 FT (NOS s chart. It will be It will be canceled on lavigational Chart (ENC) Paper and Raster s. A list of all canceled CD/Dole.shtml. NAD 83	32-41-25.310N NOS 32-41-31.160N NOS 	117-09-15.970W
Main Panel 19 CHANGE CHANGE ADD LAST EDITION 18774 12th ChartTitle: Gulf of Sar	Bay         20 SAN DIEGO BAY. Pa         Fixed Bridge Label; FIXEI         NW-31425)         Fixed Bridge Label; FIXEI         NW-31425)         Lower Left of Chart: This canceled on 31-Jul-24.         No new editions of chart: 31-Jul-24. Comparable of coverage is available. See Nautical Charts" in Sectio NOAA charts is at https://         Ed.       01-JUL-11	ge/Side: N/A D BRIDGE HOR CL 600 FT D BRIDGE HOR CL 600 FT is the Last Edition of this 18773 will be published. r larger scale Electronic N e "Cancellation of NOAA F in I of this LNM for details /www.charts.noaa.gov/M Last LNM: 10/21 Basin-Camp Pendleton	F VERT CL 195 FT (NOS F VERT CL 214 FT (NOS s chart. It will be It will be canceled on avigational Chart (ENC) Paper and Raster s. A list of all canceled CD/Dole.shtml.	32-41-25.310N NOS 32-41-31.160N NOS 	117-09-15.970W 117-08-59.930W  

### **SECTION V - ADVANCE NOTICES**

This section contains advance notice of approved projects, changes to aids to navigation, or upcoming temporary changes such as dredging, etc. Mariners are advised to use caution while transiting these areas.

## SUMMARY OF ADVANCED APPROVED PROJECTS

Approved	Project(s)

None

Project Date

Ref. LNM

### Advance Notice(s)

## CALIFORNIA-REPLACING SAFE WATER BUOYS WITH V-AIS-BUOY DISESTABLISHMENT

The U.S. Coast Guard will be removing the following Safe Water Buoys and will be replacing them with Virtual AIS (V-AIS) Aids to Navigation: LLNR 455 - Noyo Approach Lighted Whistle Buoy NA LLNR 2435 - Newport Harbor Entrance Lighted Bell Buoy NWP

LLNR 3010 - Long Beach Channel Approach Lighted Whistle Buoy LB LLNR 3840 - Morro Bay Approach Lighted Whistle Buoy MB LLNR 490 - Humboldt Bay Entrance Lighted Whistle Buoy HB LLNR 10 - San Diego Bay Approach Lighted Whistle Buoy SD

Direct any questions, comments, or feedback no later than 27 March, 2024 to LTJG Samantha Hu at 206-827-3518 or Samantha G. Koval@uscg.mil. 18600 18620 18640 18680 18700 18740 Charts. LNM: 05/24

### CALIFORNIA-SAN FRANCISCO TO SAN DIEGO-REMOVAL OF RACONS ON AIDS TO NAVIGATION

The U.S. Coast Guard will be removing the RACONs from aids to navigation located along the California Coast due to the consistent failure of the signals and that they are no longer considered necessary for safe navigation of the waterways. While there is no specific timeline for the removal of this equipment, it will be coordinated with servicing and discrepancy responses. The removal of the RACONs will be announced by Broadcast Notice to Mariners and published in the Local Notice to Mariners as Chart and Light List corrections. These aids to navigation are: Harding Rock Lighted Buoy HR (LLNR 4330): 37-50-17.661N 122-26-45.579W Los Angeles Approach Channel Lighted Whistle Buoy 3 (LLNR 3107): 33-41-16.012N 118-14-24.050W San Francisco Approach Lighted Whistle Buoy SF (LLNR 360): 37-44-59.761N 122-41-33.995W Long Beach Channel Approach Lighted Whistle Buoy LB (LLNR 3010): 33-41-24.013N 118-11-01.050W Mariners are requested to respond in writing to the Coast Guard District office with any comments on this change at D11-SMB-D11-LNM@uscg.mil. Any discrepancy for these or other Aids to Navigation should continue to be reported to the closest US Coast Guard Sector. Charts: 18007 18010 18022 18640 18649 18650 18680 18746 18749 18765 18772 LNM: 33/23

The U.S. Coast Guard will be permanently disestablishing the sound signal on Monterey Harbor Light 6 (LLNR 3970). The aid is in position: 36-36-30N

maintenance. The aid is in position: 37-10-54.281N, 122-23-38.253W. Direct any questions, comments, or feedback no later than 21 February, 2024

NORTHERN CALIFORNIA-HUMBOLDT-SOUND SIGNAL DEVICE CHANGE

### The U.S. Coast Guard is proposing to permanently discontinue the sound signal on the following Aids to Navigation:

Crescent City Harbor Lighted Whistle Buoy 2 (LLNR 545)

Crescent City Harbor Lighted Whistle Buoy 4 (LLNR 8365)

Humboldt Bay Lighted Bell Buoy 2 (LLNR 8135)

Turtle Rocks Bell Buoy 44 (LLNR 535)

Please direct questions, comments, or concerns no later than 22 March, 2024 to LTJG Samantha Hu at 510-437-2983 or Samantha.G.Koval@uscg.mil.

121-53-22W. Direct any questions comments or feedback no later than 13 March, 2024 to LTJG Samantha Hu at (206) 827-3518 or

Charts: 18600 18620

Samantha.G.Koval@uscg.mil.

### NORTHERN CALIFORNIA-MONTEREY-MONTEREY HARBOR LIGHT 6

# Charts: 18680 18685 NORTHERN CALIFORNIA-PIGEON POINT-TEMPORARY DISESTABLISHMENT

to LTJG Samantha Hu at (206) 827-3518 or Samantha.G.Koval@uscg.mil. Charts: 501 530 18010 18020 18680 NORTHERN CALIFORNIA-SAN FRANCISCO-SOUND SIGNAL DEVICE CHANGE

The U.S. Coast Guard is permanently discontinuing the sound signal on the following Aids to Navigation:

Alameda Naval Air Station Channel Entrance Lighted Bell Buoy 1 (LLNR 4745)

Alcatraz Lighted Bell Buoy AZ (LLNR 4310)

Pillar Point Harbor Entrance Lighted Bell Buoy 3 (LLNR 4140)

San Francisco Main Ship Channel Lighted Bell Buoy 7 (LLNR 4190)

Pillar Point Harbor Entrance Lighted Gong Buoy 1 (LLNR 4130)

Please direct questions, comments, or concerns no later than 22 March, 2024 to LTJG Samantha Hu at 510-437-2983 or Samantha.G.Koval@uscg.mil.

18640 18680 Charts:

SOUTHERN CALIFORNIA-LOS ANGELES TO MORRO BAY-SOUND SIGNAL DEVICE CHANGE

The U.S. Coast Guard is proposing to permanently discontinue the sound signal on the following Aids to Navigation:

Ventura Marina Entrance Lighted Whistle Buoy 2V (LLNR 3675)

Mouse Rock Bell Buoy 3MR (LLNR 3955)

Please direct questions, comments, or concerns no later than 22 March, 2024 to LTJG Samantha Hu at 510-437-2983 or

The U.S. Coast Guard will be temporarily disestablishing the light on Pigeon Point Light (LLNR 320) for approximately 18 months due to planned

LNM: 03/24

LNM: 05/24

LNM: 06/24

LNM: 05/24

Proposed Project(s)

None

## **SECTION VI - PROPOSED CHANGES**

Periodically, the Coast Guard evaluates its system of aids to navigation to determine whether the conditions for which the aids to navigation were established have changed. When changes occur, the feasibility of improving, relocating, replacing, or discontinuing aids are considered. This section contains notice(s) of non-approved, proposed projects open for comment. SPECIAL NOTE: Mariners are requested to respond in writing to the District office unless otherwise noted (see banner page for address).

### PROPOSED WATERWAY PROJECTS OPEN FOR PUBLIC COMMENT

Closing

Proposed Change Notice(s) CALIFORNIA-REPLACING SAFE WATER BUOYS WITH V-AIS- PROPOSED CHANGE The U.S. Coast Guard is proposing to remove the following Safe Water Buoys and replace them with Virtual AIS (V-AIS) Aid to Navigation: Los Angeles Approach Channel Lighted Whistle Buoy 3 - LLNR 3107 Long Beach Channel Approach Lighted Whistle Buoy LB - LLNR 3010 Redendo Harbor Entrance Lighted Bell Buoy RB - LLNR 3325 Oceanside Approach Lighted Whistle Buoy OC - LLNR 2290 Tomales Bay Outside Bar Gong Buoy TB – LLNR 8025 Santa Barbara Harbor Lighted Bell Buoy SB - LLNR 3755 Arena Cove Lighted Bell Buoy A – LLNR 415 Bodega Harbor Approach Lighted Gong Buoy BA - LLNR 7765 Port Hueneme Entrance Lighted Whistle Buoy PH - LLNR 3595 Santa Cruz Lighted Whistle Buoy SC - LLNR 4080 Mendocino Bay Whistle Buoy MB - LLNR 440 Little River Bell Buoy LR - LLNR 435 Albion River Lighted Whistle Buoy AR - LLNR 430 Pillar Point Harbor Approach Lighted Buoy PP – LLNR 330 Direct any questions, comments, or feedback no later than 08 March, 2024 to LTJG Samantha Hu at 206-827-3518 or Samantha.G.Koval@uscg.mil. LNM: 02/24 Charts: 18640 18680 18700 18720 18740 NORTHERN CALIFORNIA-SAN FRANCISCO-HUMBLODT BAY-SOUND SIGNAL DEVICE CHANGE The U.S. Coast Guard is proposing to permanently discontinue the sound signal on the following Aids to Navigation: Oakland Harbor Bar Channel Lighted Bell Buoy 1 (LLNR 4605) Crescent City Harbor Lighted Bell Buoy 6 (LLNR 8375) Please direct questions, comments, or concerns no later than 13 March, 2024 to LTJG Samantha Hu at 510-437-2983 or Samantha.G.Koval@uscg.mil. LNM: 03/24

Charts: 18603 18653

## **SECTION VII - GENERAL**

This section contains information of general concern to the Mariners. Mariners are advised to use caution while transiting these areas.

# ANNOUNCEMENT – U.S. Coast Pilot® 7 and U.S. Coast Pilot® -NEW EDITIONS-Spring 2023

PUBLICATION-National Oceanic Atmospheric Administration (NOAA) - U.S. Coast Pilot 7, Pacific Coast: California, 55th Edition, 2023, has been issued and is ready for free download and weekly updates at www.nauticalcharts.noaa.gov/publications/coast-pilot/index.html. Only Print-on-Demand (POD) bound copies are available for purchase; visit nauticalcharts.noaa.gov/publications/print-agents.html#coast-pilot. The 2023 Edition cancels the preceding 2022 Edition, and incorporates all previous corrections.

ARIZONA/NEVADA-COLORADO RIVER-BRIDGE NEW LAUGHLIN-BULLHEAD CITY BRIDGE- The new bridge, in approximate position 35-03-17N 114-36-45W, completely spans the waterway. Work continues Monday through Friday, 0630 to 1430. The center span of the bridge provides 30 ft of vertical clearance at ordinary high water and is lighted on the upstream and downstream sides with green center channel lights. For on-site conditions contact 702-455-6030 or 702-817-7088, or 702-286-0137. For further information contact the Coast Guard Bridge Office at 510- 437-3515.

CALIFORNIA-SAN DIEGO TO SANTA ROSA ISLAND-SUBMERGED GEAR OPERATIONS Astrion will be conducting underwater operations from 5-15 February, 2024 off the coast of Southern California near positions: 32-41-12N 119-06-36W 34-06-18N 119-12-06W

LNM: 22/23

LNM: 02/24

Ref. LNM

Docket No.

33-20-00N 119-36-00W M/V INDEPENDENCE will be monitoring VHF-FM Chan. 13 & 16. Mariners are requested to transit the area with caution. For more information or details contact, Steve Canale at 360-434-8624.

CALIFORNIA-SAN DIEGO TO SANTA ROSA ISLAND-SUBMERGED GEAR OPERATIONS

LOWER COLORADO RIVER-LAKE HAVASU-MARINE EVENT The Lake Havasu Yacht Club will be sponsoring the McCulloch Cup Regatta on 16-17 March, 2024. The event will involve approximately 20 sailing catamarans racing on a course in North Lake Havasu from 11:00am to 4:00pm each day. Mariners are advised to exercise caution while transiting the area. For more details or comments, contact Rex Miller at 760-801-4968.

LOWER COLORADO RIVER-LAUGHLIN NV TO LAKE HAVASU CITY AZ -MARINE EVENT Dangie Bros, INC. will be sponsoring the Boat Train event from 15-19 March, 2024. The event will consist of five houseboats interconnected creating one continuous vessel starting from Laughlin NV and ending in Lake Havasu City AZ. Mariners are requested to transit the area with caution. For more details or comments, contact Marlena Muro at 909-763-8855.

LOWER COLORADO RIVER-PARKER, AZ-MARINE EVENT The Arizona Dragboat Association will be sponsoring the ADBA March Mayhem marine event from 8-10 March, 2024. The event will consist of approximately 100 total vessels racing on a course near La Paz County Park from 8:00am to 5:00pm each day. Mariners are requested to transit the area with caution. For more details or comments, contact Jeremy Denny at 602-614-0560.

LOWER COLORADO RIVER-PARKER, AZ-MARINE EVENT International Water Ski Racing Association will be sponsoring the International Open Water Ski Race from 8-10 March, 2024 from 7:00am to 5:00pm each day. The event will involve approximately 30 vessels pulling water-skiers on a closed course in the vicinity of the Blue Water Resort & Casino. Mariners are requested to transit the area with caution. For more details or comments, contact Brian Vesely at 982-208-2263.

LOWER COLORADO RIVER-LAKE HAVASU-MARINE EVENT RPM Racing Enterprises will be sponsoring the Mark Hahn Memorial 300 Mile Personal Watercraft (PWC) Endurance Race from 23-25 February, 2024 from 7:00am until 6:00pm. The event will consist of approximately 60 participants on PWCs racing on a 10-mile loop starting off Point Beach at Lake Havasu State Park. A special local regulation will be enforced for this event. Non-participants will be prohibited from entering or blocking the event course while the event is taking place. For more information or details, contact Ross Wallach at 310-318-4012.

Dutra is conducting marine operations for the material placement and debris removal occurring at Lost Isle Resort on Acker Island from 15 February, 2024 until 30 April, 2024. CB TM20 equipped with a Bucyrus-Erie 88b Excavator along with a TB will be utilized on the project and will be monitoring CHF-FM Chan. 9, 16, & 68A. The crane barge will be spudded in with flashers on all corners along with all other marine equipment. Mariners are requested to transit the area with caution. For more details or comments contact Lucas Dutra at 707-378-3822.

Manson Construction Co. will be conducting marine construction to the wharf at Alcatraz Island at 37-49-36N 122-25-15W. Construction will begin on 23 January, 2023 and be completed on 04 October, 2025. During construction DB HAGAR will be utilizing divers during low tide. Tug WESTAR will be assisting DB HAGAR and monitoring VHF-FM Chan. 13 and 16. Mariners are requested to transit the area with caution. For more details or comments contact Matt Lehmann at 510-529-1583.

Chart 18656 LNM: 47/23

THIRD STREET BRIDGE-The east side red/green bascule light is extinguished due to sidewalk repairs. Estimated time to reenergize the light is 11 March, 2024. For further information contact the Coast Guard Bridge Office at 510-219-4366.

CAPITAL CITY HWY (Route 51) BRIDGE-Caltrans is conducting rehabilitation of the bridge until 27 June, 2025. Work will be conducted during daylight hours, 7am to 5:30pm, Monday through Friday, and will include the use of barges, work boats, turbidity curtains, and access piers. (See AmRiv\_SiltCurtain\_BargeLocation.pdf in the enclosure section.). During the workday, barges can be moved for the safety of navigation with one hour notice to the contractor via VHF-FM CH 16 or by cell at 916-532-8208. Mariners should contact the contractor before transiting the bridge to determine location of turbidity curtains. Barges will be unmanned and moored at their work locations overnight. Each corner of each barge will be lighted at night with steady burning red lights. At least 25 feet of horizontal clearance for navigation will be available at all times. Mariners are requested to transit the area with caution. For further information, contact the Coast Guard Bridge Office at 510-437-3461. Chart 18662

LNM: 23/22

LNM: 05/24

LNM: 02/24

LNM: 06/24

LNM: 02/24

LNM: 06/24

INM: 04/24

LNM: 06/24

LNM: 50/22

LNM: 03/24

# NORTHERN CALIFORNIA-ALCATRAZ ISLAND-MARINE CONSTRUCTION

# BENICIA-MARTINEZ (UP) RAIL BRIDGE-The westside north pier red fender light is extinguished. Estimated time of repair is unknown. For further information contact the Coast Guard Bridge Office by telephone at 510-437-3514 or by email at D11-SG-M-DPW-Bridges@uscg.mil.

# NORTHERN CALIFORNIA-DELTA & RIVERS-MIDDLE RIVER-BRIDGE

NORTHERN CALIFORNIA-ACKER ISLAND-MARINE OPERATIONS

# NORTHERN CALIFORNIA-CARQUINEZ STRAIT-BRIDGE

Chart 18661

Chart 18653

Chart 18740

# NORTHERN CALIFORNIA-DELTA & RIVERS-AMERICAN RIVER-BRIDGE

### NORTHERN CALIFORNIA-CHINA BASIN-BRIDGE

NORTHERN CALIFORNIA-DELTA & RIVERS-MIDDLE RIVER-BRIDGE CA ROUTE 4-The downriver northeast dolphin has been partially removed, exposing the center steel pile of the dolphin. There is no protection around the steel pile. A red light is mounted atop the steel pile. Mariners are urged to transit the area with caution. For further information contact the Coast Guard Bridge Office at 510-437-3516.

NORTHERN CALIFORNIA-DELTA & RIVERS-NAPA RIVER-BRIDGE HIGHWAY 37 BRIDGE-Repairs to the damaged east and west side fenders will take place Monday through Friday, during daylight hours, 01 Nov, 2023 through 01 May, 2024. The 188' X 60' crane barge "MORTY" or "KELSO" will be on-site along with the tug "PHYLLIS T" or "BECKY T" and will be moored, with anchors and spuds, in the channel span at various times, upstream and downstream of the bridge, temporarily reducing horizontal clearance of the bridge. During the workday, the barge can be moved for navigational safety if at least a two-hour notice is given to the tug via VHF-FM Channel 13, 14, or 16 or via cell phone at 415-686-9397. After normal working hours, the tug and barge will be moored off-site and the channel span of the bridge will be clear. After hours mariners can call 415-300-5336 or 415-686-3938 to report any discrepancies at the work site. For further information mariners can contact the Coast Guard Bridge Office at 510-437-3461.

CA ROUTE 4 BRIDGE- Critical bridge rehabilitation is taking place 7:00am to 3:30pm Monday through Friday. Due to continued supply chain issues, Caltrans is anticipating a 30 April, 2024 time frame for project completion. The swing span WILL NOT open for the passage of vessels. In the closed position, the bridge provides 12' vertical clearance above mean high water. Vessels able to transit the bridge while closed can continue to do so at any time. For conditions at the work site, mariners can contact the contractor at 209-513-7309 or 415-375-5549; or Caltrans at 209-470-8835 or 209-465-0935. For further information, contact the Coast Guard Bridge Office at 510-437-3461.

BLACK POINT RAILROAD BRIDGE- The upstream northeast side fenders are damaged and may not offer adequate protection for the bridge or vessels. Mariners are urged to exercise caution when transiting through the bridge. Estimated time of repairs is unknown. For comments, contact the Coast Guard Bridge Office at (510) 437-3461. Chart 18654

NORTHERN CALIFORNIA-DELTA & RIVERS-PETALUMA RIVER-BRIDGE HIGHWAY 37 BRIDGE- Caltrans will be conducting bridge fender repairs, utilizing an 90'x80' spudded barge moored outside the navigational channel on the east side, Monday-Friday, 6am-5pm, from 15 Dec, 2023 to 31 May, 2024. Mariners are urged to use caution when transiting the bridge. For a depiction of the damage and exact location, see HWY37FenderDamage.pdf in the enclosure section of this notice. For further information contact the Coast Guard Bridge Office at 510-437-3461. Chart 18654

RIO VISTA BRIDGE-The upriver and downriver green center channel lights on the lift span are not operational. The center span channel lights show red in all positions, even when the span is in the fully open-to-navigation position. The bridgetender will be able to inform any vessel requesting an opening when the lift span is fully open. Estimated time of repair is unknown. For further information contact the Coast Guard Bridge Office at 510-437-3516. Chart 18661

RIO VISTA BRIDGE-Due to recalibration of the back up bridge span drive, the lift span of the bridge will open on signal if at least 4-hours notice is given to the drawtender at 707-374-2134. In addition, wire rope replacement will start at 7 pm on 4 March, 2024. Therefore, starting at 7:00pm on 4 March, 2024 the drawspan of the bridge will operate as follows; Monday through Saturday, 7:00pm to 7:00am the following day, the bridge will be secured in the closed-to-navigation position for wire rope replacement and at all other times, the bridge will open on signal if at least 4-hours notice is given to the bridge tender at 707-374-2134. It is anticipated wire rope replacement will take at least 40 nights to complete, it may take longer, dependent on weather. To comment on the proposed upcoming changes in the operating schedule for the bridge email D11-SG-M-DPW-Bridges@uscg.mil or call 571-607-2207. For further information contact the Coast Guard Bridge Office at 510-437-3516.

REPLACEMENT BUTTE CITY BRIDGE- Replacement bridge construction continues Monday through Friday during daylight hours until 25 Sep, 2026. A temporary trestle, along with falsework, has been installed at the bridge site. A temporary navigation span during construction will be just west of the existing bridge's pivot pier, 435 feet west of new bridge abutment, and is lighting at night with a green center channel light on the upriver and downriver portion of the trestle. Red lights will mark low steel of the remaining spans of the trestle. A buoy line will be installed, pending Coast Guard approval, to guide vessels through the bridge construction area (see ButteConstructionLighting-BuoyLine.pdf enclosure at the end of this notice). The temporary navigation span will provide at least 32 feet of horizontal clearance and 14 feet of vertical clearance from ordinary high water to low steel of the temporary trestle. For on-scene conditions contact Golden State Bridge, Inc, at 415-720-6577 or 925-260-0403 or Caltrans at 530-941-8272 or 530-682-3931. For further information contact the Coast Guard Bridge Office at 510-437-3461.

NORTHERN CALIFORNIA-DELTA & RIVERS-SACRAMENTO RIVER-BRIDGE TOWER DRAWBRIDGE-Caltrans is requesting to secure the liftspan of the bridge in the closed-to-navigation position from 2:15pm to 3:30pm on 7 March, 2024 for an community event. When closed the bridge provides 29 feet of vertical clearance at mean high water. Vessels able to transit the bridge while closed can continue to do so at any time. In the event of an emergency, the bridge can open immediately after all pedestrians clear the bridge. Comments concerning this proposed temporary schedule change will be received by the Coast Guard via email at D11-SG-M-DPW-Bridges@uscg.mil through 2 February, 2024.

LNM: 03/24

# Chart 18661

# Chart 18661

NORTHERN CALIFORNIA-DELTA & RIVERS-OLD RIVER-BRIDGE

# NORTHERN CALIFORNIA-DELTA & RIVERS-SACRAMENTO RIVER-BRIDGE

# NORTHERN CALIFORNIA-DELTA & RIVERS-SACRAMENTO RIVER-BRIDGE

# Chart 18661 NORTHERN CALIFORNIA-DELTA & RIVERS-SACRAMENTO RIVER-BRIDGE

Chart 18662

Chart 18654

LNM: 28/23

LNM: 49/22

LNM: 05/24

LNM: 46/23

LNM: 44/23

LNM: 42/23

LNM: 41/23

LNM: 50/23

NORTHERN CALIFORNIA-DELTA & RIVERS-PETALUMA RIVER-BRIDGE

TOWER BRIDGE-The lift span of the bridge will be secured in the closed-to-navigation position from 10am to 9pm on 11 February, 2024 and 13 February, 2024 for a film production event. When closed the bridge provides 29' of vertical clearance at mean high water. Vessels that can transit the bridge while closed can continue to do so at any time. In the event of an emergency, the span can open on signal if at least one-hour notice is given to the drawtender. For further information contact the Coast Guard Bridge Office at 510-437-3461.

PIONEER BRIDGE-The downriver, east navigation span, green center channel light is extinguished. For further information contact the Coast Guard Bridge Office at 510-437-3514. Chart 18664 LNM: 06/24

CROWS LANDING ROAD BRIDGE-Replacement of the bridge is ongoing. Work is being conducted Monday through Friday 6am to 4pm until 30 June, 2024. A temporary bridge, with a removable span, is installed to facilitate construction. With the span removed, the temporary bridge will provide, at a minimum, 15ft of horizontal clearance. Temporary falsework has also been installed. The temporary falsework's navigation span will provide 16ft of vertical clearance at Ordinary High Water when the temporary bridge's removable span is removed. Upriver and downriver red channel margin lights and green center channel lights will mark the temporary navigation span at night. To view the temporary navigation span and lighting, see the TemporaryBridge\_FalseworkLighting.pdf enclosure at the end of this notice. Mariners are requested to use extreme caution when transiting the work site. For conditions at the project site, mariners can contact the contractor at 916-869-8210. For further information contact the Coast Guard Bridge Office at 510-437-3461.

THREE MILE SLOUGH BRIDGE- The lift span of the bridge will be secured in the closed-to-navigation position from 02 Jan, 2024 through 30 Jun, 2024, to conduct major mechanical and electrical rehabilitation. During the work, the lift span will not be able to open for the passage of vessels. In the closed position the bridge provides 12 feet of vertical clearance at mean high water. Vessels able to pass through the bridge while closed can continue to do so at any time. For further information contact the Coast Guard Bridge Office at 571-607-5820. Chart 18661 LNM: 50/23

continue to do so at any time. Estimated time of repair, unknown. For further information contact the Coast Guard Bridge Office at 510-467-3516. Chart 18661 LNM: 25/23 NORTHERN CALIFORNIA-FORT BRAGG-BUOY DEPLOYMENT Oneka Technologies will deploy two wave monitoring research buoys on 07 October, 2023 near Fort Bragg, CA with the characteristics of FI Y 2.5s at 39-26-38.26N 123-49-27.48W and 39-26-36.71N 123-49-23.20W. RV SCULLY will be deploying the buoys and will be monitoring VHF-FM Chan. 16. The buoys will be deployed until 10 July, 2025. Mariners are requested to transit the area with caution. For more details or comments contact

NORTHERN CALIFORNIA-HUMBOLDT-WIND ENERGY PROJECT The Humboldt Wind Energy Area includes the joint Fisheries Communication Plan developed by RWE and Vineyard Offshore to inform and guide communications between leaseholders in the Humboldt Wind Energy Area located 17-29 nautical miles off the coast of Humboldt, the fishing industry, and other marine users. The current version of this Plan, along with all subsequent revisions, will be available on the Companies' websites. RWE: https://americas.rwe.com/-/media/RWE/RWE-USA/documents/rwe-vineyard-offshore-joint-fcp.pdf. Vineyard Offshore:

https://www.vineyardoffshore.com/california. Please provide any feedback on this plan via email to Rick Robins at rick.robins@rwe.com 757-876-3778 or Lucia Ordonez at lordonez@vineyardoffshore.com 707-572-9011. Chart 18620

The Coast Guard received a report of a submerged 100' towing vessel on the Little Connection Slough at 38-03-29N 121-30-02W and is in approximately 10ft of water and partially visible above the waterline. Mariners are requested to transit the area with caution. For more details or comments contact USCG Sector San Francisco Waterways at 415-399-7443 or SFWaterways@uscg.mil

Kinnetic Environmental has deployed two research buoys in Monterey Bay in support of Central Coast Long-Term Environmental Assessment Network (CCLEAN) program, in position: 36-53-29N 121-55-30W

Both buoys are 4 foot tall white cans with 2 orange retroreflective bands and an orange diamond marked "Warning" with the phone number 831-457-3950. Both buoys are lit at night with a yellow flashing light flashing once every 4 seconds. Due to the scientific equipment attached mariners are advised to stay clear. For further comments or details contact Greg Cotton at 831-239-6192. Chart 18685

University of California Santa Barbara has deployed research Wave Buoy Station CDIP 266 in position 36-50-41N 121-49-28W with characteristics of a flashing yellow light every 5 seconds. Mariners are requested to transit the area with caution. For more details or comments contact University of California Santa Barbara at 858-534-3032 or admin@cdip.ucsd.edu.

LNM: 06/24

LNM: 46/23

LNM: 40/23

LNM: 06/24

LNM: 37/23

LNM: 43/23

LNM: 17/23

### NORTHERN CALIFORNIA-DELTA & RIVERS-SACRAMENTO RIVER-BRIDGE

## NORTHERN CALIFORNIA-DELTA & RIVERS-SACRAMENTO RIVER-BRIDGE

## NORTHERN CALIFORNIA-DELTA & RIVERS-SAN JOAQUIN RIVER-BRIDGE

NORTHERN CALIFORNIA-DELTA & RIVERS-THREE MILE SLOUGH-BRIDGE

## ZUCKERMAN BROTHERS BRIDGE-The retractable span of the bridge is secured in the closed-to-navigation position due to mechanical and electrical issues. When closed the bridge provides 16 feet of vertical clearance at mean high water. Vessels able to transit the bridge while closed can

NORTHERN CALIFORNIA-DELTA & RIVERS-TURNER CUT-BRIDGE

# NORTHERN CALIFORNIA-LITTLE CONNECTION SLOUGH-SUBMERGED VESSEL

# NORTHERN CALIFORNIA-MONTEREY BAY-BUOY DEPLOYMENT

# NORTHERN CALIFORNIA-MONTEREY BAY-BUOY DEPLOYMENT

Chart 18685

Chart 18661

36-42-40N 121-54-40W

Jeff Williams at 707-974-0917.

Chart 18620

The Monterey Bay Aquarium Research Institute (MBARI) will be conducting 24/7 autonomous, unmanned maritime vehicle operations of two Liquid Robotics, Inc. Wavegliders from 25 January, 2024 until 31 December, 2024 between latitudes 36-18-00N and 37-12-00N and will extend shoreward from as far west as 122-58-35W longitude. Operations consist of scientific ocean data collection. Wave Glider carries no fuel, lubricants, or hydrocarbons, is wave powered, remotely attended from MBARI, moving at speeds of ~1kt, and designed to give way or part if encountered by a vessel. It is approximately 8' x 2' (surfboard size), yellow/copper in color, with a contact plaque and mast extending 1 meter above the water surface supporting a flag. Mariners are advised to use caution when transiting the area. For further information, authorities and mariners can contact MBARI at 831-775-1700, waveglider@listserver.mbari.org , or Liquid Robotics 24/7 WGOC Operations at 888-574-4574 or 408-636-4205.

NORTHERN CALIFORNIA-MONTEREY-USV OCEANOGRAPHIC RESEARCH Saildrone, INC. is conducting oceanographic research with two Uncrewed Surface Vehicles (USV) called SAILDRONE VOYAGER in the waters offshore of Farallones, approximately 6 NM of Noonday Rock from 8-29 February, 2024. Saildone Explorers are 32ft in length, bright orange in color, with a tri-color light on top of the mast. Mariners are requested to transit the area with caution. For more details or comments, contact Saildrone Mission Control at missioncontrol@saildrone.com or 510-722-6070.

FRUITVALE AVE RAIL BRIDGE-The lift span of the rail bridge is kept in the partially opened position providing 80 feet of vertical clearance at mean high water. The lift span has been repaired and can be raised to its fully upon position upon request from the Fruitvale Highway bridge operator. When the lift span of the railroad bridge is in the partially open position and the bascule span of the adjacent highway bridge is in the closed position, the lift span will show two red 180-degree center span lights on the upstream and downstream lower edge of the span. When the bascule span of the highway bridge is in the fully opened position, the lift span of the railroad bridge will show two 360-degree green lights, providing a range for the centerline of the channel between both highway and railroad bridges. For further information contact the Coast Guard Bridge Office at 510-437-3516.

NORTHERN CALIFORNIA-OAKLAND INNER HARBOR-BRIDGE FRUITVALE AVE RAIL BRIDGE-The lift span of the rail bridge will be secured in the closed-to-navigation position 7:00am to 3:30pm, weekdays, 23 February, 2024 through 4 March, 2024 for the installation of navigation lighting. During working hours, the span will open on signal if at least a 2hour advance notice is given to the drawtender at the Fruitvale Ave (Miller Sweeney) highway bridge. After the workday, the lift span will be secured in the partially open-to-navigation position providing 80 feet of vertical clearance at mean high water. Mariners can submit comments to the Coast Guard concerning this proposed temporary schedule change via email at D11-SG-M-DPW-Bridges@uscg.mil or telephone at 510-219-4366 through 12 February, 2024.

Reef Check Foundation have deployed underwater equipment offshore Monterey Bay, CA within the following coordinates: 36-36-17N 121-52-46W 36-36-18N 121-52-49W

All equipment will be established until 24 Mar 24. Mariners are requested to transit the area with caution and avoid anchoring within the coordinates listed above. For more details or comments contact Dan Abbot at 510-684-7835. Chart 18685

SAILDRONE, INC. in collaboration with NOAA's National Data Buoy Center (NDBC), is conducting surveys at 37-21-21N 122-52-51W with an Uncrewed Surface Vehicle (USV), called a "SAILDRONE EXPLORER". This vehicle will remain on station from 31 August, 2023 util 31 August, 2024. Saildrone vehicles are 23 feet in length, orange in color, have a white all around light on top of the wing and are marked "SAILDRONE". The vehicle will have limited maneuverability during survey operations. Mariners are requested to remain greater than 500 meters away from the research equipment and to transit the area with caution. For more details or comments contact Saildrone at 510-722-6070 or missioncontrol@saildrone.com.

NORTHERN CALIFORNIA-OFFSHORE SAN FRANCISCO-SURVEY OPERATIONS SAILDRONE, INC. is conducting offshore oceanographic research and survey testing and will operate Unmanned Surface Vehicles (USV's) called SAILDRONE EXPLORER and SAILDRONE VOYAGER until 31 March, 2024 in the area between the eastbound traffic lane and southbound traffic lane extending out to the Pioneer Canyon Area. The operations will be conducted within the following coordinates. 37-40-09N 122-46-01W

The Saildrone Explorer is 23 feet long, 16 feet tall, painted orange with a white all-around light on top and marked SAILDRONE. The Saildrone Voyager is 33 feet long, 21 feet tall and painted orange or gray with a tri-color light on top. Saildrones will broadcast AIS and travel at a speed up to 5 knots. Mariners are requested to transit the area with caution. For more details or comments contact Saildrone Mission Control at 510-722-6060 or missioncontrol@saildrone.com.

NORTHERN CALIFORNIA-OFFSHORE SAN FRANCISCO-SURVEY OPERATIONS SAILDRONE, INC. is conducting oceanographic survey operations and will operate an Unmanned Surface Vehicles called Saildrone Explorer and Saildrone Voyager until 31 Mar. 2024. The operations will be conducted 0.8 nm South of General Anchorage 9 in San Francisco Bay and bounded by the following coordinates. Area 1:

LNM: 05/24

LNM: 05/24

LNM: 25/23

LNM: 05/24

LNM: 12/21

LNM: 36/23

LNM: 51/23

## NORTHERN CALIFORNIA-MONTEREY- WAVEGLIDER DATA COLLECTION

# NORTHERN CALIFORNIA-OAKLAND INNER HARBOR-BRIDGE

# Chart 18650

## NORTHERN CALIFORNIA-OFFSHORE MONTEREY BAY-UNDERWATER OPERATIONS

# NORTHERN CALIFORNIA-OFFSHORE PT MONTARA-SUVERY OPERATIONS

37-39-34N 122-44-19W 37-13-12N 122-44-17W

Charts: 18680 18700

Chart 18685

Chart 18640

Chart 18649

36-36-15N 121-52-50W 36-36-14N 121-52-46W

37-25-36N 123-13-15W

NORTHERN CALIFORNIA-OFFSHORE SAN FRANCISCO-SURVEY OPERATIONS

37-43-47N 122-17-53W 37-43-16N 122-18-26W 37-44-01N 122-19-22W Area 2: 37-42-13N 122-18-26W 37-42-41N 122-17-19W 37-41-45N 122-16-34W 37-41-11N 122-17-45W The Saildrone Explorer is 23 feet long, 16 feet tall, painted orange with a white all- around light on top and marked SAILDRONE. The Saildrone

or missioncontrol@saildrone.com.

Chart 18007

Chart 18661

Chart 18650

37-40-03.09N 122-23-13.04W 37-40-03.05N 122-23-12.61W

### NORTHERN CALIFORNIA-OLD RIVER-HAZARD TO NAVIGATION

### NORTHERN CALIFORNIA-OYSTER COVE MARINA-BUOY DEPLOYMENT

Kilroy Realty has deployed two buoys at the entrance to Oyster Cove Marina at

caution. For details or comments contact Coast Guard Sector San Francisco Waterways at 510-612-9729.

#### are lit at night with a yellow flashing light flashing once every 4 seconds, FI Y4s. Between the break wall and the pier there is a white line with small floats connected to both buoys. Mariners are advised to use caution in the area to avoid entanglement. For comments or details, contact Travis Lund at 510-419-2392.

#### NORTHERN CALIFORNIA-PACIFICA-BUOY DEPLOYMENT Environmental Science Associates has deployed a private aid approximately 0.85 miles offshore of the Pacifica Municipal Pier at 37-37-5N 122-30-37W for the collection of wave and water level information from 7 September, 2023 to 8 August, 2024. A 23' North River dory boat will be

Voyager is 33 feet long, 21 feet tall and painted orange or gray with a tri-color light on top. Saildrones will broadcast AIS and travel at a speed up to 5 knots. Mariners are requested to transit the area with caution. For more details or comments contact Saildrone Mission Control at 510-722-6070

The Coast Guard has received a report of downed powerlines in Old River from Mandeville Island to Webb Tract. The downed powerlines have been cut by PG&E and remain laying on the bottom of Old River. Mariners are recommended to avoid anchoring in the area and transit the area with

Both buoys are white 36" cylinders with orange retroreflective bands and an orange diamond marked "Danger Barrier Marina Closed". Both buoys

If this proposed temporary change to the normal operating regulation of the bridge will severely impact economic activity on the waterway, or you wish to comment on this, please do so by emailing D11- SG-M-DPW-Bridges@uscg.mil. Comments will be received until close of business on 16

spans by 6 feet. Temporary underdeck work platforms will be installed in spans 12-18 and 21-27, reducing the vertical clearance by three feet. Tarpaulins will be used as containment around all pier columns. An Andersen under-bridge below-deck worker access vehicle will be used during the installation of the temporary containment and temporary platforms. At no time will in-water work be conducted in the main navigation span between piers 19-20, and mariners should this span at all times during this project. For conditions at the bridge, mariners can contact the contractor at 407-489-5386, 303-579-1383, or 910-279-3365. For further information contact the Coast Guard Bridge Office at 510-437-3515.

unreliable and may be extinguished. Investigations to determine the cause of the unreliability of the lights and signals, and plans to repair, are in

#### NORTHERN CALIFORNIA-SACRAMENTO RIVER-BRIDGE TOWER BRIDGE- Caltrans is proposing to secure the lift span in the closed-to-navigation position from 8:00am until 11:15am on Saturday, 16 March, 2024; and from 7:00am until 1:00pm on Sunday, 17 March, 2024, for community events. When closed the bridge provides 29 feet vertical

# Chart 18664

# NORTHERN CALIFORNIA-SACRAMENTO RIVER-REDUCED VERTICAL CLEARANCE

### NORTHERN CALIFORNIA-SAN FRANCISCO BAY-BRIDGE WEST SPAN SAN FRANCISCO/OAKLAND BAY BRIDGE-During periods of rain, the operation of the navigation lights and fog signals on the bridge are

the works. Mariners should exercise caution when transiting the bridge until the navigation lights and fog signals are once again reliable. Report outages of the navigation lights and the fog signals to the U.S. Coast Guard at 510-219-4366.

LNM: 51/23

LNM: 01/23

LNM: 48/23

LNM: 37/23

LNM: 06/24

LNM: 41/23

LNM: 22/16

LNM: 01/24

# 37-44-30N 122-18-46W

#### monitoring VHF-FM Chan. 16. For more information or comments contact, Damien Kunz at 805-252-9895. Chart 18680

# clearance at mean high water. Vessels able to transit while closed can continue to do so at any time. In the event of an emergency, the bridge can

NORTHERN CALIFORNIA-SACRAMENTO RIVER-MARINE CONSTRUCTION River Forum will be conducting construction of two fish restoration projects from 16 October, 2023 until 29 February, 2024 at the Shea Island Side Channel Project and the Kapusta Island Side Channel Project. Heavy equipment will be used and navigating across the river between mile 287-290.

Mariners are requested to transit the area with caution. For more details or comments, contact Aurelia Gonzalez at 951-296-7121.

Overhead power cables upstream of Sacramento River at 38-03-54N 121-47-09W have a reported reduced vertical clearance to 119.5'.

NORTHERN CALIFORNIA-SAN FRANCISCO BAY-BRIDGE

open upon one hour notice.

Chart 18662

February, 2024.

SAN MATEO-HAYWARD BRIDGE–The painting of the steel towers continues. Work is being conducted Monday through Friday, 7:00am to 12:00am until 30 April, 2024. Temporary platforms will be installed around the base of piers 2 to 11 and 28-37, reducing horizontal clearance in each of those

GOLDEN GATE BRIDGE-Three 54' temporary under deck platforms; one 425' north of the south tower; one 1,825' and one 2,100' south of the north tower have been installed at the bridge. Temporary platforms reduce vertical clearance at the bridge by no more than 14'. The bridge's

NORTHERN CALIFORNIA-SAN FRANCISCO BAY-BRIDGE

#### maintenance travelers are in use during the project and will remain outboard of the furthest north and furthest south temporary platforms. The temporary platforms and maintenance travelers are lighted at night with all-round red lights (see PlatformLighting\_GG\_Bridge\_05Jan24.pdf at the end of this notice). For navigational safety the maintenance travelers can be moved by contacting the Golden Gate Bridge at 415-923-2220. Work is being conducted Monday through Saturday, 0700-1700 and 2100-0500. For conditions at the bridge, mariners can contact the contractor at 415-716-0384. For more details or comments contact the Coast Guard Bridge Office at 510-437-3516. Chart 18649 LNM: 02/24

NORTHERN CALIFORNIA-SAN FRANCISCO BAY-BRIDGE RICHMOND-SAN RAFAEL BRIDGE-Concrete/steel repairs and cleaning of the bridge continues. Work is being conducted Monday through Friday, 0500 to 1700, until 30 April, 2024. Temporary underdeck platforms have been installed from the western shore to pier 33 and between piers 43-46 reducing vertical clearance in each span by three feet. The upstream and downstream lower edge of each temporary platform is lighted at night with steady burning red lights (see R-SR\_Bridge\_Temp\_Platform\_Lighting.pdf at the end of this notice.) Two 160' X 50' barges and one 110' X 32' barge are being used to assist in the installation of the platforms and for the blasting and painting. One barge has been secured to pier 8 and will be left on-scene, overnight, unmanned. The outboard corners of the barge at pier 8 is lighted at night with steady red lights. Barge "37" and barge "32" can be contacted on VHF-FM Ch. 16, 13 and 14. At no time will the work impede the east or west navigation spans or their auxiliary spans. For conditions at the bridge, mariners can contact the contractor at 860-904-8787 or 443-847-6286. For further information concerning this project contact the Coast Guard Bridge Office at 510-437-3515.

Deteriorating concrete pilings above and below the waterline are present in the vicinity of the the south edge of Southampton Shoal Light (LLNR 5480). Mariners are requested to transit the area with caution. For more details or comments contact LT Miranda Brumbaugh at 510-437-2978 or Miranda.E.Brumbaugh@uscg.mil. Chart 18649 LNM: 23/15

U.S. Geological Survey has deployed 7 shallow water platforms south of the San Mateo Bridge in the following positions: 37-36-23N 122-10-51W

37-34-37N 122-10-18W 37-35-20N 122-10-50W 37-35-21N 122-10-50W 37-35-23N 122-10-27W 37-35-26N 122-09-39W

Chart 18653

37-35-30N 122-08-59W These stations will remain until February 2024 and have a white flashing light. Mariners are requested to transit the area with caution. For further

### NORTHERN CALIFORNIA-SAN LEANDRO BAY-BRIDGE

### NORTHERN CALIFORNIA-SAN LORENZO RIVER-BRIDGE LAUREL STREET BRIDGE- Work will resume for the installation of a new water conveyance pipeline. To conduct the work, a bucket truck on the

For more details or comments contact Justin Yee at 415-503-6788.

#### NORTHERN CALIFORNIA-SAN PABLO BAY-BUOY DEPLOYMENT US Army Corp of Engineers have deployed 3 meteorological recording stations in the San Pablo Bay area in the following coordinates:

# NORTHERN CALIFORNIA-SANTA CRUZ-HAZARDOUS AND SHOALING The Santa Cruz Harbor federal navigation channel is shallow, with shoaling extending across the entrance. Breaking waves across the entrance may

occur at all tides. Mariners are advised to use extreme caution when transiting the entrance and to check the latest sounding in-advance. The latest sounding is available on the Port District's website www.santacruzharbor.org. For more details or comments, contact LT William Harris at 415-399-7443.

LNM: 33/23

LNM: 46/23

LNM: 52/23

LNM: 31/22

LNM: 50/23

LNM: 31/23

LNM: 05/24

# NORTHERN CALIFORNIA-SAN FRANCISCO BAY-DETERIORATING CONCRETE PILINGS

# NORTHERN CALIFORNIA-SAN FRANCISCO BAY-METORLOGICAL MONITORING PLATFORM DEPLOYMENT

## details or comments contact Tim Elfers at 831-460-7479. Chart 18650

# BAY FARM ISLAND HIGHWAY AND PEDESTRIAN BRIDGES-The pier protection system at the bridges have deteriorated and may not offer adequate

#### bridge deck will be utilized to suspend a mobile platform from the side of the bridge, vertical clearance will be reduced by 6-feet. Work will take place Monday through Friday, 7:00am to 4:30pm, from 01 September, 2023 through 29 February, 2024. There will be no in-water work or equipment used during this project. Mariners are urged to use caution while transiting the bridge. For further information contact the Coast Guard Bridge

# Chart 18654

Chart 18649

Office at 510-437-3515. Chart 18685

38-04-32N 122-20-41W 38-01-51N 122-18-43W 37-52-39N 122-20-22W

Chart 18685

3514.

protection for the bridges as well as vessels transiting the bridge. Mariners are urged to transit both bridges with caution. The bridge owner is in the process of designing a replacement pier protection system. For more details or comments contact the Coast Guard Bridge Office at 510-437-

Chart 18749

Chart 18774

The Coast Guard received a report of a submerged 16' vessel north of Steamboat Slough at 38-11-21N 121-39-60W and is not visible from the waterline. Mariners are requested to transit the area with caution. For more details or comments contact USCG Sector San Francisco Waterways at 415-399-7443 or SFWaterways@uscg.mil.

NORTHERN CALIFORNIA-STOCKTON-SHOALING Shoaling has been reported in the Stockton Deep Water Channel in the vicinity of Stockton Channel LT 48. Due to the depth restrictions San Francisco Bar Pilots have reduced the controlling depth to 28.1'. A Virtual AIS (V-AIS) Aid to Navigation has been placed in position 37°57.1N 121°20.2W to help with safe navigation in the area. For more details or comments contact USCG Sector San Francisco Waterways at 510-612-9729 or SFWaterways@uscg.mil.

Sofar Ocean has deployed a research buoy approximately 1.4nm West of Pillar Point CA, in position 37-30-00.90N 122-31-57.68W. The buoy is a 15" diameter yellow sphere with a yellow light flashing every 2.5 seconds, Fl Y2.5s. For further comments or details contact Ciara Dorsay at 941-961-8543.

The USMC will be conducting small under water detonation for training on 28 February, 2024 from 8:00am until 4:00pm at 33-13-52N 117-26-24W. A 500-meter radius exclusion zone will be cleared of all boat traffic and visible sea life prior to detonation. Vessels will be monitoring VHF-FM Chan. 69. Mariners are requested to transit the area with caution. For more details or comments contact Ryan Courture at 580-301-3236.

SOUTHERN CALIFORNIA- OFFSHORE CATALINA ISLAND- AUTONOMOUS UNDERWATER VEHICLE OPERATIONS Boeing will be conducting autonomous underwater vehicle operations from 22 January through 30 September 2024.

Chart 18740 LNM: 03/24 SOUTHERN CALIFORNIA- PORT OF LOS ANGELES-DREDGING OPERATIONS Manson Construction Co. will be conducting dredging operations from 18 December, 2023 until 1 March, 2024 at the Port of Los Angeles between Berth 74 and Berth 75. DB VALKYRIE, MANSON 59, Flat barge 59, Flat barge 61 and Flat barge 62 will be monitoring VHF-FM Chan. 16 & 67.

SOUTHERN CALIFORNIA-ALAMITOS BAY-ANAHEIM BAY-WATERWAYS ANALYSIS AND MANAGEMENT SYSTEM (WAMS) STUDY The Coast Guard is conducting a Waterways Analysis and Management System (WAMS) study of the Alamitos Bay and Anaheim Bay. The study

#### focuses on the area's aids to navigation system, waterborne commerce, marine casualty information, port/harbor resources, emergency response plans, routine and emergency communication capabilities, and future development projects. Furthermore, this study seeks to obtain data on the effectiveness of the system of Aids to Navigation, as well as other waterway safety concerns. Any interested company or individual wishing to provide comments or participate in a user survey may do so via link at:https://www.research.https://www.research.net/r/FZBRS7P or contact LTJG Rubymar Sebastian at Rubymar sebastianechevarria@uscg.mil or via phone at (571)-613-2930.

SOUTHERN CALIFORNIA-CAMP PENDELTON-BUOY DEPLOYMENT Scripps Waverider CDIP Lighted Research Buoy 264 has been deployed 1.4 NM southwest of Red Beach, Camp Pendelton CA in position 33-17-23.8N 117-30-00.5W. The buoy is operated by Scripps Institute of Oceanography and is 3-foot diameter sphere with an attached telemetry whip antenna and a nighttime yellow color warning flashing light. The light timing sequence is a series of 5 flashes at 1-second intervals with a period of 20 seconds between each series. Visual range is one kilometer. The buoy is painted yellow and marked "Wave Buoy" with the phone number 858-534-3032. For further comments or details contact James Behrens at 858-534-3032.

CHANNEL ISLANDS BLVD EAST (MANDALAY BAY) & CHANNEL ISLANDS BLVD WEST (EDISON CANAL) BRIDGES-Rehabilitation of the bridges will take place 7 am to 3:30 pm, Monday through Friday, 15 February, 2023 through 15 March, 2024. No in-water work will be conducted at the east bridge. At the west bridge two 5' X 20' X 10' flexi-floats will be employed and will be secured with two 35' spuds. The flexi-floats will reduce horizontal clearance in the channel by no more than 10 feet. 8' X 11'cofferdams will encase the bridge columns at each bent. Only one channel of the west bridge will be impacted at any one time. The ends of the cofferdams and each corner of each flexi-floats will be lighted at night with steady burning red lights (See Channel\_Islands\_Bridge\_Rehab.pdf at the end of this article.) For the safety of navigation, the flexi-floats can be moved with a 30-

LNM: 50/23

LNM: 44/23

LNM: 25/23

LNM: 50/23

LNM: 05/24

LNM: 02/24

LNM: 43/23

NORTHERN CALIFORNIA-STEAMBOAT SLOUGH-SUBMERGED VESSEL

# NOTHERN CALIFORNIA-PILLAR POINT-BUOY DEPLOYMENT

# SOUTHERN CALIFORNIA- CAMP PENDLETON-UNDER WATER TRAINING

OPAREA 1: 33-42-25N 118-19-55W 33-39-47N 118-21-36W 33-41-13N 118-24-40W 33-43-48N 118-22-48W **OPAREA3:** 33-26-34N 118-26-55W 33-25-33N 118-23-59W 33-25-36N 118-21-19W 33-29-15N 118-18-36W 33-31-35N 118-23-31W 33-28-11N 118-26-55W

M/V AMERICAN ISLANDER will be monitoring VHF-FM Chan. 13, 14 & 16. Mariners are requested to transit the area with caution. For more details or comments, contact Sector Los Angeles/ Long Beach at 310-521-3860.

Mariners are requested to transit the area with caution. For more details or comments contact Bryan Haynes at 562-762-5394. Chart 18740

SOUTHERN CALIFORNIA-CHANNEL ISLANDS HARBOR-BRIDGES

Chart 18744

Chart 18661

Chart 18663

minute advance notice to the contractor. Mariners are requested to approach the west bridge with caution and avoid the span of the bridge where

Saildrone, INC. is conducting oceanographic research operations with an Uncrewed Surface Vehicles (USV) called SAILDRONE VOYAGER from 10 February, 2024 until 31 July, 2024 around the Channel Islands, Gulf of Santa Catalina, and San Diego. The SAILDRONE VOYAGER is 3 meters in length, 6.4 meters tall, gray in color, has a tricolor light on top on the wing and is marked SAILDRONE. Mariners are requested to transit the area with caution. For more details or comments, contact Saildrone Mission Control at missioncontrol@saildrone.com or 510-722-6070. Charts: 18720 18740 18765 LNM: 06/24

Chevron has replaced a weather buoy in position 33-54-30N 118-27-09W with a similar vellow buoy with characteristics of a flashing vellow light every 3 seconds. Mariners are requested to transit the area with caution. For more details or comments contact Chevron at 310-615-5735 or cscesmtsmm@chevron.com.

Aqueos will be conducting diving/ROV operations from 23 October, 2023 until 30 April, 2024 offshore Ventura. The DB SALTA VERDE (WDF9705) 185' LOA black hull with a crawler crane on deck, will be in a 4-point moor 24-hours per day and will be monitoring VHF-FM Chan. 16. Operations conducted during daylight hours. Two temporary mooring will be set, and locations have been added to the survey plot map. The surface buoy will have a beacon light for additional visual reference. Mariners are requested to transit the area with caution. For more details or comments contact

Aqueos will be conducting mooring operations from 10-13 February, 2024 during daylight hours offshore Huntington Beach. DB SALTA VERDE will perform operations off platforms ELLY/ELLEN and EUREKA and will be monitoring VHF-FM Chan. 16. The barge is a 185' LOA with a crawler crane on deck. Mariners are requested to transit the are with caution. For more details or comments, contact Jason Smith at 805-205-3156. Chart 18749 INM: 06/24

Scripps Waverider CDIP Lighted Research Buoy 262 has been deployed 0.7 NM west of Leucadia State Beach, Encinitas CA in position 33-03-43.5N 117-18-50.7W. The buoy is operated by Scripps Institute of Oceanography and is 3-foot diameter sphere with an attached telemetry whip antenna and a nighttime yellow color warning flashing light. The light timing sequence is a series of 5 flashes at 1-second intervals with a period of 20 seconds between each series. Visual range is one kilometer. The buoy is painted yellow and marked "Wave Buoy" with the phone number 858-534-3032. For further comments or details contact James Behrens at 858-534-3032.

GP POLB will be conducting marine construction from 27 November, 2023 until 30 May, 2024 at 33-46-10N 118-12-45W. DB VULCAN and DB VALKYRIE will be monitoring VHF-FM Chan. 13, 16 & 66. Mariners are requested to transit the area with caution. For more details or comments contact Bryan Haynes at 562-762-5394.

CPS Coastal Permits, Inc. will be conducting marine construction from 15 February, 2024 until 15 March, 2024 at Long Beach at 33-45-07N 118-06-57W. A small 15 foot barge will be installing two 47 x 4 foot fingers, 22 x 6 ft headwalk, two 4 x 4 knees, and a 16 foot square concrete marina guide piling. Mariners are requested to transit the area with caution. For more details or comments contact Max Jackson at 714-732-6127.

Dutra is conducting marine construction at Carnival Cruise Terminal for Wharf H at the Port of Long Beach until the end of February. CB LONG BEACH along with a material barge and several assist vessels will be monitoring VHF-FM Chan. 13, 16, and 82. The crane barge will be operating off a 4point anchor spread and or spuds. Equipment as well as support vessels will be moving around the area daily. Mariners are requested to transit the area with caution. For more details or comments contact Andrew Hunt at 415-847-6640. Chart 18749

VINCENT THOMAS BRIDGE-A 180 ft temporary maintenance platform continues to move west from the east tower. The platform reduces vertical clearance of the bridge by 5.5 ft. It is anticipated the temporary platform will arrive at the east edge of the shipping channel in summer of 2024. The upstream and downstream corners and every 50' along the upstream and downstream side of the platform is lighted at night with steady burning red lights (see V\_Thomas\_Platform\_Lighting1.pdf at the end of this notice). Work will take place during daylight hours, Monday through Friday. For conditions at the bridge mariners can contact 213-479-4138, 213-479-1144 or 310-261-9552. For more details or comments contact the Coast Guard Bridge Office at 510-437-3516.

HME Construction, Inc. will be conducting dredging operations from 27 December, 2023 until 1 April, 2024 at 33-57-34N 118-27-37W and 33-55-56N 118-26-39W along the mouth of the bay. D/V SEA HORSE and D/V TUG DOUGLAS will be monitoring VHF-FM Chan. 13 & 16. Mariners are requested transit the area with caution. For more details or comments contact Edgar Diaz at 360-695-4553.

Chart 18744

SOUTHERN CALIFORNIA-LOS ANGELES/LONG BEACH HARBOR-BRIDGE

# SOUTHERN CALIFORNIA-MARINA DEL REY-DREDGING OPERATIONS

Chart 18749

LNM: 45/23

LNM: 17/23

LNM: 47/23

LNM: 43/23

INM: 05/24

LNM: 02/24

LNM: 51/23

## SOUTHERN CALIFORNIA-CHANNEL ISLANDS HARBOR-BRIDGES

# SOUTHERN CALIFORNIA-EL SEGUNDO-BUOY REPLACEMENT

# SOUTHERN CALIFORNIA-HUNTINGTON BEACH-MOORING OPERATIONS

# SOUTHERN CALIFORNIA-LEUCADIA STATE BEACH-BUOY DEPLOYMENT

# SOUTHERN CALIFORNIA-LONG BEACH-MARINE CONSTRUCTION

# SOUTHERN CALIFORNIA-LONG BEACH-MARINE CONSTRUCTION

# SOUTHERN CALIFORNIA-LONG BEACH-MARINE CONSTRUCTION

LNM: 30/22

work is being conducted. For further information contact the Coast Guard Bridge Office at 510-437-3516. Chart 18725 LNM: 46/23

## SOUTHERN CALIFORNIA-CHANNEL ISLANDS TO SAN DIEGO-OCEANOGRAPHIC RESEARCH

SOUTHERN CALIFORNIA-EL SEGUNDO-DIVING OPERATION

Jason Smith at 805-205-3156.

Chart 18744

Chart 18744

Chart 18774

Chart 18749

(WAMS) STUDY The Coast Guard is conducting a Waterways Analysis and Management System (WAMS) study of the Mission Bay and San Clemente Island. The study focuses on the area's aids to navigation system, waterborne commerce, marine casualty information, port/harbor resources, emergency response plans, routine and emergency communication capabilities, and future development projects. Furthermore, this study seeks to obtain data

on the effectiveness of the system of Aids to Navigation, as well as other waterway safety concerns. Any interested company or individual wishing to provide comments or participate in a user survey may do so via link at: https://www.research.net/r/GQ263NZor contact LTJG Rubymar Sebastian at

Charts: 18740 18773 LNM: 02/24 SOUTHERN CALIFORNIA-MORRO BAY-WIND ENERGY PROJECT The Morro Bay Wind Energy Area includes the Even Keel Wind Project as one of the three leaseholders. EKW is providing their Final Fisheries Communication Plan that can be accessed at Even Keel Wind Project website https://evenkeelwind.invenergy.com/documents this Plan is a living

document that will continue to be updated as needed. Please provide any feedback on this plan via email to Laura Casali@stantec.com.

Equinor Wind US LLC, leaseholder for the Bureau of Ocean Energy Management Lease Area OCS-P 0563, has developed a Fisheries Communication Plan (FCP) which is available for public comment. The FCP overviews the plan for engagement with the region's fishing community during development of the Equinor California Offshore Wind Project. The FCP is available at www.equinorcalifornia.com. Comments on the plan, and any questions about the project, can be sent to Elizabeth Marchetti at emarc@equinor.com or 401-954-2902.

R. E Staite will be conducting dredging operations and marine construction at the Austal USA facility located in National City, California at 32-39-29N 117-07-07W from 1 April, 2023 until 29 February, 2024. DB Point Loma, DB William F, DB Palomar and RES 180 along with multiple scows a survey boat and various deck barges will conduct operations. All vessels will be monitoring VHF-FM Chan. 16. All dredged material will be disposed of at LA-5 ocean disposal site. An Exclusion Zone (EZ) will be established for purposes of protection from munitions and explosives of concern (MEC) that may be disturbed within the project area. The EZ area will extend into the water in an arc and the size flex within the project area as the project progresses depending on the work activity. Work hours for the project are anticipated to be 24/7 during high production times. The EZ will extend into the water and may impact marine vessel traffic, swimmers and divers. Only authorized personnel will be allowed into the EZ. Mariners are requested to transit the area with caution. For more details or comments contact Erick Myers at 619-233-0178.

SubCom, LLC will be conducting a survey of proposed subsea telecommunications cable route from 30 January, 2024 until 01 March, 2024 in California coastal and marine waters west of Carlsbad and San Diego at positions:

32-56-47N 117-45-57W 32-53-22N 117-50-57W 32-51-30N 117-52-30W 32-37-34N 117-49-00W

Chart 18765 LNM: 05/24

SOUTHERN CALIFORNIA-OFFSHORE LOS ANGELES-MARINE SURVEY

33-56-29N 118-35-18W 33-53-13N 118-42-52W 33-49-15N 119-01-36W 33-52-11N 119-18-28W 33-43-12N 119-40-38W 33-35-09N 119-47-58W 33-03-27N 120-31-34W 32-40-05N 122-03-11W 32-26-00N 123-57-52W

M/V OCEAN TITAN will have limited maneuverability while conducting this operation and will be monitoring VHF-FM Chan. 13 & 16. Mariners are requested to transit the area with caution. For more details or comments, contact Daniel Marquis at 603-285-5248. Charts: 18020 18022

SOUTHERN CALIFORNIA-OFFSHORE MORRO BAY-FISHERIES COMMUNICATION PLAN AVAILABLE Golden State Wind LLC, leaseholder for the Bureau of Ocean Energy Management Lease Area OCS-P 0564, has developed a Fisheries Communication Plan (FCP) which is available for public comment. The FCP overviews the plan for engagement with the region's fishing community during development of the Golden State Wind Project. The FCP is available at https://www.goldenstatewind.com/wp-

content/uploads/2023/09/GSW\_Fisheries-Comms-Plan\_2023.08.23\_clean\_508-compressed.pdf Comments on the plan, and any questions about the project, can be sent to Rachel Mahler at rachel.mahler@oceanwinds.com or 805-680-8138. Chart 18703

LNM: 45/23

# SOUTHERN CALIFORNIA-MISSION BAY-SAN CLEMENTE ISLAND-WATERWAYS ANALYSIS AND MANAGEMENT SYSTEM

# SOUTHERN CALIFORNIA-MORRO BAY-WIND ENERGY PROJECT

Rubymar.sebastianechevarria@uscg.mil or via phone at 571-613-2930.

# SOUTHERN CALIFORNIA-NATIONAL CITY-MARINE CONSTRUCTION

# SOUTHERN CALIFORNIA-OFFSHORE CARLSBAD/SAN DIEGO-MARINE SURVEY

33-56-31N 118-26-30W

33-06-07N 117-29-39W 33-05-01N 117-33-31W 33 04-22N 117-34-52W

Chart 18700

LNM: 46/23

INM: 44/23

LNM: 03/24

# Chart 18700

Chart 18773 LNM: 35/23

33-07-32N 117-24-05W

M/V OCEAN TITAN will have limited maneuverability while conducting this operation and will be monitoring VHF-FM Chan. 13 & 16. Mariners are requested to transit the area with caution. For more details or comments, contact Daniel Marguis at 603-285-5248.

SubCom, LLC will be conducting a survey of proposed Subsea Telecommunications Cable Route from 25 January, 2024 until 25 February, 2024 at California coastal and marine waters west of Los Angeles at positions:

### The Scripps Institution of Oceanography research will be conducting surface to floor oceanographic -mooring operations from 19 October, 2023 until 28 February, 2024 at 32-43-35N 117-43-35W. The moorings will extend 1 meter off the bottom in 100 meters of water. Mariners are

requested to not disturb these Navy experiments and to avoid dragging in the area. During over-the-side operations, R/V ROBERT GORDON SPROUL will be restricted in ability to maneuver; all traffic requested to give a wide berth. R/V ROBERT GORDON SPROUL will monitor VHF Chan. 13 & 16. Mariners are requested to transit the area with caution. For further comments or details contact sp-master@ucsd.edu or Heather Galiher at 858-226-8761. Chart 18765 INM: 42/23

SOUTHERN CALIFORNIA-OFFSHORE SOLANA BEACH-DREDGING OPERATIONS Manson Construction Co. along with West Coast Hopper Maintenance Dredging will be conducting dredging operations from 17 January, 2024 until 17 March, 2024 7 days a week, 24 hours per day offshore Solana Beach with pump-out operations onto Solana Beach to renourish the shoreline at 32-58-15N 117-16-49W and 32-59-32N 117-16-31W. Dredge Bayport HOPPER DREDGE (WCZ4240), M/V JOHN M (WDC8571) and T/B TERRI L BRUSCO (WDC3034) will be monitoring VHF-FM Chan. 13 & 16, 66 & 67. A pump ashore buoy is attached to 400 feet of floating pipe attached to 2200 feet of submerged steel pipeline. Stand-up danger buoys are attached to the submerged pipeline at 400' intervals for the first 1000' of submerged line extending offshore. Mariners are urgered to transit at their slowest safe speed to minimize wake and requested to transit the area with caution. For more details or comments contact Colby Towle at 904-763-4476.

Chart 18774

#### SOUTHERN CALIFORNIA-OFFSHORE SURFSIDE-DREDGE OPERATIONS Manson Construction Co. is conducting hydraulic maintenance dredging of Surfside, CA at 33-42-32N 118-06-17W, 24 hours a day from 27

#### November, 2023 until 28 February, 2024. Dredge HR MORRIS, DB FREYA, dredge tender PUP, dredge tender CUB, and survey boat RUSTLER will monitor VHF-FM Chan. 16 and 67. Material will be transported through floating pipeline, submerged pipeline, and shore pipeline to the disposal area at Surfside/Sunset Beach. Mariners are requested to transit the area with caution. For more details or comments contact Project Manager Max Oviedo at 206-619-7729. Chart 18749

There will be hazardous operations conducted in the Fleet Training Area Hot (FLETA HOT) until 1 January, 2025. Mariners are requested to transit the area with caution. For more details or comments contact Henry Rogel at 619-545-1757 A. HAZARDOUS OPERATIONS REQUEST (FLETA HOT):

(1) IN AREA BOUNDED BY: 32-33-00N 118-25-00W 32-35-00N 118-16-00W 32-35-00N 117-40-00W 117-40-00W 31-55-00N 31-55-00N 118-25-00W 32-33-00N 118-25-00W TO POINT OF ORIGIN. B. HAZARDOUS OPERATIONS REQUEST (SOAR): (1) IN AREA BOUNDED BY: 32-52-42N 119-11-58W 33-08-04N 118-52-05W 33-08-04N 118-46-02W 33-03-52N 118-41-48W 33-02-32N 118-43-33W 32-58-53N 118-43-31W 32-47-40N 118-32-21W 32-36-55N 118-45-00W 32-36-55N 118-56-57W TO POINT OF ORIGIN. C. HAZARDOUS OPS REQUEST (SHOBA WITH BOTH EXTENSIONS): (1) AREA BOUNDED BY FOLLOWING COORDS: 32-55-00 N 118-25-00 W 32-55-00 N 118-15-00 W 32-40-00 N 118-15-00 W 32-40-00 N 118-35-00 W 32-45-00 N 118-35-00 W TO POINT OF ORIGIN. D. HAZARDOUS OPERATIONS REQUEST (MOORED BUOYS IN PYRAMID COVE) (1) IN AREA BOUNDED BY: ANCHOR 1: 15FT, 32-47-38N 118-25-49W ANCHOR 2: 15FT, 32-47-24N 118-25-12W ANCHOR 3: 20FT, 32-47-36N 118-24-53W ANCHOR 4: 20FT, 32-47-11N 118-25-26W ANCHOR 5: 25FT, 32-47-19N 118-25-00W ANCHOR 6: 30FT, 32-47-07N 118-24-51W ANCHOR 7: 210FT, 32-47-24N 118-24-27W ANCHOR 8: 170FT, 32-47-24N 118-25-59W ANCHOR 9: 243FT, 32-47-19N 118-24-27W ANCHOR 10: 227FT, 32-47-19N 118-25-59W ANCHOR 11: 00FT, 32-47-45N 118-24-18W ANCHOR 12: 00FT, 32-46-56N 118-24-18W ANCHOR 13: 00FT, 32-46-56N 118-26-13W ANCHOR 14: 00FT, 32-47-45N 118-26-13W. Charts: 18700 18720 18740

LNM: 02/24

LNM: 46/23

### SOUTHERN CALIFORNIA-OFFSHORE POINT LOMA-OCEANOGRAPHIC OPERATIONS

# SOUTHERN CALIFORNIA-OFFSHORE-HAZARDOUS OPERATIONS

SOUTHERN CALIFORNIA-OFFSHORE-HAZARDOUS OPERATIONS

### SOUTHERN CALIFORNIA-OFFSHORE-HAZARDOUS OPERATIONS LIVE FIRE

There will be hazardous operations conducted in the Fleet Training Areas (FLETA HOT, SOAR, and SHOBA WITH BOTH EXTENSIONS) until 1 January, 2025. Mariners are requested to stay clear of these areas. The hazardous operations include live fire. For more details or comments contact Darrel Rumsey at 619-545-1744 or Henry Rogel at 619-545-1757. A. HAZARDOUS OPERATIONS REQUEST (FLETA HOT FOR LIVE FIRE):

(1) IN AREA BOUNDED BY: 32-33-00N 118-25-00W 32-35-00N 118-16-00W 32-35-00N 117-4-000W 31-55-00N 117-40-00W 31-55-00N 118-25-00W 32-33-00N 118-25-00W (TO POINT OF ORIGIN). B. HAZARDOUS OPERATIONS REQUEST (SOAR FOR LIVE FIRE) IN AREA BOUNDED BY: (1)32-52-42N 119-11-58W 33-08-04N 118-52-05W 33-08-04N 118-46-02W 33-03-52N 118-41-48W 33-02-32N 118-43-33W 32-58-53N 118-43-31W 32-47-40N 118-32-21W 32-36-55N 118-45-00W 32-36-55N 118-56-57W (TO POINT OF ORIGIN). C. HAZARDOUS OPS REQUEST (SHOBA WITH BOTH EXTENSIONS FOR LIVE FIRE): AREA BOUNDED BY FOLLOWING COORDS: (1)32-55-00N 118-25-00W 32-55-00N 118-15-00W 32-40-00N 118-15-00W 32-40-00N 118-35-00W 32-45-00N 118-35-00W (TO POINT OF ORIGIN). D. HAZARDOUS OPS REQUEST (PYRAMID COVE FOR MOORED BUOYS) (1) AREA BOUNDED BY FOLLOWING COORDS: DEÈTH LAT LONG ANCHOR 1: 15FT- 32-47-38N 118-25-49W ANCHOR 2: 15FT- 32-47-24N 118-25-12W ANCHOR 3: 20FT- 32-47-36N 118-24-53W ANCHOR 4: 20FT- 32-47-11N 118-25-26W ANCHOR 5: 25FT- 32-47-19N 118-25-00W ANCHOR 6: 30FT- 32-47-07N 118-24-51W ANCHOR 7: 210FT- 32-47-24N 118-24-27W ANCHOR 8: 170FT- 32-47-24N 118-25-59W ANCHOR 9: 243FT- 32-47-19N 118-24-27W ANCHOR 10: 227FT- 32-47-19N 118-25-59W ANCHOR 11: 00FT- 32-47-45N 118-24-18W ANCHOR 12: 00FT- 32-46-56N 118-24-18W

ANCHOR 13: 00FT- 32-46-56N 118-26-13W ANCHOR 14: 00FT- 32-47-45N 118-26-13W

Charts: 18020 18720 18740

Chart 18725

Chart 18773

Chart 18773

SOUTHERN CALIFORNIA-OXNARD-DOCK REPLACEMENT Anchor QEA is conducting a dock replacement for Anacapa Isle Marina of Docks A through E, & G in Channel Islands Harbor, Oxnard, California at 34-10-22N, 119-13-37W from 1 June, 2023 until 13 March, 2024. Vessels will be monitoring VHF-FM Chan. 16. Mariners are requested to transit the area with caution. For more details or comments contact Armando Alonso at 805-814-4010.

**SOUTHERN CALIFORNIA-POINT LOMA -DREDGING OPERATIONS** Pacific Dredge & Construction will be conducting dredging operations at Coast Guard Mooring Ballast Point in Point Loma San Diego on 12 February, 2024 at 32-41-12N 117-14-04W with offload at silver strand nearshore disposal at 32-39-43N 117-10-32W. DB PDC 180, Ocean TB HILDAGO, and HB CADET will be monitoring VHF-FM Chan. 6 & 16. Mariners are requested to transit the area with caution. For more details or comments contact Matt MacArther at 951-541-6941.

**SOUTHERN CALIFORNIA-POINT LOMA-MARINE CONSTRUCTION** R.E. Staite Engineering, Inc. will be conducting marine construction from 12-19 February, 2024 at Naval Base Point Loma at 32-41-23N 117-14-06W. Vessel DB PALOMAR will be monitoring VHF-FM Chan. 16. Mariners are requested to transit the area with caution. For more details or comments contact R.E. Staite Engineering, Inc. at 619-233-0178 or restaite@restaite.net.

**SOUTHERN CALIFORNIA-PORT OF LONG BEACH-MARINE CONSTRUCTION** Manson Construction Co. is conducting marine construction at the Port of Long Beach, Berths D50-D-52 (Slip 5) from 27 November, 2023 until 1 March, 2024. DB VULCAN, DB VALKYRIE, FB 37 BARGE, and FB 61 BARGE will be monitoring VHF-FM Chan. 13, 67 & 68. Mariners are requested to transit the area with caution. For more details or comments contact Bryan Haynes at 562-762-5394.

LNM: 05/24

LNM: 20/23

LNM: 04/24

LNM: 06/24

LNM: 01/24

SOUTHERN CALIFORNIA-REDONDO BEACH-DREDGING OPERATIONS Manson Construction Co. will be conducting dredging operations from 1 February, 2024 until 31 March, 2024 in the City of Redondo Beach at 33-50-

56N 118-24-05W and 33-50-29N 118-23-32W. Subsequent disposal of dredged material at the placement site centered approximately 0.85 miles south of the entrance to King Harbor 0.35 miles offshore. DB VULCAN, TB ELMER M, SB WAHOO and dump barge SOUTHPORT will be monitoring VHF-FM Chan. 13, 16 & 67. Mariners are requested to transit the area with caution. For more details or comments, contact Alex Kolessar at 904-

CORONADO BAY BRIDGE MAINTENANCE-Scaffolding installed between piers 11-12, 12-13, and 13-14, reduces vertical clearance by more than 8'.

will consist of 40 sailboats starting near Harbor Island, proceeding to San Diego Bay Channel Lighted Buoy 16 (LLNR 1620), continuing to San Diego Bay Channel Lighted Buoy 28 (LLNR 1980), and finishing back at Harbor Island. Mariners are requested to transit the area with caution. For more

consist of 40 sailboats starting near Harbor Island, proceeding to San Diego Bay Channel Lighted Buoy 16 (LLNR 1620), continuing to San Diego Bay Channel Lighted Buoy 28 (LLNR 1980), and finishing back at Harbor Island. Mariners are requested to transit the area with caution. For more details

sailing vessels racing on a course starting near 32-40-00N 118-40-00W located 14.7 NM southwest of China Pt. light proceeding offshore rounding Catalina Island and San Clemente Island, and finishing on February 11th, 2024, by 4 p.m. at the entrance to San Diego Bay. Mariners are

until 30 April, 2024 at 32-41-42N 117-08-58W. The RES 150 Spud Crane Barge, Floating Crane Barge, P/B JEANIE R, and crew boat JOHN DRAKE will be monitoring VHF-FM Chan. 16. Mariners are requested to transit the area with caution. For more details or comments contact Kristin Joseph at

13-51W. Mariners are requested to transit the area with caution. For more details or comments contact Dane Kost at 619-244-5522.

#### The upstream and downstream lower edges of the scaffolding are lighted at night with red lights. For more details or comments contact the Coast Guard Bridge Office at 510-437-3461. Charts: 18772 18773

SOUTHERN CALIFORNIA-SAN DIEGO BAY-BRIDGE

568-0213. Chart 18744

Chart 18765

Chart 18741

Chart 18741

Charts: 18741 18765

Chart 18773

Chart 18773

Chart 18773

Chart 18773

619-233-0178 or restaite@restaite.net.

#### SOUTHERN CALIFORNIA-SAN DIEGO BAY-MARINE CONSTRUCTION Marathon Construction will be conducting marine construction at Naval Base Coronado from 4 January, 2024 until 31 March 2025 at 32-41-43N 117-

#### SOUTHERN CALIFORNIA-SAN DIEGO BAY-MARINE EVENT The Cortez Racing Association (CRA) will be sponsoring the CRA March Madness Regatta on 9 March, 2024 from 10:00am to 5:00pm. The regatta

### SOUTHERN CALIFORNIA-SAN DIEGO BAY-MARINE EVENT The Cortez Racing Association (CRA) will be sponsoring the CRA Midwinters regatta on 18 February, 2024 from 10:00am to 5:00pm. The regatta will

details or comments, contact Dale Greaney at 760-470-1730.

or comments, contact Dale Greaney at 760-470-1730.

#### SOUTHERN CALIFORNIA-SAN DIEGO, SAN PEDRO-MARINE EVENT The San Diego Yacht Club will be sponsoring the Islands Race marine event from 10-11 February, 2024. The event will involve approximately 25

requested to transit the area with caution. For more details or comments, contact Mr. Jeff Johnson at 619-933-9922.

#### SOUTHERN CALIFORNIA-SAN DIEGO-MARINE CONSTRUCTION R.E. Staite Engineering Inc. will be conducting marine construction at Wharf 4 at the Continental Maritime of San Diego, LLC from 15 February, 2024

#### Merkel and Associates, Inc. will be conducting marine construction at The Gaylor Chula Vista Resort and Convention Center Project at 32-37-53N 117-06-16W from 6-29 February, 2024. Replacement and/or relocation of three storm drains and construction of associated new outfall structures within existing revetement slope of the San Diego Bay shoreline will be staged within upland habitat and work will be conducted from the shoreline during low tide. For more details or comments contact Madeline Cowden at 281-210-6456.

SOUTHERN CALIFORNIA-SAN DIEGO-MARINE CONSTRUCTION

#### SOUTHERN CALIFORNIA-SAN DIEGO-MARINE CONSTRUCTION R.E. Staite Engineering Inc. will be conducting marine construction for the repair and replacement of the existing Pier 302 at Naval Base Pt. Loma

#### SOUTHERN CALIFORNIA-SAN DIEGO-MARINE CONSTRUCTION R.E. Staite Engineering Inc. will be conducting marine construction at Pier 160B (Finger A) at Naval Base Pt. Loma in San Diego from 4 December,

## SOUTHERN CALIFORNIA-SAN DIEGO-MARINE CONSTRUCTION

R.E. Staite Engineering Inc. will be conducting marine construction at MZB VOR Mission Bay Island in San Diego from 25 September, 2023 until 30

performing construction operations. All vessels will be monitoring VHF-FM Chan. 16. Mariners are requested to transit at their slowest safe speed to minimize wake transit the area with caution. For more details or comments contact Tory Wagoner at 619-629-9733 or restaite@restaite.net.

from 2 January, 2024 until 2 January, 2025 at 32-42-08N 117-14-09W. DB WILLIAM F, PB JEANIE R, PB JOHN DRAKE, RES 180 Barge, spud/crane barge and support barge RES 110 will be monitoring VHF-FM Chan. 16. Mariners are requested to transit at their slowest safe speed to minimize

wake transit the area with caution. For more details or comments contact Tory Wagoner at 619-629-9733 or restaite@restaite.net.

LNM: 47/23

LNM: 03/24

LNM: 13/20

INM: 51/23

LNM: 02/24

LNM: 02/24

LNM: 02/24

LNM: 06/24

LNM: 06/24

LNM: 50/23

INM: 45/23

# 2023 until 28 February, 2024 at 32-42-12N 117-14-05W. A floating crane barge JEANIE R push boat, JOHN DRAKE work boat and skiffs will be

March, 2024 at 32-46-55N 117-13-30W. RES 180 Floating Crane Barge, RES 110 Material Barge, P/B JEANIE R, W/B JOHN DRAKE and skiffs will be monitoring VHF-FM Chan. 16. Mariners are requested to transit the area with caution. For more details or comments contact R.E. Staite Engineering, Inc. at 619-233-0178 or restaite@restaite.net. Chart 18773 LNM: 37/23

SOUTHERN CALIFORNIA-SAN DIEGO-MARINE CONSTRUCTION R.E. Staite Engineering Inc. will be conducting marine construction associated with a guaywall that is located between the Naval Base Point Loam Fluel Pier and Pier 122 in San Diego from 18 September, 2023 until 24 April, 2024 at 32-42-00N 117-14-19W. Vessels JEANIE R, flexi floats and various work boats will be monitoring VHF-FM Chan. 16. Mariners are requested to transit the area with caution. For more details or comments contact R.E. Staite Engineering, Inc. at 619-233-0178 or restaite@restaite.net.

The San Diego Yacht Club will be sponsoring the One Design Weekend Monthly Series in Coronado Roads, CA. 25 sailing vessels will be racing on courses starting at approximately 32-38-41N 117-11-35W with courses oriented 1.5 nautical miles into the wind direction. Races will be held on 6-7 January, 3-4 February, 9-10 March, 27-28 April, 18-19 May, 8 June, 20 July, 10-11 August, 28-29 September, 12-13 October, 16-17 November, and 15 December, 2024, from 11:00am to 4:00pm each day. Mariners are requested to transit the area with caution. For more details or comments, contact Jeff Johnson at 619-933-9922.

The San Diego Yacht Club will be sponsoring the San Diego to Puerto Vallarta Race from 23 February until 2 March, 2024. 25 sailing vessels will be racing on a long-distance course starting near SD Buoy 17 at 32-42-20N 117-13-54 approximately 11 AM, proceeding out of the San Diego Bay Channel to open waters, and finishing in Puerto Vallarta, Mexico. Mariners are requested to transit the area with caution. For more details or comments, contact Jeff Johnson at 619-933-9922.

The City of San Diego Marine Biology Lab is conducting year-round monitoring with oceanographic buoys in the vicinity of the South Bay Ocean Outfall and Point Loma Ocean Outfall until December, 2024. Surface buoys are yellow and lighted equipped with AIS and run from ocean surface to ocean bottom. The Ocean Monitoring Program has two oceanographic moorings deployed at 32-40-12N 117-19-29W and 32-31-55N 117-11-13W The M/V OCEANUS AND M/V MONITOR III when in the area will monitor VHF-FM Chan. 16. Mariners are requested to transit the area with caution. For more details or comments contact Adriano Feit at 619-758-2377 or 858-882-7055.

SOUTHERN CALIFORNIA-SAN DIEGO-OCEANOGRAPHIC SURVEY The City of San Diego Marine Biology Lab is conducting year-round ocean monitoring sampling in the vicinity of the South Bay Ocean Outfall and Point Loma Ocean Outfall until 15 November, 2024. The Ocean Monitoring Program conducts trawl sampling, benthic sampling with a double Van Veen sediment grab, vertical CTD casts and horizontal tows with an undulating underwater vehicle, ROV surveys and multiple moorings are deployed in the region below. Ocean sampling will be conducted in an area bound by the following coordinates: 32-31-54N 117-11-11W

The M/V OCEANUS AND M/V MONITOR III when in the area will monitor VHF-FM Chan. 16. Mariners are requested to transit the area with caution. For more details or comments contact Adriano Feit at 619-758-2377 or 858-882-7055. Charts: 18765 18772

The US Navy will be conducting surface operations from 5-9 February, 2024, between 12:00am until 11:59pm, in the vicinity of La Jolla Pier. Research operations will be conducted deploying Unmanned Underwater Vessels (UUVs) from the pier and divers from a 30' dive vessel. The dive vessel will be monitoring VHF FM-Chan. 16. Mariners are requested transit the area with caution. For more comments or details contact, Bobby Rocha at 510-366-2000. Chart 18740

SOUTHERN CALIFORNIA-SAN DIEGO-ZUNIGA POINT-SUNKEN VESSEL The Coast Guard has received a report of a sunken 25-foot sailing vessel near Zuniga Point at 32-39-48N 117-11-30W. Mariners are requested to transit the area with caution. For more details or comments, contact Coast Guard Sector San Diego at 619-278-7031.

SOUTHERN CALIFORNIA-SAN DIEGO/SAN CLEMENTE ISLAND-AUV OPERATIONS Anduril Industries will be conducting Autonomous Underwater Vehicle (AUV) operations from 5 February, 2024 until 15 March, 2024 in the vicinity of San Diego and San Clemente Island at positions: 32-12-20N 118-50-27W

32-22-23N 117-36-22W 33-15-48N 117-27-31W 32-22-05N 117-09-26W The M/V BOLD HORIZON will be monitoring VHF-FM Chan. 16. Mariners are requested to transit the area with caution. For more details or

LNM: 37/23

LNM: 48/23

LNM: 48/23

LNM: 01/24

LNM: 47/23

LNM: 04/24

LNM: 49/23

# Chart 18773

# SOUTHERN CALIFORNIA-SAN DIEGO-MARINE EVENT

# SOUTHERN CALIFORNIA-SAN DIEGO-MARINE EVENT

# SOUTHERN CALIFORNIA-SAN DIEGO-OCEANOGRAPHIC BUOY DEPLOYMENT

#### 32-32-10N 117-11-57W 32-32-03N 117-12-06W 32-32-33N 117-11-56W 32-40-10N 117-19-22W

32-40-04N 117-19-34W 32-39-37N 117-19-32W 32-39-56N 117-19-39W

Charts: 18765 18772

Chart 18773

Chart 18773

32-40-10N 117-16-55W

SOUTHERN CALIFORNIA-SAN DIEGO-SURFACE OPERATIONS

comments contact Kevin Stoddard at 949-796-0703 or Justin Lewis at 949-416-1878.

Charts: 18740 18744 18765

Chart 18774

Chart 18749

STATE ROUTE 217 HIGHWAY BRIDGE REPLACEMENT- Caltrans has cleared the waterway of in-water construction during the winter 2023-2024. The bird exclusion netting remains in placed at the bridge. For more information, contact the Coast Guard Bridge Office at 510-437-3461. Chart 18720 INM: 46/23

A Waverider buoy has been deployed 5 NM southwest of San Mateo Pt. in position 33-20-11N 117-39-31W. The buoy was deployed on 26 May, 2023. The buoy is operated by Scripps Institute of Oceanography and is 3-foot diameter sphere with an attached telemetry whip antenna and a nighttime yellow color warning flashing light. The light timing sequence is a series of 5 flashes at 1-second intervals with a period of 20 seconds between each series. Visual range is one kilometer. The buoy is painted yellow and marked "Wave Buoy" with the phone number 858-534-3032. For further comments or details contact Vicki Kellis at 858-534-3032.

Naval Air Systems Command has deployed an atmospheric sampling buoy 1.5 miles Northeast of San Nicolas Island at 33-18-00N 119-30-55W. The yellow buoy FI Y 3s, is 6 feet above the waterline and 2 feet in diameter. Mariners are requested to transit the area with caution. For more details or comments contact Kyle Edwards at 805-989-0672. Chart 18720

Ventura County Commercial Fishermen's Association member vessels will be operating within a 35 mile radius of San Nicholas Island between January 01, 2024 and June 15, 2024. Vessels can be expected in this area anytime wind and sea state is at a Beauford Scale of 4 or less. Gear will be marked with a flagged highflyer, radar reflector, lights and bouys. Please give a closest point of approach of 1/2 mile. Vessels can be contacted on VHF-FM Chan. 11 and 16. Mariners are requested to transit the area with caution. For more details and comments contact 805-448-4455. Chart 18022 LNM: 42/23

SOUTHERN CALIFORNIA-SAN PEDRO BAY-WATERWAYS ANALYSIS AND MANAGEMENT SYSTEM (WAMS) STUDY The Coast Guard is conducting a review of the potential geographical changes in Anchorage F & G in San Pedro Bay seaward from the breakwater. These changes are intended to increase the size of the individual anchorages and the distance between them without significantly increasing the overall anchorage footprint. This will functionally reduce the total number of anchorage circles. Furthermore, this study seeks to obtain data on the effectiveness of the system of Aids to Navigation, as well as other waterway safety concerns. Any interested company or individual wishing to provide comments or participate in a user survey may do so via link at: https://www.research.net/r/PH7J3JZ or contact LTJG Rubymar Sebastian at Rubymar.sebastianechevarria@uscg.mil or at 571-613-2930. Responses are requested no later than 22 February, 2024.

SOUTHERN CALIFORNIA-SAN PEDRO BAY-WATERWAYS ANALYSIS AND MANAGEMENT SYSTEM (WAMS) STUDY The Coast Guard is conducting a review of the potential geographical changes in Anchorages F & G in San Pedro Bay seaward from the breakwater. The study focuses on the area's aids to navigation system, waterborne commerce, marine casualty information, port/harbor resources, emergency response plans, routine and emergency communication capabilities, and future development projects. Furthermore, this study seeks to obtain data on the effectiveness of the system of Aids to Navigation, as well as other waterway safety concerns. Any interested company or individual wishing to provide comments or participate in a user survey may do so via link at: https://www.research.net/r/PH7J3JZ. For more comments or details contact, LTJG Rubymar Sebastian at Rubymar sebastianechevarria@uscg.mil or 571-613-2930 no later than 12 February, 2024.

Ocean Rainforest will be establishing an Aquafarm, starting on 30 March, 2023, located located 4.3 NM South of Santa Barbara. The site is bound within four yellow boundary marker buoys with a flashing yellow light every 2 seconds (FI Y2s) in the following positions: 34-19-58.53N 119-42-45.72W 34-20-10.12N 119-42-45.72W

34-20-11.23N 119-42-07.24W 34-19-59.64N 119-42-07.92W

In line with the outer boundary buoys are small unlit floats that are marking the anchors associated with the Aguaculture area, the total buoys marking the anchors are 12 on the long axis of each side and 2 between the corner buoys on the short axis. Within the boundary markers will be 188 buoys/floats, see Enclosure AQUACULTURE ESTABLISHMENT pdf enclosure below. The interior buoys of the aquaculture are in the shape of a rectangle with the outer edge marked with yellow buoys, every other buoy has a flashing yellow light flashing every 2 seconds (FI Y2s). Within the rectangle are 135 small unlit floats marking the cultivation lines. Mariners are advised to remain clear of this area as entanglement with associated equipment may occur. Vessel DANNY C will be conducting the deployment and monitoring VHF-FM Chan. 7 and 16. For more details or comments contact Ocean Rainforest Inc at 805-722-9601 or eliza@oceanrainforest.com.

Hazardous operations will be conducted from Vandenberg AFB, CA for Western Range 2403 from 4:47pm on 7 February, 2024 until 9:24pm on 8 February, 2024. Hazardous operation areas are bounded by the following coordinates:

Hazard Area A: 34-40-00N 120-39-00W 34-40-00N 120-22-00W 33-56-00N 119-56-00W 33-49-00N 119-59-00W 34-23-00N 120-31-00W 34-34-00N 120-39-00W

Charts: 18720 18725

LNM: 06/24

LNM: 23/23

LNM: 39/22

LNM: 04/24

LNM: 03/24

LNM: 11/23

SOUTHERN CALIFORNIA-SAN DIEGO/SAN CLEMENTE ISLAND-AUV OPERATIONS

# SOUTHERN CALIFORNIA-SAN JOSE CREEK-GOLETA SLOUGH-BRIDGE

# SOUTHERN CALIFORNIA-SAN MATEO PT.-BUOY DEPLOYMENT

# SOUTHERN CALIFORNIA-SAN NICHOLAS ISLAND-ATMOSPHERIC BUOY DEPLOYMENT

SOUTHERN CALIFORNIA-SAN NICHOLAS ISLAND-COMMERCIAL FISHING OPERATIONS

# Chart 18749

SOUTHERN CALIFORNIA-SANTA BARBARA-AQUACULTURE ESTABLISHMENT

SOUTHERN CALIFORNIA-VANDENBERG-HAZARDOUS OPERATIONS

Hazard Area B: 29-40-00N 116-26-00W 29-25-00N 116-52-00W 30-28-00N 117-21-00W 30-39-00N 117-20-00W 30-30-00N 117-03-00W 29-51-00N 116-17-00W 29-23-00N 116-02-00W 29-05-00N 116-26-00W (CLOSING THE FIRST POINT) Mariners are advised to remain clear of these areas for the duration of operations. For more details or comments contact Vandenberg AFB at 805-606-8825 or on VHF-FM Chan. 06 or 16. Charts: 18680 18700 18720 18740 LNM: 05/24

## SOUTHERN CALIFORNIA-VANDENBERG-HAZARDOUS OPERATIONS-STATOLAUNCH

Hazardous operations will be conducted by Stratolaunch and the Western Range W9358 from 7:00am (1500Z) until 1:00pm (2100Z) on 12 February, 2024. Hazardous operation areas are bounded by the following coordinates: Hazard Area: 34-25-01N 122-36-00W

34-24-00N 122-42-00W 35-28-01N 123-16-01W 36-05-10N 123-28-01W 36-15-07N 123-26-02W 36-13-59N 123-02-02W 35-51-00N 122-28-59W 35-13-01N 121-54-00W 34-25-01N 122-36-00W (CLOSING THE FIRST POINT) Mariners are advised to remain clear of these areas for the duration of operations. For more details or comments contact Stratolaunch at

SOUTHERN CALIFORNIA-VENTURA-MARINE CONSTRUCTION

rangeops@stratolaunch.com and 661-584-2365 or on VHF-FM Chan. 06 or 16 during mission.

#### Abhe & Svoboda, Inc. will be conducting marine construction at the Ventura Pier from 6 November, 2023 until 12 February, 2024 at 34-16-32N 119-17-27W. All work will be above water on the pier. Mariners are requested to transit the area with caution. For more details or comments contact,

#### SOUTHERN CALIFORNIA-VENTURA-MARINE CONSTRUCTION Cushman Contracting Corp. will be conducting marine construction at the Ventura Pier from 21 December, 2023 until 30 March, 2024 at 34-16-32N

## **SECTION VIII - LIGHT LIST CORRECTIONS** An Asterisk \*, indicates the column in which a correction has been made to new information

(1)	(2)	(3)	(4)	(5)	(6)	(7)	(8)
No.	Name and Location	Position	Characteristic	Height	Range	Structure	Remarks
NI							

None

## **PUBLICATION CORRECTIONS**

None

## **ENCLOSURES**

### **REPORT OF DELAY AT DRAWBRIDGE**

### Delay\_Report\_11-2017.pdf

Use link above to Report a Delay at a Drawbridge.

SOUTHERN CALIFORNIA-PORTS OF LOS ANGELES/LONG BEACH-LA/LB HARBOR-BRIDGE

#### V\_Thomas\_Platform\_Lighting1.pdf

See link above for platform lighting for Vincent Thomas Bridge.

LNM: 28/19

06/07

LNM:

LNM: 43/23

LNM: 04/24

LNM: 52/23

119-17-27W. All work will be above water on the pier. Mariners are requested to transit the area with caution. For more details or comments

contact, Eric Barrera at 661-874-9644.

Charts: 18680 18700 18720 18740

Charles Taylor at 619-659-1320.

Chart 18725


NORTHERN CALIFORNIA-DELTA & RIVERS-AMERICAN RIVER-BRIDGE		
AmRiv_SiltCurtain_BargeLocation.pdf CAPITAL CITY HWY (ROUTE 51) BRIDGE-See link above for barge and silt curtain locations.	LNM:	22/22
NORTHERN CALIFORNIA-SAN FRANCISCO BAY-BRIDGE		
PlatformLighting_GG_Bridge_05Jan24.pdf GOLDEN GATE BRIDGE-Temporary Platform Location and Lighting revised 05 Jan 24.	LNM:	02/24
NORTHERN CALIFORNIA-SAN FRANCISCO BAY-BRIDGE		
R-SR_Bridge_Temp_Platform_Lighting.pdf RICHMOND-SAN RAFAEL BRIDGE- See link above for temporary underdeck platform lighting for concrete and ste	el repairs. LNM:	48/21
NORTHERN CALIFORNIA-DELTA & RIVERS-SACRAMENTO RIVER-BRIDGE		
ButteConstructionLighitng-BuoyLine.pdf REPLACEMENT BUTTE CITY BRIDGE-See link above for temporary construction trestle and lighting and proposed	buoy line LNM:	 36/22
CALIFORNIA - SANTA BARBARA TSS AND CHANNEL ISLANDS ATBA GRAPHIC		
new-protections.jpg See link above.		
See link above.	LNM:	21/23
SOUTHERN CALIFORNIA-SANTA BARBARA-AQUACULTURE ESTABLISHMENT AQUACULTURE ESTABLISHMENT.png		
see link above.	LNM:	03/23
SOUTHERN CALIFORNIA-CHANNEL ISLANDS HARBOR-BRIDGES Channel_Islands_Bridge_Rehab.pdf		
CHANNEL ISLANDS BLVD EAST (MANDALAY BAY) & CHANNEL ISLANDS BLVD WEST (EDISON CANAL) BRIDGES-	Lighting c	liagram for cofferdams and
flexi-floats.	LNM:	06/23
NORTHERN CALIFORNIA-DELTA & RIVERS-PETALUMA RIVER-BRIDGE HWY37FenderDamage.pdf		
HIGHWAY 37 BRIDGE-Open link above for location and depiction of fender damage.	LNM:	26/23
CALIFORNIA - SANTA BARBARA - TRAFFIC SEPARATION (TSS) EXTENDED		
TSS_Circ.78.pdf See link above.	LNM:	21/23
	LINE	21/25
SOUTHERN CALIFORNIA - CHANNEL ISLANDS - AREA TO BE AVOIDED (ATBA) ENLARGED ATBA_Circ.342.pdf See link above.		
	LNM:	21/23
NORTHERN CALIFORNIA-DELTA & RIVERS-SAN JOAQUIN RIVER-BRIDGE		
TemporaryBridge_FalseworkLighting.pdf CROWS LANDING REPLACEMENT-See link above for temporary falsework, temporary bridge, the temporary navig with navigation lighting plan.	gation cha	nnel during construction
	LNM:	36/22

M. E. Brumbaugh, LT U.S. Coast Guard "Acting" Chief Waterways Management Branch

## U.S. COAST GUARD REPORT OF DELAY AT DRAWBRIDGE PER 33 CFR 117.5

BRIDGE NAME:	DATE:					
MILE :WATERWAY:						
1. Name/ Type of Vessel:	Direction of Travel :					
2. Vessel Owner (Name):						
(Address):						
3. Name of Pilot (if applicable):						
(Address):						
4. Time vessel signaled for bridge openi	ing:					
5. Location of vessel when signal was g	given:					
6. Time and location of vessel when del	lay began:					
	( ) Radio ( ) Sound ( ) Visual.					
(If sound or visual signal was used, spe	pecify:)					
8. Time bridge operator acknowledged s	signal:					
9. Method of bridge operator acknowledgement: ( ) Radio ( ) Sound ( ) Visual						
(If sound or visual signal was used, spe	pecify:)					
<ul> <li>10. Did bridge operator acknowledgeme</li> <li>( ) Could be opened immediately?</li> <li>( ) Could not be opened immediate</li> </ul>	?					
11. If land traffic crossed the bridge:						
Time land traffic started across the b	pridge					
	e bridge					
Duration land traffic stopped on the b	bridge					
12. Time drawbridge opened for navigation	ntion					
13. Additional comments:						
I certify the above information is true to t in levying fines against the bridge owner.	the best of my knowledge and understand this statement may be used by the U.S. Coa	ıst Guard				
Signature						
Telephone						
Mariners may complete and return to:						
Commander (dpw) Eleventh Coast Guard District Coast Guard Island, Building 50-2 Alameda, CA 94501-5100 Attn: Bridge Office	Fax: (510) 437-5836Email: Carl.T.Hausner@uscg.mil					
Questions? Please contact: Carl Hausner Office: (510) 437-3516 Cell: (510) 219-4366	r, Bridge Administrator, Eleventh Coast Guard District					

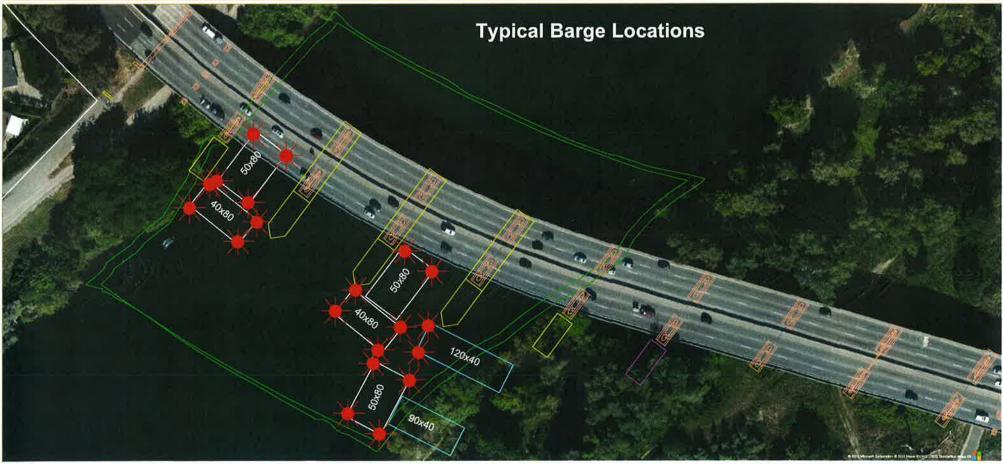
Mariners are reminded not to require bridge openings for appurtenances nonessential to navigation, per 33 CFR 117.11




A 180 foot long under deck temporary platform will reduce vertical clearance by 5' 4". Each corner and every 50 feet along the the upstream and downstream side of the platform will lighted at night with steady burning red lights visible at 2000 yards by approaching vessels. In a duration of 1-year the platform will progress from the western channel margin light to 250' west of the centerline of the bridge.


# <u>Rehabilitation and Modification Project</u> Capital City (CA Route 51) Bridge, Mile 4.0, American River

# **Typical Barge Location and Typical Barge Lighting**



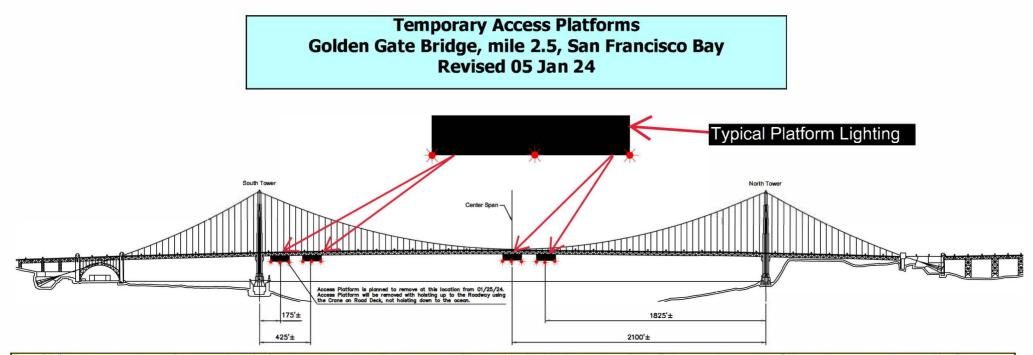
Each corner of each barge is lighted at night with steady burning all-round red light, visible at 2,000 by approaching vessels. All vessels transiting the project area should use extreme caution. Turbidity curtians will be placed at different locations during the project. The next four diagrams show the proposed location of the curtains.



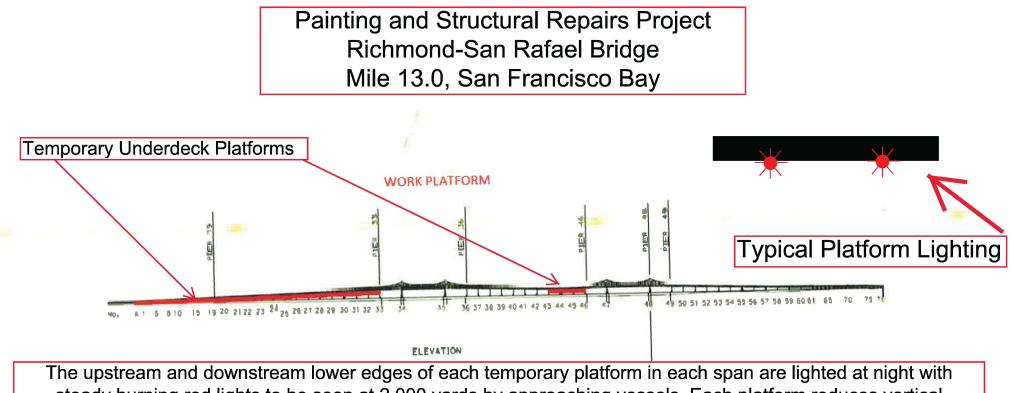




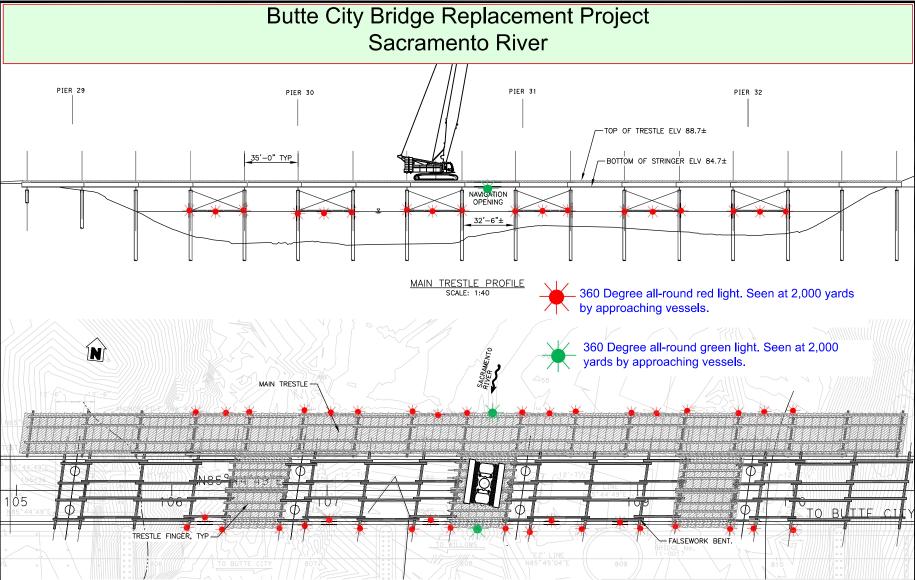




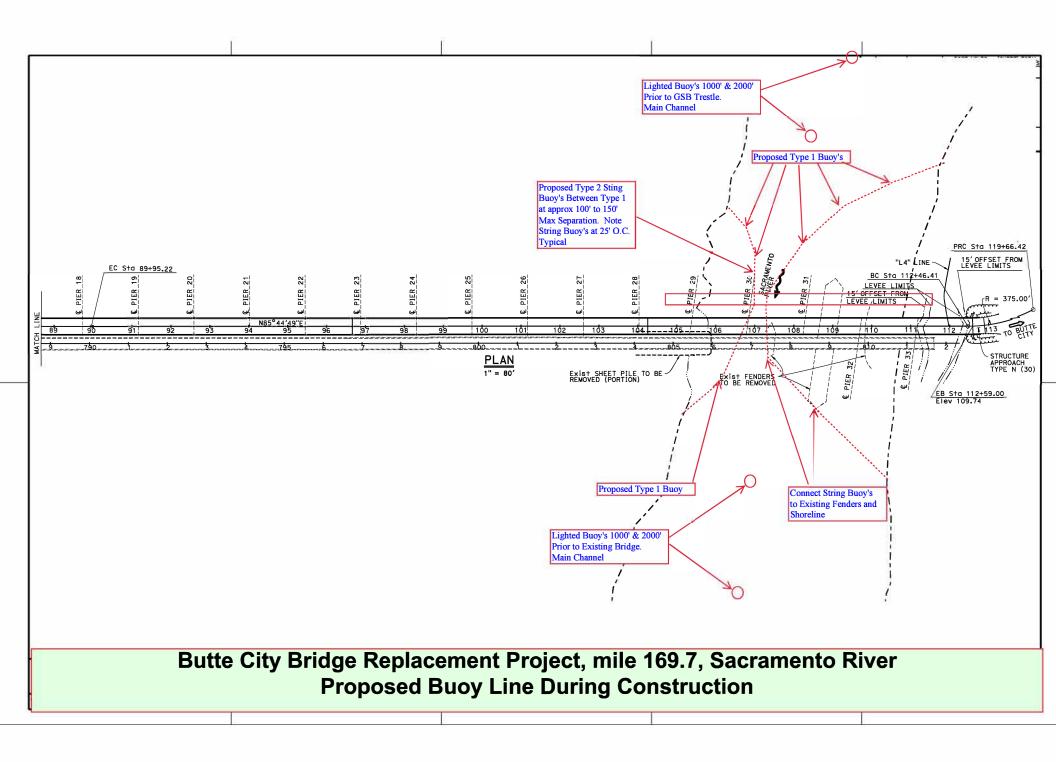
Four 54 ft wide temporary platforms are installed in the main span below low steel of the bridge, in relation to centerline of the span; two south of the north tower and two north of the south tower, reducing vertical clearance by no more than 14 feet. The upstream and downstream lower edges of the temporary platforms will be lighted at night with steady burning red lights visible at 2,000 yards by approaching vessels. The platform at 175 feet north of the south tower will be removed via bridge deck crane starting 25 Jan 24.

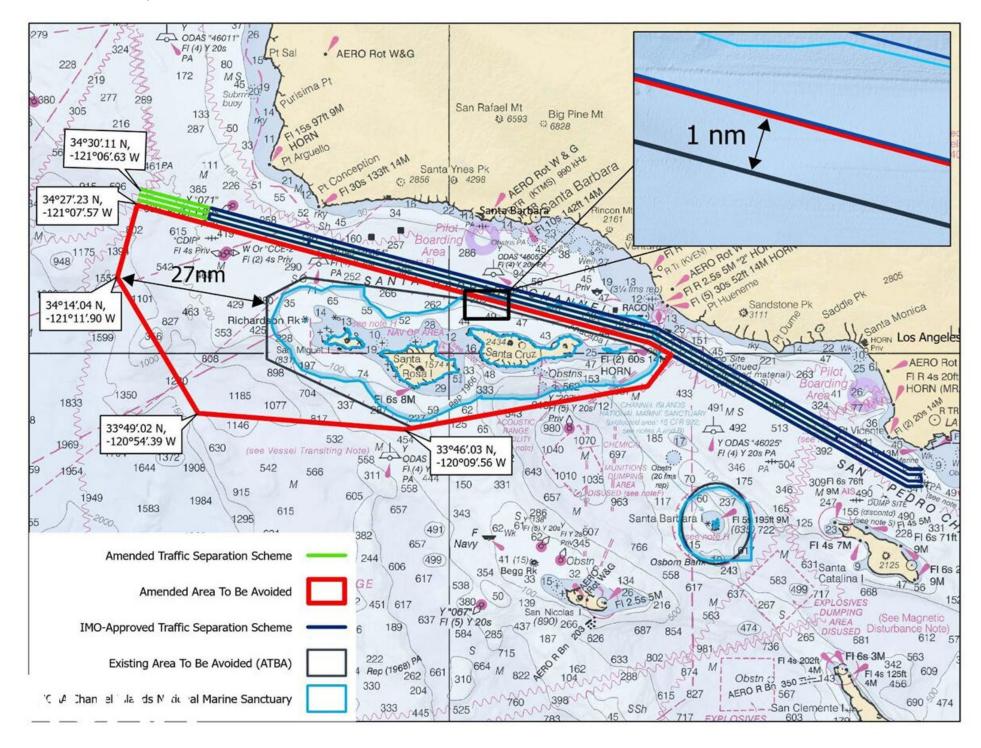


steady burning red lights to be seen at 2,000 yards by approaching vessels. Each platform reduces vertical clearance by no more than 3 feet.



The upriver and downriver ends of the trestle piles and crossbeams are lighted at night with steady burning red lights. The upriver and downriver low steel of the temporary navigation span, in the center of the river, is lighted at night with steady burning green lights, which identifies the center of the temporary navigation span.

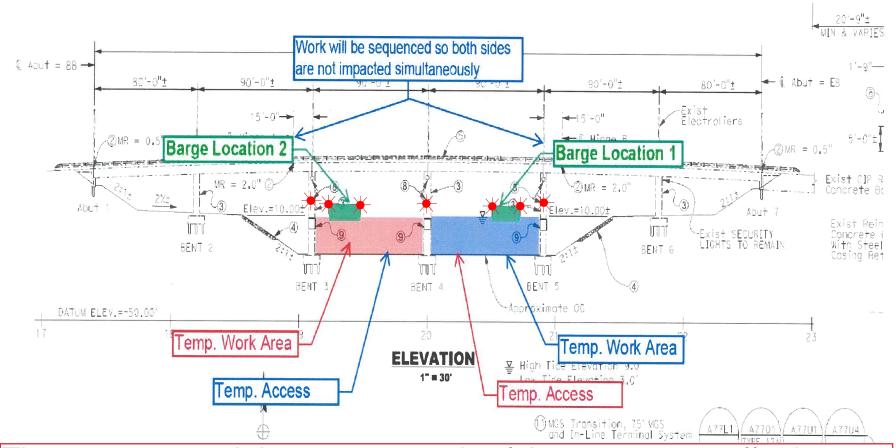






# Rehabilitation of the Channel Islands Blvd West Bridge (Edison Canal) over Channel Islands Harbor

# Flexi-Float and Cofferdam Lighting



The upstream and downstream ends of the temporary cofferdams and each corner of each flexi-float barge shall be lighted at night with steady burning red lights visible at 2,000 yards by approaching vessels. Only one span will be worked on at any one time, leaving the other span available for mariners.

# Fender Damage Highway 37 Bridge, mile 1.0, Petaluma River

Area of Damaged Fender

To Novato

To San Pablo Bay

Damaged upstream northwest fenders. Part of fender system encroaching 20-30 feet in main navigation span, unknown enchroachment underwater. Mariners are urged to use extreme caution when transiting the bridge. The damaged system may not offer protection for vessels or the bridge is contact is made.



Telephone: +44 (0)20 7735 7611 Fax: +44 (0)20 7587 3210

COLREG.2/Circ.78 28 November 2022

F

## TRAFFIC SEPARATION SCHEMES AND ASSOCIATED MEASURES

1 The Maritime Safety Committee, at its 106th session (2 to 11 November 2022), having considered the recommendation made by the Sub-Committee on Navigation, Communications and Search and Rescue at its ninth session (21 to 30 June 2022), and in accordance with the *Procedure for the adoption and amendment of traffic separation schemes, routeing measures other than traffic separation schemes, including designation and substitution of archipelagic sea lanes, and ship reporting systems* (resolution A.858(20)), adopted traffic separation schemes and associated measures, as follows:

- .1 amended traffic separation schemes and associated measures *Approaches* to the Chornomorsk, Odesa and Pivdennyi ports, which replace the existing traffic separation schemes *Between the ports of Odessa and Ilichevsk* and *In the approaches to the ports of Odessa and Ilichevsk* (COLREG.2/Circ.14, paragraphs 1.1.2 and 1.1.3); and
- .2 amendments to the traffic separation scheme *In the Santa Barbara Channel* (COLREG.2/Circ.64, annex 6),

as set out in annexes 1 and 2, respectively.

2 Accordingly, the aforementioned traffic separation schemes and associated measures will be implemented at 0000 hours UTC on 1 June 2023.

\*\*\*



I:\CIRC\COLREG\2\COLREG.2-Circ.78.docx

### ANNEX 2

#### AMENDMENTS TO THE TRAFFIC SEPARATION SCHEME "IN THE SANTA BARBARA CHANNEL"

#### In the Santa Barbara Channel

(Reference charts: United States 18700, 2013 edition; 18720, 2020 edition; and 18721, 2009 edition.

Note: These charts are based on North American 1983 datum)

### Part II Between Point Conception and Point Arguello

The description of the traffic separation scheme in part II "Between Point Conception and Point Arguello" is replaced by the following:

(a) A separation zone is bounded by a line connecting the following geographical positions:

(1) 34°20'.84 N, 120°30'.28 W	(13) 34°29'.15 N, 121°06'.94 W
(6) 34°19'.88 N, 120°30'.59 W	(14) 34°28'.19 N, 121°07'.26 W

(b) A traffic lane for westbound traffic is established between the separation zone and a line connecting the following geographical positions:

(7) 34°21'.80 N. 120°29'.96 W (15) 34°30'.11 N, 121°06'.63 W

(c) A traffic lane for eastbound traffic is established between the separation zone and a line connecting the following geographical positions:

(12) 34°18'.92 N, 120°30'.91 W (16) 34°27'.23 N, 121°07'.57 W



SN.1/Circ.342 28 November 2022

### ROUTEING MEASURES OTHER THAN TRAFFIC SEPARATION SCHEMES

1 The Maritime Safety Committee, at its 106th session (2 to 11 November 2022), having considered the recommendation made by the Sub-Committee on Navigation, Communications and Search and Rescue at its ninth session (21 to 30 June 2022), and in accordance with the *Procedure for the adoption and amendment of traffic separation schemes, routeing measures other than traffic separation schemes, including designation and substitution of archipelagic sea lanes, and ship reporting systems* (resolution A.858(20)), adopted routeing measures other than traffic separation schemes, as follows:

- .1 recommended route Off the coast of Shio-no-Misaki;
- .2 amendments to areas to be avoided Off the California coast (resolution A.711(17));
- .3 no anchoring area *In the southern portion of Pulley Ridge*; and
- .4 recommendation on navigation for containerships in the traffic separation schemes Off Vlieland, Vlieland North and Vlieland Junction, Terschelling-German Bight, Off Friesland and German Bight western approach,

as set out in annexes 1 to 4, respectively.

2 Accordingly, the aforementioned routeing measures will be implemented at 0000 hours UTC on 1 June 2023.

NEW TECHNOLOGIES R GREENER SHIPPING

### ANNEX 2

#### AMENDMENTS TO AREAS TO BE AVOIDED "OFF THE CALIFORNIA COAST"

### Off the California coast

(Reference charts: United States 18700, 2013 edition; 18720, 2020 edition; 18721, 2009 edition.

Note: These charts are based on North American 1983 datum.)

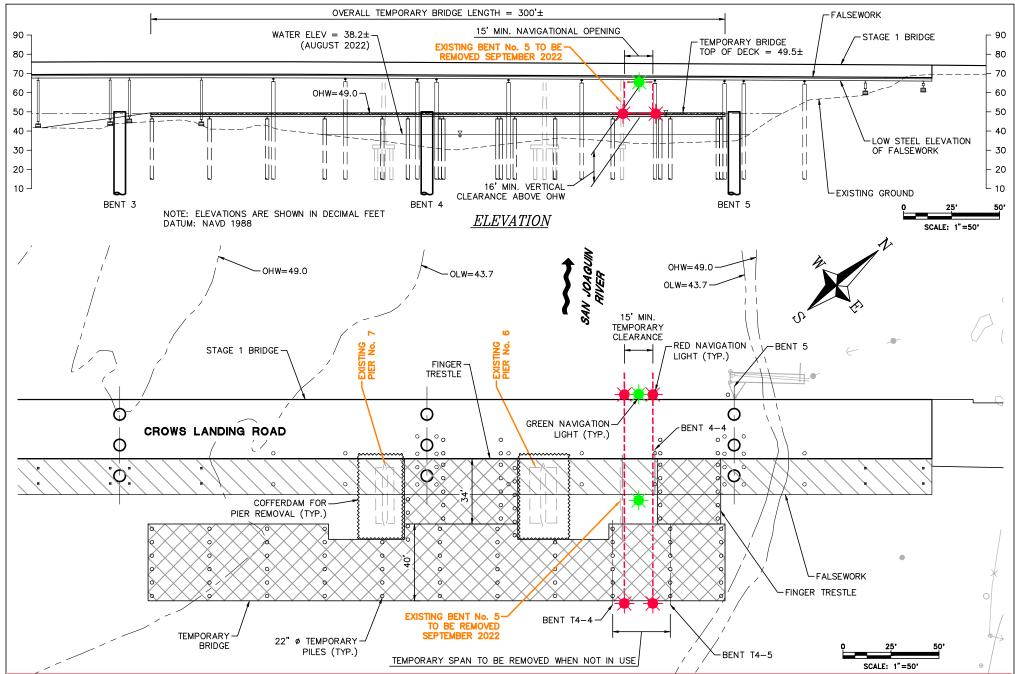
#### Description of the area to be avoided

# (a) In the region of San Miguel, Santa Rosa, Santa Cruz and Anacapa Islands off the coast of southern California

The existing area to be avoided is replaced by the area bounded by a line connecting the following geographical positions:

- (1) 34°27'.23 N, 121°07'.57 W
- (2) 34°02'.01 N, 119°16'.56 W
- (3) 33°59'.77 N, 119°11'.85 W
- (4) 33°54'.01 N, 119°16'.87 W
- (5) 33°46'.03 N, 120°09'.56 W
- (6) 33°49'.02 N, 120°54'.39 W
- (7) 34°14'.04 N, 121°11'.90 W

\*\*\*



Temporary Navigation Lighting-Crows Landing Bridge Replacement Project - San Joaquin River

The temporary bridge, the replacement bridge and existing bridge will be lighted at night with two red lights marking the temporary navigation channel. The temporary falsework will be lighted, upriver and downriver, with green lights marking the center of the temporary navigation channel. During construction the temporary navigation channel will provide a horizontal clearance of 15 feet and a vertical clearance at Ordinary High Water of 16 feet.