

LOCAL NOTICE TO MARINERS

District: 7

LITTLE RIVER, SOUTH CAROLINA TO ECONFINA RIVER, FLORIDA (INCLUDES PUERTO RICO AND THE U.S. VIRGIN ISLANDS)

Questions or inquiries concerning the Seventh Coast Guard District Local Notice to Mariners should be directed to: Commander, Seventh Coast Guard District (dpw) Brickell Plaza Federal Building 909 SE 1st Avenue, Room 406 Miami, Florida 33131-3028

> Email LNM Article Entry Requests and Updates to: D07-SMB-D7-LNM@uscg.mil Email Proposed Changes Comments to: D07-SMB-DPWPublicComments@uscg.mil

Telephone: (305) 415-6727

NOTIFICATIONS:

Aids to Navigation discrepancies (change in the status of an aid to navigation that differs from what is published or charted), shoaling or hazard to navigation and Bridge discrepancies (including lighting) report to the nearest Coast Guard unit.

-DISTRICT 7: (305) 415-6800 -SECTOR CHARLESTON: (843) 740-7050 -SECTOR JACKSONVILLE: (904) 714-7557 -SECTOR MIAMI: (305) 535-4472 -SECTOR KEY WEST: (305) 292-8727 -SECTOR ST PETERSBURG: (727) 824-7506 -SECTOR SAN JUAN: (787) 729-2041

BROADCAST NOTICE TO MARINERS:

Broadcast Notice to Mariners (BMN) is the method by which important navigation safety information is disseminated in the most expedient manner. BNMs are intended to inform the mariner of important changes that affect the safety of navigation via VHF-FM voice broadcasts by Coast Guard Sectors covering local broadcast areas. Active BNM broadcast information is subsequently accessed when drafting the weekly Local Notice to Mariners (LNM) and may be included if practical.

The LNM is the primary means for disseminating navigation safety information concerning aids to navigation, hazards to navigation, and other items of interest to mariners navigating the waters of the United States, its territories, and possessions. Care is taken to include the most up-to-date information at time of release, however local BNM broadcasts should also be consulted for the timeliest information between LNM release dates.

NAVIGATION INTERNET SITES: USCG Navigation Information Service (NIS): https://www.navcen.uscg.gov

Local Notice to Mariners (LNM) are published weekly and are available on the USCG Navigation Center website: https://www.navcen.uscg.gov/?pageName=InmDistrict®ion=7

Public Notices for Bridges: https://www.navcen.uscg.gov/?pageName=pnBridges

Light List and weekly updates: https://www.navcen.uscg.gov/index.php?pageName=lightLists

USCG Auxiliary Public Education Classes: https://www.cgaux.org/boatinged/class_finder/index.php

U.S. Coast Pilot: https://nauticalcharts.noaa.gov/publications/coast-pilot/index.html

NOAA Chart Corrections and Chart Viewer: https://www.nauticalcharts.noaa.gov

National Geospatial-Intelligence Agency Notice to Mariners: https://msi.nga.mil/NTM



Week: 21/23

United States Coast Guard

U.S. Department

of Homeland Security

ABBREVIATIONS

<u>A through H</u>

ADRIFT - Buoy Adrift AICW - Atlantic Intracoastal Waterway Al - Alternating B - Buov **BKW** - Breakwater bl - Blast BNM - Broadcast Notice to Mariner bu - Blue C - Canadian CHAN - Channel CGD - Coast Guard District C/O - Cut Off CONT - Contour CRK - Creek CONST - Construction DAYMK/Daymk - Daymark DBN/Dbn - Daybeacon DBD/DAYBD - Dayboard DEFAC - Defaced DEST - Destroyed **DISCON** - Discontinued DMGD/DAMGD - Damaged ec - eclipse EST - Established Aid ev - every EVAL - Evaluation EXT - Extinguished F - Fixed fl - flash FI - Flashing G - Green GIWW - Gulf Intracoastal Waterway HAZ - Hazard to Navigation HBR - Harbor HOR - Horizontal Clearance HT - Height

I through O

I - Interrupted ICW - Intracoastal Waterway IMCH - Improper Characteristic INL - Inlet **INOP** - Not Operating INT - Intensity ISL - Islet Iso - Isophase kHz - Kilohertz LAT - Latitude LB - Lighted Buov LBB - Lighted Bell Buoy LHB - Lighted Horn Buoy LGB - Lighted Gong Buoy LONG - Longitude LNM - Local Notice to Mariners LT - Light LT CONT - Light Continuous LTR - Letter LWB - Lighted Whistle Buoy LWP - Left Watching Properly MHz - Megahertz MISS/MSNG - Missing Mo - Morse Code MRASS - Marine Radio Activated Sound Signal MSLD - Misleading N/C - Not Charted NGA - National Geospatial-Intelligence Agency NO/NUM - Number NOS - National Ocean Service NW - Notice Writer **OBSCU** - Obscured **OBST** - Obstruction **OBSTR** - Obstruction Oc - Occulting ODAS - Anchored Oceanographic Data Buoy

P through Z

PRIV - Private Aid Q - Quick R - Red RACON - Radar Transponder Beacon Ra ref - Radar reflector RBN - Radio Beacon REBUILT - Aid Rebuilt **RECOVERED - Aid Recovered** RED - Red Buoy REFL - Reflective RRL - Range Rear Light RELIGHTED - Aid Relit **RELOC - Relocated RESET ON STATION - Aid Reset on Station** RFL - Range Front Light RIV - River RRASS - Remote Radio Activated Sound Signal s - seconds SEC - Section SHL - Shoaling si - silent SIG - Signal SND - Sound SPM - Single Point Mooring Buoy SS - Sound Signal STA - Station STRUCT - Structure St M - Statute Mile TEMP - Temporary Aid Change TMK - Topmark TRLB - Temporarily Replaced by Lighted Buoy TRLT - Temporarily Replaced by Light TRUB - Temporarily Replaced by Unlighted Buoy USACE - Army Corps of Engineers W - White Y - Yellow

Additional Abbreviations Specific to this LNM Edition:

24/7 - twenty-four hours per day, seven days a week AIS – automatic identification system COTP - Captain of the Port FDOT- Florida Department of Transportation FWC - Florida Fish and Wildlife Conservation GIWW - Gulf Intracoastal Waterway GPS - Global Positioning System km/hr - kilometer per hour kt(s) - knot(s) LED - light-emitting diode LL – Light List MLLW - mean lower low water MLW - mean low water MMSI - Maritime Mobile Service Identity mph - miles per hour MSIB - Marine Safety Information Broadcast m/v - motor vessel NANU - Notice Advisory to NAVSTAR NAVCEN - U.S. Coast Guard Navigation Center NGA - National Geospatial-Intelligence Agency NIS - U.S. Coast Guard Navigational Informational Service NM - nautical miles NVIC - U.S. Coast Guard Navigation and Vessel Inspection Circulars ODMDS - ocean dredge material disposal site PATON - private aids to navigation PWS - Tropical Cyclone Surface Wind Speed Probabilities RHIB - ridged-hull inflatable boat SCPA - South Carolina Port Authority s/v - sailing vessel S-AIS - synthetic automatic identification system TCP - tropical cyclone public advisory TCM - tropical cyclone forecast/advisory UXO - unexploded ordinance V-AIS - virtual automatic identification system

SECTION I - SPECIAL NOTICES

This section contains information of special concern to the Mariner.

Marine Safety Information Broadcast Notice to Mariners (BNM).

The Coast Guard is unveiling a new manner of releasing BNM's. Traditionally, the Coast Guard has relied solely on transmitting these notices via voice transmissions on maritime VHF-FM frequencies. In addition to these traditional methods, the Coast Guard will now be offering the same notices delivered directly to an email inbox or by visiting a website. *PLEASE SEE ADDITIONAL ENCLOSURE AT THE END OF THIS NOTICE*

LNM: 18/23

ATLANTIC OCEAN – FLORIDA – CAPE CANAVERAL: Rocket Launch Activity and Regulated Navigation Area (33 CFR 165.775) Mariners operating in waters offshore of Cape Canaveral, Florida are advised of frequent rocket launch activity and associated launch hazard areas which may impact navigation interests. The Coast Guard has established a Regulated Navigation Area (RNA) to encompass all waters within rocket flight trajectories originating from launch complexes on or around Cape Canaveral, FL and out to 12 nautical miles. The RNA is necessary to ensure the safety of vessels, mariners and navigable waters during scheduled rocket launch operations. Restrictions may be enforced anywhere within the boundary of the RNA and will be based on the risk assessment of the Captain of the Port (COTP) Jacksonville. In addition, a Security Zone exists in the vicinity of Kennedy Space Center, Merritt Island, Florida. The area encompassed by the zone as described in 33 CFR 165.701 is closed to all vessels and persons except as authorized by the Commander, Seventh Coast Guard District or the COTP Jacksonville, Florida whenever space vehicles are to be launched from Cape Canaveral. A detailed description of the Security Zone (33 CFR 165.701) and Regulated Navigation Area (33 CFR 165.775) can be found in 33 Code of Federal Regulations and online at eCFR :: 33 CFR Part 165 – Regulated Navigation Areas and Limited Access Areas, accessible at:

https://www.ecfr.gov/current/title-33/chapter-I/subchapter-P/part-165?toc=1.

Specific launch schedule and information is provided by Coast Guard Sector Jacksonville and accessible through https://homeport.uscg.mil/portdirectory/jacksonville.

The USCG Command Center in Jacksonville can be reached at (904) 714-7557 U.S. Space Force maintains a Launch Information hotline at 1-800-470-7232

Detailed launch information is available on the day of launch using VHF Channel 16 or FM81A.

Launch Hazard Areas are viewable by scanning the QR code below or visiting https://www.patrick.spaceforce.mil. Users should scroll to the section "Upcoming Launches" near the bottom of the page and select the link "Launch Hazard Area" to view hazard information and active zones in the Regulated Navigation Area.



LNM: 51/20

FLORIDA - FORT LAUDERDALE: Navy Operations.

The U.S. Navy will be conducting operations in the water immediately South and East of Port Everglades inlet. The operations are scheduled within a period beginning 5 a.m. May 16, 2023 to 8 p.m. May 25, 2023.

A naval vessel will be conducting maneuvers between 3/4 NM to 5 NM off shore, and from 1/2 NM south of the Port Everglades inlet to 2 NM south of the Dania Beach Pier. The vessel will be restricted in maneuverability and these operations are considered a hazard to navigation. All traffic must remain clear of the area bounded by the coordinates below for the duration of the operations. Local law enforcement and Tow Boat US small craft will provide security and range clearance for the naval vessel during these operations. Ships entering/departing Port Everglades are requested to do so from the northeast thereby avoiding the waters south of the channel. To allow for the safe operation of the naval vessel, all maritime traffic transiting the area is requested to stay 5 NM east of Port Everglades or inshore of the Barracuda Reef mooring buoys. Any concerned vessels may contact U.S. Navy Fort Lauderdale on VHF-FM channel 16.

Operating Area: NW Corner: 26-05.050 N / 080-05.750 W NE Corner: 26-05.050 N / 080-01.100 W SE Corner: 26-01.450 N / 080-01.100 W SW Corner: 26-01.450 N / 080-05.750 W

Chart 11466

LNM: 19/23

**** Cancellation of NOAA Paper and Raster Nautical Charts ****

The National Oceanic and Atmospheric Administration (NOAA) is undertaking a multi-year program to end production and maintenance of its suite of over 1,000 traditional paper nautical charts and all associated raster chart products and services, including: Print-on-Demand (POD) paper nautical charts, Full-size chart PDF files, BookletChart[™] PDF files, NOAA raster navigational charts (NOAA RNC®), the NOAA RNC tile service, and the online RNC viewer.

Six months notice of the intent to cancel a specific chart is provided in a "Last Edition" notice. The final cancellation of a chart is made in a "Canceled" notice. Both types of notices will appear in LNM Section IV, "Chart Correction." A comprehensive list of all canceled NOAA charts is available at: http://www.charts.noaa.gov/MCD/Dole.shtml.

Traditional paper nautical chart production is ending to enable the creation and maintenance of larger scale, more up-to-date, higher quality coverage of NOAA's electronic navigational chart (NOAA ENC®) product. This will significantly enhance the amount of charted detail available to mariners. More information about NOAA's program to sunset traditional paper charts is on the NOAA Coast Survey website at: https://nauticalcharts.noaa.gov/charts/farewell-to-traditional-nautical-charts.html

An online NOAA Custom Chart application at: https://devgis.charttools.noaa.gov/pod is available to create chart images from ENC data, which may then be printed. Notices to Mariners will not be issued for NOAA Custom Charts.

CAUTION TO BE USED IN RELIANCE UPON AIDS TO NAVIGATION The aids to navigation depicted on charts comprise a system of fixed and floating aids to navigation with varying degrees of reliability. Prudent mariners will not rely solely on any single aid to navigation, particularly a floating aid to navigation. With respect to buoys, the buoy symbol is used to indicate the approximate position of the buoy body and the sinker which secures the buoy to the seabed. The approximate position is used because of the practical limitations in positioning and maintaining buoys and their sinkers in precise geographical locations. These limitations include, but are not limited to, inherent imprecisions in position fixing methods, prevailing atmospheric and sea conditions, slope of and the material making up the seabed, the fact that buoys are moored to sinkers by varying length of chain, and the fact that the buoy body and/or sinker positions are not under continuous surveillance, but are normally checked only during periodic maintenance visits which often occur more than a year apart. Due to the forces of nature, the position of the buoy body can be expected to shift inside and outside the charted symbol. The mariner is also cautioned that buoys may be extinguished or sound signals may not function as the result of ice, running ice, or other natural causes, collisions, or other accidents. For the foregoing reasons, a prudent mariner must not rely completely upon the position or operation of floating aids to navigation, but will also utilize bearings from fixed objects and aids to navigation on shore. Further, a vessel attempting to pass close aboard always risks collision with a yawing buoy or with the obstruction that the buoy marks.

NAVIGATIONAL RANGE AND SECTOR LIGHTS ON ELECTRONIC CHARTS The U.S. Coast Guard has become aware that the Range and Sector Light Characteristic labels are not displayed on Electronic Navigational

INTERFERENCE WITH AIDS TO NAVIGATION

Characteristics.

U. S. Code, Title 14, Part I, Chapter 5, § 84. It shall be unlawful for any person, or public body, or instrumentality, excluding the armed forces, to remove, change the location of, obstruct, willfully damage, make fast to, or interfere with any aid to navigation established, installed, operated, or maintained by the Coast Guard pursuant to section 81 of this title, or with any aid to navigation lawfully maintained under authority granted by the Coast Guard pursuant to section 83 of this title, or to anchor any vessel in any of the navigable waters of the United States so as to obstruct or interfere with range lights maintained therein. Whoever violates the provisions of this section shall be quilty of a misdemeanor and shall be fined not more than \$1,500 for each offense. Each day during which such violation shall continue shall be considered as a new offense. U. S. Code, Title 14, Part I, Chapter 5, § 84.

Charts (ENCs) when used in an Electronic Chart Display and Information System (ECDIS) due to limitations of the S-52 ECDIS display specification.

Mariners may query the ENC data directly within ECDIS or refer to the Light List for complete information on Range and Sector Light

USCG NAVIGATIONAL INFORMATION SERVICE (NIS)/USCG NAVIGATION CENTER

The United States Coast Guard Navigational Information Service (NIS), operated by the USCG Navigation Center, is staffed 24/7. The NIS provides information on the current operational status, effective policies, and general information on GPS and DGPS. The NIS also disseminates Safety Broadcasts (BNM), Local Notice to Mariners (LNM), and the latest Notice Advisory to Navstar (NANU). These notices can also be obtained via-email subscription through the USCG Navigation Center website. In addition, the NIS investigates all reports of degradation or loss of GPS and DGPS service. Mariners are encouraged to report all degradation of radio navigation services to the NIS via any of the following Phone: (703) 313-5900, Email: webmaster@navcen.uscq.mil or on the World Wide Web at https://www.navcen.uscq.gov.

ATLANTIC OCEAN - GEORGIA - FLORIDA - JACKSONVILLE: USN EXERCISES *new* The following areas will contain exercises hazardous to surface vessels in the JAX/CHASNOA. Mariners are advised to avoid these areas:

Date: 22 - 28 MAY 23: 0000-2359 (Local) GUNEX AREA W-137L 30-45-00N/80-56-55W to 30-45-00N/80-30-00W to 30-34-53N/80-30-00W to 30-34-53N/80-57-48W to 30-36-00N/80-57-39W to beginning

Date: 22 - 28 MAY 23: 0000-2359 (Local) GUNEX AREA W-138L

LNM: 10/21

LNM: 39/22

30-45-00N/80-30-00W to 30-45-00N/79-38-46W to 30-34-53N/79-41-34W to 30-34-53N/80-30-00W to beginning

Date: 22 - 28 MAY 23: 0000-2359 (Local) GUNEX AREA 31J 29-20-00N/79-50-00W to 29-20-00N/79-40-00W to 29-10-00N/79-40-00W to 29-10-00N/79-50-00W to beginning

Date: 22 - 28 MAY 23: 0000-2359 (Local) GUNEX AREA 27C 30-00-00N/81-00-00W to 30-00-00N/80-50-00W to 29-50-00N/80-50-00W to 29-50-00N/81-00-00W to beginning

Date: 22 - 28 MAY 23: 0000-2359 (Local) AREA JSWTR (underwater shallow water training range with hydrophones) 30-28-33.348N/80-22-17.688W to 30-28-39.360N/79-59-58.920W to 30-02-57.912N/80-06-48.168W to 30-03-03.960N/80-28-32.268W to beginning

Date: 22 - 28 MAY 23: 0000-2359 (Local) DIPPING AREA 26G 30-00N/80-10W to 30-10N/80-10W to 30-10N/80-20W to 30-00N/80-06W to 30-04N/80-20W to beginning

PLEASE SEE ADDITIONAL ENCLOSURES AT THE END OF THIS NOTICE

FLORIDA, GEORGIA, SOUTH CAROLINA, NORTH CAROLINA, PUERTO RICO, AND US VIRGIN ISLANDS: Uncrewed Surface Vehicles.

Saildrone, Inc. is conducting scientific research in collaboration with the National Oceanic and Atmospheric Administration and University of Washington. They plan to deploy Uncrewed Surface Vehicles called SAILDRONES for the purpose of oceanographic data collection. Up to eight SAILDRONES from St. Thomas, USVI beginning around May 15 through June 30, 2023, two from Charleston, SC on or about July 5 through July 15, 2023 and up to two SAILDRONES from St. Petersburg, FL on or about June 19 through June 30, 2023. These SAILDRONES will operate in offshore waters near Florida, Georgia, South Carolina, North Carolina, Puerto Rico, and US Virgin Islands.

All vehicles are wind and solar powered and will have limited maneuverability during survey operations. Mariners are requested to transit areas with caution and to remain greater than 500 meters away from the research equipment. Questions regarding saildrone operations should be directed to Saildrone Mission Control, missioncontrol@saildrone.com or (510) 722-6070.

LNM: 20/23

FLORIDA – MIAMI HARBOR: Waterway Analysis and Management System Review.

The U.S. Coast Guard is conducting a Waterway Analysis and Management System (WAMS) review for Miami Harbor. The study focuses on the area's aids to navigation, waterborne commerce, marine casualty information, port/harbor resources, emergency response plans, routing and emergency communication capabilities, and future development projects. Input regarding the waterway and aids to navigation system must be received by June 1st, 2023. Input may be provided using the survey link below or directly to the point of contact listed. https://www.surveymonkey.com/r/KHF937Y

Send comments to: U.S. Coast Guard Sector Miami Attn: LT Benjamin Adrien Prevention Department Waterways Management 100 MacArthur CSWY Miami Beach, FL 33139 Phone: (305) 535-4300 Email: sectormiamiwams@uscg.mil Chart 11468



LNM: 14/23

FLORIDA - STRAITS OF FLORIDA: Uncrewed Surface Vehicles (USVs) (Update: April 3, 2023).

SAILDRONE, INC. is conducting operations with four Uncrewed Surface Vehicles (USVs), called SAILDRONE VOYAGERS. Operations will commence

50/21

11434 078-21 KWT

1200

Smith Shoal Light

DISCREPANCIES (FEDERAL AIDS)

LLNR Aid Name Status Chart No. BNM Ref. LNM St LNM End 200 Charleston Entrance Lighted Buoy C RAC INOP 11528 043-22 CHA 06/22 490 Doboy Sound Lighted Buoy D MISSING 11502 317-22 CHA 49/22 515 St. Simons Lighted Buoy STS REDUCED INT 11502 232-22 CHA 36/22 565 Amelia Island Light LT IMCH 11503 054-23 JAX 12/23 575 St. Johns Light 11491 051-23 JAX 10/23 LT IMCH Ponce de Leon Inlet Lighted Bell Buoy 2 OFF STA 11485 615 189-22 JAX 41/22 635 Cape Canaveral Danger Zone Buoy C MISSING 11484 062-23 JAX 13/23 OFF STA 695 St. Lucie Shoal Lighted Buoy 12 11474 20/23 710 St. Lucie Shoal Buoy 14 OFF STA 11474 20/23 811 NSWC Lighted Buoy E HAZ NAV/BUOY DMGD/LT EXT 11466 50/22 825 NOAA Data Lighted Buoy 41004 (ODAS) ADRIFT 11520 078-21 D7 13/21 920 Fowey Rocks Light TRLT 11466 45/19 197-19 MIA 935 Pacific Reef Light LT EXT/TRLT 11450 39/18 288-18 MIA 950 Elbow Reef Light 6 STRUCT DEST/LT IMCH/REDUCED 11450 025-16 MIA 04/16 INT/DAYMK MISSING/TRLT 960 Molasses Reef Light 10 LT EXT/STRUCT DMGD 11450 020-20 KWT 13/20 970 Davis Reef Light 14 LT EXT 11450 055-22 KWT 34/22 990 Tennessee Reef Light LT EXT/STRUCT DMGD 11450 018-19 KWT 16/19 1005 Big Pine Shoal Light 22 REDUCED INT/DAYMK MISSING 11442 40/22 1030.4 Western Sambos West Shoal STRUCT DEST/HAZ NAV/TRLB 11441 008-23 KWT 48/22 Daybeacon 1070 Cosgrove Shoal Light I T FXT 11434 112-22 KWT 43/22 1190 New Ground Rocks Light HAZ NAV/LT EXT/STRUCT 11434 038-21 KWT 25/21 DMGD/TRLB

LT EXT

and are marked SAILDRONE. These vehicles will be operating in the waters around the Straits of Florida. The USVs will be transiting from the Straits of Florida to conduct operations IVO the Windward Passage from April 7, 2023 through August 7, 2023. Mariners are requested to remain greater than 500 meters away from the vehicles. Questions regarding this notice can be directed to Saildrone Mission Control at missioncontrol@saildrone.com or via phone at (510) 722-6070. *PLEASE SEE ADDITIONAL ENCLOSURE AT THE END OF THIS NOTICE*

March 21, 2023 unti August 15, 2023. SAILDRONE VOYAGERS are 33 ft in length, 21 ft tall, orange in color, have a tricolor light on top of the wing

The U.S. NAVY is advising all mariners to refrain from entering the following area in Ceiba, Puerto Rico: the waters surrounding Isla Piñeros. Mariners are advised to stay away from this danger zone until further notice, as it contains (UXO) Unexploded Ordnance. The U.S. Coast Guard may be contacted via VHF-FM Channel 16 or via landline at (787) 289-2041. For more information, contact Mrs. Maria Danois at (787) 232-3801 or email: maria.danois@navy.mil LNM: 10/20

Chart 25666

WEST INDIES - PUERTO RICO - CEIBA - ISLA PIÑEROS: (UXO)

WEST INDIES - PUERTO RICO - (ISLA DE VIEQUES): NORTHEAST FROM PLAYA ICACOS TO PUNTA ESTE, AND ON THE SOUTHEAST ON BAHIA SALINAS DEL SUR: (UXO)

The U.S. NAVY is advising all mariners to refrain from entering the following areas in Vieques, Puerto Rico: Northeast from Playa Icacos to Punta Este and on the Southeast on Bahia Salinas Del Sur. Mariners are advised to stay away from this danger zone until further notice, as it contains (UXO) Unexploded Ordnance. The U.S. Coast Guard may be contacted via VHF-FM Channel 16 or via landline at (787) 289-2041. For more information, contact Mrs. Maria Danois at: (787) 232-3801 or email: maria.danois@navy.mil

LNM: 13/16

LNM: 11/23

SECTION II - DISCREPANCIES

This section lists all reported and corrected discrepancies related to Aids to Navigation in this edition. A discrepancy is a change in the status of an aid to navigation that differs from what is published or charted.

1215	Broad Creek Light 6	DAYMK MISSING	11450	068-22 KWT	40/22
1375	Egmont Channel Range Front Light	LT EXT	11411	071-23 STP	10/23
1390	Tampa Bay Lighted Buoy T	RAC INOP	11415	577-22 STP	48/22
1730	Little River Inlet Daybeacon 12	STRUCT DEST/TRUB	11534	273-21 CHA	48/21
1740	Little River Inlet Light 15	STRUCT DEST/TRLB	11534	244-20 CHA	45/20
1755	Little River Inlet Daybeacon 20	STRUCT DEST/TRUB	11534	013-23 CHA	03/23
1875	Winyah Bay Range A Front Light	LT EXT	11532	256-22 CHA	40/22
1880	Winyah Bay Range A Rear Light	LT EXT	11532	200-22 CHA	27/22
1915	Winyah Bay Range B Rear Light	STRUCT DEST/HAZ NAV/TRLT	11532	360-22 CHA	50/22
2110	Winyah Bay Channel Light 33	STRUCT DEST/TRLB	11532	114-23 CHA	21/23
2310	Five Fathom Creek Daybeacon 11	STRUCT DEST/TRUB	11531	127-21 CHA	26/21
2370	Charleston Entrance Lighted Buoy C	RAC INOP	11528	043-22 CHA	06/22
2710	Drum Island Channel Range Rear Light	LT EXT/STRUCT DMGD	11524	046-23 CHA	08/23
3520	Mount Pleasant Channel Daybeacon 3	STRUCT DEST/TRUB	11524	270-22 CHA	41/22
3605	Ashley River Daybeacon 6	STRUCT DEST/TRUB	11524	223-22 CHA	34/22
3740	Folly River Buoy 7	MISSING	11521		19/23
3810	Stono River Daybeacon 12	STRUCT DEST/TRUB		324-22 CHA	49/22
3895	Bohicket Creek Daybeacon 2	STRUCT DEST/TRUB		247-22 CHA	39/22
3900	Bohicket Creek Daybeacon 4	STRUCT DEST/TRUB		006-23 CHA	02/23
4110	Port Royal Sound Channel Lighted Buoy 8	MISSING	11516	262-22 CHA	40/22
4250	Beaufort River Lighted Buoy 27	LT EXT	11507	109-23 CHA	20/23
4305	Beaufort River Buoy 39	BUOY DMGD	11507	113-19 CHA	26/19
4325	Beaufort River Lighted Buoy 41	OFF STA	11516	364-22 CHA	50/22
4535	Tybee Range Front Light	LT EXT	11505	081-22 CHA	12/22
4685	Calibogue Sound Entrance Lighted Buoy 3	MISSING/TRLB	11505	020-23 CHA	04/23
4835	Lower Flats Range Rear Light	LT EXT/STRUCT DMGD	11507	110-16 CHA	20/16
4908.1	Elba Island Turning Basin Light A	STRUCT DEST	11507	208-20 CHA	40/20
5005	Fig Island Jetty Light 56	STRUCT DEST/TRLB	11514	088-23 CHA	16/23
5045	Kings Island Turning Basin Range Front	STRUCT DEST	11514	043-20 CHA	10/20
5050	Light Kings Island Turning Basin Range Rear Light	STRUCT DEST	11514	061-20 CHA	12/20
5065	Kings Island Turning Basin Light 16	STRUCT DEST/TRLB	11514	187-22 CHA	25/22
5585	Wassaw Sound Lighted Buoy 4	MISSING	11505	069-23 CHA	13/23
5620	Wassaw Sound Lighted Buoy 14	MISSING/TRLB	11512	010-23 CHA	03/23
5675	Cabbage Island Spit Shoal Daybeacon	DAYMK MISSING	11512	310-22 CHA	47/22
5740	Ossabaw Sound Preferred Channel Buoy N	MISSING		124-21 CHA	25/21
5760	Ossabaw Sound North Channel Daybeacon 10	STRUCT DEST/TRUB		367-16 CHA	42/16
5770	Ossabaw Sound North Channel Daybeacon 12	STRUCT DEST/TRUB	11512	238-21 CHA	45/21
5780	Ossabaw Sound South Channel Daybeacon 5	STRUCT DEST		183-19 CHA	37/19
5795	St Catherines Sound Lighted Buoy 2	MISSING		245-21 CHA	46/21
5800	St Catherines Sound Buoy 1	MISSING		052-23 CHA	10/23
5805	St Catherines Sound Buoy 3	MISSING		276-22 CHA	41/22
5840	Sapelo Sound Buoy 2	MISSING		099-23 CHA	19/23
5845	Sapelo Sound Buoy 3	MISSING		100-23 CHA	19/23
5850	Sapelo Sound Buoy 5	OFF STA	11507	101-23 CHA	19/23
5855	Sapelo Sound Buoy 6	MISSING	11507	257-18 CHA	47/18
5860	Sapelo Sound Buoy 8	MISSING	11507	068-22 CHA	09/22

5865	Sapelo Sound Buoy 10	MISSING	11507	162-22 CHA	18/22
5870	Sapelo Sound Daybeacon 11	STRUCT DMGD/TRUB	11507	013-22 CHA	03/22
5885	Sapelo River Daybeacon 4	STRUCT DEST/TRUB	11507	102-18 CHA	18/18
5910	Doboy Sound Lighted Buoy D	MISSING	11502	317-22 CHA	49/22
5920	Doboy Sound Buoy 2	OFF STA	11502	318-22 CHA	49/22
5925	Doboy Sound Buoy 3	MISSING	11502	319-22 CHA	49/22
5930	Doboy Sound Buoy 4	OFF STA	11507	320-22 CHA	49/22
5960	Altamaha Sound Shoal Light	LT EXT/DAYMK MISSING	11507	200-21 CHA	40/21
5975	Hampton River Daybeacon 12	STRUCT DEST/TRUB	11507	075-19 CHA	16/18
6030	St. Simons Lighted Buoy STS	REDUCED INT	11502	232-22 CHA	36/22
6150	Frederica River Daybeacon 2	STRUCT DEST/TRUB	11506	289-21 CHA	50/21
6230	Brunswick Point Cut Range Front Light 2	REDUCED INT	11489	071-22 CHA	09/22
6280	Andrews Island Spit Lighted Buoy A	SINKING/TRLB	11489	325-22 CHA	49/22
6290	Brandy Point Jetty Daybeacon	STRUCT DEST/HAZ NAV/TRUB	11489	114-19 CHA	26/19
6296	East River Turning Basin Light A	STRUCT DEST/TRLB	11506	068-20 CHA	13/20
6310	Andrews Island Spit Range Rear Light	DAYMK MISSING	11489		09/23
6315	Turtle River Lighted Buoy 1	OFF STA	11489		10/23
6350	Blythe Island Range Front Light	LT EXT/STRUCT DMGD	11506	137-21 CHA	28/21
6385	Turtle River Daybeacon 10	STRUCT DEST/TRUB	11506	021-23 CHA	05/23
6570	St Marys Entrance Lighted Buoy 10	LT EXT	11503	087-23 JAX	19/23
6620	St Marys North Jetty Buoy C	MISSING	11503	090-23 JAX	21/23
6680	St Marys Daybeacon N	STRUCT DEST/HAZ NAV	11503	195-20 JAX	40/20
6773	Cumberland Sound Shoal Light A	STRUCT DEST	11503	221-19 JAX	40/19
6780	Cumberland Sound Range B Front Light	LT EXT	11503	205-22 JAX	43/22
6867	Cumberland Sound Shoal Light D	STRUCT DEST	11503	202-17 JAX	29/17
6892	Cumberland Sound Shoal Light G	STRUCT DEST	11503	206-22 JAX	43/22
6894	Cumberland Sound Shoal Light H	MISSING/TRUB	11503	066-19 JAX	36/20
6894	Cumberland Sound Shoal Light H	STRUCT DEST/TRUB	11503	066-19 JAX	15/19
6985	Kings Bay Light 44	STRUCT DEST/TRLB	11503	198-20 JAX	40/20
7240	Sherman Cut Range Rear Light	STRUCT DEST	11491	229-17 JAX	35/17
7260	Mile Point Lower Range Front Light	REDUCED INT	11491	264-20 JAX	51/20
7282	Mile Point Light B	STRUCT DEST/TRUB	11491	280-21 JAX	50/21
7283	Mile Point Light C	STRUCT DEST	11491	072-22 JAX	20/22
7287	Mile Point Upper Range Front Light	REDUCED INT	11491	265-20 JAX	51/20
7325	White Shells Cut Range Rear Light	STRUCT DEST/HAZ NAV	11491	097-22 JAX	24/22
7360	Fulton Cutoff Light 36	STRUCT DEST/TRLB	11491	081-22 JAX	22/22
7370	Fulton Cutoff Light	STRUCT DEST/HAZ NAV/TRLB	11491	113-22 JAX	29/22
7515	Drummond Creek Range Front Light	STRUCT DEST/TRLB	11491	077-21 JAX	06/21
8140	Forrester Point Upper Range Rear Light	STRUCT DEST/HAZ NAV	11492	143-21 JAX	17/21
8390	Nashua Daybeacon 42A	STRUCT DEST/TRUB		111-22 JAX	28/22
8415	Stephens Point Daybeacon 46	STRUCT DEST/TRUB		050-22 JAX	17/22
8450	Little Lake George Daybeacon 54	STRUCT DEST/TRLB		228-21 JAX	40/21
8820	Volusia Light 23	STRUCT DEST/TRLB		022-23 JAX	06/23
8980	Riverside Daybeacon 43	STRUCT DEST		008-23 JAX	02/23
9160	Wekiva Bend Cutoff Light 96	STRUCT DEST/HAZ NAV/TRLB		001-23 JAX	01/23
9200	Butchers Bend Light 109	STRUCT DEST/TRLB		270-21 JAX	50/21
9480					
	St Augustine Inlet Buoy 2	OFF STA	11488	075-23 JAX	16/23
9515	St Augustine Inlet Buoy 2 Ponce de Leon Inlet Lighted Bell Buoy 2	OFF STA OFF STA	11488 11485	075-23 JAX 189-22 JAX	16/23 41/22

9525	Ponce De Leon Inlet Lighted Buoy 3	OFF STA	11485	190-22 JAX	41/22
9530	Ponce De Leon Inlet Lighted Buoy 4	OFF STA	11485	188-22 JAX	41/22
9555	Ponce De Leon Inlet Lighted Buoy 10	OFF STA	11485	080-23 JAX	17/23
9570	Ponce De Leon Inlet Light 12	STRUCT DEST/TRLB	11485	245-21 JAX	46/21
9595	Canaveral Harbor Approach Channel Lighted Buoy 5	SINKING/TRLB	11476	056-22 JAX	18/22
10003	St Lucie Inlet Light 4	DAYMK MISSING/STRUCT DMGD	11472	161-19 MIA	37/19
10205	Lake Worth Inlet Light 5	DAYMK MISSING/STRUCT DMGD	11472	100-20 MIA	30/20
10655	Fishermans Channel Light 5	STRUCT DMGD	11468	008-23 MIA	04/23
10700	Dodge Island Turning Basin Daybeacon A	STRUCT DEST	11468	062-23 MIA	20/23
10770	Miami Turning Basin Articulated Light E	STRUCT DEST/HAZ NAV/TRLB	11468	022-22 MIA	07/22
10810	Biscayne Channel Light 1	STRUCT DEST/TRLB	11467	130-22 MIA	38/22
10840	Biscayne Channel Daybeacon 8	STRUCT DEST/TRLB	11467	059-23 MIA	18/23
10905	Ragged Key Daybeacon 7	STRUCT DEST/TRLB		016-22 MIA	04/22
10940	Elliott Key Light 16	DAYMK MISSING/STRUCT DMGD/TRLB		012-23 MIA	06/23
10965	Pacific Reef Daybeacon 3	MISSING/TRUB		099-22 MIA	23/22
10965	Pacific Reef Daybeacon 3	STRUCT DEST/TRLB		030-21 MIA	06/21
11070	Caesar Creek Daybeacon 18	STRUCT DEST/HAZ NAV/TRLB		156-21 MIA	47/21
11175	Old Rhodes Key Daybeacon 24	STRUCT DEST/HAZ NAV/TRLB		014-23 MIA	06/23
11185	Angelfish Creek Daybeacon 1	STRUCT DEST/HAZ NAV/TRLB		043-23 MIA	11/23
11205	Angelfish Creek Daybeacon 4	STRUCT DEST/TRLB		001-23 MIA	01/23
11500	Basin Hills Light 31BH	LT EXT/STRUCT DMGD/TRLT		026-21 KWT	17/21
11675	Key Largo Daybeacon 32A	STRUCT DEST/HAZ NAV/TRLB	11450	038-23 KWT	18/23
11895	Mosquito Bank Light 2	STRUCT DEST/HAZ NAV/TRLB		118-22 KWT	52/22
12215	Snake Creek Daybeacon 4	STRUCT DEST/HAZ NAV/TRLB		025-23 KWT	04/23
12240	Snake Creek Daybeacon 7	STRUCT DEST/HAZ NAV/TRLB		052-22 KWT	31/22
12250	Snake Creek Daybeacon 8	STRUCT DEST/TRUB		024-23 KWT	04/23
12385	Long Key Daybeacon 1X	STRUCT DEST/TRUB	11442	065-22 KWT	40/22
12430	Channel Key Daybeacon 7	STRUCT DEST/HAZ NAV/TRLB	11442	021-23 KWT	03/23
12685	Porpoise Key Daybeacon 2	HAZ NAV/DAYMK MISSING/TRLB	11446	042-22 KWT	20/22
12720	Whale Harbor Channel Daybeacon 6	STRUCT DEST/HAZ NAV/TRLB			21/23
13495	Long Key Light 44	STRUCT DEST/HAZ NAV/TRLB	11460		41/22
13875	Bahia Honda Key Light 49A	DAYMK MISSING	11446	071-22 KWT	40/22
13945	Niles Channel Daybeacon 4	STRUCT DEST	11446	037-23 KWT	17/23
13955	Niles Channel Daybeacon 6	STRUCT DEST/HAZ NAV/TRLB	11446	059-22 KWT	37/22
14175	Pirates Cove Daybeacon 10	STRUCT DEST/HAZ NAV/TRLB	11446	024-22 KWT	12/22
14515	Boca Chica Channel Daybeacon 3	STRUCT DEST/TRLB	11441	002-23 KWT	44/22
14960.2	Fleming Key Daybeacon 3	STRUCT DEST/TRUB	11447	043-22 KWT	20/22
15175	Key West Northwest Channel Jetty Light A	DAYMK MISSING	11441	026-23 KWT	06/23
15230	Key West Northwest Channel	STRUCT DEST/TRUB	11441	040-23 KWT	20/23
15250	Daybeacon 15 Key West Northwest Channel Light 18	HAZ NAV/LT EXT/DAYMK MISSING/TRLB	11447		40/22
15255	Key West Northwest Channel Light 19	MISSING/TRLB HAZ NAV/LT EXT/DAYMK MISSING/TRLB	11447		40/22
15345	Calda Channel Daybeacon 6	STRUCT DEST/HAZ NAV/TRLB	11441	053-21 KWT	34/21
15400	Calda Channel Daybeacon 18	STRUCT DEST/HAZ NAV/TRLB	11441	078-20 KWT	46/20
15415	Calda Channel Daybeacon 22	STRUCT DEST/HAZ NAV/TRLB	11441	074-22 KWT	40/22
15440	Dry Tortugas Southeast Channel Light 1	HAZ NAV/LT EXT/DAYMK MISSING	11434	006-22 KWT	02/22

3	15450	Dry Tortugas Southeast Cl	annel Light	STRUCT DEST/HAZ NAV/TRLB	11434	004-22 KWT	02/22
15475 Fort Jefferson East Channel Daybeacon HAZ NAV/DAYMK MISSING/TRLB 099-22 KWT 42 15480 Fort Jefferson East Channel Daybeacon STRUCT DEST/HAZ NAV/TRLB 101-22 KWT 42 15560 Fort Jefferson East Channel Daybeacon STRUCT DEST/HAZ NAV/TRLB 101-22 KWT 42 15560 Fort Jefferson West Channel STRUCT DEST/HAZ NAV/TRLB 11430 112-23 STP 13 16065 Indian Key Pass Daybeacon 18 DAYMK DMGD 11430 112-23 STP 13 16065 Chokoloskee Bay Channel Uight 28 DAYMK MISSING/TRLB 11430 132-23 STP 10 16090 Capir Pass Light 3 STRUCT DEST/TRLB 11430 035-22 STP 10 16955 Capir Pass Light 3 STRUCT DEST/TRLB 11430 035-22 STP 10 16960 Capir Pass Light 4 STRUCT DEST/TRLB 11430 035-22 STP 10 16965 Capir Pass Light 9 STRUCT DEST/TRLB 11430 032-23 STP 10 16966 Capir Pass Light 9 STRUCT DEST/TRLB 11430 132-23 STP <t< td=""><td></td><td></td><th>l Daybeacon</th><td>STRUCT DEST/HAZ NAV/TRLB</td><td></td><td>030-21 KWT</td><td>27/21</td></t<>			l Daybeacon	STRUCT DEST/HAZ NAV/TRLB		030-21 KWT	27/21
15480 Fort Jefferson East Channel Daybeacon STRUCT DEST/HAZ NAV/TRLB 018-18 KWT 02 15485 Fort Jefferson East Channel Daybeacon STRUCT DEST/HAZ NAV/TRLB 101-22 KWT 42 15560 Fort Jefferson West Channel STRUCT DEST/HAZ NAV/TRLB 11450 054-22 KWT 33 16045 Indian Key Pass Daybeacon 18 DAYMK MGD 11430 112-23 STP 15 16095 Chokoloskee Bay Channel Ught 28 DAYMK MGSD (SIK)(S/STRUCT DMCD 11430 173-22 STP 10 16955 Caprl Pass Light 3 STRUCT DEST/TRLB 11430 03-22 STP 10 16960 Caprl Pass Light 4 STRUCT DEST/TRLB 11430 03-22 STP 10 16960 Caprl Pass Light 5 STRUCT DEST/TRLB 11430 03-23 STP 10 16960 Caprl Pass Light 6 STRUCT DEST/TRLB 11430 03-23 STP 10 16960 Caprl Pass Light 3 STRUCT DEST/TRLB 11430 12-22 STP 10 16960 Caprl Pass Light 3 STRUCT DEST/TRLB 11430 12-22 STP 10 16960 Caprl Pass Light 3 STRUCT DEST/TRLB	15475 I	Fort Jefferson East Channe	l Daybeacon	HAZ NAV/DAYMK MISSING/TR	LB	099-22 KWT	42/22
7 Fort Jefferson West Channel STRUCT DEST 003-23 KWT 4 15605 Sprigger Bank Light 5 STRUCT DEST/HA2 NAV/TRLB 11450 054-22 KWT 33 16045 Indian Key Pass Daybeacon 18 DAYMK DMGD 11430 112-23 STP 15 16085 Chokoloskee Bay Channel Light 28 DAYMK MISSING/STRUCT DMGD 11430 113-23 STP 15 16096 Capi Pass Light 3 STRUCT DEST/TRLB 11430 035-22 STP 06 16960 Capi Pass Light 4 STRUCT DEST/TRLB 11430 035-22 STP 16 169670 Capi Pass Light 6 STRUCT DEST/TRLB 11430 039-23 STP 12 16968 Capi Pass Light 9 STRUCT DEST/TRLB 11430 139-23 STP 16 17050 Capi Pass Light 9 STRUCT DEST/TRLB 11430 139-23 STP 16 1700 Big Marco Pass-Gordon Pass STRUCT DEST/TRLB 11430 141-22 STP 14 17100 Big Marco Pass-Gordon Pass STRUCT DEST/TRUB 11430 166-21 STP 12 <t< td=""><td></td><td></td><th>l Daybeacon</th><td>STRUCT DEST/HAZ NAV/TRLB</td><td></td><td>018-18 KWT</td><td>09/18</td></t<>			l Daybeacon	STRUCT DEST/HAZ NAV/TRLB		018-18 KWT	09/18
15560 Fort Inferson West Channel STRUCT DEST 003-23 KWT 42 15605 Sprigger Bank Light 5 STRUCT DEST/HAZ NAV/TRLB 11450 054-22 KWT 33 16045 Indian Key Pass Daybeacon 18 DAYMK DMGD 11430 112-23 STP 15 16090 Chokoloskee Bay Channel Daybeacon DAYMK MDGD 11430 132-23 STP 16 16090 Chokoloskee Bay Channel Daybeacon DAYMK MDGD 11430 132-22 STP 16 16955 Capri Pass Light 3 STRUCT DEST/TRLB 11430 035-22 STP 16 16960 Capri Pass Light 6 STRUCT DEST/TRLB 11430 129-23 STP 16 17050 Capri Pass Light 9 STRUCT DEST/TRLB 11430 129-23 STP 16 17050 Big Marco Pass-Gordon Pass STRUCT DEST/TRUB 11430 129-23 STP 16 17050 Big Marco Pass-Gordon Pass STRUCT DEST/TRUB 11430 162-23 STP 16 17100 Big Marco Pass-Gordon Pass STRUCT DEST/TRUB 11430 162-21 STP 12 17205 Big Marco Pass-Gordon Pass STRUCT DEST/TRUB			l Daybeacon	STRUCT DEST/HAZ NAV/TRLB		101-22 KWT	42/22
15605 Sprigger Bank Light 5 STRUCT DEST/HAZ NAW/TRLB 11450 054-22 KWT 32 16045 Indian Key Pass Daybeacon 18 DAYMK DMGD 11430 112-23 STP 15 16090 Chokoloskee Bay Channel Light 28 DAYMK DMGD 11430 113-23 STP 15 16090 Chokoloskee Bay Channel Daybeacon DAYMK MISSIN/STRUCT DMGD 11430 035-22 STP 02 16955 Capri Pass Light 3 STRUCT DEST/TRLB 11430 035-22 STP 02 16960 Capri Pass Light 6 STRUCT DEST/TRLB 11430 09-23 STP 12 16965 Capri Pass Light 9 STRUCT DEST/TRLB 11430 129-23 STP 16 17050 Gapri Pass Shoal Daybeacon B STRUCT DEST/TRUB 11430 121-22 STP 16 1700 Big Marco Pass-Gordon Pass STRUCT DEST/TRUB 11430 121-22 STP 12 17100 Big Marco Pass-Gordon Pass STRUCT DEST/TRUB 11430 162-12 STP 12 17100 Big Marco Pass-Gordon Pass STRUCT DEST/TRUB 11430 186-21 STP 12 17300 Big Marco Pass-Gordon Pass	15560	Fort Jefferson West Chann	કો	STRUCT DEST		003-23 KWT	44/22
16085 Chokoloskee Bay Channel Light 28 DAYMK DMGD 11430 113-23 STP 12 16090 Chokoloskee Bay Channel Daybeacon DAYMK MISSING/STRUCT DMGD 11430 173-22 STP 16 16955 Capri Pass Light 3 STRUCT DEST/TRLB 11430 035-22 STP 16 16960 Capri Pass Light 6 STRUCT DEST/TRLB 11430 090-23 STP 12 16970 Capri Pass Light 6 STRUCT DEST/TRLB 11430 090-23 STP 12 16970 Capri Pass Light 9 STRUCT DEST/TRLB 11430 139-23 STP 16 17005 Big Marco Pass-Gordon Pass STRUCT DEST/TRUB 11430 112-22 STP 40 17005 Big Marco Pass-Gordon Pass STRUCT DEST/TRUB 11430 061-23 STP 12 17100 Big Marco Pass-Gordon Pass STRUCT DEST/TRUB 11430 18-21 STP 12 17255 Big Marco Pass-Gordon Pass STRUCT DEST/TRUB 11430 18-23 STP 12 17300 Big Marco Pass-Gordon Pass STRUCT DEST/TRUB 11430 18-23 STP 12 17300 Big Marco Pass-Gordon Pass ST				STRUCT DEST/HAZ NAV/TRLB	11450	054-22 KWT	33/22
16090 Chokoloskee Bay Channel Daybeacon DAYMK MISSING/STRUCT DMGD 11430 173-22 STP 123 16955 Capri Pass Light 3 STRUCT DEST/TRLB 11430 035-22 STP 06 16960 Capri Pass Light 4 STRUCT DEST/TRLB 11430 090-23 STP 12 16970 Capri Pass Light 6 STRUCT DEST/TRLB 11430 090-23 STP 12 16985 Capri Pass Light 9 STRUCT DEST/TRLB 11430 090-23 STP 12 17050 Capri Pass Shal Daybeacon B STRUCT DEST/TRUB 11430 129-23 STP 10 17095 Big Marco Pass-Gordon Pass STRUCT DEST/TRUB 11430 061-23 STP 06 17100 Big Marco Pass-Gordon Pass STRUCT DEST/TRUB 11430 186-21 STP 12 17255 Big Marco Pass-Gordon Pass STRUCT DEST/TRUB 11430 18-23 STP 16 17300 Big Marco Pass-Gordon Pass STRUCT DEST/TRUB 11430 132-23 STP 12 17310 Big Marco Pass-Gordon Pass STRUCT DEST/TRUB 11430 132-	16045	Indian Key Pass Daybeaco	ı 18	DAYMK DMGD	11430	112-23 STP	15/23
29 21 16955 Capri Pass Light 3 STRUCT DEST/TRLB 11430 035-22 STP 06 16960 Capri Pass Light 6 STRUCT DEST/TRLB 11430 090-23 STP 12 16985 Capri Pass Light 9 STRUCT DEST/TRLB 11430 090-23 STP 12 16985 Capri Pass Shoal Daybeacon B STRUCT DEST/TRLB 11430 139-23 STP 16 17050 Gapi Pass Shoal Daybeacon B STRUCT DEST/TRUB 11430 112-22 STP 40 17000 Big Marco Pass-Gordon Pass STRUCT DEST/TRUB 11430 661-23 STP 06 17160 Big Marco Pass-Gordon Pass STRUCT DEST/TRUB 11430 186-21 STP 17 17255 Big Marco Pass-Gordon Pass STRUCT DEST 11430 132-23 STP 16 17300 Big Marco Pass-Gordon Pass STRUCT DEST/TRUB 11430 186-21 STP 17 17310 Big Marco Pass-Gordon Pass STRUCT DEST/TRUB 11430 186-22 STP 42 17320 Big Marco Pass-Gordon Pass STRUCT DEST/T	16085	Chokoloskee Bay Channel	.ight 28	DAYMK DMGD	11430	113-23 STP	15/23
16960 Capri Pass Light 4 STRUCT DEST/TRLB 11430 122-23 STP 10 16970 Capri Pass Light 6 STRUCT DEST/TRLB 11430 090-23 STP 12 16985 Capri Pass Light 9 STRUCT DEST/TRLB 11430 139-23 STP 16 17050 Capri Pass Shoal Daybeacon B STRUCT DEST/TRUB 11430 112-22 STP 40 17095 Big Marco Pass-Gordon Pass STRUCT DEST/TRUB 11430 061-23 STP 16 17100 Big Marco Pass-Gordon Pass STRUCT DEST/TRUB 11430 061-23 STP 16 17100 Big Marco Pass-Gordon Pass STRUCT DEST/TRUB 11430 186-21 STP 12 17255 Big Marco Pass-Gordon Pass STRUCT DEST 11430 132-23 STP 16 17300 Big Marco Pass-Gordon Pass STRUCT DEST 11430 118-23 STP 12 17310 Big Marco Pass-Gordon Pass STRUCT DEST/TRUB 11430 118-23 STP 12 17320 Big Marco Pass-Gordon Pass STRUCT DEST/TRUB 11430 131-23 STP 16 17335 Big Marco Pass-Gordon Pass STRUCT DEST/TRU			Daybeacon	DAYMK MISSING/STRUCT DMC	GD 11430	173-22 STP	18/22
16970 Capri Pass Light 6 STRUCT DEST/TRLB 11430 090-23 STP 123 16985 Capri Pass Light 9 STRUCT DEST/TRLB 11430 139-23 STP 160 17050 Capri Pass Shoal Daybeacon B STRUCT DEST/TRUB 11430 129-23 STP 160 17095 Big Marco Pass-Gordon Pass STRUCT DEST/TRUB 11430 061-23 STP 06 17100 Big Marco Pass-Gordon Pass STRUCT DEST/TRUB 11430 061-23 STP 06 17100 Big Marco Pass-Gordon Pass STRUCT DEST/TRUB 11430 186-21 STP 07 17255 Big Marco Pass-Gordon Pass STRUCT DEST 11430 132-23 STP 16 17255 Big Marco Pass-Gordon Pass STRUCT DEST 11430 132-23 STP 16 17300 Big Marco Pass-Gordon Pass STRUCT DEST 11430 132-23 STP 16 17310 Big Marco Pass-Gordon Pass STRUCT DEST/TRUB 11430 132-23 STP 16 17320 Big Marco Pass-Gordon Pass STRUCT DEST/TRUB 11430 132-23 STP 16 17335 Big Marco Pass-Gordon Pass STRUCT DE	16955	Capri Pass Light 3		STRUCT DEST/TRLB	11430	035-22 STP	04/22
16985 Capri Pass Light 9 STRUCT DEST/TRLB 11430 139-23 STP 16 17050 Capri Pass Shoal Daybeacon B STRUCT DEST/TRUB 11430 129-23 STP 16 17095 Big Marco Pass-Gordon Pass STRUCT DEST/TRUB 11430 061-23 STP 06 17100 Big Marco Pass-Gordon Pass STRUCT DEST/TRUB 11430 061-23 STP 07 17160 Big Marco Pass-Gordon Pass STRUCT DEST/TRUB 11430 061-23 STP 07 17255 Big Marco Pass-Gordon Pass STRUCT DEST/TRUB 11430 186-21 STP 17 17300 Big Marco Pass-Gordon Pass STRUCT DEST 11430 182-23 STP 16 17300 Big Marco Pass-Gordon Pass STRUCT DEST/TRUB 11430 182-23 STP 12 17300 Big Marco Pass-Gordon Pass STRUCT DEST/TRUB 11430 182-23 STP 14 17310 Big Marco Pass-Gordon Pass STRUCT DEST/TRUB 11430 182-23 STP 14 17320 Big Marco Pass-Gordon Pass STRUCT DEST/TRUB 11430 131-23 STP 16 17335 Big Marco Pass-Gordon Pass	16960	Capri Pass Light 4		STRUCT DEST/TRLB	11430	122-23 STP	16/23
17050 Capri Pass Shoal Daybeacon B STRUCT DEST/TRUB 11430 129-23 STP 10 17095 Big Marco Pass-Gordon Pass STRUCT DEST/TRUB 11430 411-22 STP 40 17100 Big Marco Pass-Gordon Pass STRUCT DEST/TRUB 11430 061-23 STP 08 17100 Big Marco Pass-Gordon Pass STRUCT DEST/TRUB 11430 061-23 STP 08 17100 Big Marco Pass-Gordon Pass STRUCT DEST/TRUB 11430 186-21 STP 17 17255 Big Marco Pass-Gordon Pass STRUCT DEST 11430 132-23 STP 16 17300 Big Marco Pass-Gordon Pass STRUCT DEST 11430 118-23 STP 12 17310 Big Marco Pass-Gordon Pass STRUCT DEST/TRUB 11430 210-22 STP 22 Daybeacon 36 STRUCT DEST/TRUB 11430 131-23 STP 16 17320 Big Marco Pass-Gordon Pass STRUCT DEST/TRUB 11430 131-23 STP 16 17335 Big Marco Pass-Gordon Pass STRUCT DEST/TRUB 11430 131-23 STP 16 17370 Daybeacon 54 STRUCT DEST/TRUB 11430 <td>16970</td> <td>Capri Pass Light 6</td> <th></th> <td>STRUCT DEST/TRLB</td> <td>11430</td> <td>090-23 STP</td> <td>13/23</td>	16970	Capri Pass Light 6		STRUCT DEST/TRLB	11430	090-23 STP	13/23
17095 Big Marco Pass-Gordon Pass STRUCT DEST/TRUB 11430 411-22 STP 44 17100 Big Marco Pass-Gordon Pass STRUCT DEST/TRUB 11430 061-23 STP 06 17100 Big Marco Pass-Gordon Pass STRUCT DEST/TRUB 11430 186-21 STP 17 17255 Big Marco Pass-Gordon Pass STRUCT DEST 11430 132-23 STP 16 17300 Big Marco Pass-Gordon Pass STRUCT DEST 11430 118-23 STP 15 17310 Big Marco Pass-Gordon Pass STRUCT DEST/TRUB 11430 118-23 STP 16 17310 Big Marco Pass-Gordon Pass STRUCT DEST/TRUB 11430 118-23 STP 16 17320 Big Marco Pass-Gordon Pass STRUCT DEST/TRUB 11430 131-23 STP 16 17335 Big Marco Pass-Gordon Pass STRUCT DEST/TRUB 11430 131-23 STP 16 17375 Big Marco Pass-Gordon Pass STRUCT DEST/TRUB 11430 132-23 STP 16 17375 Big Marco Pass-Gordon Pass STRUCT DEST/TRUB 11430 132-23 STP 16 17375 Big Marco Pass-Gordon Pass	16985	Capri Pass Light 9		STRUCT DEST/TRLB	11430	139-23 STP	16/23
Daybeacon 2 17100 Big Marco Pass-Gordon Pass STRUCT DEST/TRUB 11430 061-23 STP 06 17160 Big Marco Pass-Gordon Pass STRUCT DEST/TRUB 11430 186-21 STP 12 17255 Big Marco Pass-Gordon Pass STRUCT DEST 11430 132-23 STP 16 17255 Big Marco Pass-Gordon Pass STRUCT DEST 11430 118-23 STP 15 17300 Big Marco Pass-Gordon Pass STRUCT DEST/TRUB 11430 118-23 STP 15 17310 Big Marco Pass-Gordon Pass STRUCT DEST/TRUB 11430 118-23 STP 16 17320 Big Marco Pass-Gordon Pass STRUCT DEST/TRUB 11430 498-22 STP 42 17330 Big Marco Pass-Gordon Pass STRUCT DEST/TRUB 11430 131-23 STP 16 17335 Big Marco Pass-Gordon Pass STRUCT DEST/TRUB 11430 132-23 STP 16 17375 Big Marco Pass-Gordon Pass STRUCT DEST/TRUB 11430 133-23 STP 16 17385 Big Marco Pass-Gordon Pass STRUCT D	17050	Capri Pass Shoal Daybeaco	n B	STRUCT DEST/TRUB	11430	129-23 STP	16/23
17100 Big Marco Pass-Gordon Pass STRUCT DEST/TRUB 11430 061-23 STP 08 17160 Big Marco Pass-Gordon Pass STRUCT DEST/TRUB 11430 186-21 STP 12 17255 Big Marco Pass-Gordon Pass STRUCT DEST 11430 132-23 STP 16 17255 Big Marco Pass-Gordon Pass STRUCT DEST 11430 118-23 STP 15 17300 Big Marco Pass-Gordon Pass STRUCT DEST 11430 118-23 STP 12 17310 Big Marco Pass-Gordon Pass STRUCT DEST/TRUB 11430 210-22 STP 22 Daybeacon 36 11430 210-22 STP 42 17320 Big Marco Pass-Gordon Pass STRUCT DEST/TRUB 11430 131-23 STP 16 17320 Big Marco Pass-Gordon Pass STRUCT DEST/TRUB 11430 131-23 STP 16 17335 Big Marco Pass-Gordon Pass STRUCT DEST/TRUB 11430 131-23 STP 16 17370 Big Marco Pass-Gordon Pass STRUCT DEST/TRUB 11430 132-23 STP 16 17375 Big Marco Pass-Gordon Pass STRUCT DEST/TRUB 11430 132-23 STP </td <td></td> <td>5</td> <th>S</th> <td>STRUCT DEST/TRUB</td> <td>11430</td> <td>411-22 STP</td> <td>40/22</td>		5	S	STRUCT DEST/TRUB	11430	411-22 STP	40/22
17160 Big Marco Pass-Gordon Pass STRUCT DEST/TRUB 11430 186-21 STP 17 17255 Big Marco Pass-Gordon Pass STRUCT DEST 11430 132-23 STP 16 17300 Big Marco Pass-Gordon Pass STRUCT DEST 11430 118-23 STP 16 17310 Big Marco Pass-Gordon Pass STRUCT DEST 11430 118-23 STP 12 17320 Big Marco Pass-Gordon Pass STRUCT DEST/TRUB 11430 210-22 STP 22 Daybeacon 36 11430 210-22 STP 22 24 Daybeacon 40 11430 131-23 STP 16 17335 Big Marco Pass-Gordon Pass STRUCT DEST/TRUB 11430 131-23 STP 16 17370 Daybeacon 40 11430 131-23 STP 16 17335 Big Marco Pass-Gordon Pass STRUCT DEST/TRUB 11430 131-23 STP 16 17370 Daybeacon 53 11430 132-23 STP 42 17385 Big Marco Pass-Gordon Pass STRUCT DEST 11430 132-23 STP 16 17400 Big Marco Pass-Gordon Pass STRUCT DEST/TRUB	17100	Big Marco Pass-Gordon Pa	S	STRUCT DEST/TRUB	11430	061-23 STP	08/23
Daybeacon 26 Daybeacon 33 STRUCT DEST 11430 118-23 STP 15 17300 Big Marco Pass-Gordon Pass STRUCT DEST/TRUB 11430 210-22 STP 22 17310 Big Marco Pass-Gordon Pass STRUCT DEST/TRUB 11430 498-22 STP 42 17320 Big Marco Pass-Gordon Pass STRUCT DEST/TRUB 11430 498-22 STP 42 17335 Big Marco Pass-Gordon Pass STRUCT DEST/TRUB 11430 131-23 STP 16 17370 Big Marco Pass-Gordon Pass STRUCT DEST/TRUB 11430 523-21 STP 53 17375 Big Marco Pass-Gordon Pass STRUCT DEST/TRUB 11430 497-22 STP 42 17375 Big Marco Pass-Gordon Pass STRUCT DEST/TRUB 11430 497-22 STP 42 17375 Big Marco Pass-Gordon Pass STRUCT DEST/TRUB 11430 497-22 STP 42 17385 Big Marco Pass-Gordon Pass STRUCT DEST/TRUB 11430 499-22 STP 42 17400 Big Marco Pass-Gordon Pass STRUCT DEST/TRUB 11430 1	17160 I	Big Marco Pass-Gordon Pa	S	STRUCT DEST/TRUB	11430	186-21 STP	17/21
17300 Big Marco Pass-Gordon Pass Daybeacon 33 STRUCT DEST 11430 118-23 STP 15 17310 Big Marco Pass-Gordon Pass Daybeacon 36 STRUCT DEST/TRUB 11430 210-22 STP 22 17320 Big Marco Pass-Gordan Pass Daybeacon 40 STRUCT DEST/TRUB 11430 498-22 STP 42 17335 Big Marco Pass-Gordon Pass Daybeacon 46 STRUCT DEST/HAZ NAV 11430 131-23 STP 16 17370 Big Marco Pass-Gordon Pass Daybeacon 53 STRUCT DEST/HAZ NAV 11430 523-21 STP 52 17375 Big Marco Pass-Gordon Pass Daybeacon 54 STRUCT DEST/TRUB 11430 497-22 STP 42 17385 Big Marco Pass-Gordon Pass Daybeacon 56 STRUCT DEST 11430 497-22 STP 42 17400 Big Marco Pass-Gordon Pass Daybeacon 60 STRUCT DEST/TRUB 11430 499-22 STP 42 17420.5 Big Marco Pass-Gordon Pass STRUCT DEST/TRUB 11430 499-22 STP 42 17400 Big Marco Pass-Gordon Pass STRUCT DEST/TRUB 11430 499-22 STP 42 17400 Big Marco Pass-Gordon Pass STRUCT DEST/TRUB 11430 16-23 S	17255 I	Big Marco Pass-Gordon Pa	S	STRUCT DEST	11430	132-23 STP	16/23
17310 Big Marco Pass-Gordon Pass STRUCT DEST/TRUB 11430 210-22 STP 22 17320 Big Marco Pass-Gordan Pass STRUCT DEST/TRUB 11430 498-22 STP 42 17320 Big Marco Pass-Gordan Pass STRUCT DEST/TRUB 11430 498-22 STP 42 17335 Big Marco Pass-Gordon Pass STRUCT DEST/HAZ NAV 11430 131-23 STP 16 17370 Big Marco Pass-Gordon Pass STRUCT DEST/TRUB 11430 523-21 STP 51 17375 Big Marco Pass-Gordon Pass STRUCT DEST/TRUB 11430 497-22 STP 42 17385 Big Marco Pass-Gordon Pass STRUCT DEST 11430 133-23 STP 16 17400 Big Marco Pass-Gordon Pass STRUCT DEST/TRUB 11430 133-23 STP 42 17400 Big Marco Pass-Gordon Pass STRUCT DEST/TRUB 11430 316-22 STP 42 17400 Big Marco Pass-Gordon Pass STRUCT DEST/TRUB 11430 316-22 STP 42 17400 Big Marco Pass-Gordon Pass STRUCT DEST 11430 176-23 STP 20 17420.5 Big Marco Pass-Gordon Pass <td>17300 I</td> <td>Big Marco Pass-Gordon Pa</td> <th>S</th> <td>STRUCT DEST</td> <td>11430</td> <td>118-23 STP</td> <td>15/23</td>	17300 I	Big Marco Pass-Gordon Pa	S	STRUCT DEST	11430	118-23 STP	15/23
17320 Big Marco Pass-Gordan Pass STRUCT DEST/TRUB 11430 498-22 STP 42 17335 Big Marco Pass-Gordon Pass STRUCT DEST/HAZ NAV 11430 131-23 STP 16 17335 Big Marco Pass-Gordon Pass STRUCT DEST/HAZ NAV 11430 523-21 STP 52 17370 Big Marco Pass-Gordon Pass STRUCT DEST/TRUB 11430 497-22 STP 42 17375 Big Marco Pass-Gordon Pass STRUCT DEST 11430 497-22 STP 42 17375 Big Marco Pass-Gordon Pass STRUCT DEST 11430 497-22 STP 42 17385 Big Marco Pass-Gordon Pass STRUCT DEST 11430 133-23 STP 16 17400 Big Marco Pass-Gordon Pass STRUCT DEST/TRUB 11430 499-22 STP 42 17400 Big Marco Pass-Gordon Pass STRUCT DEST/TRUB 11430 316-22 STP 36 17400 Big Marco Pass-Gordon Pass STRUCT DEST/TRUB 11430 316-22 STP 36 17420.5 Big Marco Pass-Gordon Pass STRUCT DEST 11430 176-23 STP 26 17510 Gordon Pass Channel Daybeacon 10	17310	Big Marco Pass-Gordon Pa	S	STRUCT DEST/TRUB	11430	210-22 STP	22/22
17335 Big Marco Pass-Gordon Pass STRUCT DEST/HAZ NAV 11430 131-23 STP 16 17370 Big Marco Pass-Gordon Pass STRUCT DEST/TRUB 11430 523-21 STP 53 17370 Big Marco Pass-Gordon Pass STRUCT DEST/TRUB 11430 523-21 STP 53 17375 Big Marco Pass-Gordon Pass STRUCT DMGD 11430 497-22 STP 42 17385 Big Marco Pass-Gordon Pass STRUCT DEST 11430 133-23 STP 16 17400 Big Marco Pass-Gordon Pass STRUCT DEST/TRUB 11430 499-22 STP 42 17400 Big Marco Pass-Gordon Pass STRUCT DEST/TRUB 11430 499-22 STP 42 17400 Big Marco Pass-Gordon Pass STRUCT DEST/TRUB 11430 316-22 STP 42 17420.5 Big Marco Pass-Gordon Pass STRUCT DEST/TRUB 11430 316-22 STP 42 17420.5 Big Marco Pass Channel Daybeacon 10 STRUCT DEST 11430 176-23 STP 20 17510 Gordon Pass Channel Daybeacon 21 STRUCT DEST 11430 151-23 STP 17 17535 Naples Bay Channel Dayb	17320 I	Big Marco Pass-Gordan Pa	S	STRUCT DEST/TRUB	11430	498-22 STP	42/22
17370 Big Marco Pass-Gordon Pass STRUCT DEST/TRUB 11430 523-21 STP 53 17375 Big Marco Pass-Gordon Pass STRUCT DMGD 11430 497-22 STP 42 17375 Big Marco Pass-Gordon Pass STRUCT DEST 11430 497-22 STP 42 17385 Big Marco Pass-Gordon Pass STRUCT DEST 11430 133-23 STP 16 17400 Big Marco Pass-Gordon Pass STRUCT DEST/TRUB 11430 499-22 STP 42 17400 Big Marco Pass-Gordon Pass STRUCT DEST/TRUB 11430 499-22 STP 42 17400 Big Marco Pass-Gordon Pass STRUCT DEST/TRUB 11430 316-22 STP 42 17420.5 Big Marco Pass-Gordon Pass STRUCT DEST/TRUB 11430 316-22 STP 36 17510 Gordon Pass Channel Daybeacon 10 STRUCT DEST 11430 176-23 STP 20 17535 Naples Bay Channel Daybeacon 21 STRUCT DEST 11430 151-23 STP 12 20420 Mangrove Point Light 1 DAYMK MISSING <td< td=""><td>17335 I</td><td>Big Marco Pass-Gordon Pa</td><th>S</th><td>STRUCT DEST/HAZ NAV</td><td>11430</td><td>131-23 STP</td><td>16/23</td></td<>	17335 I	Big Marco Pass-Gordon Pa	S	STRUCT DEST/HAZ NAV	11430	131-23 STP	16/23
Daybeacon 54 Big Marco Pass-Gordon PassSTRUCT DEST11430133-23 STP166 133-23 STP17400Big Marco Pass-Gordon PassSTRUCT DEST/TRUB11430499-22 STP42 42 4217420.5Big Marco Pass-Gordon PassSTRUCT DEST/TRUB11430316-22 STP42 4217420.5Big Marco Pass-Gordon PassSTRUCT DEST/TRUB11430316-22 STP42 4217510Gordon Pass Channel Daybeacon 10STRUCT DEST11430176-23 STP2017535Naples Bay Channel Daybeacon 19STRUCT DEST11430151-23 STP1717545Naples Bay Channel Daybeacon 21STRUCT DEST11430177-23 STP2220420Mangrove Point Light 1DAYMK MISSING11425043-22 STP4021440Venice Inlet Daybeacon 2AMISSING/TRUB11425043-22 STP402105Manatee River Daybeacon 31STRUCT DEST/TRUB11410368-22 STP40			S	STRUCT DEST/TRUB	11430	523-21 STP	51/21
17385Big Marco Pass-Gordon PassSTRUCT DEST11430133-23 STP1617400Big Marco Pass-Gordon PassSTRUCT DEST/TRUB11430499-22 STP4217420.5Big Marco Pass-Gordon PassSTRUCT DEST/TRUB11430316-22 STP3617420.5Big Marco Pass-Gordon PassSTRUCT DEST/TRUB11430316-22 STP3617420.5Big Marco Pass-Gordon PassSTRUCT DEST/TRUB11430176-23 STP2017510Gordon Pass Channel Daybeacon 10STRUCT DEST11430151-23 STP1717535Naples Bay Channel Daybeacon 19STRUCT DEST11430177-23 STP1717545Naples Bay Channel Daybeacon 21STRUCT DEST11430177-23 STP2020420Mangrove Point Light 1DAYMK MISSING11427408-22 STP4021440Venice Inlet Daybeacon 2AMISSING/TRUB11425043-22 STP4021440Venice Inlet Daybeacon 2ASTRUCT DEST/TRUB11425465-21 STP4722105Manatee River Daybeacon 31STRUCT DEST/TRUB11416368-22 STP40			S	STRUCT DMGD	11430	497-22 STP	42/22
Daybeacon 60STRUCT DEST/TRUB11430316-22 STP3617420.5Big Marco Pass-Gordon Pass Daybeacon 67STRUCT DEST/TRUB11430316-22 STP3617510Gordon Pass Channel Daybeacon 10STRUCT DEST11430176-23 STP2017535Naples Bay Channel Daybeacon 19STRUCT DEST11430151-23 STP1717545Naples Bay Channel Daybeacon 21STRUCT DEST11430177-23 STP2220420Mangrove Point Light 1DAYMK MISSING11427408-22 STP4021440Venice Inlet Daybeacon 2AMISSING/TRUB11425043-22 STP4521440Venice Inlet Daybeacon 2ASTRUCT DEST/TRUB11425465-21 STP4722105Manatee River Daybeacon 31STRUCT DEST/TRUB11416368-22 STP47	17385 I	Big Marco Pass-Gordon Pa	S	STRUCT DEST	11430	133-23 STP	16/23
Daybeacon 67 Gordon Pass Channel Daybeacon 10STRUCT DEST11430176-23 STP2017535Naples Bay Channel Daybeacon 19STRUCT DEST11430151-23 STP1717545Naples Bay Channel Daybeacon 21STRUCT DEST11430177-23 STP2220420Mangrove Point Light 1DAYMK MISSING11427408-22 STP4021440Venice Inlet Daybeacon 2AMISSING/TRUB11425043-22 STP0521440Venice Inlet Daybeacon 2ASTRUCT DEST/TRUB11425465-21 STP4022105Manatee River Daybeacon 31STRUCT DEST/TRUB11416368-22 STP40		-	S	STRUCT DEST/TRUB	11430	499-22 STP	42/22
17510Gordon Pass Channel Daybeacon 10STRUCT DEST11430176-23 STP2017535Naples Bay Channel Daybeacon 19STRUCT DEST11430151-23 STP1717545Naples Bay Channel Daybeacon 21STRUCT DEST11430177-23 STP2220420Mangrove Point Light 1DAYMK MISSING11427408-22 STP4021440Venice Inlet Daybeacon 2AMISSING/TRUB11425043-22 STP0521440Venice Inlet Daybeacon 2ASTRUCT DEST/TRUB11425465-21 STP4722105Manatee River Daybeacon 31STRUCT DEST/TRUB11416368-22 STP40	17420.5	Big Marco Pass-Gordon Pa	S	STRUCT DEST/TRUB	11430	316-22 STP	36/22
17545Naples Bay Channel Daybeacon 21STRUCT DEST11430177-23 STP220420Mangrove Point Light 1DAYMK MISSING11427408-22 STP4021440Venice Inlet Daybeacon 2AMISSING/TRUB11425043-22 STP0521440Venice Inlet Daybeacon 2ASTRUCT DEST/TRUB11425465-21 STP4722105Manatee River Daybeacon 31STRUCT DEST/TRUB11416368-22 STP40	17510	Gordon Pass Channel Dayl	eacon 10	STRUCT DEST	11430	176-23 STP	20/23
20420Mangrove Point Light 1DAYMK MISSING11427408-22 STP4021440Venice Inlet Daybeacon 2AMISSING/TRUB11425043-22 STP0521440Venice Inlet Daybeacon 2ASTRUCT DEST/TRUB11425465-21 STP4722105Manatee River Daybeacon 31STRUCT DEST/TRUB11416368-22 STP47				STRUCT DEST	11430	151-23 STP	17/23
21440Venice Inlet Daybeacon 2AMISSING/TRUB11425043-22 STP0521440Venice Inlet Daybeacon 2ASTRUCT DEST/TRUB11425465-21 STP4722105Manatee River Daybeacon 31STRUCT DEST/TRUB11416368-22 STP40	17545	Naples Bay Channel Da	beacon 21	STRUCT DEST	11430	177-23 STP	21/23
21440Venice Inlet Daybeacon 2ASTRUCT DEST/TRUB11425465-21 STP4722105Manatee River Daybeacon 31STRUCT DEST/TRUB11416368-22 STP40	20420	Mangrove Point Light 1		DAYMK MISSING	11427	408-22 STP	40/22
22105Manatee River Daybeacon 31STRUCT DEST/TRUB11416368-22 STP40	21440	Venice Inlet Daybeacon 24		MISSING/TRUB	11425	043-22 STP	05/22
	21440	Venice Inlet Daybeacon 24		STRUCT DEST/TRUB	11425	465-21 STP	47/21
	22105	Manatee River Daybeacon	31	STRUCT DEST/TRUB	11416	368-22 STP	40/22
22140 Terra Ceia Bay Light TC STRUCT DEST/TRLB 11416 167-23 STP 19	22140	Terra Ceia Bay Light TC		STRUCT DEST/TRLB	11416	167-23 STP	19/23
		Tampa Bay Lighted Buoy		RAC INOP	11415	577-22 STP	48/22
22280Egmont Channel Range Front LightLT EXT11411071-23 STP10	22280	Egmont Channel Range Fr	nt Light	LT EXT	11411	071-23 STP	10/23
22365 Mullet Key Channel Lighted Buoy LT EXT 11415 192-23 STP 2 21			ted Buoy	LT EXT	11415	192-23 STP	21/23
	22585	Tampa Bay Cut C Channel	Outbound	DAYMK MISSING	11415	275-22 STP	31/22

22620	Lillahananah Dinan Dauharanan 4		11410	474 24 675	40/21
23630	Hillsborough River Daybeacon 4	STRUCT DEST/HAZ NAV/TRLB	11416	474-21 STP	48/21
23635 23665	Hillsborough River Daybeacon 6	STRUCT DEST/HAZ NAV/TRLB	11416	186-22 STP 198-23 STP	20/22
23005	Tampa Bay Cut G Channel Range Front Light		11410	198-23 51P	21/23
23975	South Gandy Channel Daybeacon 4	STRUCT DEST/TRUB	11415	589-22 STP	50/22
25480	Pass-A-Grille Channel Light 7	STRUCT DEST/TRLB	11411	120-23 STP	15/23
25690	Clearwater Pass Channel Light 4	STRUCT DEST/TRLB	11411	603-22 STP	51/22
26185	Anclote River Daybeacon 10	STRUCT DEST/HAZ NAV/TRLB	11411	111-23 STP	15/23
26260	Anclote River Daybeacon 28	STRUCT DEST/HAZ NAV	11411	191-23 STP	21/23
26265	Anclote River Light 29	STRUCT DEST/HAZ NAV/TRLB	11411	197-23 STP	21/23
26305	Anclote River Daybeacon 38	STRUCT DEST/TRUB	11411	596-22 STP	46/22
26540	Pithlachascotee River Light 7	STRUCT DEST/TRLB	11411	337-22 STP	37/22
28455	Homosassa River Daybeacon 33	STRUCT DEST/TRUB		003-22 STP	01/22
28460	Homosassa River Daybeacon 34	STRUCT DEST/TRUB		102-22 STP	12/22
28595	Homosassa River Daybeacon 62	STRUCT DEST/TRUB		421-20 STP	24/20
28910	Crystal River Entrance Daybeacon 25	STRUCT DEST/TRUB		074-22 STP	10/22
29555	Withlacoochee River Entrance Light 32	STRUCT DEST/HAZ NAV/TRLB		590-22 STP	50/22
29845	Cedar Keys Main Channel Daybeacon 28	STRUCT DEST/HAZ NAV/TRLB	11400	155-23 STP	18/23
30365	Horseshoe Beach Approach Daybeacon 4	STRUCT DEST/HAZ NAV/TRLB		078-22 BNM	10/22
30410	Horseshoe Beach Channel Daybeacon 14	STRUCT DEST/HAZ NAV/TRLB		514-21 STP	51/21
30580.6	Steinhatchee River Daybeacon 46	STRUCT DEST		078-23 STP	23/22
30760	Bahia De San Juan Lighted Buoy 2	OFF STA	25670	015-22 SJN	13/22
31170	Las Croabas Daybeacon 2	STRUCT DEST/HAZ NAV/TRUB	25667	053-18 SJN	48/17
31380	Bajos Chinchorro Del Sur Light	STRUCT DEST	25664		40/17
31525	Cayo Lobito Light	STRUCT DEST	25650		40/17
31600	Canal Del Este Buoy 2	OFF STA	25654	008-23 SJN	52/22
31860	Bahia De Jobos Buoy 2	OFF STA	25677	013-23 SJN	11/23
31925	Isla Caja De Muertos Light	LT EXT	25683	012-21 SJN	18/21
32295	Isla De Mona Light	LT EXT/STRUCT DMGD	25671	030-21 SJN	34/21
32565	Buck Island Light (St Thomas)	REDUCED INT	25649	322-17 SJN	42/17
32700	Two Brothers Light	LT EXT	25641	018-23 SJN	21/23
32885	Christiansted Harbor Channel Lighted Buoy 4	LT EXT		016-23 SJN	14/23
33400	St Nicolas Point Channel Light 4	STRUCT DEST/HAZ NAV/TRLB	26230		30/22
33415	St Nicolas Point Channel Light 7	STRUCT DEST/TRLB	26230		01/16
33605	Little River-Winyah Bay Daybeacon 2	STRUCT DEST/TRUB	11534	215-21 CHA	42/21
33620	Little River-Winyah Bay Light 7	STRUCT DEST/TRLB	11534	089-21 CHA	18/21
33635	Little River-Winyah Bay Light 11	STRUCT DMGD	11534	070-23 CHA	13/23
33647	Little River-Winyah Bay Obstuction Daybeacon B	STRUCT DEST/TRUB	11534	069-22 CHA	10/22
33690	Little River-Winyah Bay Daybeacon 19	STRUCT DEST/TRUB	11534	300-21 CHA	51/21
33735	Little River-Winyah Bay Daybeacon 25	STRUCT DEST/TRUB	11534	177-22 CHA	22/22
33875	Little River-Winyah Bay Light 47	STRUCT DEST/TRLB	11534	185-21 CHA	37/21
33930	Little River-Winyah Bay Light 63	STRUCT DEST	11534	202-21 CHA	40/21
34085	Winyah Bay Channel Light 33	STRUCT DEST/TRLB	11532	114-23 CHA	21/23
34250	Winyah Bay-Charleston Harbor Daybeacon 39	HAZ NAV/STRUCT DMGD	11518	241-21 CHA	45/21
34335	Winyah Bay-Charleston Harbor Daybeacon 67	STRUCT DEST/TRUB	11518	306-21 CHA	52/21
34395	Winyah Bay-Charleston Harbor Light 86	STRUCT DEST/TRLB	11518	221-21 CHA	42/21

34430	Winyah Bay-Charleston Harbor	STRUCT DEST/TRUB	11518		50/22
	Daybeacon 97				
34460	Winyah Bay-Charleston Harbor Daybeacon 104	STRUCT DEST/TRUB	11518	107-22 CHA	16/22
34480	Winyah Bay-Charleston Harbor Daybeacon 109	STRUCT DEST/TRUB	11518	001-21 CHA	01/21
34485	Winyah Bay-Charleston Harbor	STRUCT DEST/TRUB	11518	172-21 CHA	35/21
34510	Daybeacon 110 Winyah Bay-Charleston Harbor	STRUCT DEST/TRUB	11518		16/23
34510.5	Daybeacon 117 Winyah Bay-Charleston Harbor	STRUCT DEST/HAZ NAV/TRUB	11518	086-23 CHA	16/23
34515	Daybeacon 117A Winyah Bay-Charleston Harbor Light	STRUCT DEST/TRLB	11518	065-22 CHA	09/22
34640	118 Stono River Daybeacon 20	STRUCT DEST/TRUB	11518	092-23 CHA	17/23
34815	Stono River Light 63	STRUCT DEST/TRLB	11518	016-23 CHA	04/23
34873	Wadmalaw River Daybeacon 82A	STRUCT DEST/TRUB	11518	284-22 CHA	42/22
34905	Wadmalaw River Light 92	STRUCT DEST/TRLB	11518	202-22 CHA	27/22
34920	Wadmalaw River Daybeacon 96	STRUCT DEST/TRUB	11518	147-20 CHA	, 26/20
34947	Dawho River Daybeacon 109	STRUCT DEST/TRUB	11518	312-22 CHA	47/22
34950	Dawho River Daybeacon 111	STRUCT DEST/TRUB	11518	313-22 CHA	48/22
35055	Watts Cut Light 143	STRUCT DEST/TRLB	11518	108-23 CHA	19/23
35110	South Edisto River Range C Front Light	REDUCED INT	11518	293-22 CHA	44/22
35140.5	Fenwick Cut Daybeacon 162A	STRUCT DEST/TRUB	11518	255 22 CHA	40/22
35195	Ashepoo-Coosaw Cutoff Light 177	STRUCT DEST/TRLB	11518	064-23 CHA	12/23
35205.2	Ashepoo-Coosaw Cutoff Daybeacon	STRUCT DEST/TRUB	11518	234-22 CHA	36/22
	185				
35315	Brickyard Creek Range Front Light A	REDUCED INT/TRLT	11518	102-22 CHA	14/22
35470	Beaufort River Light 241	STRUCT DEST/TRLB	11516	087-23 CHA	16/23
35475	Beaufort River Daybeacon 241A	STRUCT DEST/TRUB	11516	328-22 CHA	49/22
35490	Beaufort River Lighted Buoy 41	OFF STA	11516	364-22 CHA	50/22
35520	Beaufort River Buoy 39	BUOY DMGD	11507	113-19 CHA	26/19
35575	Beaufort River Lighted Buoy 27		11507	109-23 CHA	20/23
35650	Skull Creek Daybeacon 9	STRUCT DEST/TRUB	11507	071-23 CHA	14/23
35670	Skull Creek Daybeacon 13	STRUCT DEST/TRUB	11507	212-22 CHA	31/22
35800	Calibogue Sound Light 32		11507		46/22
35825	Ramshorn Creek Light 39	STRUCT DEST/TRLB	11507	206-22 CHA	29/22
35845	Walls Cut Daybeacon 43	STRUCT DEST/TRUB	11507	231-21 CHA	43/21
35875	Elba Island Cut Jetty Light	STRUCT DMGD/TRLB	11507	044-22 CHA	06/22
36160	Skidaway Narrows Light 71	STRUCT DEST/TRLB	11507	052-22 CHA	07/22
36260	Vernon River Light Wreck 86	REDUCED INT	11507	012-23 CHA	03/23
36385	Florida Passage Daybeacon 102	STRUCT DEST/TRUB	11507	104-22 CHA	15/22
36520	North Newport River Daybeacon 122	STRUCT DEST/TRUB	11507	275-22 CHA	41/22
36525.5	North Newport River Daybeacon 124A	STRUCT DEST/TRUB		045-23 CHA	08/23
36535	Johnson Creek Daybeacon 126	STRUCT DEST/TRUB	11507	089-23 CHA	17/23
36540	Johnson Creek Daybeacon 127	STRUCT DEST/TRUB	11507	296-21 CHA	51/21
36560	Johnson Creek Daybeacon 131A	STRUCT DEST/TRUB	11507	094-22 CHA	13/22
36615	South Newport River Daybeacon 133	STRUCT DEST/TRUB	11507	298-21 CHA	51/21
36700	Creighton Narrows Daybeacon 156	STRUCT DEST/TRUB	11507	022-23 CHA	05/23
36720	Old Teakettle Creek Daybeacon 158	STRUCT DEST/TRUB	11507	016-22 CHA	03/22
36815	Doboy Island Daybeacon 181	STRUCT DEST/TRUB	11507	015-22 CHA	03/22
36835	Rockdedundy River Light 185	STRUCT DEST/TRLB	11507		20/23
36850	Rockdedundy River Daybeacon 188	STRUCT DEST/TRUB	11507	097-22 CHA	13/22
36865	Little Mud River Light 190	STRUCT DEST/TRLB	11507	180-22 CHA	23/22
	-				

36880	Little Mud River Light 196	STRUCT DEST/TRLB	11507	017-22 CHA	03/22
36887	Altamaha Sound Daybeacon 197	DAYMK MISSING/TRUB	11507	089-22 CHA	13/22
36905	Altamaha Sound Light 201	STRUCT DEST/TRLB	11507	030-22 CHA	05/22
36910	Altamaha Sound Light 202	STRUCT DEST/TRLB	11507	090-22 CHA	13/22
36930	Altamaha Sound Light 209	STRUCT DEST/TRLB	11507	131-19 CHA	30/19
36935	Altamaha Sound Range Front Light C	STRUCT DEST	11507	158-21 CHA	33/21
36967	Buttermilk Sound Daybeacon 217	STRUCT DEST/TRUB	11507	061-23	11/23
37095	Mackay River Cutoff Light 231	STRUCT DEST/TRLB	11507	295-22 CHA	44/22
37160	Mackay River Light 239	STRUCT DEST/HAZ NAV/TRLB	11506	014-22 CHA	03/22
37170	Mackay River Light 241	STRUCT DEST/TRLB	11506	103-23 CHA	19/23
37249	Brunswick Point Cut Range Front Light	REDUCED INT	11489	071-22 CHA	09/22
37370	2 Jekyll Creek Light 29	STRUCT DEST/TRLB	11489	022-20 CHA	07/20
37380	St Andrew Sound Lighted Buoy 30	OFF STA	11489	338-22 CHA	50/22
37385	St Andrew Sound Lighted Buoy 32	OFF STA	11489	339-22 CHA	50/22
37415	Cumberland River Light 39	STRUCT DEST/TRLB	11489	186-22 JAX	40/22
37610	Cumberland River Light 60	STRUCT DEST/TRLB	11489	002-23 CHA	02/23
37623	Cumberland River Daybeacon 63	STRUCT DEST/TRUB	11489	002 25 CHA	19/21
37645	Cumberland Sound Range F Front Light	LT EXT	11489	150-21 JAX	18/21
37670	Cumberland Sound Daybeacon 72	STRUCT DEST/TRUB	11503	246-21 JAX	46/21
37725	Kings Bay Light 44	STRUCT DEST/TRLB	11503	198-20 JAX	40/20
37793	Cumberland Sound Shoal Light H	MISSING/TRUB	11503	066-19 JAX	36/20
37793	Cumberland Sound Shoal Light H	STRUCT DEST/TRUB	11503	066-19 JAX	15/19
37798	Cumberland Sound Shoal Light G	STRUCT DEST	11503	206-22 JAX	43/22
37808	Cumberland Sound Shoal Light D	STRUCT DEST	11503	200 22 JAX 202-17 JAX	29/17
37815	Cumberland Sound Range B Front Light	LT EXT	11503	202 17 JAX 205-22 JAX	43/22
37843	Cumberland Sound Shoal Light A	STRUCT DEST	11503	203 22 J/X 221-19 JAX	40/19
37986.5	Fernandina Beach Daybeacon 1B	STRUCT DEST/TRUB	11503	043-22 JAX	14/22
38220	Gunnison Cut Daybeacon 59	STRUCT DEST/HAZ NAV	11489	121-22 JAX	31/22
38275	Fort George River Daybeacon 2	STRUCT DEST	11489	207-27 JAX	31/21
38300	Sisters Creek Light 74	OFF STA/TRLB	11489	073-23 JAX	16/23
38300	Sisters Creek Light 74	STRUCT DEST/TRLB	11489	075-23 JAX 020-23 JAX	05/23
38320	Sisters Creek Daybeacon 80	STRUCT DEST/TRUB	11491	020-23 JAX 077-23 JAX	16/23
38340	Sisters Creek Light 86	STRUCT DEST/TRLB	11489	056-23 JAX	13/23
38360	Pablo Creek Light 5	STRUCT DEST/TRLB	11491	047-22 JAX	17/22
38365	Pablo Creek Light 6	STRUCT DEST/TRLB	11491	213-21 JAX	35/21
38420	Pablo Creek Daybeacon 12	MISSING/TRUB	11489	059-23 JAX	13/23
38420	Pablo Creek Daybeacon 12	STRUCT DEST/TRUB	11489	010-23 JAX	03/23
38560	Pablo Creek Daybeacon 34	OFF STA/TRUB	11489	071-23 JAX	15/23
38560	Pablo Creek Daybeacon 34	STRUCT DEST/TRUB	11489		
38575	Pablo Creek Daybeacon 37	STRUCT DEST/TRUB	11489	213-22 JAX	45/22
	,	·		055-22 JAX	18/22 45/22
38670 38790	Tolomato River Daybeacon 14	STRUCT DEST/TRUB LT EXT/TRLB	11489 11485	215-22 JAX	45/22 12/22
	Tolomato River Light 44			037-22 JAX	12/22 34/22
38800	Tolomato River Light 45	STRUCT DEST/TRLB	11485	134-22 JAX	34/22
39035	Matanzas River Light 1	STRUCT DEST/TRLB	11485	075-20 JAX	12/20
39060.1	Matanzas River Daybeacon 6A	STRUCT DEST/TRUB	11485	048-23 JAX	11/23
39065 20075	Matanzas River Daybeacon 10A	STRUCT DEST/TRUB	11485	085-23 JAX	19/23
39075	Matanzas River Daybeacon 12	STRUCT DEST/HAZ NAV/TRLB	11485	035-22 JAX	10/22
39110	San Sebastian River Daybeacon 4	Daymk Missing	11485	012-23 JAX	03/23

39115	San Sebastian River Daybeacon 5	STRUCT DEST/TRUB	11485	114-22 JAX	30/22
39120	San Sebastian River Daybeacon 6	STRUCT DEST/TRUB	11485	115-22 JAX	30/22
39220	Matanzas River Daybeacon 15	STRUCT DEST/TRUB	11485	052-23 JAX	12/23
39355	Matanzas River Daybeacon 47A	STRUCT DEST/TRUB	11485	082-23 JAX	18/23
39470	Matanzas River Daybeacon 66	STRUCT DEST/TRUB	11485	288-21 JAX	01/22
39565	Matanzas River Light 86	OFF STA/TRLB	11485	222-22 JAX	46/22
39565	Matanzas River Light 86	STRUCT DEST/TRLB	11485	028-22 JAX	09/22
39605	Matanzas River Light 90	STRUCT DEST	11485	030-23 JAX	09/23
39665	Matanzas River Daybeacon 108	STRUCT DEST/TRUB	11485	052-22 JAX	17/22
39685	Silver Lake Daybeacon 5	STRUCT DEST/TRUB	11485	261-21 JAX	49/21
39770	Smith Creek Daybeacon 17	STRUCT DEST/TRUB	11485	049-22 JAX	16/22
39905	Halifax River Daybeacon 18	STRUCT DEST/TRUB	11485	277-21 JAX	50/21
39955	Halifax River Daybeacon 20	STRUCT DEST/TRUB	11485	002-23 JAX	01/23
39995	Halifax River Daybeacon 29	STRUCT DEST/TRUB	11485	098-22 JAX	24/22
40000	Halifax River Daybeacon 30	STRUCT DEST/TRUB	11485	058-23 JAX	13/23
40010	Halifax River Daybeacon 33	STRUCT DEST/TRUB	11485	124-22 JAX	32/22
40125	Halifax River Daybeacon 39A	STRUCT DEST/TRUB	11485	250-21 JAX	47/21
40215	Halifax River Daybeacon 48	STRUCT DEST/TRUB	11485	287-21 JAX	52/21
40220	Halifax River Daybeacon 50	STRUCT DEST/TRUB	11485	078-23 JAX	17/23
40445	Halifax River Light 62	STRUCT DEST/TRLB	11485	214-22 JAX	45/22
40470	Halifax River Daybeacon 68	STRUCT DEST/TRUB	11485	079-23 JAX	17/23
40475	Halifax River Daybeacon 69	STRUCT DEST/TRUB	11485	029-20 JAX	16/22
40530	Ponce De Leon Cut Daybeacon 6	STRUCT DEST/TRUB	11485	042-22 JAX	14/22
40535	Ponce De Leon Cut Daybeacon 7	STRUCT DEST/TRUB	11485	241-22 JAX	50/22
40540	Ponce De Leon Cut Daybeacon 8	STRUCT DEST/TRUB	11485	290-21 JAX	01/22
40605	Ponce De Leon Cut Daybeacon 16	STRUCT DEST/TRUB	11485	250-22 JAX	52/22
40608	Ponce De Leon Cut Light 17	STRUCT DEST/TRLB	11485	143-22 JAX	36/22
40610	Ponce De Leon Cut Daybeacon 18	STRUCT DEST/TRUB	11485	109-22 JAX	28/22
40645	New Smyrna Beach Daybeacon 28	STRUCT DEST/TRUB	11485	073-22 JAX	20/22
40705	Sheephead Cut Daybeacon 7	STRUCT DEST/TRUB	11485	264-21 JAX	49/21
40730	New Smyrna Beach Daybeacon 37	STRUCT DEST/TRUB	11485	066-23 JAX	14/23
40800	New Smyrna Beach Daybeacon 50	STRUCT DEST/TRUB	11485		41/22
40890	New Smyrna Beach Daybeacon 73	STRUCT DEST/TRUB	11485	120-22 JAX	31/22
41045	Mosquito Lagoon Daybeacon 35	STRUCT DEST/TRUB	11485		41/22
41190	Indian River (North Section)	STRUCT DEST/TRUB	11485	224-22 JAX	46/22
41210	Daybeacon 23 Titusville Yacht Basin Daybeacon 1	STRUCT DEST/TRUB	11485	154-22 JAX	39/22
41220	Titusville Yacht Basin Daybeacon 3	STRUCT DEST/HAZ NAV	11485	089-23 JAX	20/23
41415	Indian River (North Section)	STRUCT DEST/TRUB	11485	225-22 JAX	46/22
42185	Daybeacon 44 Indian River (North Section)	STRUCT DEST	11485	091-23 JAX	21/23
42490	Daybeacon 81 Banana River Daybeacon 7A	STRUCT DEST/TRUB	11485	044-23 JAX	10/23
44380	Indian River (South Section)	STRUCT DEST		065-23 MIA	21/23
	Daybeacon 143			505 25 MIA	
45365	Indian River (South Section) Daybeacon 207	STRUCT DEST	11472		21/23
46145	Hobe Sound Daybeacon 40	STRUCT DEST/TRUB	11472	038-23 MIA	11/23
46945	Lake Worth South Light 29	STRUCT DEST/TRLB	11467	039-23 MIA	11/23
47085	Lake Worth South Light 49	STRUCT DEST/TRLB	11467	144-22 MIA	41/22
48065	Miami Beach Channel Daybeacon 26	STRUCT DMGD/TRLB	11467	188-22 MIA	47/22
48070	Miami Beach Channel Daybeacon 28	STRUCT DEST/HAZ NAV/TRLB	11467	047-23 MIA	13/23

48145	Flagler Monument Daybeacon 2	MISSING/TRUB	11468	036-23 MIA	10/23
48145	Flagler Monument Daybeacon 2	STRUCT DEST/TRUB	11468	111-22 MIA	26/22
48485	Biscayne Bay Light 55	STRUCT DEST/TRLB	11468	034-23 MAI	10/23
48580	Biscayne Bay Daybeacon 65	STRUCT DEST/HAZ NAV/TRLB	11468	020-23 MIA	08/23
49075	Key Biscayne Yacht Club Channel Light	STRUCT DEST/HAZ NAV/TREB	11467	121-22 MIA	31/22
49075		STRUCT DEST/TAZ NAV/TRED	11407	121-22 MIA	51/22
49280	Southwest Shoals Daybeacon	STRUCT DEST/TRUB		139-22 MIA	40/22
49720	Featherbed Bank Light 6	DAYMK MISSING		009-23 MIA	05/23
50220	Barnes Point Daybeacon 23	STRUCT DEST/HAZ NAV/TRLB		001-23 KWT	13/23
50415	Tarpon Basin Light 50	REDUCED INT		056-22 KWT	35/22
50835	St Lucie River Light 23A	STRUCT DEST/HAZ NAV/TRLB	11428	021-23 MIA	08/23
51000	St Lucie River (South Fork) Daybeacon	STRUCT DEST/TRUB	11428		24/22
51010	24 St Lucie River (South Fork) Daybeacon	STRUCT DEST	11428	056-23 MIA	17/23
51010	25A	STRUCT DEST	11 120	050 25 MIA	17/25
51140	St Lucie Canal Daybeacon 40A	STRUCT DEST/TRUB	11428	204-22 MIA	51/22
51350	Clewiston Channel (Rt 1B) Daybeacon 14	STRUCT DEST	11428	033-23 MIA	10/23
51890	Taylor Creek Bar Light 1	DAYMK MISSING	11428		41/22
51915	Taylor Creek Daybeacon 6	STRUCT DEST/TRUB	11428	039-22 MIA	09/22
55580	Pine Island Sound Light 32	STRUCT DEST/TRLB	11427	163-23 STP	19/23
55885	Pine Island Sound Daybeacon 42	STRUCT DEST/HAZ NAV	11427	148-23 STP	17/23
55895.5	Pine Island Sound Daybeacon 45	STRUCT DEST/TRUB	11427	169-23 STP	20/23
56005	Pine Island Sound Light 54	STRUCT DEST/TRLB	11427	152-23 STP	17/23
56615	Gasparilla Sound Channel Daybeacon 12	STRUCT DEST/TRUB	11425	060-23 STP	08/23
57050	Gasparilla Sound Channel Light 26	STRUCT DEST/HAZ NAV/TRLB	11425	383-22 STP	40/22
57160	Lemon Bay Channel Daybeacon 7	STRUCT DEST/TRUB	11425	110-23 STP	15/23
57365	Lemon Bay Channel Daybeacon 25	STRUCT DEST/TRUB	11425	165-23 STP	19/23
58315	Venice Inlet-Siesta Key Daybeacon 62	STRUCT DEST/TRUB	11425	065-23 STP	08/23
58430	Venice Inlet-Siesta Key Daybeacon 80	STRUCT DEST/HAZ NAV/TRLB	11425	095-23 STP	14/23
61850	St Joseph Sound Daybeacon 1	STRUCT DEST	11415	194-23 STP	21/23

DISCREPANCIES (FEDERAL AIDS) CORRECTED

LLNR	Aid Name	Status	Chart No.	BNM Ref.	LNM St	LNM End
1735	Little River Inlet Buoy 14	RESET ON STATION	11534		21/23	21/23
2385	Fort Sumter Range Front Light	RELIGHTED	11524		21/23	21/23
5870	Sapelo Sound Daybeacon 11	RESET ON STATION	11507	reset TRUB	18/22	21/23
6615	St Marys South Jetty Buoy B	RESET ON STATION	11503		42/22	21/23
6625	St Marys South Jetty Buoy D	WATCHING PROPERLY	11503		43/22	21/23
9505	St Augustine Inlet Buoy 8	RESET ON STATION	11485		16/23	21/23
9595	Canaveral Harbor Approach Channel Lighted Buoy 5	WATCHING PROPERLY	11476		51/20	21/23
10940	Elliott Key Light 16	WATCHING PROPERLY		TRLB SAT	21/23	21/23
21760	Longboat Pass Buoy 3	WATCHING PROPERLY	11425		20/23	21/23
22465	Tampa Bay Cut B Channel Outbound Range Front Light	WATCHING PROPERLY	11411		21/23	21/23
22485	Tampa Bay Cut B Channel Inbound Range Rear Light	WATCHING PROPERLY	11416		21/23	21/23
22600	Tampa Bay Cut C Channel Inbound Range Front Light	WATCHING PROPERLY	11416		21/23	21/23
22605	Tampa Bay Cut C Channel Inbound Range Rear Light	RELIGHTED	11416		21/23	21/23
22700	Tampa Bay Cut D Channel Inbound Range Front Light	WATCHING PROPERLY	11416		21/23	21/23

23710	Tampa Bay Cut J Channel Inbound Range Front Light	WATCHING PROPERLY	11416	21/23	21/23
23715	Tampa Bay Cut J Channel Inbound	RELIGHTED	11416	21/23	21/23
23765	Range Rear Light Tampa Bay Cut J-2 Channel Outbound	RELIGHTED	11416	21/23	21/23
23770	Range Front Light Tampa Bay Cut J-2 Channel Outbound	RELIGHTED	11416	21/23	21/23
32895	Range Rear Light Christiansted Harbor Channel Light 7	REBUILT/RECOVERED		41/17	21/23
32910	Christiansted Harbor Channel Light 9	REBUILT/RECOVERED		41/17	21/23
32920	Christiansted Harbor Channel Light 11	REBUILT/RECOVERED		41/17	21/23
32930	Christiansted Harbor Channel Light 13	REBUILT/RECOVERED		34/21	21/23
33055	Coakley Bay Light 1	REBUILT/RECOVERED		49/17	21/23
34545	Winyah Bay-Charleston Harbor Buoy	WATCHING PROPERLY	11524	21/23	21/23
37095	126 Mackay River Cutoff Light 231	RESET ON STATION	11507 reset TRLB	21/23	21/23
41930	Banana River North Daybeacon 36	WATCHING PROPERLY	11484	10/23	21/23
41975	Banana River North Daybeacon 46	WATCHING PROPERLY	11484	10/23	21/23
42005	Banana River North Daybeacon 53	WATCHING PROPERLY	11484	10/23	21/23
42025	Banana River North Daybeacon 57	WATCHING PROPERLY	11484	10/23	21/23
42035	Banana River North Daybeacon 59	WATCHING PROPERLY	11484	10/23	21/23
43380	Indian River (South Section) Davbeacon 23	REBUILT/RECOVERED	11472	01/23	21/23
43550	Indian River (South Section) Daybeacon 59	REBUILT/RECOVERED	11472	13/23	21/23
43765	Indian River (South Section) Daybeacon 77	REBUILT/RECOVERED	11472	19/23	21/23
43915	Indian River (South Section) Daybeacon 111	REBUILT/RECOVERED	11472	03/23	21/23
43915	Indian River (South Section) Daybeacon 111	WATCHING PROPERLY	11472	13/23	21/23
44135	Indian River (South Section) Daybeacon 128	REBUILT/RECOVERED	11472	40/22	21/23
44150	Indian River (South Section) Daybeacon 132	REBUILT/RECOVERED	11472	01/23	21/23
44490	Indian River (South Section) Daybeacon 151	REBUILT/RECOVERED	11472	39/22	21/23
44505	Indian River (South Section) Daybeacon 154	REBUILT/RECOVERED	11472	04/23	21/23
45295	Indian River (South Section) Light 197	WATCHING PROPERLY	11472	18/23	21/23
45320	Indian River (South Section) Light 202	REBUILT/RECOVERED	11472	18/23	21/23
46385	Lake Worth Creek Daybeacon 10	REBUILT/RECOVERED	11472	12/23	21/23
46720	Lake Worth South Daybeacon 2	REBUILT/RECOVERED	11472	08/23	21/23
46845	Lake Worth South Daybeacon 10	REBUILT/RECOVERED	11472	07/23	21/23
47595	Hollywood Beach Daybeacon 39	REBUILT/RECOVERED	11467	40/22	21/23
47700	Dumfoundling Bay Daybeacon 50	REBUILT/RECOVERED	11467	04/23	21/23
47720	Dumfoundling Bay Daybeacon 53	REBUILT/RECOVERED	11467	17/23	21/23
47725	Dumfoundling Bay Daybeacon 54	REBUILT/RECOVERED	11467	10/23	21/23
48200	Biscayne Bay Daybeacon 24	REBUILT/RECOVERED	11467	09/23	21/23
48335	Biscayne Bay Daybeacon 34	REBUILT/RECOVERED	11467	16/23	21/23
55985	Pine Island Sound Daybeacon 50	WATCHING PROPERLY	11427	21/23	21/23
60475	Tampa Bay Cut B Channel Outbound Range Front Light	WATCHING PROPERLY	11411	21/23	21/23
60495	Tampa Bay Cut B Channel Inbound Range Rear Light		11416	21/23	21/23
61405	Sand Key Daybeacon 10	WATCHING PROPERLY	11411	21/23	21/23
61460	Sand Key Light 24	WATCHING PROPERLY	11411	21/23	21/23

DISCREPANCIES (PRIVATE AIDS)

LLNR	Aid Name	Status	Chart No.	BNM Ref.	LNM St	LNM End
190	Charleston Inshore Reef Buoy	SINKING/BUOY DMGD	11528	153-20 CHA	27/20	
230	Charleston Sixty Foot Reef Buoy	OFF STA	11521	087-19 CHA	20/19	
235	Folly Beach Fishing Pier Obstruction Light	LT EXT	11521	032-19 CHA	07/19	
260	North Edisto Reef Lighted Buoy	MISSING		050-18 CHA	10/18	
270	Edisto Sixty Foot Reef Buoy	OFF STA	11480	277-20 CHA	52/20	
305	General Gordon Wreck Fish Haven Buoy	OFF STA	11513	277-20 CHA	52/20	
335	Whitewater Reef Buoy	OFF STA	11505	277-20 CHA	52/20	
370	Tybee Creek Fishing Pier Light	LT EXT	11512		18/19	
655	Sebastian Inlet North Jetty Light	LT EXT	11476	113-22 MIA	27/22	
735	Jupiter Inlet Jetty Light 2	LT EXT	11472	107-22 MIA	25/22	
900	Key Biscayne FAD Northwest Buoy	MISSING	11466	168-18 MIA	26/18	
905	Key Biscayne FAD Northeast Buoy	MISSING	11466	169-18 MIA	26/18	
910	Key Biscayne FAD Southwest Buoy	MISSING	11466	170-18 MIA	26/18	
915	Key Biscayne FAD Southeast Buoy	MISSING	11466	171-18 MIA	26/18	
915.1	Neptune Memorial Reef Buoy AA	STRUCT DEST	11467	172-18 MIA	26/18	
915.2	Neptune Memorial Reef Buoy BB	STRUCT DEST	11467	173-18 MIA	26/18	
915.3	Neptune Memorial Reef Buoy CC	STRUCT DEST	11467	174-18 MIA	26/18	
915.4	Neptune Memorial Reef Buoy DD	STRUCT DEST	11467	175-18 MIA	26/18	
947.4	Carysfort Reef Buoy C	MISSING	11442	297-17 MIA	42/17	
948.2	The Elbow Buoy B	MISSING		298-17 MIA	42/17	
948.4	The Elbow Buoy C	MISSING		299-17 MIA	42/17	
948.6	The Elbow Buoy D	MISSING		300-17 MIA	42/17	
953	Dry Rocks Buoy A	MISSING	11442	301-17 MIA	42/17	
954.6	Grecian Rocks Buoy D	MISSING	11442	302-17 MIA	42/17	
1002.2	Sombrero Key Buoy B	MSLD SIG	11442	045-21 KWT	32/21	
1003.4	Newfound Harbor Key Buoy C	MISSING	11442	047-21 KWT	32/21	
1003.6	Newfound Harbor Key Buoy D	MISSING	11442	048-21 KWT	32/21	
1007.4	Looe Key Buoy C	MISSING	11442	34-21 KWT	24/21	
1007.8	Looe Key Telemetering Lighted Buoy LR	MISSING	11442	35-21 KWT	24/21	
1024.2	Western Sambo Buoy B	MISSING	11442	036-21 KWT	24/21	
1054.2	Sand Key Buoy B	MISSING	11441	037-21 KWT	24/21	
1279	Redfish Pass Daybeacon 17	STRUCT DEST	11426	175-23 STP	20/23	
1305.2	Gasparilla Island South Obstruction Light	LT EXT	11425	111-17 MIA	19/17	
1305.4	Gaparilla Island West Obstruction Light	LT EXT	11425	112-17 MIA	19/17	
1305.6	Gasparilla Island North Obstruction	LT EXT	11425	113-17 MIA	19/17	
2905.5	Mark Clark I-526 Bridge Racon	RAC INOP	11524	153-19 CHA	33/19	
3015	Cooper River Ammunition Pier Light	LT EXT		236-22 CHA	37/22	
3245 2299 F	Cooper River Mon Sta Obstruction Light E			263-13 CHA	40/13	
3288.5	Upper Cooper River Daybeacon 22	DAYMK DMGD	11510	178-22 CHA	22/22	
4070	Hunting Island Pier Light	STRUCT DEST/LT EXT	11513	277-20 CHA	52/20	
4170	Mackay Creek Light 1	LT IMCH/STRUCT DMGD	11516	277-20 CHA	52/20	
4355	Baynard Cove Creek Daybeacon 2	STRUCT DEST	11516	316-22 CHA	49/22	
4370	Haig Point Light	LT IMCH	11507	277-20 CHA	52/20	
4420	Wexford Harbour Daybeacon 3	MSLD SIG	11516	277-20 CHA	52/20	
4425	Wexford Harbour Daybeacon 4	MSLD SIG	11516	277-20 CHA	52/20	
4445	Wexford Harbour Daybeacon 8	MSLD SIG	11516	277-20 CHA	52/20	

5295 Southern Nuclear Operating Co Obstruction Daybeacon B STRUCT DEST 277-20 CHA 5/200 5995.1 Southern Nuclear Operating Co Obstruction Daybeacon B STRUCT DEST 277-20 CHA 5/200 5946 Sageho Island LT LT ENT 11500 037-20 CHA 10/20 6170 Fredericka Yacht Club Obstruction Light LT ENT 11506 137-20 CHA 20/20 6375 Hermitage Island Plant Outfall STRUCT DEST 11491 195-22 JAX 42/22 7557 Maxwell Boat Ramp Channel STRUCT DEST 11491 195-22 JAX 39/22 7655 Jacksonville Shiyayards Pier 6 Light LT ENT 11491 156-22 JAX 39/22 7653 Godbys Creek Channel Buoy 1 MISSING 11492 208-17 JAX 47/17 7653 Godbys Creek Channel Buoy 1 MISSING 11492 278-17 JAX 47/17 7790 Villas Continental Club Daybeacon 2 STRUCT DEST 11492 278-17 JAX 47/17 7800 Villas Continental Club Daybeacon 5 STRUCT DEST 11492 27						
4515 Broad Creek Daybeacon 21 DAYMK IMCH 11516 105-21 CHA 22/21 4520 Palmetto Dunes Marina West Light 22 DAYMK IMCH 11516 21-22 CHA 32/20 5295 Southem Nuclear Operating Co STRUCT DEST 27-20 CHA 52/20 5396.1 Southem Nuclear Operating Co STRUCT DEST 27-20 CHA 52/20 5496 Sapelo Island IT TEXT 11507 037-20 CHA 62/20 6170 Frederick Yacht Club Obstruction Light TEXT 11506 135-17 CHA 26/17 6395 Hermitage Liadne Ohannel STRUCT DEST 1191 195-22 JAX 47/22 7557.9 Maywell Boar Bamp Channel STRUCT DEST 1191 156-22 JAX 32/18 7656 Orbega Rive Lighted Buoy 1 MISSING/HAZ NAV 11491 159-17 JAX 27/17 7755.3 Goodbys Creek Channel Buoy 4 OF STA 11492 279-17 JAX 47/17 7700 Vilas Continental Cub Daybeacon 5 STRUCT DEST 11492 278-17 JAX 47/17 <t< td=""><td></td><td>Broad Creek Daybeacon 13</td><td>STRUCT DEST</td><td>11516</td><td>277-20 CHA</td><td>52/20</td></t<>		Broad Creek Daybeacon 13	STRUCT DEST	11516	277-20 CHA	52/20
4520 Palmetto Dunes Marina West Light 22 DAYMK IMCH 11516 221-22 CHA 3/2/2 5295 Southem Nuclear Operating Co STRUCT DEST 277-20 CHA 5/2/20 5295.1 Southem Nuclear Operating Co STRUCT DEST 277-20 CHA 5/2/20 5946 Sapelo Island LT TE KT 11506 37-20 CHA 2/2/20 6170 Frederick Yacht Club Obstruction Light LT EXT 11507 37-20 CHA 2/2/20 7557 Marwell Board Pant Outfall STRUCT DEST 11491 195-22 JAX 4/2/22 7559 Ribault River Channel Lighted Buoy 1 MSSING/HAZ NAV 11491 196-22 JAX 3/2/21 7555 Jacksonville Shipyards Pier 6 Light LT EXT 11491 156-22 JAX 3/2/21 7566 Ortega River Lighted Buoy 2 MSSING 11491 156-13 JAX 2/2/18 77570 Wilss Continental Club Daybeacon 3 STRUCT DEST 11492 2/8-17 JAX 4/1/17 7805 Wilss Continental Club Daybeacon 4 STRUCT DEST 11492 2/8-17 JAX 4		Broad Creek Daybeacon 19	DAYMK IMCH	11516	105-21 CHA	
5295 Southen Nuclear Operating Co STRUCT DEST 277-20 CHA \$2/20 5295.1 Solditruction Daybescon B STRUCT DEST 277-20 CHA \$2/20 5946 Sapetion Daybescon B ITEXT 11507 037-20 CHA \$2/20 5946 Sapetio Island LT LT EXT 11506 151-71 CHA \$6/17 6170 Fredericka Yacht Club Obstruction Light IT EXT 11506 151-72 CHA \$6/17 6375 Hernitage Island Darth Cuthall STRUCT DEST 11491 195-22 JAX \$4/22 7559 Ribault River Channel Lighted Buoy 1 MISSING/HAZ NAV 11491 195-22 JAX \$3/722 7555 Jacksonville Shipards Pier 6 Light IT EXT 11491 159-13 JAX \$2/17 7765 Jacksonville Shipards Pier 6 Light IT EXT 11492 216-17 JAX \$4/717 7765 Jacksonville Shipards Pier 6 Light IT EXT 11492 278-17 JAX \$4/717 7800 Villas Continental Club Daybescon 5 STRUCT DEST 11492 278-17 JAX \$4/717 <td>4515</td> <td>Broad Creek Daybeacon 21</td> <td>DAYMK IMCH</td> <td>11516</td> <td>105-21 CHA</td> <td>22/21</td>	4515	Broad Creek Daybeacon 21	DAYMK IMCH	11516	105-21 CHA	22/21
Obstruction Daybeacon A 5720.11 5270.01 5270.01 5946 Sapelo Island LT LT EXT 11507 037-20 CHA 5270.01 6170 Fredericka Yacht Club Obstruction Light LT EXT 11506 470.02 6375 Hermitage Island Plant Outfall STRUCT DEST 11491 195-22 JAX 47/22 7559.15 Ribault River Channel STRUCT DEST 11491 195-22 JAX 47/22 7559.3 Nibault River Channel JINESING/HAZ NAV 11491 150-13 JAX 27/18 7555 Jacksonfille Shipyards Pier 6 Light LT EXT 11491 150-13 JAX 27/18 7565 Godbys Creek Channel Buy 4 OFF STA 11492 209-21 JAX 10/21 7765.3 Godbys Creek Channel Buy 4 OFF STA 11492 209-21 JAX 47/17 7800 Villas Continental Club Daybeacon 5 STRUCT DEST 11492 278-17 JAX 47/17 7800 Villas Continental Club Daybeacon 5 STRUCT DEST 11492 278-17 JAX 47/17 8050 <t< td=""><td>4520</td><td>Palmetto Dunes Marina West Light 22</td><td>DAYMK IMCH</td><td>11516</td><td>221-22 CHA</td><td>34/22</td></t<>	4520	Palmetto Dunes Marina West Light 22	DAYMK IMCH	11516	221-22 CHA	34/22
Obstruction Daybeacon B IFET 11507 037-20 CH4 10/20 6170 Fredericka Yacht Club Obstruction Light IFET 11506 135-17 CHA 26/17 6395 Hermitage Island Plant Outfall STRUCT DEST 11491 195-22 JAX 40/20 7557 Maxwell Boat Ramp Channel STRUCT DEST 11491 195-22 JAX 42/22 7559 Ribault River Channel Lighted Buoy 1 MISSING/HAZ NAV 11491 195-22 JAX 3/218 7559 Jacksonville Shipards Pie 6 Light IT EXT 11491 195-12 JAX 3/218 7656 Ortega River Lighted Buoy 2 MISSING 11492 196-12 JAX 3/217 7765 Vilas Continental Club Daybeacon 2 STRUCT DEST 11492 278-17 JAX 47/17 7805 Vilas Continental Club Daybeacon 5 STRUCT DEST 11492 278-17 JAX 47/17 7805 Vilas Continental Club Daybeacon 5 STRUCT DEST 11492 278-17 JAX 47/17 7805 Vilas Continental Club Daybeacon 5 STRUCT DEST 11492 278			STRUCT DEST		277-20 CHA	52/20
6170 Fredericka Yacht Club Obstruction Light IT EXT 11506 135-17 CHA 26/17 6395 Hermitage Island Plant Outfall STRUCT DEST 11506 135-17 CHA 26/17 7557.9 Maxwell Boat Ramp Channel STRUCT DEST 11491 195-22 JAX 42/22 7559 Ribault River Channel Lighted Buoy 1 MISSING/HAZ NAV 11491 196-23 JAX 32/12 7556 Jacksonville Shipyards Pler 6 Light IT EXT 11491 150-12 JAX 32/12 7656 Jacksonville Shipyards Pler 6 Light IT EXT 11492 290-21 JAX 10/21 7796 Villas Continental Club Daybeacon 2 STRUCT DEST 11492 278-17 JAX 47/17 7800 Villas Continental Club Daybeacon 3 STRUCT DEST 11492 278-17 JAX 47/17 7805 Villas Continental Club Daybeacon 5 STRUCT DEST 11492 278-17 JAX 47/17 7805 Villas Continental Club Daybeacon 5 STRUCT DEST 11492 278-17 JAX 47/17 7807 Villas Continental Club Daybeacon 5 <		Obstruction Daybeacon B				
6395 Hernitage Island Plant Outfall STRUCT DEST 11506 40/20 7557.9 Maxwell Boat Ramp Channel STRUCT DEST 11491 195-22 JAX 42/22 7559 Ribault River Channel Lighted Buoy 1 MISSING/HAZ NAV 11491 196-22 JAX 30/22 7559 Jacksonville Shipyards Pier 6 Light LT EXT 11491 156-22 JAX 30/22 7656 Jacksonville Shipyards Pier 6 Light LT EXT 11491 195-17 JAX 27/17 7765.3 Goodbys Creek Channel Buoy 4 OFF STA 11492 29-81 JAX 47/17 7795 Villas Continental Club Daybeacon 2 STRUCT DEST 11492 278-17 JAX 47/17 7800 Villas Continental Club Daybeacon 5 STRUCT DEST 11492 278-17 JAX 47/17 7805 Villas Continental Club Daybeacon 5 STRUCT DEST 11492 278-17 JAX 47/17 7805 Villas Continental Club Daybeacon 5 STRUCT DEST 11492 278-17 JAX 47/17 7805 Villas Continental Club Daybeacon 5 STRUCT DEST 11492					037-20 CHA	
Obstruction Light TRUCT DEST 11491 195-22 JAX 42/22 7559 Ribault River Channel Lighted Buoy 1 MISSING/HAZ NAV 11491 195-22 JAX 39/22 7559 Ribault River Channel Lighted Buoy 3 ADRIFT 11491 156-22 JAX 39/22 7655 Jacksonville Shipvards Pier 6 Light LT EXT 11491 150-18 JAX 32/18 7696 Ortega River Lighted Buoy 2 MISSING 11491 209-21 JAX 20/21 7755.3 Goodbys Creek Channel Buoy 4 OFF STA 11492 209-21 JAX 47/17 7790 Villas Continental Club Daybeacon 3 STRUCT DEST 11492 278-17 JAX 47/17 7805 Villas Continental Club Daybeacon 5 STRUCT DEST 11492 278-17 JAX 47/17 7805 Villas Continental Club Daybeacon 5 STRUCT DEST 11492 278-17 JAX 47/17 7805 Villas Continental Club Daybeacon 5 STRUCT DEST 11492 278-17 JAX 47/17 7805 Silver Gien Springs Run Buoy 24 MISSING 060-19 JAX		Fredericka Yacht Club Obstruction Light	LT EXT	11506	135-17 CHA	26/17
Daybeacon 5 Number Channel Lighted Buoy 1 MISSING/HAZ NAV 11491 049-23 JAX 11/23 7559.15 Ribault River Channel Lighted Buoy 3 ADRIFT 11491 156-22 JAX 39/22 7655 Jacksonville Shipyards Pier 6 Light LT EXT 11491 159-17 JAX 32/18 7666 Ortega River Lighted Buoy 2 MISSING 11492 199-17 JAX 37/17 7755 Goodbys Creek Channel Buoy 4 OFF STA 11492 278-17 JAX 47/17 7790 Villas Continental Club Daybeacon 3 STRUCT DEST 11492 278-17 JAX 47/17 7805 Villas Continental Club Daybeacon 5 STRUCT DEST 11492 278-17 JAX 47/17 8955 Silver Glen Springs Run Buoy 24 MISSING 060-19 JAX 14/19 8700 Silver Glen Springs Run Buoy 2A SINKING/BUOY DMGD 060-19 JAX 14/19 8715 Silver Glen Springs Run Buoy 2A MISSING 060-19 JAX 14/19 8750 Silver Glen Springs Run Buoy 2A MISSING 060-19 JAX 14/19		Obstruction Light		11506		
7559.15 Ribault River Channel Lighted Buoy 3 ADRIFT 11491 156-22 JAX 39/22 7655 Jacksonville Shipyards Pier 6 Light LT EXT 11491 150-18 JAX 32/18 7666 Ortega River Lighted Buoy 2 MISSING 11491 159-17 JAX 27/17 7765.3 Goodbys Creek Channel Buoy 4 OFF STA 11492 290-21 JAX 47/17 7790 Willas Continental Club Daybeacon 2 STRUCT DEST 11492 278-17 JAX 47/17 7805 Villas Continental Club Daybeacon 3 STRUCT DEST 11492 278-17 JAX 47/17 7805 Villas Continental Club Daybeacon 5 STRUCT DEST 11492 278-17 JAX 47/17 8595 Silver Gien Springs Run Buoy 1 MISSING 060-19 JAX 14/19 8700 Silver Gien Springs Run Buoy 2A SINKING/BUOY DMGD 060-19 JAX 14/19 8710 Silver Gien Springs Run Buoy 2A SINKING/BUOY DMGD 060-19 JAX 14/19 8740 Silver Gien Springs Run Buoy A MISSING 060-19 JAX 14/19		Daybeacon 5				
7655 Jacksonville Shipyards Pier 6 Light LT EXT 11491 150-18 JAX 32/18 7666 Ortega River Lighted Buoy 2 MISSING 11491 159-17 JAX 27/17 7765.3 Goodbys Creek Channel Buoy 4 OFF STA 11492 201-21 JAX 10/21 7790 Villas Continental Club Daybeacon 2 STRUCT DEST 11492 278-17 JAX 47/17 7800 Villas Continental Club Daybeacon 3 STRUCT DEST 11492 278-17 JAX 47/17 7805 Villas Continental Club Daybeacon 5 STRUCT DEST 11492 278-17 JAX 47/17 8695 Silver Glen Springs Run Buoy 24 MISSING 060-19 JAX 14/19 8700 Silver Glen Springs Run Buoy 24 SIISING 060-19 JAX 14/19 8715 Silver Glen Springs Run Buoy 24 SIISING 060-19 JAX 14/19 8750 Silver Glen Springs Run Buoy A MISSING 060-19 JAX 14/19 9730 Sebastian Inlet Channel Daybeacon 14 STRUCT DEST 11472 137-21 MIA 42/21 9775 </td <td></td> <td>c ,</td> <td></td> <td></td> <td>049-23 JAX</td> <td></td>		c ,			049-23 JAX	
7696 Ortega River Lighted Buoy 2 MISSING 11491 159-17 JAX 27/17 7755.3 Goodbys Creek Channel Buoy 4 OFF STA 11492 090-21 JAX 10/21 7790 Villas Continental Club Daybeacon 2 STRUCT DEST/HAZ NAV 11492 211-17 JAX 35/17 7795 Villas Continental Club Daybeacon 3 STRUCT DEST 11492 278-17 JAX 47/17 7800 Villas Continental Club Daybeacon 5 STRUCT DEST 11492 278-17 JAX 47/17 7805 Villas Continental Club Daybeacon 5 STRUCT DEST 11492 278-17 JAX 47/17 7805 Villas Continental Rub Daybeacon 5 STRUCT DEST 11492 278-17 JAX 47/17 7805 Silver Glen Springs Run Buoy 24 MISSING 060-19 JAX 14/19 8700 Silver Glen Springs Run Buoy 2A SINKING/BUOY DMGD 060-19 JAX 14/19 8750 Silver Glen Springs Run Pref Buoy A MISSING 060-19 JAX 14/19 9750 Sebastian Inlet Channel Daybeacon 10 STRUCT DEST 11472 137-21 MIA		Ribault River Channel Lighted Buoy 3	ADRIFT	11491	156-22 JAX	39/22
7765.3 Goodbys Creek Channel Buoy 4 OFF STA 11492 090-21 JAX 10/21 7790 Villas Continental Club Daybeacon 2 STRUCT DEST 11492 278-17 JAX 47/17 7780 Villas Continental Club Daybeacon 3 STRUCT DEST 11492 278-17 JAX 47/17 7800 Villas Continental Club Daybeacon 5 STRUCT DEST 11492 278-17 JAX 47/17 7805 Silver Glen Springs Run Buoy 1 MISSING 060-19 JAX 14/19 8700 Silver Glen Springs Run Buoy 25 OFF STA 060-19 JAX 14/19 8710 Silver Glen Springs Run Buoy 25 OFF STA 060-19 JAX 14/19 8710 Silver Glen Springs Run Buoy 24 MISSING 060-19 JAX 14/19 8740 Silver Glen Springs Run Buoy 9A MISSING 060-19 JAX 14/19 9730 Sebastian Inlet Channel Daybeacon 1A STRUCT DEST 11472 137-21 MIA 42/21 9775 Sebastian Inlet Channel Daybeacon 2 STRUCT DEST 11472 107-22 MIA 22/22 9880 <t< td=""><td>7655</td><td>Jacksonville Shipyards Pier 6 Light</td><td>LT EXT</td><td>11491</td><td>150-18 JAX</td><td>32/18</td></t<>	7655	Jacksonville Shipyards Pier 6 Light	LT EXT	11491	150-18 JAX	32/18
7790 Villas Continental Club Daybeacon 2 STRUCT DEST/HAZ NAV 11492 211-17 JAX 35/17 7795 Villas Continental Club Daybeacon 3 STRUCT DEST 11492 278-17 JAX 47/17 7800 Villas Continental Club Daybeacon 4 STRUCT DEST 11492 278-17 JAX 47/17 7805 Villas Continental Club Daybeacon 5 STRUCT DEST 11492 278-17 JAX 47/17 7805 Silver Gien Springs Run Buoy 1 MISSING 060-19 JAX 14/19 8700 Silver Gien Springs Run Buoy 24 MISSING 060-19 JAX 14/19 8715 Silver Gien Springs Run Buoy 25 OFF STA 060-19 JAX 14/19 8740 Silver Gien Springs Run Pref Buoy A MISSING 060-19 JAX 14/19 9730 Sebastian Inlet Channel Daybeacon 10 STRUCT DEST 11472 137-21 MIA 42/21 9755 Sebastian Inlet Channel Daybeacon 10 HAZ NAV/DAYMK MISSING 11472 207-22 MIA 52/22 9880 Banty Saunders Recreational Area STRUCT DEST 11475 10-16 MIA 29/	7696	Ortega River Lighted Buoy 2	MISSING	11491	159-17 JAX	27/17
7795 Villas Continental Club Daybeacon 3 STRUCT DEST 11492 278-17 JAX 47/17 7800 Villas Continental Club Daybeacon 4 STRUCT DEST 11492 278-17 JAX 47/17 7805 Villas Continental Club Daybeacon 5 STRUCT DEST 11492 278-17 JAX 47/17 7805 Villas Continental Club Daybeacon 5 STRUCT DEST 11492 278-17 JAX 47/17 7805 Villas Continental Club Daybeacon 5 STRUCT DEST 11492 278-17 JAX 47/17 7805 Silver Glen Springs Run Buoy 1 MISSING 060-19 JAX 14/19 8700 Silver Glen Springs Run Buoy 25 OFF STA 060-19 JAX 14/19 8715 Silver Glen Springs Run Buoy 9A MISSING 060-19 JAX 14/19 8750 Silver Glen Springs Run Pref Buoy A MISSING 060-19 JAX 14/19 9750 Sebastian Inlet Channel Daybeacon 10 STRUCT DEST 11472 137-21 MIA 42/21 9775 Sebastian Inlet Channel Daybeacon 28 STRUCT DEST 11475 101-22 MIA 2/22 <td>7765.3</td> <td>Goodbys Creek Channel Buoy 4</td> <td>OFF STA</td> <td>11492</td> <td>090-21 JAX</td> <td>10/21</td>	7765.3	Goodbys Creek Channel Buoy 4	OFF STA	11492	090-21 JAX	10/21
7800 Villas Continental Club Daybeacon 4 STRUCT DEST 11492 278-17 JAX 47/17 7805 Villas Continental Club Daybeacon 5 STRUCT DEST 11492 278-17 JAX 47/17 7805 Silver Gien Springs Run Buoy 1 MISSING 060-19 JAX 14/19 8695 Silver Gien Springs Run Buoy 25 OFF STA 060-19 JAX 14/19 8700 Silver Gien Springs Run Buoy 25 OFF STA 060-19 JAX 14/19 8715 Silver Gien Springs Run Buoy 24 SINKING/BUOY DMGD 060-19 JAX 14/19 8740 Silver Gien Springs Run Buoy 2A SINKING/BUOY DMGD 060-19 JAX 14/19 9750 Sebastian Inlet Channel Daybeacon 1A STRUCT DEST 11472 137-21 MIA 42/21 9775 Sebastian Inlet Channel Daybeacon 10 HAZ NAV/DAYMK MISSING 11472 097-22 MIA 22/22 9880 Banty Saunders Recreational Area STRUCT DEST 11475 102-16 MIA 22/12 9895 Banty Saunders Recreational Area STRUCT DEST 11475 09-22 MIA 22/22	7790	Villas Continental Club Daybeacon 2	STRUCT DEST/HAZ NAV	11492	211-17 JAX	35/17
7805 Villas Continental Club Daybeacon 5 STRUCT DEST 11492 278-17 JAX 47/17 8595 Silver Glen Springs Run Buoy 1 MISSING 060-19 JAX 14/19 8695 Silver Glen Springs Run Buoy 24 MISSING 060-19 JAX 14/19 8700 Silver Glen Springs Run Buoy 25 OFF STA 060-19 JAX 14/19 8710 Silver Glen Springs Run Buoy 2A SINKING/BUOY DMGD 060-19 JAX 14/19 8740 Silver Glen Springs Run Buoy 2A SINKING/BUOY DMGD 060-19 JAX 14/19 8750 Silver Glen Springs Run Pref Buoy A MISSING 060-19 JAX 14/19 9730 Sebastian Inlet Channel Daybeacon 1A STRUCT DEST 11472 137-21 MIA 42/21 9755 Sebastian Inlet Channel Daybeacon 28 STRUCT DEST 11472 09-22 MIA 22/22 9802 Banty Saunders Recreational Area STRUCT DEST 11475 101-16 MIA 19/16 9895 Banty Saunders Recreational Area STRUCT DEST 11475 09-22 MIA 21/22 9905 Ban	7795	Villas Continental Club Daybeacon 3	STRUCT DEST	11492	278-17 JAX	47/17
8595 Silver Glen Springs Run Buoy 1 MISSING 060-19 JAX 14/19 8695 Silver Glen Springs Run Buoy 24 MISSING 060-19 JAX 14/19 8700 Silver Glen Springs Run Buoy 25 OFF STA 060-19 JAX 14/19 8715 Silver Glen Springs Run Buoy 2A SINKING/BUOY DMGD 060-19 JAX 14/19 8740 Silver Glen Springs Run Buoy 9A MISSING 060-19 JAX 14/19 8750 Silver Glen Springs Run Perf Buoy A MISSING 060-19 JAX 14/19 9730 Sebastian Inlet Channel Daybeacon 1A STRUCT DEST 11472 137-21 MIA 42/21 9750 Sebastian Inlet Channel Daybeacon 10 HAZ NAV/DAYMK MISSING 11472 207-22 MIA 22/22 9880 Banty Saunders Recreational Area STRUCT DEST 11475 101-16 MIA 19/16 9995 Banty Saunders Recreational Area STRUCT DEST 11475 101-16 MIA 19/16 99905 Banty Saunders Recreational Area STRUCT DEST 11475 091-22 MIA 21/22 10010 Sa	7800	Villas Continental Club Daybeacon 4	STRUCT DEST	11492	278-17 JAX	47/17
8695 Silver Glen Springs Run Buoy 24 MISSING 060-19 JAX 14/19 8700 Silver Glen Springs Run Buoy 25 OFF STA 060-19 JAX 14/19 8715 Silver Glen Springs Run Buoy 2A SINKING/BUOY DMGD 060-19 JAX 14/19 8740 Silver Glen Springs Run Pref Buoy A MISSING 060-19 JAX 14/19 8750 Silver Glen Springs Run Pref Buoy A MISSING 060-19 JAX 14/19 9750 Sebastian Inlet Channel Daybeacon 1A STRUCT DEST 11472 137-21 MIA 42/21 9775 Sebastian Inlet Channel Daybeacon 28 STRUCT DEST 11472 097-22 MIA 22/22 9880 Banty Saunders Recreational Area STRUCT DEST 11475 120-16 MIA 22/16 Daybeacon 1 Banty Saunders Recreational Area STRUCT DEST 11475 101-16 MIA 19/16 9905 Banty Saunders Recreational Area STRUCT DEST 11475 091-22 MIA 21/22 10010 Salifish Point Marina Channel STRUCT DEST 11475 091-22 MIA 21/22 <t< td=""><td>7805</td><td>Villas Continental Club Daybeacon 5</td><td>STRUCT DEST</td><td>11492</td><td>278-17 JAX</td><td>47/17</td></t<>	7805	Villas Continental Club Daybeacon 5	STRUCT DEST	11492	278-17 JAX	47/17
8700 Silver Glen Springs Run Buoy 25 OFF STA 060-19 JAX 14/19 8715 Silver Glen Springs Run Buoy 2A SINKING/BUOY DMGD 060-19 JAX 14/19 8740 Silver Glen Springs Run Buoy 9A MISSING 060-19 JAX 14/19 8750 Silver Glen Springs Run Pref Buoy A MISSING 060-19 JAX 14/19 9730 Sebastian Inlet Channel Daybeacon 1A STRUCT DEST 11472 137-21 MIA 42/21 9750 Sebastian Inlet Channel Daybeacon 10 HAZ NAV/DAYMK MISSING 11472 207-22 MIA 30/22 9812.2 Sebastian Inlet Channel Daybeacon 28 STRUCT DEST 11475 120-16 MIA 22/16 Daybeacon 8 Banty Saunders Recreational Area STRUCT DEST 11475 120-16 MIA 22/16 9895 Banty Saunders Recreational Area STRUCT DEST 11475 101-16 MIA 19/16 9905 Banty Saunders Recreational Area STRUCT DEST 11475 091-22 MIA 21/22 10010 Sailfish Point Marina Channel STRUCT DEST 11472 091-22 MIA	8595	Silver Glen Springs Run Buoy 1	MISSING		060-19 JAX	14/19
8715Silver Glen Springs Run Buoy 2ASINKING/BUOY DMGD060-19 JAX14/198740Silver Glen Springs Run Buoy 9AMISSING060-19 JAX14/198750Silver Glen Springs Run Pref Buoy AMISSING060-19 JAX14/199730Sebastian Inlet Channel Daybeacon 1ASTRUCT DEST11472137-21 MIA42/219750Sebastian Inlet Channel Daybeacon 10HAZ NAV/DAYMK MISSING11472207-22 MIA52/229812.2Sebastian Inlet Channel Daybeacon 28STRUCT DEST11472095-22 MIA22/229880Banty Saunders Recreational AreaSTRUCT DEST11475101-16 MIA22/16Daybeacon 8Banty Saunders Recreational AreaSTRUCT DEST11475101-16 MIA19/169905Banty Saunders Recreational AreaSTRUCT DEST11475091-22 MIA21/229930Banty Saunders Recreational AreaSTRUCT DEST11475091-22 MIA21/229930Banty Saunders Recreational AreaSTRUCT DEST11475091-22 MIA21/2210010Sailfish Point Marina ChannelSTRUCT DEST1147206-23 MIA21/2210025Sailfish Point Marina ChannelSTRUCT DEST11472109-22 MIA25/2210035Sailfish Point Marina ChannelSTRUCT DEST1147206-23 MIA25/2210055Sailfish Point Marina ChannelSTRUCT DEST1147206-21 MIA25/2210055Sailfish Point Marina ChannelSTRUCT DEST1147206-22 MIA <td< td=""><td>8695</td><td>Silver Glen Springs Run Buoy 24</td><td>MISSING</td><td></td><td>060-19 JAX</td><td>14/19</td></td<>	8695	Silver Glen Springs Run Buoy 24	MISSING		060-19 JAX	14/19
8715Silver Glen Springs Run Buoy 2ASINKING/BUOY DMGD060-19 JAX14/198740Silver Glen Springs Run Buoy 9AMISSING060-19 JAX14/198750Silver Glen Springs Run Pref Buoy AMISSING060-19 JAX14/199730Sebastian Inlet Channel Daybeacon 1ASTRUCT DEST11472137-21 MIA42/219750Sebastian Inlet Channel Daybeacon 10HAZ NAV/DAYMK MISSING11472207-22 MIA52/229812.2Sebastian Inlet Channel Daybeacon 10HAZ NAV/DAYMK MISSING11472095-22 MIA22/229880Banty Saunders Recreational AreaSTRUCT DEST11475120-16 MIA22/16Daybeacon 8Daybeacon 12STRUCT DEST11475101-16 MIA19/169905Banty Saunders Recreational AreaSTRUCT DEST11475091-22 MIA21/229930Banty Saunders Recreational AreaSTRUCT DEST11475091-22 MIA21/229930Banty Saunders Recreational AreaSTRUCT DEST11475091-22 MIA21/2210010Salifish Point Marina ChannelSTRUCT DEST1147206-23 MIA21/2210025Salifish Point Marina ChannelSTRUCT DEST11472109-22 MIA25/2210035Salifish Point Marina ChannelSTRUCT DEST1147206-23 MIA25/2210035Salifish Point Marina ChannelSTRUCT DEST1147209-22 MIA25/2210570Miami Beach Marina Breakwater NorthLT EXT11468148-18 MIA25/18 </td <td>8700</td> <td>Silver Glen Springs Run Buoy 25</td> <td>OFF STA</td> <td></td> <td>060-19 JAX</td> <td>14/19</td>	8700	Silver Glen Springs Run Buoy 25	OFF STA		060-19 JAX	14/19
8740Silver Glen Springs Run Buoy 9AMISSING060-19 JAX14/198750Silver Glen Springs Run Pref Buoy AMISSING060-19 JAX14/199730Sebastian Inlet Channel Daybeacon 1ASTRUCT DEST11472137-21 MIA42/219750Sebastian Inlet Channel Daybeacon 5STRUCT DEST11472119-22 MIA30/229775Sebastian Inlet Channel Daybeacon 10HAZ NAV/DAYMK MISSING11472207-22 MIA52/229812.2Sebastian Inlet Channel Daybeacon 28STRUCT DEST/HAZ NAV11472095-22 MIA22/229880Banty Saunders Recreational AreaSTRUCT DEST11475120-16 MIA22/16Daybeacon 8Daybeacon 12Daybeacon 1211475101-16 MIA19/169905Banty Saunders Recreational AreaSTRUCT DEST11475091-22 MIA21/2210010Salifish Point Marina ChannelSTRUCT DEST11475091-22 MIA21/2210025Salifish Point Marina ChannelSTRUCT DEST11472065-21 MIA14/21Daybeacon 5STRUCT DEST11472065-21 MIA14/2110035Salifish Point Marina ChannelSTRUCT DEST11472109-22 MIA25/2210035Salifish Point Marina ChannelSTRUCT DEST11472109-22 MIA25/2210035Salifish Point Marina ChannelSTRUCT DEST11472109-22 MIA25/2210035Salifish Point Marina ChannelSTRUCT DEST11472065-21 MIA25/2210050 </td <td>8715</td> <td>Silver Glen Springs Run Buoy 2A</td> <td>SINKING/BUOY DMGD</td> <td></td> <td>060-19 JAX</td> <td>14/19</td>	8715	Silver Glen Springs Run Buoy 2A	SINKING/BUOY DMGD		060-19 JAX	14/19
8750Silver Glen Springs Run Pref Buoy AMISSING060-19 JAX14/199730Sebastian Inlet Channel Daybeacon 1ASTRUCT DEST11472137-21 MIA42/219750Sebastian Inlet Channel Daybeacon 5STRUCT DEST11472119-22 MIA30/229775Sebastian Inlet Channel Daybeacon 10HAZ NAV/DAYMK MISSING11472207-22 MIA52/229812.2Sebastian Inlet Channel Daybeacon 28STRUCT DEST/HAZ NAV11472095-22 MIA22/229880Banty Saunders Recreational AreaSTRUCT DEST11475120-16 MIA22/16Daybeacon 8Daybeacon 12Daybeacon 8STRUCT DEST11475101-16 MIA19/169905Banty Saunders Recreational AreaSTRUCT DEST11475101-16 MIA19/16Daybeacon 15Daybeacon 15Struct DEST11475091-22 MIA21/2210010Salifish Point Marina ChannelSTRUCT DEST11475091-22 MIA21/2210025Salifish Point Marina ChannelSTRUCT DEST11472106-21 MIA14/21Daybeacon 5STRUCT DEST11472065-21 MIA14/2110035Salifish Point Marina ChannelSTRUCT DEST11472109-22 MIA25/2210035Salifish Point Marina ChannelSTRUCT DEST11472109-22 MIA25/2210570Miami Beach Marina Breakwater NorthLT EXT11468129-12 MIA25/1810605Fisher Island Marina Channel NorthDAYMK MISSING11468148-18 MIA	8740				060-19 JAX	14/19
9730 Sebastian Inlet Channel Daybeacon 1A STRUCT DEST 11472 137-21 MIA 42/21 9750 Sebastian Inlet Channel Daybeacon 5 STRUCT DEST 11472 119-22 MIA 30/22 9775 Sebastian Inlet Channel Daybeacon 10 HAZ NAV/DAYMK MISSING 11472 207-22 MIA 52/22 9812.2 Sebastian Inlet Channel Daybeacon 28 STRUCT DEST/HAZ NAV 11472 095-22 MIA 22/22 9880 Banty Saunders Recreational Area STRUCT DEST 11475 120-16 MIA 22/16 Daybeacon 8 Banty Saunders Recreational Area STRUCT DEST 11475 101-16 MIA 19/16 Daybeacon 12 Daybeacon 15 Banty Saunders Recreational Area STRUCT DEST 11475 091-22 MIA 21/22 10010 Sailfish Point Marina Channel STRUCT DEST 11472 09-22 MIA 21/22 10025 Sailfish Point Marina Channel STRUCT DEST 11472 109-22 MIA 25/22 10035 Sailfish Point Marina Channel STRUCT DEST 11472 109-22 MIA 25/22 100750 <td>8750</td> <td></td> <td>MISSING</td> <td></td> <td>060-19 JAX</td> <td>14/19</td>	8750		MISSING		060-19 JAX	14/19
9750Sebastian Inlet Channel Daybeacon 5STRUCT DEST11472119-22 MIA30/229775Sebastian Inlet Channel Daybeacon 10HAZ NAV/DAYMK MISSING11472207-22 MIA52/229812.2Sebastian Inlet Channel Daybeacon 28STRUCT DEST/HAZ NAV11472095-22 MIA22/229880Banty Saunders Recreational AreaSTRUCT DEST11475120-16 MIA22/16Daybeacon 8Daybeacon 12Daybeacon 1211475101-16 MIA19/169905Banty Saunders Recreational AreaSTRUCT DEST11475255-18 MIA01/19Daybeacon 12Daybeacon 15091-22 MIA21/2221/229930Banty Saunders Recreational AreaSTRUCT DEST11475091-22 MIA21/2210010Sailfish Point Marina ChannelSTRUCT DEST11472109-22 MIA11/21Daybeacon 2Daybeacon 5STRUCT DEST11472109-22 MIA25/2210010Sailfish Point Marina ChannelSTRUCT DEST11472109-22 MIA25/2210035Sailfish Point Marina ChannelSTRUCT DEST11472109-22 MIA25/2210570Miami Bead Marina Breakwater North UlghtLT EXT11468149-18 MIA25/1810650Fisher Island Marina Channel North Obstruction DaybeaconDAYMK MISSING11468149-18 MIA25/1810650Fisher Island Marina Channel North Obstruction DaybeaconDAYMK MISSING11468149-18 MIA25/1810650Fisher Island Marina Channel			STRUCT DEST	11472	137-21 MIA	
9775Sebastian Inlet Channel Daybeacon 10HAZ NAV/DAYMK MISSING11472207-22 MIA52/229812.2Sebastian Inlet Channel Daybeacon 28STRUCT DEST/HAZ NAV11472095-22 MIA22/229880Banty Saunders Recreational AreaSTRUCT DEST11475120-16 MIA22/16Daybeacon 8Banty Saunders Recreational AreaHAZ NAV/STRUCT DMGD11475101-16 MIA19/16Daybeacon 12Daybeacon 12Daybeacon 1211475255-18 MIA01/199905Banty Saunders Recreational AreaSTRUCT DEST11475091-22 MIA21/2210010Saiffish Point Marina ChannelSTRUCT DEST11472095-21 MIA21/2210025Saiffish Point Marina ChannelSTRUCT DEST11472065-21 MIA14/21Daybeacon 2Daybeacon 5STRUCT DEST11472065-21 MIA14/2110035Saiffish Point Marina ChannelSTRUCT DEST11472109-22 MIA25/2210035Saiffish Point Marina ChannelSTRUCT DEST11472065-21 MIA14/21Daybeacon 7Daybeacon 711472109-22 MIA25/2210075Suiffish Point Marina ChannelSTRUCT DEST11472109-22 MIA25/2210650Fisher Island Marina Breakwater North LightLT EXT11468027-17 MIA08/1710650Fisher Island Marina Channel North Obstruction DaybeaconDAYMK MISSING11468149-18 MIA25/1810650Fisher Island Marina Channel North Obstruction	9750			11472		
9812.2Sebastian Inlet Channel Daybeacon 28STRUCT DEST/HAZ NAV11472095-22 MIA22/229880Banty Saunders Recreational AreaSTRUCT DEST11475120-16 MIA22/16Daybeacon 8Daybeacon 12Daybeacon 1211475101-16 MIA19/16Daybeacon 12Daybeacon 12STRUCT DEST11475255-18 MIA01/199905Banty Saunders Recreational AreaSTRUCT DEST11475091-22 MIA21/2210010Sailfish Point Marina ChannelSTRUCT DEST11475091-22 MIA21/2210025Sailfish Point Marina ChannelSTRUCT DEST11472065-21 MIA14/21Daybeacon 2Daybeacon 5STRUCT DEST11472065-21 MIA14/2110035Sailfish Point Marina ChannelSTRUCT DEST11472109-22 MIA25/2210035Sailfish Point Marina ChannelSTRUCT DEST11472065-21 MIA14/21Daybeacon 7Daybeacon 711472109-22 MIA25/22100570Miami Beach Marina Breakwater NorthLT EXT11468027-17 MIA08/1710605Fisher Island Marina Channel NorthDAYMK MISSING11468149-18 MIA25/1806500Eishard Marina DobeaconSTRUCT DEST11468149-18 MIA25/1810650Fisher Island Marina Channel NorthDAYMK MISSING11468149-18 MIA25/1806500DaybeaconSTRUCT DEST11468149-18 MIA25/1810650Fisher Island Moring O	9775	,	HAZ NAV/DAYMK MISSING	11472		
9880Banty Saunders Recreational Area Daybeacon 8STRUCT DEST11475120-16 MIA22/169895Banty Saunders Recreational Area Daybeacon 12HAZ NAV/STRUCT DMGD11475101-16 MIA19/169905Banty Saunders Recreational Area Daybeacon 12STRUCT DEST11475255-18 MIA01/199930Banty Saunders Recreational Area Daybeacon 20STRUCT DEST11475091-22 MIA21/2210010Saifish Point Marina Channel Daybeacon 20STRUCT DEST11472124-21 MIA37/2110025Saifish Point Marina Channel Daybeacon 5STRUCT DEST11472065-21 MIA14/2110035Saifish Point Marina Channel Daybeacon 7STRUCT DEST11472109-22 MIA25/2210070Miami Beach Marina Channel Daybeacon 5STRUCT DEST11472109-22 MIA25/2210570Miami Beach Marina Breakwater North LightLT EXT11468027-17 MIA08/1710650Fisher Island Marina Channel North Obstruction DaybeaconDAYMK MISSING11468149-18 MIA25/1810650Fisher Island Marina Channel North LightDAYMK MISSING11468149-18 MIA25/1810650Fisher Island Marina Channel North Obstruction DaybeaconDAYMK MISSING11468149-18 MIA25/1810650Fisher Island Marina Channel North LightDAYMK MISSING11468149-18 MIA25/1810650Fisher Island Marina Channel North Obstruction DaybeaconDAYMK MISSING11468 <td></td> <td>,</td> <td></td> <td></td> <td></td> <td></td>		,				
9895Banty Saunders Recreational Area Daybeacon 12HAZ NAV/STRUCT DMGD11475101-16 MIA19/169905Banty Saunders Recreational Area Daybeacon 15STRUCT DEST11475255-18 MIA01/199930Banty Saunders Recreational Area Daybeacon 20STRUCT DEST11475091-22 MIA21/2210010Sailfish Point Marina ChannelSTRUCT DEST11472124-21 MIA37/21Daybeacon 20Daybeacon 2Struct DEST11472065-21 MIA14/2110025Sailfish Point Marina ChannelSTRUCT DEST11472065-21 MIA14/21Daybeacon 5Daybeacon 711472065-21 MIA14/2110035Sailfish Point Marina ChannelSTRUCT DEST11472065-21 MIA14/2110035Sailfish Point Marina ChannelSTRUCT DEST11472109-22 MIA25/2210077Southern Port Salerno Daybeacon 2STRUCT DEST11472109-22 MIA25/2210570Miami Beach Marina Breakwater NorthLT EXT11468027-17 MIA08/1710605Fisher Island Marina Channel NorthDAYMK MISSING11468149-18 MIA25/180bstruction DaybeaconDoybeaconSTRUCT DEST11468149-18 MIA25/1810650Fisher Island Breakwater EastDAYMK MISSING11468149-18 MIA25/1810692Dodge Island Mooring ObstructionSTRUCT DEST11468150-18 MIA25/1810735Msrc Boundary Shoal DaybeaconDAYMK MISSING1		Banty Saunders Recreational Area	·			
9905Banty Saunders Recreational Area Daybeacon 15STRUCT DEST11475255-18 MIA01/199930Banty Saunders Recreational Area Daybeacon 20STRUCT DEST11475091-22 MIA21/2210010Sailfish Point Marina Channel Daybeacon 2STRUCT DEST11472124-21 MIA37/2110025Sailfish Point Marina Channel Daybeacon 2STRUCT DEST11472065-21 MIA14/2110035Sailfish Point Marina Channel Daybeacon 5STRUCT DEST11472065-21 MIA14/2110035Sailfish Point Marina Channel Daybeacon 7STRUCT DEST11472109-22 MIA25/2210177Southern Port Salerno Daybeacon 2STRUCT DEST11472109-22 MIA25/2210570Miami Beach Marina Breakwater North LightLT EXT11468027-17 MIA08/1710605Fisher Island Marina Channel North Obstruction DaybeaconDAYMK MISSING11468149-18 MIA25/1810650Fisher Island Breakwater East Obstruction DaybeaconDAYMK MISSING11468149-18 MIA25/1810692Dodge Island Mooring Obstruction LightSTRUCT DEST11468150-18 MIA25/1810735Msrc Boundary Shoal DaybeaconDAYMK MISSING11468151-18 MIA25/1810886Miami Springs Boat Club Shoal BuoyMSLD SIG048-17 MIA08/17	9895	Banty Saunders Recreational Area	HAZ NAV/STRUCT DMGD	11475	101-16 MIA	19/16
9930Banty Saunders Recreational Area Daybeacon 20STRUCT DEST11475091-22 MIA21/2210010Sailfish Point Marina ChannelSTRUCT DEST11472124-21 MIA37/2110025Sailfish Point Marina ChannelSTRUCT DEST/HAZ NAV11472065-21 MIA14/2110025Sailfish Point Marina ChannelSTRUCT DEST/HAZ NAV11472065-21 MIA14/2110035Sailfish Point Marina ChannelSTRUCT DEST11472065-21 MIA14/2110035Sailfish Point Marina ChannelSTRUCT DEST11472109-22 MIA25/2210177Southern Port Salerno Daybeacon 2STRUCT DEST11472109-22 MIA25/2210570Miami Beach Marina Breakwater North LightLT EXT11468027-17 MIA08/1710605Fisher Island Marina Channel North Obstruction DaybeaconDAYMK MISSING11468149-18 MIA25/1810650Fisher Island Marina Channel North Obstruction DaybeaconDAYMK MISSING11468149-18 MIA25/1810692Dodge Island Mooring Obstruction LightSTRUCT DEST11468150-18 MIA25/1810735Msrc Boundary Shoal DaybeaconDAYMK MISSING11468151-18 MIA25/1810886Miami Springs Boat Club Shoal BuoyMSLD SIG048-17 MIA08/17	9905	Banty Saunders Recreational Area	STRUCT DEST	11475	255-18 MIA	01/19
10010Sailfish Point Marina ChannelSTRUCT DEST11472124-21 MIA37/2110025Sailfish Point Marina ChannelSTRUCT DEST/HAZ NAV11472065-21 MIA14/2110025Sailfish Point Marina ChannelSTRUCT DEST11472065-21 MIA14/2110035Sailfish Point Marina ChannelSTRUCT DEST11472109-22 MIA25/2210035Southern Port Salerno Daybeacon 2STRUCT DEST11472109-22 MIA25/2210570Miami Beach Marina Breakwater North LightLT EXT11468027-17 MIA08/1710605Fisher Island Marina Channel North Obstruction DaybeaconDAYMK MISSING11468148-18 MIA25/1810650Fisher Island Breakwater East Obstruction DaybeaconDAYMK MISSING11468149-18 MIA25/1810692Dodge Island Mooring Obstruction LightSTRUCT DEST11468150-18 MIA25/1810735Msrc Boundary Shoal DaybeaconDAYMK MISSING11468151-18 MIA25/1810886Miami Springs Boat Club Shoal BuoyMSLD SIG048-17 MIA08/17	9930	Banty Saunders Recreational Area	STRUCT DEST	11475	091-22 MIA	21/22
10025Sailfish Point Marina ChannelSTRUCT DEST/HAZ NAV11472065-21 MIA14/2110035Sailfish Point Marina ChannelSTRUCT DEST1147206/2310035Sailfish Point Marina ChannelSTRUCT DEST11472109-22 MIA25/2210177Southern Port Salerno Daybeacon 2STRUCT DEST11472109-22 MIA25/2210570Miami Beach Marina Breakwater North LightLT EXT11468027-17 MIA08/1710605Fisher Island Marina Channel North Obstruction DaybeaconDAYMK MISSING11468148-18 MIA25/1810650Fisher Island Breakwater East Obstruction DaybeaconDAYMK MISSING11468149-18 MIA25/1810692Dodge Island Mooring Obstruction LightSTRUCT DEST11468150-18 MIA25/1810735Msrc Boundary Shoal DaybeaconDAYMK MISSING11468151-18 MIA25/1810886Miami Springs Boat Club Shoal BuoyMSLD SIG048-17 MIA08/17	10010	Sailfish Point Marina Channel	STRUCT DEST	11472	124-21 MIA	37/21
10035Saifish Point Marina Channel Daybeacon 7STRUCT DEST1147206/2310177Southern Port Salerno Daybeacon 2STRUCT DEST11472109-22 MIA25/2210570Miami Beach Marina Breakwater North LightLT EXT11468027-17 MIA08/1710605Fisher Island Marina Channel North Obstruction DaybeaconDAYMK MISSING11468148-18 MIA25/1810650Fisher Island Breakwater East Obstruction DaybeaconDAYMK MISSING11468149-18 MIA25/1810692Dodge Island Mooring Obstruction LightSTRUCT DEST11468150-18 MIA25/1810735Msrc Boundary Shoal DaybeaconDAYMK MISSING11468151-18 MIA25/1810886Miami Springs Boat Club Shoal BuoyMSLD SIG048-17 MIA08/17	10025	Sailfish Point Marina Channel	STRUCT DEST/HAZ NAV	11472	065-21 MIA	14/21
10177Southern Port Salerno Daybeacon 2STRUCT DEST11472109-22 MIA25/2210570Miami Beach Marina Breakwater North LightLT EXT11468027-17 MIA08/1710605Fisher Island Marina Channel North Obstruction DaybeaconDAYMK MISSING11468148-18 MIA25/1810650Fisher Island Breakwater East Obstruction DaybeaconDAYMK MISSING11468149-18 MIA25/1810650Fisher Island Mooring Obstruction LightSTRUCT DEST11468150-18 MIA25/1810692Dodge Island Mooring Obstruction LightSTRUCT DEST11468150-18 MIA25/1810735Msrc Boundary Shoal DaybeaconDAYMK MISSING11468151-18 MIA25/1810886Miami Springs Boat Club Shoal BuoyMSLD SIG048-17 MIA08/17	10035	Sailfish Point Marina Channel	STRUCT DEST	11472		06/23
LightDAYMK MISSING11468148-18 MIA25/1810605Fisher Island Marina Channel North Obstruction DaybeaconDAYMK MISSING11468148-18 MIA25/1810650Fisher Island Breakwater East Obstruction DaybeaconDAYMK MISSING11468149-18 MIA25/1810692Dodge Island Mooring Obstruction LightSTRUCT DEST11468150-18 MIA25/1810735Msrc Boundary Shoal DaybeaconDAYMK MISSING11468151-18 MIA25/1810886Miami Springs Boat Club Shoal BuoyMSLD SIG048-17 MIA08/17	10177		STRUCT DEST	11472	109-22 MIA	25/22
10605Fisher Island Marina Channel North Obstruction DaybeaconDAYMK MISSING11468148-18 MIA25/1810650Fisher Island Breakwater East Obstruction DaybeaconDAYMK MISSING11468149-18 MIA25/1810692Dodge Island Mooring Obstruction LightSTRUCT DEST11468150-18 MIA25/1810735Msrc Boundary Shoal DaybeaconDAYMK MISSING11468151-18 MIA25/1810886Miami Springs Boat Club Shoal BuoyMSLD SIG048-17 MIA08/17	10570		LT EXT	11468	027-17 MIA	08/17
10650Fisher Island Breakwater East Obstruction DaybeaconDAYMK MISSING11468149-18 MIA25/1810692Dodge Island Mooring Obstruction LightSTRUCT DEST11468150-18 MIA25/1810735Msrc Boundary Shoal DaybeaconDAYMK MISSING11468151-18 MIA25/1810886Miami Springs Boat Club Shoal BuoyMSLD SIG048-17 MIA08/17	10605	Fisher Island Marina Channel North	DAYMK MISSING	11468	148-18 MIA	25/18
LightLightDAYMK MISSING11468151-18 MIA25/1810886Miami Springs Boat Club Shoal BuoyMSLD SIG048-17 MIA08/17	10650	Fisher Island Breakwater East	DAYMK MISSING	11468	149-18 MIA	25/18
10886Miami Springs Boat Club Shoal BuoyMSLD SIG048-17 MIA08/17	10692	5	STRUCT DEST	11468	150-18 MIA	25/18
	10735	Msrc Boundary Shoal Daybeacon	DAYMK MISSING	11468	151-18 MIA	25/18
	10886	, ,	MSLD SIG		048-17 MIA	08/17

14670	Key West Oceanside Marina Daybeacon 2	STRUCT DEST	11446	071-21 KWT	45/21
14450	Tamarac Park Channel Obstruction E Daybeacon	STRUCT DEST	11446	005-23 KWT	47/22
14073 14450	Kemp Channel Daybeacon 19	STRUCT DEST/HAZ NAV	11///5	048-22 KWT	27/22 47/22
13990 14073	Kemp Channel Daybeacon 2	STRUCT DEST	11446	051-22 KWT	29/22 27/22
13680.2	Boat House Channel Buoy 3	MISSING	11440	004-17 KWT	04/17 20/22
13677	Bonefish Bay Channel Daybeacon 13	STRUCT DEST		009-19 KWT	10/19
13676.9	Bonefish Bay Channel Daybeacon 11	STRUCT DEST		009-19 KWT	10/19
13676.7 13676 0	Bonefish Bay Channel Daybeacon 10	STRUCT DEST		009-19 KWT	10/19
13676.5	Bonefish Bay Shoal Daybeacon	STRUCT DEST		009-19 KWT	10/19
13676.3	Bonefish Bay Channel Daybeacon 8	STRUCT DEST		009-19 KWT	10/19
	Bonefish Bay Channel Daybeacon 7	STRUCT DEST		009-19 KWT	10/19
13675					10/19 10/19
13675	Bonefish Bay Channel Daybeacon 5	STRUCT DEST		009-19 KWT 009-19 KWT	
13673	Bonefish Bay Channel Daybeacon 4	STRUCT DEST		009-19 KWT 009-19 KWT	10/19
13670	Bonefish Bay Channel Daybeacon 2	STRUCT DEST		009-19 KWT	10/25
13635	Coco Plum Channel Daybeacon 4	STRUCT DEST		032-23 KWT	10/23
13525.5	Duck Key Inlet Channel Daybeacon 7	STRUCT DEST		077-17 KWT	28/17
13505	Duck Key Inlet Channel Daybeacon 2	STRUCT DEST		076-17 KWT	28/17
13500	Duck Key Inlet Channel Light 1	STRUCT DEST		075-17 KWT	28/17
13385	Caloosa Cove Channel Daybeacon 11	STRUCT DMGD	11442	004-16 KWT	03/16
12825	Upper Matecumbe West Channel Daybeacon 1	STRUCT DEST/HAZ NAV		120-22 KWT	01/23
12810	La Siesta Resort Daybeacon 2	STRUCT DEST/HAZ NAV	11442	006-19 KWT	09/19
12770	Holiday Isle Marina Daybeacon 2	STRUCT DEST			40/20
12765	Holiday Isle Marina Daybeacon 1	STRUCT DEST			40/20
12595	Ohio Key Channel Daybeacon 4	STRUCT DEST/HAZ NAV	11446	101-16 KWT	52/16
12511	Red Bay Shoal Daybeacon A	STRUCT DEST	11442	002-18 KWT	02/18
12378	Bay Harbour Light	LT EXT	11441	092-16 KWT	49/16
12115	Tavernier Creek Daybeacon 10	STRUCT DEST		033-23 KWT	10/23
11945	Key Largo Ocean Resort Light 2	LT EXT		047-15 KWT	20/15
11851.6	Newport Bay Daybeacon 7	HAZ NAV/STRUCT DMGD		119-17 KWT	47/17
11765.3	Port Largo Channel Light 7	STRUCT DEST		095-18 KWT	36/18
	Daybeacon				
11645	Garden Cove Daybeacon 22 Molasses Reef North Obstruction	DAYMK MISSING		045-18 KWT	09/06
11580 11645	Garden Cove Daybeacon 9	DAYMK MISSING STRUCT DEST		072-18 KWT	25/18 18/18
	,			072-18 KWT	
11555	Garden Cove Daybeacon 4 Garden Cove Daybeacon 8	DAYMK IMCH			25/18
11555	Garden Cove Daybeacon 3	DAYMK IMCH/STRUCT DMGD		072-18 KWT	25/18
11445	Garden Cove Daybeacon 3	DAYMK MISSING		07 J-TO VAAI	25/18
11440	Harbor Course Creek Daybeacon 1 Harbor Course Creek Daybeacon 2	DAYMK IMCH		074-18 KWT 075-18 KWT	26/18
11433	Harbor Course Creek Daybeacon 1	DAYMK IMCH		080-18 KWT	26/18
11177.6 11435	Broad Creek Daybeacon 13 Dispatch Creek Channel Daybeacon 20	STRUCT DEST DAYMK IMCH		005-22 MIA	02/22 26/18
	Lewis Cut Shoal West Buoy	MISSING		111-21 MIA	31/21
10907.5	South Lewis Cut Shoal West Buoy	MISSING		111_21 MTA	31/21
10889	North Miami Springs Boat Club Shoal Buoy	MISSING		051-17 MIA	08/17
10887	Miami Springs Boat Club Shoal Buoy	MISSING		049-17 MIA	08/17

14980.3	Key West Mooring Field Light C	STRUCT DEST/HAZ NAV	11447	004-23 KWT	45/22
14980.4	Key West Mooring Field Light D	LT EXT	11447	016-23 KWT	03/23
14980.5	Key West Mooring Field Light E	LT EXT	11447	017-23 KWT	03/23
15680	Flamingo Channel Light 9	DAYMK MISSING		351-17 MIA	50/17
15710	Flamingo Channel Light 15	DAYMK MISSING		350-17 MIA	50/17
15715	Flamingo Channel Daybeacon 16	DAYMK MISSING		349-17 MIA	50/17
15730	Coot Bay Daybeacon 2	STRUCT DEST		1237-17 MIA	49/17
15755	Coot Bay Daybeacon 8	DAYMK MISSING		1237-17 MIA	49/17
15870	Cormorant Pass Daybeacon 48	DAYMK IMCH		1237-17 MIA	49/17
15885	Oyster Bay Daybeacon 53	DAYMK MISSING		1237-17 MIA	49/17
15915	Oyster Bay Daybeacon 63	DAYMK MISSING		1237-17 MIA	49/17
15940	Little Shark River Daybeacon 69	DAYMK IMCH		1237-17 MIA	49/17
16105	National Park Service Boat Basin South	STRUCT DEST	11430	115-23 STP	15/23
16125	Channel Daybeacon 1 National Park Service Boat Basin South	STRUCT DEST	11430	115-23 STP	15/22
10125	Channel Daybeacon 5	STRUCT DEST	11430	115-25 51P	15/23
16135	National Park Service Boat Basin West Channel Daybeacon 1	STRUCT DEST	11430	115-23 STP	15/23
16140	National Park Service Boat Basin West	STRUCT DEST	11430	115-23 STP	15/23
16150	Channel Daybeacon 2 National Park Service Boat Basin West	STRUCT DEST	11430	115-23 STP	15/23
	Channel Daybeacon 5				
16155	National Park Service Boat Basin West Channel Daybeacon 6	STRUCT DEST	11430	115-23 STP	15/23
16160	National Park Service Boat Basin West	STRUCT DEST	11430	115-23 STP	15/23
16235	Channel Daybeacon 7 Port of Islands Marina Daybeacon 3	HAZ NAV/DAYMK MISSING	11430	178-22 STP	19/22
16240	Port of Islands Marina Daybeacon 4	STRUCT DEST	11430	1175-17 STP	46/17
16265	Port of Islands Marina Daybeacon 11	DAYMK MISSING	11430	116-23 STP	17/23
16280	Port of Islands Marina Daybeacon 15	STRUCT DEST	11430	116-23 STP	17/23
16305	Port of Islands Marina Daybeacon 24	OFF STA/TRUB	11430	408-21 STP	43/21
16305	Port of Islands Marina Daybeacon 24	STRUCT DEST/TRUB	11430	408-21 STP	43/21
16310	Port of Islands Marina Daybeacon 26	STRUCT DEST	11430	1175-17 STP	46/17
16380	Port of Islands Marina Daybeacon 42	STRUCT DEST/HAZ NAV	11430	349-18 STP	19/18
16390	Port of Islands Marina Daybeacon 44	STRUCT DEST	11430	1175-17 STP	46/17
16505	Blackwater River Daybeacon 10	DAYMK MISSING	11430	1175-17 STP	46/17
16510	Blackwater River Daybeacon 11	STRUCT DEST/HAZ NAV	11430	1174-17 STP	46/17
16520	Blackwater River Daybeacon 13	STRUCT DEST	11430	134-23 STP	17/23
16530	Blackwater River Daybeacon 15	STRUCT DEST	11430	134-23 STP	17/23
16555	Blackwater River Daybeacon 22	STRUCT DEST	11430	134-23 STP	17/23
16565	Blackwater River Daybeacon 24	STRUCT DEST/HAZ NAV	11430	560-20 STP	38/20
16715	Caxambas Bay Daybeacon 11	DAYMK MISSING		586-18 STP	28/18
16790	Horrs Island North Channel Daybeacon	STRUCT DEST/HAZ NAV	11430	086-23 STP	12/23
16790.01	8 Snook Hole Channel Daybeacon 1	STRUCT DEST	11430	1175-17 STP	46/17
16790.04	Snook Hole Channel Daybeacon 4	STRUCT DEST/HAZ NAV	11430	1174-17 STP	46/17
16792.1	Cape Romano Channel Daybeacon 4	STRUCT DEST	11430	1175-17 STP	46/17
16793	Cape Romano Channel Daybeacon 17	DAYMK MISSING	11430	1175-17 STP	44/19
16830	Big Marco River Daybeacon 12	DAYMK MISSING	11430	1238-17 STP	49/17
16835	Moran's Marina Channel Daybeacon 1	DAYMK MISSING	11430	122-22 STP	14/22
16840	, Moran's Marina Channel Daybeacon 2	DAYMK MISSING	11430	123-22 STP	14/22
16845	, Moran's Marina Channel Daybeacon 3	DAYMK MISSING	11430	130-23 STP	17/23
16855	Big Marco River Daybeacon 15	STRUCT DEST/DAYMK MISSING	11430	1238-17 STP	49/17
16860	Big Marco River Daybeacon 16	STRUCT DEST	11430	1238-17 STP	49/17
	-				

16865	Big Marco River Daybeacon 17	DAYMK MISSING	11430	1238-17 STP	49/17
16870	Big Marco River Daybeacon 18	DAYMK MISSING	11430	1238-17 STP	49/17
16875	Big Marco River Daybeacon 20	DAYMK MISSING	11430	1238-17 STP	49/17
16880	Big Marco River Daybeacon 21	DAYMK MISSING	11430	1238-17 STP	49/17
16885	Big Marco River Daybeacon 22	DAYMK MISSING	11430	1238-17 STP	49/17
16900	Big Marco River Daybeacon 26	STRUCT DEST/HAZ NAV	11430	328-19 STP	49/17
16901.1	Addison Bay Daybeacon 1	STRUCT DEST	11430	130-23 STP	17/23
16901.4	Addison Bay Daybeacon 4	STRUCT DEST/HAZ NAV	11430	484-20 STP	28/20
16917	Caxambas Breakwater North	STRUCT DEST	11430	116-23 STP	18/23
16918	Obstruction Daybeacon Caxambas Breakwater South Obstruction Light	LT EXT	11430	116-23 STP	17/23
16918.5	Caxambas Breakwater South	DAYMK MISSING	11430	116-23 STP	17/23
16961	Obstruction Daybeacon South Point North Obstruction Daybeacon	STRUCT DEST/HAZ NAV	11430	097-23 STP	14/23
16962	South Point S. Obstruction Daybeacon	STRUCT DEST/HAZ NAV	11430	096-23 STP	14/23
16986	Royal Marco Point North Obstruction Daybeacon	STRUCT DEST		098-23 STP	14/23
16987	Royal Marco Point S. Obst. Daybeacon	STRUCT DEST	11430	099-23 STP	14/09
17014	Collier Bay Daybeacon 6	STRUCT DEST/HAZ NAV	11430	085-23 STP	13/23
17087	Big Marco Pass Obstruction Daybeacon A	STRUCT DEST	11430	100-23 STP	14/23
17087.1	Big Marco Pass Obstruction Daybeacon B	STRUCT DEST	11430	1126-19 STP	50/19
17087.2	Big Marco Pass Obstruction Daybeacon C	STRUCT DEST	11430	099-22 STP	11/22
17087.4	Big Marco Pass Obstruction Light E	STRUCT DEST	11430	101-23 STP	14/23
17135	Isles Of Capri Daybeacon 8	STRUCT DEST	11430	1290-17 STP	51/17
17667	Naples Yacht Club Daybeacon 5	DAYMK MISSING	11430	112-21 STP	13/21
17667.1	Naples Yacht Club Daybeacon 7	DAYMK MISSING	11430	111-21 STP	13/21
17700	Doctors Pass Light DP	LT EXT	11430	477-21 STP	48/21
17770	Doctors Pass Daybeacon 16	STRUCT DEST	11430	547-18 STP	26/18
17877	Water Turkey Bay Daybeacon 13	DAYMK DMGD	11427	142-21 STP	14/21
17910	Barefoot Boat Club Daybeacon 8	STRUCT DEST/HAZ NAV	11430	759-14 STP	32/14
17920	Barefoot Boat Club Daybeacon 12	STRUCT DEST	11430	420-19 STP	17/19
17975	Big Carlos Pass Lighted Buoy 1	MISSING	11427	047-23 STP	07/23
17976	Big Carlos Pass Buoy 2	MISSING	11427	048-23 STP	07/23
17977	Big Carlos Pass Buoy 3	MISSING	11427	049-23 STP	07/23
17980	Big Carlos Pass Buoy 4	MISSING	11427	050-23 STP	07/23
17985	Big Carlos Pass Buoy 5	MISSING	11427	046-23 STP	07/23
18068.1	Port Sanibel Marina Daybeacon 12	HAZ NAV/DAYMK MISSING	11472	327-21 STP	31/21
18069.3	Port Sanibel Marina Daybeacon 26	DAYMK MISSING	11427	1166-16 STP	45/16
18069.5	Port Sanibel Marina Daybeacon 30	DAYMK DMGD	11427	320-21 STP	31/21
18069.7	Port Sanibel Marina Daybeacon 33	DAYMK MISSING	11427	1166-16 STP	45/16
18069.98	Port Sanibel Marina Daybeacon 42	DAYMK MISSING	11427	1166-16 STP	45/16
18160	Hurricane Bay Marina West Channel Daybeacon 7	STRUCT DEST/HAZ NAV	11427	446-21 STP	45/21
18215	Siesta Isles Daybeacon 4	STRUCT DEST	11427	544-21 STP	01/22
18296.1	Matanzas Harbor Channel Daybeacon 3	STRUCT DEST/HAZ NAV	11427	090-21 STP	10/21
18296.3	Matanzas Harbor Channel Daybeacon 5	STRUCT DEST	11427	919-19 STP	41/19
18725	North Estero Bay Daybeacon 63	STRUCT DEST/TRUB	11427	113-21 STP	13/21
18835	Mullock Creek Daybeacon 13	STRUCT DEST/HAZ NAV	11427	118-21 STP	13/21
18995.01	Estero Pointe Channel Daybeacon 3	DAYMK MISSING	11427		02/08

191	150	South Estero Bay Daybeacon 12	STRUCT DEST/HAZ NAV	11427	108-21 STP	13/21
195	550	South Estero Bay Daybeacon 37	STRUCT DEST	11427	659-20 STP	48/20
195	585	South Estero Bay Daybeacon 45	STRUCT DEST	11427	093-23 STP	13/23
197	786.2	Coconut Jacks Daybeacon 5	STRUCT DEST	11427	026-23 STP	04/23
200	000	Burnt Store Marina Light 2	LT EXT	11425	1037-15 STP	40/15
200	015	Burnt Store Marina Daybeacon 5	STRUCT DMGD	11425	1305-17 STP	52/17
20	310	Alligator Creek Daybeacon 24	STRUCT DEST	11426	178-23 STP	21/23
203	355	Upper Myakka River Daybeacon A	STRUCT DEST/HAZ NAV	11426	005-22 STP	01/22
203	360	Upper Myakka River Daybeacon B	HAZ NAV/DAYMK MISSING	11426	143-21 STP	14/21
203	365	Upper Myakka River Daybeacon 1	DAYMK MISSING	11426	496-19 STP	20/19
204	455	Ponce De Leon Park Channel	STRUCT DEST	11426	232-20 STP	11/20
204	470	Daybeacon 4 Ponce De Leon Park Channel Light 9	LT EXT	11426	231-20 STP	11/20
204	474.5	Ponce de Leon Park Channel	STRUCT DEST	11425	273-21 STP	26/21
205	500	Daybeacon 18 Isles Channel Light 2	LT EXT	11426		10/14
209	981.9	Manchester Waterway Daybeacon 17	STRUCT DEST	11426	346-22 STP	38/22
209	990	Countryman Waterway Channel	DAYMK MISSING	11426	579-17 STP	21/17
209	997	Daybeacon 3 Countryman Waterway Channel	STRUCT DEST	11426	222-22 KWT	25/22
210	020	Daybeacon 6 Sunrise Waterway Daybeacon 2	STRUCT DEST/HAZ NAV	11426	583-17 STP	22/17
	020 056.8	Spring Lake Waterway Daybeacon 21	STRUCT DEST/HAZ NAV	11426	153-22 STP	17/22
	210	Peace River (North Section) Daybeacon	OFF STA	11426	1070-19 STP	48/19
	215	7 Peace River (North Section) Daybeacon	OFF STA	11426	1070-19 STP	48/19
	225	9 Peace River (North Section) Daybeacon	OFF STA	11426	1072-19 STP	48/19
213	357	11 Stump Pass Buoy 5	OFF STA	11425	262-22 STP	29/22
	390	Stump Pass Budy 5 Stump Pass Marina Daybeacon 2	STRUCT DEST/HAZ NAV	11425	503-21 STP	50/21
	395	Stump Pass Marina Daybeacon 2 Stump Pass Marina Daybeacon 3	STRUCT DEST/HAZ NAV	11425	503-21 STP	50/21
	400	Stump Pass Marina Daybeacon 4	STRUCT DEST	11425	232-19 STP	11/19
	456	Dona Bay Channel Daybeacon 10	STRUCT DEST/HAZ NAV	11425	582-20 STP	42/20
	500.7	Big Sarasota Pass Buoy 7	MISSING	11425	172-21 STP	17/21
	510.5	Big Sarasota Pass Daybeacon 11A	OFF STA		357-19 STP	16/19
	510.5 547	Plymouth Harbor East Obstruction	STRUCT DEST/HAZ NAV	11425	182-21 STP	17/21
21.	517	Daybeacon		11125	102 21 511	·
	547.1	Plymouth Harbor West Obstruction Daybeacon	STRUCT DEST/HAZ NAV	11425	174-21 STP	17/21
21	555.1	South Lido North Obstruction Daybeacon	STRUCT DEST/HAZ NAV	11425	178-21 STP	17/21
215	555.2	South Lido South Obstruction Daybeacon	STRUCT DEST/HAZ NAV	11425	177-21 STP	17/21
215	570.1	North Siesta Key Daybeacon 1	STRUCT DEST	11425	163-22 STP	18/22
215	577	Big Sarasota Pass Daybeacon 18	STRUCT DEST/HAZ NAV	11425	164-22 STP	18/22
216	560	Country Club Shores Daybeacon 2	DAYMK MISSING	11425	242-19 STP	11/19
216	665	Country Club Shores Daybeacon 4	DAYMK DMGD	11425	448-21 STP	46/21
217	701	Anglers Club Reef Daybeacon AC	STRUCT DEST	11425		18/22
217	710	City Island Breakwater Light	STRUCT DEST	11425	182-21 STP	48/21
217	752	Sarasota Basin Obstruction Light A	STRUCT DEST	11425	243-19 STP	11/19
	754	Sarasota Basin Obstruction Daybeacon B	STRUCT DEST	11425	244-19 STP	11/19
	047.3	Holiday Inn Marina Daybeacon 3	STRUCT DEST	11425	156-22 STP	18/22
220	047.7	Holiday Inn Marina Daybeacon 6	STRUCT DEST	11425	155-22 STP	18/22
22:	105.2	Tidewater Preserve Marina Daybeacon 2	STRUCT DEST	11415	295-22 STP	33/22

22110					20/22
22110	Colony Cove Daybeacon 2	STRUCT DEST/TRUB		351-22 STP	39/22
22425	Tampa Bay Skyway Pier Southeast Light	LT EXT	11411	993-18 STP	42/18
22430	Tampa Bay Skyway Pier Northeast Light	LT EXT	11411	994-18 STP	42/18
22635	Cockroach Bay Channel Daybeacon 2	HAZ NAV/DAYMK MISSING	11416	483-22 STP	42/22
22665	Cockroach Bay Channel Daybeacon 8	DAYMK MISSING	11416	485-22 STP	42/22
22680	Cockroach Bay Channel Daybeacon 11	DAYMK MISSING	11416	482-22 STP	42/22
22696	Cockroach Bay Channel Daybeacon 15	STRUCT DEST	11416	484-22 STP	42/22
22698.2	Shell Point Daybeacon 3	STRUCT DEST	11416	524-22 STP	44/22
22698.6	Shell Point Daybeacon 7	STRUCT DEST	11416	069-23 STP	10/23
23454	Tampa Yacht & Country Club	STRUCT DEST	11416	524-21 STP	51/21
23515	Daybeacon 4 Hookers Point North Warning Daybeacon	STRUCT DEST/HAZ NAV	11416	042-21 STP	06/21
23525	Bulk Liquid Cargo Dolphin 2 Obstruction Light	LT EXT	11416	228-13 STP	11/13
23530	Bulk Liquid Cargo Dolphin 4 Obstruction Light	STRUCT DEST	11416	615-20 STP	46/20
23605	Port Sutton Light	STRUCT DEST	11416	230-13 STP	11/13
23610	Marathon Petroleum West Light	LT EXT	11416		44/10
23814	Rattlesnake Channel Daybeacon A	DAYMK IMCH	11416		05/19
23814.1	Westshore Yacht Club Light 2	STRUCT DEST	11416	689-20 STP	50/20
23814.2	Westshore Yacht Club Daybeacon 4	STRUCT DEST	11416	322-17 STP	13/17
23950.5	Old Tampa Bay Pipeline West Light	STRUCT DEST/HAZ NAV	11416	680-20 STP	49/20
24055	Bridgeview Channel Daybeacon 4	STRUCT DEST	11416	442-07 STP	12/04
24190	Dana Shores Daybeacon 5	STRUCT DEST	11416	609-20 STP	45/20
24275	Bay Crest Daybeacon 5	DAYMK MISSING	11416	498-21 STP	49/21
24505	Little Harbor Channel Daybeacon 4	STRUCT DEST	11416	385-21 STP	39/21
24515	Little Harbor Channel Daybeacon 7	STRUCT DEST	11416	487-22 STP	42/22
24570	Little Harbor Marina Daybeacon 3	STRUCT DEST	11416	397-21 STP	40/21
24585	Little Harbor Marina Daybeacon 6	HAZ NAV/DAYMK MISSING	11416	486-22 STP	42/22
24605	Cabbage Creek Daybeacon 5	STRUCT DEST		398-21 STP	40/21
24606.2	Simmons Park Channel Daybeacon 3	HAZ NAV/DAYMK MISSING	11412	480-22 STP	42/22
24606.3	Simmons Park Channel Daybeacon 4	STRUCT DEST/HAZ NAV	11412	104-22 STP	12/22
24607.2	Simmons Park Channel Daybeacon 13	STRUCT DEST	11412	012-22 STP	02/22
24625	Apollo Beach Daybeacon 4	DAYMK DMGD	11416	272-22 STP	30/22
24643	Apollo Beach Daybeacon 9	STRUCT DEST	11416	268-22 STP	30/22
24675	North Apollo Beach Daybeacon 4	STRUCT DEST	11416	264-21 STP	25/21
24740	Point Pinellas Daybeacon 1	HAZ NAV/STRUCT DMGD	11415	226-21 STP	22/21
24745	Point Pinellas Daybeacon 3	STRUCT DEST/HAZ NAV	11416	450-20 STP	26/20
24765	Little Bayou Approachroach Daybeacon 3	DAYMK MISSING	11416	216-17 STP	08/17
24780	Little Bayou Approachroach Daybeacon 9	STRUCT DEST	11416	763-19 STP	31/19
24835	Coquina Key Cut Daybeacon 3	STRUCT DEST/HAZ NAV	11415	636-19 STP	26/19
25009.1	St. Petersburg Mooring Field Buoy B	MISSING	11415	452-20 STP	26/20
25009.2	St. Petersburg Mooring Field Buoy C	MISSING	11415	764-19 STP	31/19
25020.2	Snell Isle Daybeacon 4	STRUCT DEST/HAZ NAV	11416	103-21 STP	12/21
25021	Coffee Pot Bayou Daybeacon 1	STRUCT DEST	11416	325-22 STP	37/22
25025	Smacks Bayou Daybeacon 1	STRUCT DEST	11416	570-22 STP	48/22
25025.2	Smacks Bayou Daybeacon 3	STRUCT DEST	11416	263-21 STP	25/21
25025.5	Smacks Bayou Daybeacon 6	DAYMK MISSING	11416	571-22 STP	48/22
25025.6	Smacks Bayou Daybeacon 8	STRUCT DEST	11416	328-22 STP	37/22

25025.7	Smacks Bayou Daybeacon 10	STRUCT DEST/HAZ NAV	11416	220-21 STP	22/21
25025.9	Smacks Bayou Daybeacon 13	STRUCT DEST	11416	453-20 STP	26/20
25026	Smacks Bayou Daybeacon 14	HAZ NAV/DAYMK MISSING	11416	300-22 STP	34/22
25026.1	Smacks Bayou Daybeacon 15	DAYMK MISSING	11416	329-22 STP	37/22
25026.2	Smacks Bayou Daybeacon 16	DAYMK MISSING	11416	330-22 STP	37/22
25031	Shore Acres Daybeacon 2	STRUCT DEST	11416	766-19 STP	31/19
25032	Shore Acres Daybeacon 4	DAYMK MISSING	11416	331-22 STP	37/22
25033	Shore Acres Daybeacon 5	STRUCT DEST/HAZ NAV	11416	100-21 STP	12/21
25033.5	Shore Acres Daybeacon 6	STRUCT DEST	11416	493-22 STP	42/22
25040	Bayou Grande Channel Daybeacon 2	STRUCT DEST	11416	258-21 STP	24/21
25045	Bayou Grande Channel Daybeacon 3	DAYMK DMGD	11416	333-22 STP	37/22
25065	Bayou Grande Channel Daybeacon 9	STRUCT DEST	11416	298-22 STP	33/22
25105	Bayou Grande Channel Daybeacon 21	DAYMK MISSING	11416	334-22 STP	37/22
25150	Bayou Grande Channel Daybeacon 30	STRUCT DEST	11416	274-22 STP	30/22
25155	Bayou Grande Channel Daybeacon 31	DAYMK MISSING	11416	335-22 STP	37/22
25260.2	Mobel Americana Channel Daybeacon 3	DAYMK MISSING	11416	479-20 STP	27/20
25265	Tanglewood Channel Daybeacon 1	STRUCT DEST	11416	477-20 STP	27/20
25335	Mullet Key Bayou East Channel	STRUCT DEST	11415	301-22 STP	35/22
	Daybeacon 2				
25650	Big Bird Key Daybeacon 1	STRUCT DEST	11411	382-19 STP	16/19
25910	Dunedin Pass Daybeacon 18	STRUCT DEST/HAZ NAV	11411	527-21 STP	51/21
25980	Hurricane Pass Light 2	STRUCT DEST	11411	441-21 STP	45/21
25990	Hurricane Pass Daybeacon 4	MISSING/TRUB	11411	050-23 STP	07/23
25990	Hurricane Pass Daybeacon 4	STRUCT DEST/HAZ NAV/TRUB	11411	312-21 STP	30/21
25995	Hurricane Pass Buoy 5	OFF STA	11411	554-22 STP	46/22
25997	Hurricane Pass Daybeacon 5A	STRUCT DEST/HAZ NAV	11411	294-22 STP	33/22
26000	Hurricane Pass Buoy 6	OFF STA	11411	555-22 STP	46/22
26410	Gulf Harbors South Channel Light 1	LT EXT		420-21 STP	42/21
26451.8	Sea Forest Cut Channel Daybeacon 9	STRUCT DEST/HAZ NAV	11411	1047-19 STP	47/19
26453	Upper Cross Bayou Daybeacon 1	STRUCT DEST	11411	267-22 STP	29/22
26460	Gulf Harbors North Channel Light 2	STRUCT DEST	11411	366-21 STP	36/21
26500	Gulf Harbors North Channel Daybeacon	STRUCT DEST		145-22 STP	16/22
26765	10 Pithlachascottee River Daybeacon 43	STRUCT DEST		304-22 STP	36/22
26780	Pithlachascottee River Daybeacon 48	STRUCT DEST/HAZ NAV		402-21 STP	42/21
26805	Pithlachascottee River Daybeacon 56	STRUCT DEST		1127-19 STP	50/19
26945	Signal Cove Light 2	LT EXT		490-22 STP	42/22
26955	Signal Cove Daybeacon 4	STRUCT DEST		207-22 STP	, 22/22
27015	Hudson Creek Light 2	LT EXT		185-21 STP	18/21
27030	Hudson Creek Daybeacon 5	STRUCT DEST/TRDBN		225-21 STP	22/21
27040	Hudson Creek Daybeacon 7	STRUCT DEST/HAZ NAV/TRUB		243-22 STP	27/22
27085	Hudson Creek Daybeacon 20	STRUCT DEST/TRUB		168-23 STP	19/23
27095	Hudson Creek Daybeacon 23	STRUCT DEST		229-21 STP	22/21
27110	Hudson Beach Park Daybeacon 1	STRUCT DEST		269-22 STP	30/22
27150	Sea Pines Channel Daybeacon 3	STRUCT DEST/HAZ NAV		168-21 STP	17/21
27310	Aripeka Daybeacon 7	STRUCT DEST/HAZ NAV		242-22 STP	27/22
27510	Hernando Beach Channel Daybeacon	STRUCT DEST/TAZ NAV		137-23 STP	16/23
27010	22	STRUCT DEST		13/-23 214	10/23
27630.5	Hernando Beach Channel Daybeacon 27	STRUCT DEST/HAZ NAV		184-22 STP	19/22
27705	Hernando Beach Channel Daybeacon 44	STRUCT DEST		136-23 STP	16/23

28953.2	Crystal River Daybeacon 28	STRUCT DEST/HAZ NAV		254-22 STP	28/22
28960	Florida Power Corporation Channel Light 3	LT IMCH/DAYMK MISSING		539-16 STP	19/16
28965	Florida Power Corporation Channel Light 4	LT IMCH/DAYMK MISSING		539-16 STP	19/16
29020	Florida Power Corporation Channel	LT IMCH		539-16 STP	19/16
29075	Light 17 Florida Power Corporation Channel Light 32	STRUCT DEST/HAZ NAV		037-23 STP	05/23
29150	Florida Power Corporation Channel Light 47	LT IMCH		539-16 STP	19/16
29155	Florida Power Corporation Channel	LT IMCH		539-16 STP	19/16
29665	Light 48 Waccasassa Bay And River Daybeacon 5	STRUCT DEST		107-17 STP	06/17
29675	9 Waccasassa Bay And River Daybeacon	STRUCT DEST		107-17 STP	06/17
29680	Waccasassa Bay And River Daybeacon	STRUCT DMGD		107-17 STP	06/17
29685	Waccasassa Bay And River Daybeacon 13	STRUCT DEST		107-17 STP	06/17
29690	Waccasassa Bay And River Daybeacon 15	STRUCT DEST		107-17 STP	06/17
29695	Waccasassa Bay And River Daybeacon	STRUCT DMGD		107-17 STP	06/17
29705	Waccasassa Bay And River Daybeacon 21	STRUCT DEST		107-17 STP	06/17
29710	Waccasassa Bay And River Daybeacon 23	DAYMK DMGD		107-17 STP	06/17
29720	Waccasassa Bay And River Daybeacon 25	STRUCT DEST		107-17 STP	06/17
29725	Waccasassa Bay And River Daybeacon 27	DAYMK MISSING/STRUCT DMGD		107-17 STP	06/17
29735	Waccasassa Bay And River Daybeacon 30	STRUCT DEST/HAZ NAV			42/16
29740	Waccasassa Bay And River Daybeacon 32	STRUCT DMGD		107-17 STP	06/17
30245	Suwannee River Mcgriff Pass Daybeacon 28	STRUCT DEST			20/14
30736.4	Bahia De San Juan FAD Lighted Buoy E	MISSING	25668	196-18 SJN	33/18
30736.5	Bahia De San Juan FAD Lighted Buoy F	MISSING	25668	197-18 SJN	33/18
30825	Tmt Outer Dolphin Obstruction Light	LT EXT	25670	231-07 SJN	36/07
30830	Tmt Middle Dolphin Obstruction Light	LT EXT	25670	320-05 SJN	47/05
30920	Isla Grande Pier 16 Southeast Light	LT EXT	25670	046-19 SJN	34/19
31180	Punta Gorda East Jetty Light	STRUCT DEST	25667	013-21 SJN	18/21
31185	Punta Gorda West Jetty Light	STRUCT DEST	25667	013-21 SJN	18/21
31190	Punta Gorda East Seawall Light	STRUCT DEST	25663	013-21 SJN	18/21
31195	Punta Gorda West Seawall Light	STRUCT DEST	25663	013-21 SJN	18/21
31240	Isleta Marina Pier A Light	LT EXT	25667		17/17
31245	Isleta Marina Pier B Light	LT EXT	25667		17/17
31250	Isleta Marina Pier C Light	LT EXT	25667		17/17
31255	Isleta Marina Pier D Light	LT EXT	25667	188-11 SJN	, 31/11
31275	Isla Palominos Marina Buoy 2	MISSING	25667	087-13 SJN	22/13
31290	Isla Palominos Marina Buoy 5	OFF STA	25667	014-23 SJN	12/23
31335.1	Puerto Del Ray North Channel Lighted	OFF STA	25663	237-13 SJN	50/13
31590	Buoy 6 Vieques Naval Pier Light (2)	LT EXT	25664	085-16 SJN	18/16
31595	Vieques Naval Breakwater Light	LT EXT	25664	084-16 SJN	18/16
31683	North St Thomas Lighted Buoy H	OFF STA	25640	088-17 SJN	13/17
31745	Puerto Yabucoa Channel Range Front	LT EXT/STRUCT DMGD	25661	500 17 0511	40/17
51, 15	Light		25001		.0, 17

21750	Duarte Vahuese Channel Dange Dear		25661		40/17
31750	Puerto Yabucoa Channel Range Rear Light	LT EXT/STRUCT DMGD	25661		40/17
31805	Las Mareas Lighted Buoy LM	LT EXT	25677	019-20 SJN	22/20
31810	Las Mareas Range Front Light	LT EXT	25677	019-20 SJN	22/20
31815	Las Mareas Range Rear Light	LT EXT	25677	019-20 SJN	22/20
31820	Las Mareas Lighted Buoy 1	OFF STA/LT EXT	25677	019-20 SJN	22/20
31825	Las Mareas Lighted Buoy 2	MISSING	25677	001-21 SJN	22/20
31830	Las Mareas Light 3	LT EXT/TRLB	25667	019-20 SJN	22/20
31830	Las Mareas Light 3	MISSING/TRLB	25667	020-21 SJN	28/21
31835	Las Mareas Light 4	LT EXT	25667	019-20 SJN	22/20
31840	Las Mareas Articulated Light 5	LT EXT	25667	019-20 SJN	22/20
31845	Las Mareas Light 6	LT EXT	25677	019-20 SJN	22/20
31850	Las Mareas Pier Light (3)	LT EXT	25667	019-20 SJN	22/20
31890	Aguirre Power Plant Lighted Buoy 1	OFF STA			16/19
31895	Aguirre Power Plant Lighted Buoy 2	OFF STA			16/19
31900	Aguirre Power Plant Lighted Buoy 3	OFF STA			16/19
31905	Aguirre Power Plant Lighted Buoy 4	OFF STA			16/19
31910	Aguirre Power Plant Lighted Buoy 5	OFF STA			16/19
31915	Aguirre Power Plant Lighted Buoy 6	OFF STA			16/19
31920	Aguirre Power Plant Lighted Buoy 8	OFF STA			16/19
31927	Ponce Yacht & Fishing Club Special	MISSING	25683		15/19
21212	Purpose Buoy A				15/10
31940	Rio Bucana East Jetty Light	STRUCT DEST	25683		15/19
31985	Ponce Harbor Pier Obstruction Lights (4)	STRUCT DMGD	25683		15/19
32030	Bahia De Tallaboa Light 7A	LT EXT	25681	023-10 SJN	08/10
32150	Ppg Industries Lighted Buoy 1	MISSING	25681	004-21 SJN	08/21
32155	Ppg Industries Lighted Buoy 2	MISSING	25681	004-21 SJN	08/21
32160	PPG Industries Lighted Buoy 3	OFF STA	25681	222-18 SJN	19/18
32401	CariCOOS Wave Buoy D	ADRIFT	25671		40/17
32425	Redhook Bay Buoy 2	OFF STA		268-18 SJN	52/18
32626.2	Water Island Channel Lighted Buoy 3	LT EXT	25649	162-15 SJN	39/15
32680	Johnson Reef Buoy JA	OFF STA		068-15 SJN	21/15
32680.1	Johnson Reef Lighted Buoy JB	LT EXT/DAYMK IMCH		207-08 SJN	34/08
32680.3	Johnson Reef Lighted Buoy JD	LT EXT		204-15 SJN	46/15
32785	Cruz Bay Buoy 2	OFF STA		230-17 SJN	37/17
32950	Christiansted Schooner Channel	OFF STA/LT EXT		031-17 SJN	01/17
32955	Lighted Buoy 5 Christiansted Schooner Channel	LT EXT		028-17 SJN	01/17
52955	Lighted Buoy 6			020-17 3510	01/17
32965	Christiansted Schooner Channel	BUOY DMGD		005-21 SJN	08/21
32980	Lighted Buoy 7 Christiansted Schooner Channel	LT EXT		029-17 SJN	01/17
	Lighted Buoy 10				
32985	Christiansted Schooner Lighted Buoy 11	LT EXT		030-17 SJN	01/17
33000	Devcon International Channel Buoy 2	OFF STA		020-20 SJN	23/20
33005	Devcon International Channel Buoy 3	OFF STA		031-22 SJN	36/22
33015	Devcon International Channel Buoy 5	OFF STA		012-17 SJN	04/17
33053	North Lang Bank Fad Lighted Buoy B	OFF STA	25641	030-09 SJN	07/09
33200	Lime Tree Bay Port Basin Light 15	STRUCT DEST	25641	182-18 SJN	31/18
33210	Krause Lagoon Channel Entrance	TRLB	25641	174-16 SJN	42/16
35015	Lighted Buoy 1 Dawhoo Fishing Pier Obstruction Light	STRUCT DMGD	11510	200 11 CUA	20/11
22012			11518	208-11 CHA	30/11

35235	Parrot Creek Daybeacon 3	STRUCT DEST	11518	051-22 CHA	07/22
35420	Marsh Harbor Marina Daybeacon 3	DAYMK MISSING	11518		18/19
35425	Marsh Harbor Marina Daybeacon 4	DAYMK MISSING	11518	126-13 CHA	19/13
35430	Marsh Harbor Marina Daybeacon 5	DAYMK MISSING	11518		18/19
35585	Trenchards Inlet Tide Gauge Daybeacon	DAYMK IMCH	11516		03/04
35590	Station Creek West Tide Gauge Daybeacon	Status Unreported	11516		03/04
35600	Parris Island Fish Haven Buoy	MISSING	11507	277-20 CHA	52/20
35629.1	Ribaut Island Dock Light A	LT EXT	11507		04/05
35629.3	Ribaut Island Dock Light C	LT EXT	11507		04/05
35630	Ribaut Island Dock Light G	LT EXT	11507		04/05
35815.5	Braddock Cove Creek Jetty Light	LT IMCH	11516	277-20 CHA	52/20
36229	Delegal Creek Channel Light 1	STRUCT DEST	11507	234-21 CHA	45/21
36230	Delegal Creek Channel Buoy 2	MISSING	11507	235-21 CHA	45/21
36233	Delegal Creek Channel Buoy 4	OFF STA	11507	082-23 CHA	16/23
36241.1	Delegal Creek Channel Light 8	LT EXT	11507		39/15
36360	Fort Mcallister Fishing Pier Light	LT EXT		277-20 CHA	52/20
36500	Timmons Reef E Obstruction Daybeacon	STRUCT DEST		277-20 CHA	52/20
37140	Jove Creek Northwest Obstruction Daybeacon	DAYMK DMGD	11506	182-14 CHA	27/14
38834	Fdot Villano Bridge South Breasting Light	LT EXT	11485	208-18 JAX	49/18
38845	Camachee Cove Range Front Light	LT EXT	11485	060-14 JAX	08/14
38915	Salt Run Daybeacon 1	STRUCT DEST	11485	265-21 JAX	49/21
38930	Salt Run Daybeacon 4	STRUCT DEST	11485	159-20 JAX	36/20
38940	Salt Run Daybeacon 6	DAYMK DMGD	11485	002-19 JAX	02/19
38945	Salt Run Daybeacon 7	STRUCT DMGD	11485	033-22 JAX	10/22
38965	Salt Run Daybeacon 11	STRUCT DEST/HAZ NAV	11485	032-23 JAX	09/23
39052	FDOT Bridge Of Lions North Breasting Light	LT EXT	11485	206-18 JAX	49/18
39052	FDOT Bridge Of Lions North Breasting Light	LT IMCH	11485	137-14 JAX	19/14
39053	FDOT Bridge Of Lions C Breasting Light	LT IMCH	11485	138-14 JAX	19/14
39053	FDOT Bridge Of Lions C Breasting Light	LT IMCH	11485	206-18 JAX	49/18
39054	FDOT Bridge Of Lions South Breasting Light	LT EXT	11485	206-18 JAX	49/18
39054	FDOT Bridge Of Lions South Breasting Light	LT IMCH	11485	139-14 JAX	19/14
39080	Fish Island Marina Daybeacon 1	DAYMK MISSING	11485	136-19 JAX	25/19
39715	Marina Bay Channel Daybeacon 4	STRUCT DEST	11485	219-21 JAX	37/21
39908	Ormond Beach Daybeacon 1	DAYMK MISSING	11485	165-17 JAX	28/17
39910	Ormond Beach Daybeacon 2	DAYMK MISSING	11485	165-17 JAX	28/17
39915	Ormond Beach Daybeacon 3	DAYMK MISSING	11485	165-17 JAX	28/17
39920	Ormond Beach Daybeacon 4	DAYMK MISSING	11485	165-17 JAX	28/17
39925	Ormond Beach Daybeacon 5	DAYMK MISSING	11485	165-17 JAX	28/17
39930	Ormond Beach Daybeacon 6	DAYMK MISSING	11485	165-17 JAX	28/17
39935	Ormond Beach Daybeacon 7	DAYMK MISSING	11485	165-17 JAX	28/17
39940	Ormond Beach Daybeacon 8	DAYMK MISSING	11485	165-17 JAX	28/17
39945	Ormond Beach Daybeacon 9	DAYMK MISSING	11485	165-17 JAX	28/17
40055	Halifax Harbor Daybeacon 1	DAYMK MISSING	11485	140-19 JAX	25/19
40135	Boat Works Channel Daybeacon 2	DAYMK MISSING	11485	073-19 JAX	16/19
40140	Boat Works Channel Daybeacon 3	DAYMK MISSING	11485	252-20 JAX	51/20

2	40145	Boat Works Channel Daybeacon 4	DAYMK MISSING	11485	249-20 JAX	51/20
2	40150	Boat Works Channel Daybeacon 5	DAYMK MISSING	11485	073-19 JAX	16/19
2	40160	Boat Works Channel Daybeacon 7	DAYMK DMGD	11485	250-20 JAX	51/20
2	40170	Boat Works Channel Daybeacon 9	STRUCT DEST	11485	251-20 JAX	51/20
2	40250	Matthews Marina Daybeacon 1	STRUCT DEST	11485	069-19 JAX	16/19
2	40250	Matthews Marina Daybeacon 1	STRUCT DEST	11485	414-12 JAX	47/12
2	40255	Matthews Marina Daybeacon 2	STRUCT DEST	11485	248-20 JAX	51/20
2	40260	Matthews Marina Daybeacon 3	DAYMK IMCH	11485	070-19 JAX	15/19
2	40270	Matthews Marina Daybeacon 5	DAYMK MISSING	11485	071-19 JAX	15/19
4	40330	Seven Seas Marina Daybeacon 11	DAYMK MISSING	11485	072-19 JAX	15/19
4	40365	Adventure Yacht Harbor Daybeacon 4	DAYMK MISSING	11485	048-19 JAX	12/19
2	40375	Adventure Yacht Harbor Daybeacon 6	STRUCT DEST	11485	253-20 JAX	51/20
2	40385	Adventure Yacht Harbor Daybeacon 8	DAYMK MISSING	11485	048-19 JAX	12/19
2	40390	Adventure Yacht Harbor Daybeacon 9	DAYMK MISSING	11485	048-19 JAX	12/19
2	40410	Adventure Yacht Harbor Junction Daybeacon	DAYMK IMCH	11485	048-19 JAX	12/19
2	40775	Smyrna Yacht Club Daybeacon 3	DAYMK DMGD	11485	093-13 JAX	14/13
2	41245	Harbor Towne Marina Daybeacon 2	STRUCT DEST	11485	037-20 JAX	09/20
4	41250	Harbor Towne Marina Daybeacon 4	STRUCT DEST	11485		09/20
4	41265	Harbor Towne Marina Daybeacon 9	DAYMK MISSING	11485	039-20 JAX	09/20
2	41295	Riverdeck Channel Daybeacon 1	STRUCT DEST	11485	040-20 JAX	09/20
2	41300	Riverdeck Channel Daybeacon 2	STRUCT DEST	11485	041-20 JAX	09/20
4	41305	Riverdeck Channel Daybeacon 3	STRUCT DEST	11485	042-20 JAX	09/20
4	41310	Riverdeck Channel Daybeacon 4	STRUCT DEST	11485	043-20 JAX	09/20
	41345	Kennedy Yacht Club Channel Daybeacon 1	DAYMK MISSING	11485	033-20 JAX	09/20
2	41350	Kennedy Yacht Club Channel Daybeacon 2	DAYMK MISSING	11485	034-20 JAX	09/20
2	41355	Kennedy Yacht Club Channel Daybeacon 3	DAYMK IMCH	11485		09/20
2	41360	Kennedy Yacht Club Channel Daybeacon 4	DAYMK IMCH	11485	036-20 JAX	09/20
	41365	Kennedy Yacht Club Channel Daybeacon 5	STRUCT DEST	11485	293-19 JAX	51/19
	41375	Kennedy Yacht Club Channel Daybeacon 7	STRUCT DEST	11485	171-17 JAX	29/17
2	41380	Kennedy Yacht Club Channel Daybeacon 8	STRUCT DEST	11485	294-19 JAX	51/19
2	41385	Kennedy Yacht Club Channel Daybeacon 9	STRUCT DEST	11485	295-19 JAX	51/19
2	41390	Kennedy Yacht Club Channel Daybeacon 10	STRUCT DEST	11485	296-19 JAX	51/19
	41445	Orlando Utilities Comission Channel Buoy 2	MISSING	11485	297-19 JAX	51/19
2	41450	Orlando Utilities Comission Channel Buoy 4	MISSING	11485	298-19 JAX	51/19
2	41455	Orlando Utilities Comission Channel Buoy 5	MISSING	11485	044-20 JAX	09/20
	41460	Orlando Utilities Comission Channel Buoy 6	MISSING	11485	299-19 JAX	51/19
	41465	Orlando Utilities Comission Channel Buoy 7	MISSING	11485	300-19 JAX	51/19
	41470 11405	Orlando Utilities Comission Channel Buoy 8 Janes Point Channel Buoy 1	MISSING	11485 11485	301-19 JAX	51/19
	41495 41500	Jones Point Channel Buoy 1 Jones Point Channel Buoy 2	MISSING		045-20 JAX	09/20 09/20
		,		11485	046-20 JAX	
	42135 12140	Indian Cove Marina Daybeacon 2	DAYMK DMGD	11485		40/07 23/22
	42140 12150	Indian Cove Marina Daybeacon 3	DAYMK DMGD	11485	087-22 JAX	23/22
2	42150	Indian Cove Marina Daybeacon 5	DAYMK DMGD	11485	088-22 JAX	23/22

42160	Indian Cove Marina Daybeacon 7	DAYMK DMGD	11485	090-22 JAX	23/22
42205	Jays Harbor Lights Marina Daybeacon 1	HAZ NAV/DAYMK MISSING	11485	037-21 JAX	05/21
42210	Jays Harbor Lights Marina Daybeacon 2	HAZ NAV/DAYMK DMGD/STRUCT DMGD	11485	038-21 JAX	05/21
42215	Jays Harbor Lights Marina Daybeacon 3	DAYMK MISSING	11485	039-21 JAX	05/21
42220	Jays Harbor Lights Marina Daybeacon 4	HAZ NAV/DAYMK MISSING/STRUCT DMGD	11485	040-21 JAX	05/21
42250	Indian River Yacht Club Race Course Buoy D	MISSING	11485	212-12 JAX	21/12
42254.3	POW-MIA Channel Danger Daybeacon D	DAYMK MISSING	11485	046-21 JAX	05/21
42254.4	POW-MIA Channel Danger Daybeacon E	DAYMK MISSING	11485	047-21 JAX	05/21
42286	Grills Riverside Marina Daybeacon 1	DAYMK DMGD	11485	041-21 JAX	05/21
42286.2	Grills Riverside Marina Daybeacon 3	DAYMK MISSING	11485	042-21 JAX	05/21
42286.3	Grills Riverside Marina Daybeacon 4	DAYMK MISSING	11485	043-21 JAX	05/21
42286.4	Grills Riverside Marina Daybeacon 5	HAZ NAV/DAYMK MISSING	11485	044-21 JAX	05/21
42290	Diamond 99 Marina Daybeacon 1	DAYMK MISSING	11485	150-19 JAX	28/19
42295	Diamond 99 Marina Daybeacon 2	DAYMK IMCH	11485	151-19 JAX	28/19
42300	Diamond 99 Marina Daybeacon 3	DAYMK MISSING	11472	152-19 JAX	28/19
42305	Diamond 99 Marina Daybeacon 4	DAYMK MISSING	11472	153-19 JAX	28/19
42310	Diamond 99 Marina Daybeacon 5	STRUCT DEST	11472	154-19 JAX	28/19
42315	Diamond 99 Marina Daybeacon 6	DAYMK MISSING	11472	155-19 JAX	28/19
42320	Diamond 99 Marina Daybeacon 7	DAYMK MISSING	11472	156-19 JAX	28/19
42325	, Diamond 99 Marina Light 8	STRUCT DEST	11472	157-19 JAX	28/19
42450	Tortoise Island Ctr Channel Daybeacon 2	DAYMK IMCH	11472		28/19
42460	Tortoise Island Center Channel Daybeacon 4	DAYMK IMCH	11472	161-19 JAX	28/19
42460.1	Tortoise Island Center Channel Daybeacon 5	DAYMK IMCH	11472	162-19 JAX	28/19
42460.2	Tortoise Island Center Channel Daybeacon 6	DAYMK IMCH	11472	163-19 JAX	28/19
42460.3	Tortoise Island Center Channel Daybeacon 7	DAYMK IMCH		164-19 JAX	28/19
42460.4	Tortoise Island Center Channel Daybeacon 8	DAYMK IMCH	11472	165-19 JAX	28/19
42463	Tortoise Island Channel Daybeacon 1	STRUCT DEST/HAZ NAV	11472	267-20 JAX	01/21
42492	Manatee Cove Marina Range Rear Light	LT EXT	11476	086-12 JAX	11/12
42611.5	Hospital Cut Daybeacon 6	DAYMK MISSING	11481	131-21 JAX	15/21
42830	Central Avenue Entrance Channel Light 2		11476	232-15 JAX	42/15
42855	Central Avenue Entrance Channel Daybeacon 7	STRUCT DEST	11476	141-14 JAX	19/14
42945	Sandpiper Channel Light 2	LT EXT	11476	134-14 JAX	19/14
43040	Kelly Park Channel Daybeacon 3	STRUCT DEST/HAZ NAV	11476	209-22 JAX	43/22
43045	Kelly Park Channel Daybeacon 4	STRUCT DEST	11476	060-18 JAX	13/18
43050	Kelly Park Channel Daybeacon 5	STRUCT DEST/HAZ NAV	11476	068-23 JAX	15/23
43115	Intracoastal Marina Channel Daybeacon 1	DAYMK MISSING	11476		18/15
43120	Intracoastal Marina Channel Daybeacon 2	STRUCT DMGD	11476	204-13 JAX	29/13
43125	Intracoastal Marina Channel Daybeacon 3	DAYMK MISSING	11476		18/15
43130	Intracoastal Marina Channel Daybeacon 4	STRUCT DEST	11476	124-12 JAX	15/12
43135	Intracoastal Marina Channel Daybeacon 5	DAYMK MISSING	11476	282-14 JAX	44/14
43140	Intracoastal Marina Channel Daybeacon 6	DAYMK MISSING	11476		18/15

43150	Intracoastal Marina Channel Daybeacon 8	DAYMK MISSING	11476		18/15
43155	Intracoastal Marina Channel Daybeacon 9	DAYMK MISSING	11476		18/15
43165	Intracoastal Marina Channel	DAYMK MISSING	11476		18/15
43272.2	Daybeacon 12 Turkey Creek Daybeacon 22	STRUCT DEST	11472	028-19 JAX	09/19
43615	Inlet Marina Daybeacon 1	DAYMK MISSING	11476	187-16 MIA	37/16
43620	Inlet Marina Daybeacon 2	DAYMK MISSING	11476	186-16 MIA	37/16
43625	Inlet Marina Daybeacon 3	DAYMK MISSING	11476	186-16 MIA	37/16
43630	Inlet Marina Daybeacon 4	DAYMK MISSING	11476	186-16 MIA	37/16
43655	Sembler Daybeacon 5	DAYMK MISSING	11476	194-16 MIA	39/16
43685.1	Channel 68 Marina Daybeacon 1	STRUCT DEST/HAZ NAV	11472	188-16 MIA	37/16
43685.2	(Abandoned) Channel 68 Marina Daybeacon 2 (Abandoned)	STRUCT DEST	11472	188-16 MIA	37/16
43685.6	(Abandoned) Channel 68 Marina Daybeacon 6 (Abandoned)	STRUCT DEST	11472	188-16 MIA	37/16
43720	River Run Daybeacon 5	DAYMK MISSING	11472		38/16
44015	Loggerhead Marina Daybeacon 10	DAYMK MISSING	11472	176-16 MIA	42/16
44245	Vero Marine Center Buoy 8A	MISSING	11476	275-12 MIA	39/12
44250	Vero Marine Center Buoy 8B	MISSING	11476	276-12 MIA	39/12
44945	Queens Cove Daybeacon 10	STRUCT DEST/HAZ NAV	11476	199-16 MIA	42/16
44985	Village Marina Daybeacon 2	STRUCT DEST	11476	112-16 MIA	22/16
45035	Riverside Marina (Ft. Pierce) Daybeacon 1	STRUCT DEST	11476	113-16 MIA	22/16
45050	Riverside Marina(Ft. Pierce) Daybeacon 4	DAYMK IMCH	11476	114-16 MIA	22/16
45055	Riverside Marina(Ft. Pierce) Daybeacon 5	STRUCT DEST	11476	115-16 MIA	22/16
45065	Riverside Marina(Ft. Pierce) Daybeacon 7	DAYMK MISSING	11476	116-16 MIA	22/16
45070	Riverside Marina(Ft. Pierce) Daybeacon 8	DAYMK MISSING	11476	117-16 MIA	22/16
45135	Faber Cove Daybeacon 3	STRUCT DEST/HAZ NAV	11476	078-18 MIA	14/18
45185	Faber Cove Daybeacon 14	STRUCT DEST	11476	094-16 MIA	17/16
45395	Island Dunes Marina Daybeacon 2	DAYMK MISSING	11472	114-17 MIA	44/11
45400	Island Dunes Marina Daybeacon 3	DAYMK MISSING	11472	114-17 MIA	44/11
45405	Island Dunes Marina Daybeacon 4	DAYMK MISSING	11472	114-17 MIA	44/11
45410	Island Dunes Marina Daybeacon 5	DAYMK MISSING	11472	114-17 MIA	44/11
45615	Rigels Cove Channel Daybeacon 7	DAYMK IMCH	11472	244-15 MIA	30/15
45710	Outrigger Harbour Daybeacon 1	STRUCT DEST	11472	014-20 MIA	04/20
45820	Indian River Plantation Marina Channel Daybeacon 1	STRUCT DEST/HAZ NAV	11472	163-15 MIA	17/15
45825	Ind River Plantation Marina Channel Daybeacon 2	STRUCT DMGD	11472	098-19 MIA	25/19
45863	Breakwater Danger Daybeacon A	DAYMK MISSING	11472	101-17 MIA	17/17
45863.1	Breakwater Danger Daybeacon B	DAYMK MISSING	11472	101-17 MIA	17/17
45885	Sewalls Point Daybeacon 1	DAYMK MISSING	11472	430-13 MIA	52/13
45890	Sewalls Point Daybeacon 2	DAYMK MISSING	11472	429-13 MIA	52/13
45895	Sewalls Point Daybeacon 3	STRUCT DEST	11472	430-13 MIA	52/13
45900	Sewalls Point Daybeacon 4	DAYMK MISSING	11472	431-13 MIA	52/13
45980	Miles Grant Daybeacon 2	Daymk Imch	11476		29/16
45990	Miles Grant Daybeacon 4	DAYMK IMCH	11476	152-16 MIA	29/16
45995	Miles Grant Daybeacon 6	DAYMK IMCH	11476	153-16 MIA	29/16
46300	Loxahatchee River Light 11	STRUCT DEST		063-23 MIA	20/23
46351	Loxahatchee River North Fork Buoy 9	MISSING	11472	355-15 MIA	52/15

46352.3	Loxahatchee River North Fork Buoy 14	MISSING	11472	150-20 MIA	40/20
46352.5	Loxahatchee River North Fork Buoy 16	MISSING	11472	151-20 MIA	40/20
46374.3	Loxahatchee River South Channel Daybeacon 16	STRUCT DEST	11472	087-22 MIA	20/22
46440	Old Port Cove Daybeacon 1	DAYMK MISSING	11472	029-18 MIA	05/18
46470	Old Port Cove Daybeacon 7	STRUCT DEST	11472	136-21 MIA	42/21
46485	Old Port Cove Daybeacon 10	STRUCT DEST	11472	092-22 MIA	21/22
46680	Old Slip Marina Daybeacon 4	STRUCT DEST/HAZ NAV	11476	302-15 MIA	40/15
47007	Manalapan Channel Buoy 1	STRUCT DEST	11467	028-17 MIA	06/17
47007.5	Manalapan Channel Daybeacon 2	STRUCT DEST	11467	030-17 MIA	06/17
47008	Manalapan Channel Buoy 2	STRUCT DEST	11467	029-17 MIA	06/17
47008.5	Manalapan Channel Daybeacon 3	STRUCT DEST	11467	031-17 MIA	06/17
47050	Ocean Inlet Park Daybeacon 3	MISSING	11467	048-16 MIA	10/16
47055	Ocean Inlet Park Daybeacon 4	STRUCT DEST	11467	049-16 MIA	10/16
47060	Ocean Inlet Park Daybeacon 5	STRUCT DEST	11467	050-16 MIA	10/16
47065	Ocean Inlet Park Daybeacon 6	STRUCT DEST	11467	051-16 MIA	10/16
47070	Ocean Inlet Park Daybeacon 7	STRUCT DEST	11467	052-16 MIA	10/16
47075	Ocean Inlet Park Daybeacon 8	STRUCT DEST	11467	053-16 MIA	10/16
47460	Pier 66 Marina Daybeacon 1	STRUCT DEST	11467	091-19 MIA	20/10
47640	Golden Gates Marina South Obstruction Light	LT IMCH	11467		42/07
47645	Williams Island Daybeacon 1	STRUCT DEST	11467	142-17 MIA	26/17
47650	Williams Island Daybeacon 3	DAYMK MISSING/STRUCT DMGD	11467	144-17 MIA	26/17
47655	Williams Island Daybeacon 4	DAYMK IMCH/STRUCT DMGD	11467	145-17 MIA	26/17
47660	Williams Island Daybeacon 5	STRUCT DEST	11467	076-19 MIA	21/19
47665	Williams Island Daybeacon 6	STRUCT DEST	11467	146-17 MIA	26/17
47680	Williams Island Daybeacon 10	STRUCT DEST	11467	147-17 MIA	26/17
47685	Williams Island Light 1	STRUCT DEST	11467	077-19 MIA	21/19
47690	Williams Island Light 2	STRUCT DEST	11467	143-17 MIA	26/17
47737.1	Intracoastal Yacht Club Channel	DAYMK MISSING	11467	155-18 MIA	25/18
47737.2	Daybeacon 7 Intracoastal Yacht Club Channel Daybeacon 8	DAYMK MISSING	11467	156-18 MIA	25/18
47737.3	Intracoastal Yacht Club Channel	DAYMK MISSING	11467	157-18 MIA	25/18
47737.4	Daybeacon 9 Intracoastal Yacht Club Channel	DAYMK MISSING	11467	158-18 MIA	25/18
47737.5	Daybeacon 10 Intracoastal Yacht Club Channel	DAYMK MISSING	11467	159-18 MIA	25/18
47737.6	Daybeacon 11 Intracoastal Yacht Club Channel	DAYMK MISSING	11467	160-18 MIA	25/18
47737.7	Daybeacon 12 Intracoastal Yacht Club Channel	DAYMK MISSING	11467	161-18 MIA	25/18
47795	Daybeacon 13 Bakers Haulover Smallboat Channel	STRUCT DEST	11467	195-22 MIA	49/22
47890	Daybeacon 2 Mariners Bay Daybeacon 1	DAYMK DMGD/STRUCT DMGD	11467	152-18 MIA	25/18
47895	Mariners Bay Daybeacon 3	STRUCT DEST	11467	153-18 MIA	25/18
47900	Mariners Bay Daybeacon 5	DAYMK MISSING	11467	154-18 MIA	25/18
47960	Jockey Club Marina Daybeacon 15	STRUCT DEST	11467		04/17
47965	Jockey Club Marina Daybeacon 17	STRUCT DEST	11467		04/17
48110	Sunset Harbour Channel Light 8	LT EXT	11468	239-18 MIA	47/18
48220	Mike Gordon Restaurant Daybeacon 1	STRUCT DEST	11476	149-17 MIA	26/17
48225	Mike Gordon Restaurant Daybeacon 2	STRUCT DEST/HAZ NAV	11476	138-16 MIA	27/16
48230	Mike Gordon Restaurant Daybeacon 3	DAYMK MISSING	11476	150-10 MIA	26/17
48290	Palm Bay Club Channel Daybeacon 2	DAYMK MISSING	11467	128-17 MIA	20/17
10290			1170/	120-17 MIA	~~/ 1/

48300	Palm Bay Club Channel Daybeacon 4	DAYMK MISSING	11467	128-17 MIA	22/17
48305	Palm Bay Club Channel Daybeacon 5	DAYMK IMCH	11467	128-17 MIA	22/17
48310	Palm Bay Club Channel Daybeacon 6	DAYMK DMGD	11467	128-17 MIA	22/17
48315	Palm Bay Club Channel Daybeacon 7	DAYMK MISSING	11467	128-17 MIA	22/17
48320	Palm Bay Club Channel Daybeacon 8	DAYMK MISSING	11467	128-17 MIA	22/17
48400	Sea Isle Marina Daybeacon 1	STRUCT DEST	11468	069-20 MIA	23/20
48405	Sea Isle Marina Daybeacon 2	STRUCT DEST	11468	070-20 MIA	23/20
48410	Sea Isle Marina Daybeacon 3	STRUCT DEST	11468	071-20 MIA	23/20
48415	Sea Isle Marina Daybeacon 4	STRUCT DEST	11468	072-20 MIA	23/20
48420	Sea Isle Marina Daybeacon 5	STRUCT DEST	11468	073-20 MIA	23/20
48425	Sea Isle Marina Daybeacon 6	STRUCT DEST	11468	074-20 MIA	23/20
48430	Sea Isle Marina Daybeacon 7	STRUCT DEST	11468	075-20 MIA	23/20
48500	Claughton Island North Obstruction	DAYMK DMGD	11467	330-06 MIA	27/06
48505	Daybeacon Claughton Island Middle Obstruction	DAYMK MISSING	11467	637-04 MIA	51/04
48510	Daybeacon Claughton Island South Obstruction	STRUCT DEST	11467	235-13 MIA	28/13
48600	Daybeacon Miami Seaquarium Inlet Pipe	STRUCT DEST/HAZ NAV	11467	079-21 MIA	18/21
48610	Obstruction Light Deering Channel Daybeacon 1	STRUCT DEST	11467	113-19 MIA	26/19
48615	Deering Channel Light 2	HAZ NAV/DAYMK MISSING	11467	200-20 MIA	47/20
48620	Deering Channel Daybeacon 3	DAYMK MISSING	11467	114-19 MIA	26/19
48625	Deering Channel Daybeacon 4	DAYMK MISSING	11467	115-19 MIA	26/19
48630	Deering Channel Daybeacon 5	HAZ NAV/DAYMK MISSING	11467	199-20 MIA	47/20
48635	Deering Channel Daybeacon 6	HAZ NAV/DAYMK MISSING	11467	198-20 MIA	47/20
48640	Deering Channel Daybeacon 7	DAYMK MISSING	11467	116-19 MIA	26/19
48645	Deering Channel Daybeacon 8	DAYMK MISSING	11467	117-19 MIA	26/19
48650	Deering Channel Daybeacon 9	HAZ NAV/DAYMK MISSING	11467	197-20 MIA	26/19
48665	Grove Island Channel Daybeacon 1A	STRUCT DEST	11467	047-17 MIA	08/17
48670	Grove Island Channel Daybeacon 2	STRUCT DEST	11467	029-23 MIA	09/23
48750	L'Hermitage Light 1	DAYMK MISSING	11467	160-17 MIA	28/17
48755	L'Hermitage Light 2	DAYMK MISSING	11467	161-17 MIA	28/17
48765	L'Hermitage Daybeacon 4	DAYMK MISSING	11467	162-17 MIA	28/17
48845	Crandon Park Marina Channel Light 14	STRUCT DEST/HAZ NAV/TRLB	11467	171-21 MIA	50/21
49051	Dinner Key Mooring Field 4 Lighted Buoy AA	STRUCT DEST		104-18 MIA	19/18
49051.2	Dinner Key Mooring Field 4 Buoy CC	MISSING		104-19 MIA	26/19
49051.7	Dinner Key Mooring Field 4 Buoy HH	MISSING		105-19 MIA	26/19
49051.8	Dinner Key Mooring Field 4 Lighted Buoy II	MISSING		106-19 MIA	26/19
49055.1	Island E Channel Daybeacon 2	STRUCT DEST	11467	177-21 MIA	50/21
49055.7	Island E Channel Daybeacon 8	STRUCT DEST	11467	190-19 MIA	42/19
49056	Island E Channel Daybeacon 12	STRUCT DEST	11467	177-17 MIA	29/17
49085	Key Biscayne Yacht Club Light 4	DAYMK MISSING	11467	147-18 MIA	25/18
49105	Middle Ground Obstruction Buoy	MISSING	11467	132-17 MIA	22/17
49215	Anchorage Channel Daybeacon 2	DAYMK IMCH	11467	119-18 MIA	19/18
49220	Anchorage Channel Daybeacon 4	DAYMK MISSING	11467	120-18 MIA	19/18
49240	Entrada Channel Daybeacon 1	STRUCT DEST/HAZ NAV	11467	120-19 MIA	03/16
49245	Entrada Channel Daybeacon 3	STRUCT DEST/HAZ NAV	11467	121-19 MIA	03/16
49250	Entrada Channel Daybeacon 5	DAYMK MISSING	11467	018-16 MIA	03/16
49255	Entrada Channel Daybeacon 7	DAYMK MISSING	11467	018-16 MIA	03/16
49260	Entrada Channel Daybeacon 9	DAYMK MISSING	11467	018-16 MIA	03/16

49265	Entrada Channel Daybeacon 11	DAYMK MISSING	11467	125-19 MIA	28/17
49270	Entrada Channel Daybeacon 13	DAYMK MISSING	11467	126-19 MIA	28/17
49285	Coral Gables Waterway Light 1	STRUCT DEST	11467	364-17 MIA	01/18
49295	Coral Gables Waterway Daybeacon 3	STRUCT DEST	11467	365-17 MIA	01/18
49300	Coral Gables Waterway Daybeacon 4	STRUCT DEST	11467	366-17 MIA	01/18
49310	Coral Gables Waterway Daybeacon 6	DAYMK IMCH	11467	148-17 MIA	26/17
49345	Gables Estates Daybeacon 2A	STRUCT DEST/HAZ NAV	11467	191-21 MIA	01/22
49445	Matheson Hammock South Channel	DAYMK MISSING/STRUCT DMGD	11467	068-17 MIA	13/17
49450	Range Front Light Matheson Hammock South Channel Range Rear Light	DAYMK MISSING	11467	069-17 MIA	13/17
49455	Matheson Hammock South Channel Light 2	LT EXT	11467	114-22 MIA	28/22
49485	Matheson Hammock South Channel Daybeacon 9	DAYMK MISSING	11467	067-17 MIA	13/17
49515	Snapper Creek Marina Daybeacon 2	DAYMK MISSING	11467	115-22 MIA	28/22
49575	Deering Bay Channel Light 2	STRUCT DEST		051-18 MIA	09/18
49585	Deering Bay Channel Daybeacon 4	STRUCT DEST/HAZ NAV		010-22 MIA	03/22
49703	East Featherbeds Obstruction Daybeacon A	DAYMK MISSING		271-16 MIA	50/16
49703.1	East Featherbed North Obstruction Daybeacon	DAYMK MISSING		271-16 MIA	50/16
49703.3	East Featherbed West Obstruction Daybeacon	STRUCT DEST		271-16 MIA	50/16
49703.5	East Featherbed Northeast Obstruction Daybeacon	STRUCT DEST		271-16 MIA	50/16
49703.6	East Featherbed Southeast Obstruction Daybeacon	Daymk Imch		271-16 MIA	50/16
49703.7	East Featherbed NNE Obstruction Daybeacon	STRUCT DEST		271-16 MIA	50/16
49704	Middle Featherbeds North Obstruction Daybeacon	DAYMK MISSING		271-16 MIA	50/16
49704.3	Middle Featherbed NNE Obstruction Daybeacon	DAYMK MISSING		271-16 MIA	50/16
49725	Featherbed Bank Shoal Daybeacon X	STRUCT DEST/HAZ NAV		179-19 MIA	40/19
49865	Convoy Point Light 1	LT EXT/STRUCT DMGD	11467	075-17 MIA	13/17
49870	Convoy Point Light 2	LT EXT	11467	226-20 MIA	50/20
49960	Turkey Point Channel Buoy 3	MISSING		064-22 MIA	14/22
49985	Turkey Point Channel Buoy 6	OFF STA		068-22 MIA	14/22
49990	Turkey Point Channel Buoy 7	OFF STA		223-20 MIA	50/20
50010	Turkey Point Channel Buoy 11	OFF STA		055-23 MIA	17/23
50060	Turkey Point Channel Buoy 21	MISSING		065-22 MIA	14/22
50070	Turkey Point Channel Buoy 23	MISSING		066-22 MIA	14/22
50075	Turkey Point Channel Buoy 24	MISSING		067-22 MIA	14/22
50255	Manatee Creek Daybeacon 5	STRUCT DEST		185-18 MIA	29/18
50260	Manatee Creek Daybeacon 6	STRUCT DEST		051-16 KWT	32/16
50265	Manatee Creek Daybeacon 7	STRUCT DEST		187-18 MIA	29/18
50270	Manatee Creek Daybeacon 8	STRUCT DEST		188-18 MIA	29/18
50275	Manatee Creek Daybeacon 8A	STRUCT DEST		189-18 MIA	29/18
50280	Manatee Creek Daybeacon 9	STRUCT DEST		190-18 MIA	29/18
50285	Manatee Creek Daybeacon 10	STRUCT DEST		191-18 MIA	29/18
50295	The Moorings Daybeacon 2	DAYMK MISSING		N/A	19/06
50300	The Moorings Daybeacon 3	DAYMK MISSING		N/A	19/06
50305	The Moorings Daybeacon 4	DAYMK MISSING		N/A	19/06
50310	Manatee Bay Daybeacon 2	STRUCT DEST		052-20 KWT	32/20
50315	Manatee Bay Daybeacon 3	STRUCT DEST		053-20 KWT	32/20

50535.4	Community Harbor Daybeacon 6	DAYMK MISSING		154-17 KWT	52/17
50540	Little Basin East Daybeacon 1	DAYMK MISSING		139-17 SKW	49/17
50555	Little Basin East Daybeacon 4	DAYMK MISSING		036-17 KWT	14/17
50641	Rocky Point Access Channel Daybeacon 1	STRUCT DEST	11472	197-22 MIA	50/22
50677.1	Manatee Pocket Channel Daybeacon 2	STRUCT DEST	11472	017-21 MIA	03/21
50677.5	Manatee Pocket Channel Daybeacon 10	STRUCT DEST	11472	105-21 MIA	29/21
50678.2	Manatee Pocket Channel North Extension Daybeacon 5	STRUCT DEST	11472	213-20 MIA	49/20
50838	St. Lucie River Stuart Ext Daybeacon 1	STRUCT DEST	11428	051-23 MIA	14/23
50861	Seagate Harbor Daybeacon 1	STRUCT DEST/HAZ NAV	11428	040-23 MIA	11/23
51980	Dyess Canal Safewater Light DC	STRUCT DEST	11428	215-19 MIA	50/19
52640	Ft Myers Yacht Basin Breakwater Light	STRUCT DEST	11428	025-20 STP	02/20
52641	Caloosahatchee River Mooring Channel	DAYMK MISSING	11427	017-20 STP	02/20
52642	Daybeacon 1 Caloosahatchee River Mooring Channel	DAYMK MISSING	11427	018-20 STP	02/20
52644	Daybeacon 2 Caloosahatchee River Mooring Channel Daybeacon 4	DAYMK MISSING	11427	212-22 STP	23/22
52644.2	Caloosahatchee River Mooring Channel	DAYMK MISSING	11427	019-20 STP	02/20
52645	Daybeacon 6 Ft Myers Yacht Basin Breakwater West Light	STRUCT DEST	11427	026-20 STP	02/20
52670	Marinatown Daybeacon 4	DAYMK MISSING	11428	213-22 STP	23/22
52685	Marinatown Daybeacon 7	DAYMK MISSING	11428	507-18 STP	25/18
52710	Marinatown Daybeacon 12	STRUCT DMGD	11428	413-20 STP	24/20
52720	Marinatown Daybeacon 14	DAYMK DMGD	11428	214-22 STP	23/22
52760	Marinatown Daybeacon 22	STRUCT DEST	11428	508-18 STP	25/18
52765	Marinatown Daybeacon 23	DAYMK MISSING	11428	215-22 STP	23/22
52770	Marinatown Daybeacon 24	DAYMK MISSING	11428	1013-19 STP	45/19
52790	Royal Palm Yacht Club Channel Daybeacon 2	STRUCT DEST	11428	512-18 STP	25/18
52800	Royal Palm Yacht Club Channel Daybeacon 4	STRUCT DEST	11428	513-18 STP	25/18
52825	Gulf Acres Channel Daybeacon 1	STRUCT DEST	11427	023-19 STP	02/20
52840	Gulf Acres Channel Daybeacon 4	STRUCT DEST	11427	516-18 STP	25/18
52845	Gulf Acres Channel Daybeacon 5	STRUCT DEST	11427	489-19 STP	20/19
52870	Gulf Acres Channel Daybeacon 9	STRUCT DEST	11427	491-19 STP	20/19
52930	Paradise Yacht Club Daybeacon 5	DAYMK MISSING	11428	217-22 STP	20/19
52940	Paradise Yacht Club Daybeacon 7	STRUCT DEST/HAZ NAV	11428	462-14 STP	19/14
52950	Paradise Yacht Club Daybeacon 9	DAYMK IMCH/STRUCT DMGD	11428	517-18 STP	25/18
52960	Paradise Yacht Club Daybeacon 11	DAYMK MISSING	11428	022-20 STP	02/20
52965	Paradise Yacht Club Daybeacon 12	HAZ NAV/DAYMK MISSING	11428	216-22 STP	23/22
53008.1	Everest Waterway Daybeacon 2	DAYMK MISSING	11427	171-23 STP	20/23
53008.2	Everest Waterway Daybeacon 4	STRUCT DEST	11427	292-22 STP	33/22
53008.7	Everest Waterway Daybeacon 9	DAYMK MISSING	11427	171-23 STP	20/23
53008.8	Everest Waterway Daybeacon 10	STRUCT DEST	11427	171-23 STP	20/23
53009	Everest Waterway Daybeacon 13	STRUCT DEST	11427	171-23 STP	20/23
53010	Cape Coral Rim Channel Daybeacon 1	STRUCT DEST	11427	172-23 JAX	20/23
53015	Cape Coral Rim Channel Daybeacon 3	DAYMK MISSING/STRUCT DMGD	11427	172-23 STP	20/23
53025	Cape Coral Rim Channel Daybeacon 7	DAYMK MISSING	11427	172-23 STP	20/23
53060	Cape Coral Rim Channel Daybeacon 19	STRUCT DEST	11427	172-23 STP	20/23
53070	Cape Coral Rim Channel Daybeacon 23	HAZ NAV/DAYMK MISSING	11427	293-22 STP	33/22
53110	Cape Coral Rim Channel Daybeacon 39	STRUCT DEST	11427	105-23 STP	14/23

53125	Cape Coral Rim Channel Daybeacon 45	STRUCT DEST	11427	172-23 STP	20/23
53140	Cape Coral Rim Channel Daybeacon 49	STRUCT DEST/HAZ NAV	11427	108-23 STP	15/23
53180	Cape Coral Rim Channel Daybeacon 61	DAYMK MISSING	11427	172-23 STP	20/23
53190	Cape Coral Rim Channel Daybeacon 65	STRUCT DEST	11427	102-23 STP	14/23
53205	Cape Coral Rim Channel Daybeacon 71	STRUCT DEST	11427	154-23 STP	18/23
53220	Cape Coral Rim Channel Daybeacon 75	STRUCT DEST	11427	172-23 STP	20/23
53240	Cape Coral Rim Channel Daybeacon 79	DAYMK MISSING	11427	172-23 STP	20/23
53250	Cape Coral Rim Channel Daybeacon 81	DAYMK MISSING	11427	172-23 STP	20/23
53475	Caloosa Yacht Club Channel Daybeacon	DAYMK MISSING	11427	164-19 STP	09/19
53490.01	1 Caloosa Yacht Club Channel Daybeacon 5	STRUCT DMGD	11427	165-19 STP	09/19
53490.02	Caloosa Yacht Club Channel Daybeacon 6	STRUCT DMGD	11427	166-19 STP	09/19
53511	McGregor Isles Daybeacon 13	STRUCT DEST	11427	167-19 STP	09/19
53515	McGregor Isles Daybeacon 15	STRUCT DEST	11427	168-19 STP	09/19
53520	McGregor Isles Daybeacon 17	STRUCT DEST	11427	169-19 STP	09/19
53550	Harney Point Rim Channel Daybeacon 5	STRUCT DEST	11427	279-22 STP	31/22
53665	Harney Point Rim Channel Daybeacon	STRUCT DEST	11427	280-22 STP	31/22
53685	32 Riverside Marina(Ft. Myers) Daybeacon 3	DAYMK MISSING	11427	170-19 STP	09/19
53755	Landings Marina Daybeacon 6	DAYMK MISSING	11428	247-21 STP	24/21
53780	Bikini Basin Entrance Channel Daybeacon 3	DAYMK MISSING	11427	281-22 STP	31/22
54250	Peppertree Pointe Daybeacon 12	STRUCT DEST	11427	556-14 STP	23/14
54296	Van Riper Channel Daybeacon 2	DAYMK MISSING	11427	318-22 STP	37/22
54296.5	Van Riper Channel Daybeacon 4	DAYMK MISSING	11427	319-22 STP	37/22
54297	Van Riper Channel Daybeacon 6	DAYMK MISSING	11427	320-22 STP	37/22
54297.5	Van Riper Channel Daybeacon 8	DAYMK MISSING	11427	321-22 STP	37/22
54298	Van Riper Channel Daybeacon 10	DAYMK MISSING	11427	322-22 STP	37/22
54298.5	Van Riper Channel Daybeacon 12	DAYMK MISSING	11427	323-22 STP	37/22
54305	Bimini Entrance Channel Daybeacon 2	STRUCT DMGD	11427	284-22 STP	31/22
54445	Redfish Cove Channel Daybeacon 18	STRUCT DEST	11427	282-22 STP	31/22
54455	Redfish Cove Channel Daybeacon 20	STRUCT DEST	11427	283-22 STP	31/22
54925	Matlacha Pass Daybeacon 22	STRUCT DEST/HAZ NAV	11427	142-23 STP	17/23
55000	Matlacha Pass Daybeacon 23	HAZ NAV/STRUCT DMGD	11427	546-22 STP	45/22
55020	Matlacha Pass Daybeacon 27	HAZ NAV/STRUCT DMGD	11426	553-22 STP	46/22
55025	Matlacha Pass Daybeacon 28	HAZ NAV/STRUCT DMGD	11426	553-22 STP	46/22
55030	Matlacha Pass Daybeacon 29	HAZ NAV/STRUCT DMGD	11426	553-22 STP	46/22
55040	Matlacha Pass Daybeacon 32	HAZ NAV/STRUCT DMGD	11426	553-22 STP	46/22
55080	Matlacha Pass Daybeacon 41	HAZ NAV/STRUCT DMGD	11426	553-22 STP	46/22
55085	Matlacha Pass Daybeacon 43	HAZ NAV/STRUCT DMGD	11426	553-22 STP	46/22
55095	Matlacha Pass Daybeacon 44	HAZ NAV/STRUCT DMGD	11427	553-22 STP	46/22
55110	Matlacha Pass Daybeacon 47	HAZ NAV/STRUCT DMGD	11426	553-33 STP	46/22
55115	Matlacha Pass Daybeacon 48	HAZ NAV/STRUCT DMGD	11426	553-22 STP	46/22
55120	Matlacha Pass Daybeacon 49	HAZ NAV/STRUCT DMGD	11426	553-22 STP	46/22
55135	Matlacha Pass Daybeacon 55	HAZ NAV/STRUCT DMGD	11426	553-22 STP	46/22
55145	Matlacha Pass Daybeacon 58	STRUCT DEST	11426	103-23 STP	14/23
55180	Matlacha Pass Daybeacon 66	STRUCT DEST/HAZ NAV	11426	576-22 STP	48/22
55200	Matlacha Pass Daybeacon 72	HAZ NAV/STRUCT DMGD	11426	553-22 STP	46/22
55225	Matlacha Pass Daybeacon 79	HAZ NAV/STRUCT DMGD	11426	553-22 STP	46/22
55230	Matlacha Pass Daybeacon 81	STRUCT DEST	11426	479-22 STP	42/22

55235	Matlacha Pass Daybeacon 83	HAZ NAV/STRUCT DMGD	11426	553-22 STP	46/22
55250	Matlacha Pass Daybeacon 89	HAZ NAV/STRUCT DMGD	11426	553-22 STP	46/22
55255	Matlacha Pass Daybeacon 91	HAZ NAV/STRUCT DMGD	11426	553-22 STP	46/22
55270	Matlacha Pass Daybeacon 94	STRUCT DEST	11426	592-22 STP	50/22
55310	Paradise Canal Daybeacon 1	DAYMK MISSING	11427	988-19 STP	44/19
55315	Paradise Canal Daybeacon 2	DAYMK MISSING	11427	1155-16 STP	45/16
55320	Paradise Canal Daybeacon 3	STRUCT DEST	11427	988-19 STP	44/19
55330	Paradise Canal Daybeacon 5	STRUCT DEST	11427	988-19 STP	44/19
55390	Long Cutoff Daybeacon 7	STRUCT DEST/HAZ NAV	11427	166-22 STP	18/22
55650	South Seas Boat Basin Daybeacon 3	HAZ NAV/DAYMK MISSING	11427	211-22 STP	23/22
55920	Safety Harbor Channel Daybeacon 2	DAYMK IMCH	11426	270-14 STP	11/14
55923	Safety Harbor Channel Daybeacon 3	STRUCT DEST	11427	437-21 STP	44/21
55940	Safety Harbor Channel Daybeacon 11	STRUCT DEST	11426	438-21 STP	45/21
55950	Safety Harbor Channel Daybeacon 12	DAYMK MISSING	11426	212-17 STP	08/17
55960	Safety Harbor Channel Daybeacon 17	DAYMK MISSING	11426	439-21 STP	45/21
56510.1	Pine Island West Channel Daybeacon 5	STRUCT DEST/HAZ NAV	11426	120-22 STP	14/22
56665	Fishery Restaurant Channel Daybeacon	STRUCT DEST/HAZ NAV	11425	371-20 STP	, 20/20
	3				
56785	Uncle Henry's Marina Daybeacon 2	STRUCT DEST	11425	091-17 STP	04/17
56790	Uncle Henry's Marina Daybeacon 3	DAYMK MISSING	11425	572-19 STP	23/19
56800	Uncle Henry's Marina Daybeacon 5	STRUCT DEST/HAZ NAV	11425	074-23 STP	10/23
56805	Uncle Henry's Marina Daybeacon 7	STRUCT DEST	11425	536-19 STP	22/19
56825	Uncle Henry's Marina Daybeacon 11	DAYMK MISSING	11425	606-19 STP	24/19
56830	Uncle Henry's Marina Daybeacon 12	STRUCT DEST/HAZ NAV	11425	536-19 STP	22/19
56835	Uncle Henry's Marina Daybeacon 13	STRUCT DEST/HAZ NAV	11425	433-20 STP	24/20
56845	Uncle Henry's Marina Daybeacon 15	DAYMK MISSING/STRUCT DMGD	11425	091-17 STP	04/17
56850	Uncle Henry's Marina Daybeacon 16	DAYMK MISSING	11425		39/17
56890	Uncle Henry's Marina Daybeacon 24	STRUCT DEST	11425	536-19 STP	22/19
56905	Uncle Henry's Marina Daybeacon 27	DAYMK MISSING	11425	575-19 STP	23/19
56920	Uncle Henry's Marina Daybeacon 30	DAYMK MISSING	11425	576-19 STP	23/19
56925	Uncle Henry's Marina Daybeacon 31	DAYMK MISSING	11425	577-19 STP	23/19
56945	Uncle Henry's Marina Daybeacon 35	STRUCT DMGD	11425	567-19 STP	23/19
56950	Uncle Henry'S Marina Daybeacon 36	DAYMK MISSING	11425	578-19 STP	23/19
56955	Uncle Henry's Marina Daybeacon 37	DAYMK MISSING	11425	579-19 STP	23/19
56970	Uncle Henry's Marina Daybeacon 40	DAYMK MISSING	11425	580-19 STP	23/19
56975	Uncle Henry's Marina Daybeacon 41	DAYMK MISSING	11425	581-19 STP	23/19
56980	Uncle Henry's Marina Daybeacon 42	DAYMK MISSING	11425	582-19 STP	24/19
56985	Uncle Henry's Marina Daybeacon 43	STRUCT DEST	11425	536-19 STP	24/19
57005	Uncle Henry's Marina Daybeacon 47	STRUCT DEST	11425	536-19 STP	22/19
57210	Knights Pass Channel Daybeacon 7	DAYMK IMCH	11425	464-10 STP	16/10
57290	Daughtrey Landing Daybeacon 2	DAYMK DMGD	11425	462-10 STP	16/10
57295	Daughtrey Landing Daybeacon 3	DAYMK MISSING	11425	724-06 STP	21/05
57359.13	Englewood Channel Daybeacon 22	STRUCT DEST	11425	007-17 STP	02/17
57359.5	Englewood Channel Daybeacon 8	STRUCT DEST	11425	505-21 STP	51/21
57359.6	Englewood Channel Daybeacon 10	STRUCT DEST	11425	700-17 STP	26/17
57380	Bayview Channel Daybeacon 3	DAYMK DMGD	11425	134-22 STP	15/22
57385	Bayview Channel Daybeacon 4	STRUCT DEST	11425	135-22 STP	15/22
57395	Bayview Channel Daybeacon 6	STRUCT DEST	11425	136-22 STP	15/22
57405	Bayview Channel Daybeacon 8	STRUCT DEST	11425	137-22 STP	15/22

57410	Bayview Channel Daybeacon 9	DAYMK MISSING	11425	138-22 STP	15/22
57415	Bayview Channel Daybeacon 10	STRUCT DEST	11425	139-22 STP	15/22
57418	Bay Heights Daybeacon 1	DAYMK MISSING	11425	140-22 STP	15/22
57418.1	Bay Heights Daybeacon 2	DAYMK MISSING	11425	141-22 STP	15/22
57485	Royal Palm Marina Buoy 5	DAYMK IMCH	11425	N/A	19/10
57617	Forked Creek Daybeacon 1	STRUCT DEST/HAZ NAV	11425	248-17 STP	09/17
57618.9	Forked Creek West Obstruction	STRUCT DEST	11425	116-22 STP	14/22
57619	Daybeacon Forked Creek North Obstruction Daybeacon	STRUCT DEST	11425	117-22 STP	14/22
57619.3	Forked Creek East Obstruction Daybeacon	STRUCT DEST	11425	118-22 STP	14/22
57776	Higel Park North Channel Buoy 1	MISSING	11425	208-21 STP	20/21
57777	Higel Park North Channel Buoy 3	MISSING	11425	587-17 STP	22/17
57777.2	Higel Park Boat Ramp Daybeacon 2	MISSING	11425	207-21 STP	20/21
57779	Venice Yacht Club Obstruction Light A	STRUCT DEST	11425	947-19 STP	42/19
57834	Snake Island Daybeacon A	STRUCT DEST	11425	944-19 STP	42/19
57834.1	Snake Island Daybeacon B	STRUCT DEST	11425	945-19 STP	42/19
57834.2	Snake Island Daybeacon C	STRUCT DEST	11425	946-19 STP	42/19
58101	Blackburn Point Channel Daybeacon 1	DAYMK MISSING	11425	475-21 STP	48/21
58102	Blackburn Point Channel Daybeacon 2	DAYMK MISSING	11425	476-21 STP	48/21
58112	Casey Key Daybeacon 2	STRUCT DEST	11425	880-13 STP	39/13
58114	Casey Key Daybeacon 3	STRUCT DEST	11425	878-13 STP	39/13
58195	Midnight Pass Lagoon Daybeacon 6	STRUCT DEST	11425		50/14
58205.3	Midnight Pass Daybeacon 13	STRUCT DMGD	11425	1066-19 STP	47/19
58205.6	Midnight Pass Daybeacon 19	STRUCT DEST	11425	879-13 STP	39/13
58292	Matheny Creek Daybeacon 1	STRUCT DMGD	11425	1067-19 STP	47/19
58365.2	Phillippi Creek Daybeacon 2	DAYMK MISSING	11425	641-19 STP	26/19
58365.6	Phillippi Creek Daybeacon 7	DAYMK MISSING	11425	640-19 STP	26/19
58365.9	Phillippi Creek Daybeacon 11	STRUCT DEST/HAZ NAV	11425	217-19 STP	11/19
58366	Phillippi Creek Daybeacon 13	STRUCT DEST	11425	039-22 STP	05/22
58447	San Remo Daybeacon 2	DAYMK IMCH	11425	470-19 STP	20/19
58449.1	San Remo North Obstruction Daybeacon	STRUCT DEST/HAZ NAV	11425	468-19 STP	20/19
58449.2 58480.5	San Remo South Obstruction Daybeacon Evans Artificial Reef Daybeacon	STRUCT DEST/HAZ NAV	11425 11425	478-19 STP	20/19
				171-21 STP	17/21
58485.1	Hudson Bayou Daybeacon 1	DAYMK IMCH	11425	638-19 STP	26/19
58580	Sarasota Sail Squad Rc Buoy A	MISSING	11425	485-21 STP	48/21
58585	Sarasota Sail Squad Rc Buoy B	MISSING	11425	485-21 STP	48/21
58590	Sarasota Sail Squad Rc Buoy C	MISSING	11425	485-21 STP	48/21
58595	Sarasota Sail Squad Rc Buoy D	MISSING	11425	485-21 STP	48/21
58600	Sarasota Sail Squad Rc Buoy E	MISSING	11425	485-21 STP	48/21
58605	Sarasota Sail Squad Rc Buoy F	MISSING	11425	485-21 STP	48/21
58615	Sarasota Sail Squad Rc Buoy H	MISSING	11425	485-21 STP	48/21
58620	Sarasota Sail Squad Rc Buoy I	MISSING	11425	485-21 STP	48/21
58625	Sarasota Sail Squad Rc Buoy J	MISSING	11425	485-21 STP	48/21
58630	Sarasota Sail Squad Rc Buoy K	MISSING	11425	485-21 STP	48/21
58640	Bay Isles South Channel Daybeacon 1	STRUCT DMGD	11425	209-19 STP	10/19
58650	Bay Isles South Channel Daybeacon 4	DAYMK DMGD	11425	208-19 STP	10/19
58655	Bay Isles South Channel Daybeacon 6	DAYMK MISSING	11425	212-19 STP	10/19
58665	Bay Isles South Channel Daybeacon 10	HAZ NAV/DAYMK MISSING	11425	133-22 STP	15/22

58667	Bay Isles Perimeter Channel Daybeacon 2	DAYMK MISSING	11425	240-19 STP	11/19
58667.25	Bay Isles Perimeter Channel Daybeacon 9	DAYMK MISSING	11425	241-19 STP	11/19
58680	Longboat Key Moorings Light 1	STRUCT DEST/HAZ NAV	11425	600-20 STP	44/20
58905	Buttonwood Harbor Channel Junction	DAYMK MISSING	11425	518-21 STP	51/21
58945	Daybeacon B Buttonwood Harbor Channel Daybeacon 23	HAZ NAV/DAYMK MISSING	11425	132-22 STP	15/22
59015	Dock On The Bay Daybeacon 7	DAYMK MISSING	11425	512-21 STP	50/21
59135	Longboat Harbor North Marina	DAYMK MISSING	11425	511-21 STP	50/21
59140	Daybeacon 2 Longboat Harbor North Marina	STRUCT DEST	11425	697-16 STP	25/16
59145	Daybeacon 4 Longboat Harbor North Marina	STRUCT DEST	11425	697-16 STP	25/16
59150	Daybeacon 6 Longboat Harbor North Marina	STRUCT DEST	11425	697-16 STP	25/16
59245	Daybeacon 8 Buccaneer Inn Daybeacon 10	STRUCT DEST	11425	916-13 STP	40/13
59265	Buccaneer Inn Daybeacon 14	DAYMK IMCH	11425	242-21 STP	23/21
59270	Buccaneer Inn Daybeacon 16	DAYMK IMCH	11425	241-21 STP	23/21
59285	Buccaneer Inn Daybeacon 20	STRUCT DEST	11425	241 21 511 240-21 STP	23/21
59300	,			240-21 STP 238-21 STP	
	Buccaneer Inn Daybeacon 24	DAYMK IMCH	11425		23/21
59375	Coral Shores Channel Daybeacon 3	STRUCT DEST	11425	127-22 STP	15/22
59405	Coral Shores Channel Daybeacon 9	STRUCT DEST	11425	659-15 STP	25/15
59420	Coral Shores Channel Daybeacon 12	DAYMK MISSING	11425	126-22 STP	14/22
59510	Coral Shores Channel Daybeacon 30	STRUCT DEST	11425	513-21 STP	50/21
59535	Mt Vernon & Coral Shores Daybeacon 1N	STRUCT DEST	11425	114-20 STP	06/20
59620	Catalina Channel Daybeacon 1	STRUCT DEST	11425	085-22 STP	11/22
59625	Catalina Channel Daybeacon 3	STRUCT DEST	11425	086-22 STP	11/22
59630	Catalina Channel Daybeacon 5	STRUCT DEST	11425	087-22 STP	11/22
59636	Palma Sola Bay Channel Daybeacon 2	DAYMK MISSING	11425	026-22 STP	03/22
59640	Palma Sola Bay Channel Daybeacon 3	STRUCT DEST	11425	025-22 STP	03/22
59641	Palma Sola Bay Channel Daybeacon 3A	STRUCT DEST/HAZ NAV	11425	089-21 STP	10/21
59642	Palma Sola Bay Channel Daybeacon 4	STRUCT DEST	11425	522-16 STP	18/16
59645	Palma Sola Bay Channel Daybeacon 5	STRUCT DEST	11425	088-22 STP	11/22
59646	Palma Sola Bay Channel Daybeacon 6	STRUCT DEST/HAZ NAV	11425	085-21 STP	10/21
59647	Palma Sola Bay Channel Junction A	STRUCT DEST	11425	021-22 STP	03/22
59650	Cove Sound Moorings Daybeacon 1	OFF STA/HAZ NAV/DAYMK	11425	199-20 STP	10/20
59655	Cove Sound Moorings Daybeacon 2	MISSING OFF STA/HAZ NAV/DAYMK	11425	200-20 STP	10/20
59657	Cove Sound Moorings Channel Daybeacon 3	MISSING DAYMK MISSING	11425	024-22 STP	03/22
59720	Perico Bayou Channel Daybeacon 9	STRUCT DEST	11415	170-22 STP	18/22
59760	San Remo Shore Channel Daybeacon 2	DAYMK MISSING	11425	209-20 STP	10/20
59785	San Remo Shore Channel Daybeacon 8	STRUCT DEST	11425	210-20 STP	10/20
59800	San Remo Shore Channel Daybeacon	DAYMK MISSING	11425	211-20 STP	10/20
59820	13 Palma Sola Bay Channel Daybeacon 10	STRUCT DMGD	11425	022-22 STP	03/22
59830	Palma Sola Bay Channel Daybeacon 12	DAYMK MISSING	11425		
				020-22 STP	03/22
59845	Palma Sola Bay Channel Daybeacon 15	DAYMK MISSING	11425	245-19 STP	11/19
59860	Palma Sola Bay Channel Daybeacon 18	STRUCT DEST	11425	245-19 STP	11/19
59865	Palma Sola Bay Channel Daybeacon 19	DAYMK MISSING	11425	1150-19 STP	51/19
59870.5	Palma Sola Bay Channel Daybeacon 21	DAYMK MISSING/STRUCT DMGD	11425	245-19 STP	11/19
59890	Palma Sola Park Channel Daybeacon 1	HAZ NAV/DAYMK MISSING	11415	202-20 STP	10/20

59905	Palma Sola Park Channel Daybeacon 4	DAYMK MISSING	11415	203-20 STP	10/20
59910	Palma Sola Park Channel Daybeacon 5	HAZ NAV/DAYMK MISSING	11415	204-20 STP	10/20
59915	Palma Sola Park Channel Daybeacon 6	DAYMK MISSING	11415	206-20 STP	10/20
59920	Palma Sola Park Channel Daybeacon 7	DAYMK MISSING	11415	207-20 STP	10/20
59925	Palma Sola Park Channel Daybeacon 8	DAYMK IMCH	11415	208-20 STP	10/20
59935	Bradenton Beach City Channel	DAYMK MISSING	11425	081-22 STP	11/22
59940	Daybeacon 1 Bradenton Beach City Channel Daybeacon 2	STRUCT DEST	11425	082-22 STP	11/22
59945	Bradenton Beach City Channel Daybeacon 3	DAYMK MISSING	11425	083-22 STP	11/22
59955	Bradenton Beach City Channel Daybeacon 5	STRUCT DEST	11425	193-22 STP	20/22
59960	Bradenton Beach City South Channel Daybeacon 1	STRUCT DEST	11425	168-22 STP	18/22
59965	Bradenton Beach City South Channel Daybeacon 3	STRUCT DEST	11425	169-22 STP	18/22
59980	Bradenton Beach City Channel Junction Daybeacon A	STRUCT DEST	11425	084-22 STP	11/22
60065	Perico Harbor Marina Daybeacon 2	STRUCT DEST	11415		24/09
60085	Perico Harbor Marina Daybeacon 6	DAYMK MISSING	11415	N/A	24/09
60120	Perico Harbor Marina Daybeacon 13	HAZ NAV/DAYMK MISSING	11415	089-22 STP	11/22
60130	Perico Harbor Marina Daybeacon 15	DAYMK MISSING	11415	N/A	24/09
60190	Anna Maria Channel Daybeacon 1	STRUCT DMGD	11415	172-22 STP	18/22
60195	Anna Maria Channel Daybeacon 2	DAYMK MISSING	11415	1090-19 STP	49/19
60230	Anna Maria Channel Daybeacon 9	STRUCT DEST/HAZ NAV	11415	572-20 STP	39/20
60305	Tampa Bay Skyway Pier Southeast Light	LT EXT	11411	993-18 STP	42/18
60310	Tampa Bay Skyway Pier Northeast Light	LT EXT	11411	994-18 STP	42/18
60635	Bayway Isles Channel Daybeacon 3	STRUCT DEST	11411	448-20 STP	26/20
60700	Gulfport Yacht Basin Channel Range Front Light	LT EXT	11411	477-22 STP	41/22
60705	Gulfport Yacht Basin Channel Range Rear Light	LT EXT	11411	477-22 STP	41/22
60770	Pasadena Yacht Club Channel Daybeacon 6	STRUCT DEST/HAZ NAV	11415	447-21 STP	45/21
60780	Pasadena Yacht Club Channel Daybeacon 9	DAYMK MISSING	11411	307-21 STP	29/21
61140	Jungle Estates Daybeacon 4	STRUCT DEST		038-22 STP	04/22
61150	Jungle Estates Daybeacon 6	STRUCT DEST	11411	416-19 STP	16/19
61165	Jungle Beach Daybeacon 1	STRUCT DEST	11411	316-20 STP	16/20
61170	Jungle Beach Daybeacon 2	STRUCT DEST/HAZ NAV/DAYMK MISSING	11411	385-19 STP	16/19
61180	Jungle Beach Daybeacon 4	DAYMK DMGD	11411	317-21 STP	31/21
61215	Jungle Beach Daybeacon 11	STRUCT DEST	11411	273-20 STP	13/20
61300	Bay Pines Channel Daybeacon 27	STRUCT DEST/HAZ NAV		055-23 STP	07/23
61345	War Veterans Memorial Park Daybeacon 4 Caladaci Island Channel Daybeacon 7	STRUCT DEST/HAZ NAV		109-23 STP	15/23
61935	Caladesi Island Channel Daybeacon 7	DAYMK MISSING	11411	324-22 STP	37/22
61955	Caladesi Island Channel Daybeacon 12	DAYMK MISSING	11411		24/19
62005	Marker 1 Marina Channel Daybeacon 7	STRUCT DEST		697-10 STP	23/10

DISCREPANCIES (PRIVATE AIDS) CORRECTED

LLNR	Aid Name	Status	Chart No.	BNM Ref.	LNM St	LNM End
44740	Vero Shores Daybeacon 7	REBUILT/RECOVERED	11476		20/17	21/23
44750	Vero Shores Daybeacon 9	REBUILT/RECOVERED	11476		20/17	21/23

PLATFORM DISCREPAN	CIES				
Name	Status	Position	BNM Ref.	LNM St	LNM End
None					
PLATFORM DISCREPAN	CIES CORRECTED				
Name	Status	Position	BNM Ref.	LNM St	LNM End
None					

SECTION III - TEMPORARY CHANGES and TEMPORARY CHANGES CORRECTED

This section contains temporary changes and corrections to Aids to Navigation for this edition. When charted aids are temporarily relocated for dredging, testing, evaluation, or marking an obstruction, a temporary correction shall be listed in Section IV giving the new position.

LLNR	Aid Name	Status	Chart No.	BNM Ref.	LNM St	LNM End
2370.7	Charleston Harbor Channel Lighted Buoy 7	RELOCATED FOR DREDGING	11528	376-22 CHA	51/22	
2375	Charleston Harbor Channel Lighted Buoy 8	RELOCATED FOR DREDGING	11528	377-22 CHA	51/22	
2375.5	Charleston Harbor Channel Lighted Buoy 9	RELOCATED FOR DREDGING	11528	378-22 CHA	51/22	
2380	Charleston Harbor Channel Lighted Buoy 10	RELOCATED FOR DREDGING	11528	369-22 CHA	51/22	
395.5	Charleston Harbor Channel Lighted Buoy 11	RELOCATED FOR DREDGING	11528	379-22 CHA	51/22	
2400	Charleston Harbor Channel Lighted Buoy 12	RELOCATED FOR DREDGING	11528	370-22 CHA	51/22	
400.2	Charleston Harbor Channel Lighted Buoy 13	RELOCATED FOR DREDGING	11528	372-22 CHA	51/22	
2400.5	Charleston Harbor Channel Lighted Buoy 14	RELOCATED FOR DREDGING	11528	373-22 CHA	51/22	
405	Charleston Harbor Channel Lighted Buoy 15	RELOCATED FOR DREDGING	11518	374-22 CHA	51/22	
2410	Charleston Harbor Channel Lighted Buoy 16	RELOCATED FOR DREDGING	11518	375-22 CHA	51/22	
2752	HLK Terminal Lighted Buoy A	DISCONTINUED FOR DREDGING	11524		15/19	
2753	HLK Terminal Lighted Buoy B	DISCONTINUED FOR DREDGING	11524		15/19	
580	Bloody Point Range Lighted Bell Buoy 8	RELOCATED FOR DREDGING	11505	331-22 CHA	51/22	
600	Bloody Point Range Lighted Buoy 10	RELOCATED FOR DREDGING	11505	332-22 CHA	51/22	
605	Bloody Point Range Lighted Buoy 11	RELOCATED FOR DREDGING	11505	333-22 CHA	51/22	
615	Bloody Point Range Lighted Buoy 13	RELOCATED FOR DREDGING	11505	334-22 CHA	51/22	
055	Kings Island Turning Basin Light 12	DISCONTINUED FOR DREDGING	11514	086-20 JAX	14/20	
5060	Kings Island Turning Basin Light 14	DISCONTINUED FOR DREDGING	11514	086-20 JAX	14/20	
5845	Cumberland Sound Lighted Buoy 32	RELOCATED FOR DREDGING	11503	034-23 JAX	11/23	
7080	Amelia River Lighted Buoy 8	RELOCATED FOR DREDGING	11503	200-20 JAX	41/20	
7125	St Johns River Entrance Lighted Buoy 3	RELOCATED FOR DREDGING	11491		13/23	
7130	St Johns River Entrance Lighted Buoy 4	RELOCATED FOR DREDGING	11491		13/23	
7150	St Johns River Lighted Buoy 8	DISCONTINUED FOR DREDGING	11491		15/23	
7180	Mayport Basin Channel Buoy 2	RELOCATED FOR DREDGING	11491		13/23	
7185	Mayport Basin Channel Lighted Buoy 4	RELOCATED FOR DREDGING	11491		13/23	
7190	St Johns River Lighted Buoy 10	RELOCATED FOR DREDGING	11491		18/23	
	St Johns River Lighted Buoy 11	RELOCATED FOR DREDGING	11491		18/23	
7195						

TEMPORARY CHANGES

7315	White Shells Cut Lighted Buoy 27	RELOCATED FOR DREDGING	11491		18/23
7345	Fulton Cutoff Lighted Buoy 35	RELOCATED FOR DREDGING	11491	208-20 JAX	10/20
7490	Dunn Creek Cut Lighted Buoy 55	RELOCATED FOR DREDGING	11491		18/23
9610	Canaveral Harbor Approach Channel Lighted Buoy 8	RELOCATED FOR DREDGING	11478	093-23 JAX	21/23
9625	Canaveral Harbor Entrance Channel Lighted Buoy 10	RELOCATED FOR DREDGING	11478	093-23 JAX	21/23
9650	Canaveral Harbor Entrance Channel Lighted Buoy 13	RELOCATED FOR DREDGING	11478	093-23 JAX	21/23
9690	Canaveral Harbor Entrance Channel Lighted Buoy 15	RELOCATED FOR DREDGING	11478	093-23 JAX	21/23
10125	St Lucie Inlet Buoy 5	DISCONTINUED FOR DREDGING	11472	049-22 MIA	11/22
10130	St Lucie Inlet Buoy 6	DISCONTINUED	11472	049-22 MIA	11/22
10320	Port Everglades Entrance Range Front Light	Other	11470	225-20 MIA	50/20
16965	Capri Pass Daybeacon 5	Other	11430	165-21 STP	16/21
17165	Big Marco Pass-Gordon Pass Daybeacon 3	Other	11430		42/22
21355	Stump Pass Buoy 4	DISCONTINUED	11425		37/21
21867	Manatee River Daybeacon 3	TRUB	11415	269/21 STP	26/21
25585.2	Johns Pass Channel Buoy 2A	RELOCATED DUE TO SHOALING	11411	078-21 STP	09/21
25585.5	Johns Pass Channel Buoy 3	RELOCATED DUE TO SHOALING	11411	078-21 STP	09/21
28520	Homosassa River Daybeacon 46	TRUB		092-23 STP	13/23
28525	Homosassa River Daybeacon 47	TRUB		092-23 STP	13/23
28550	Homosassa River Daybeacon 54	TRUB		092-23 STP	13/23
28555	Homosassa River Daybeacon 55	TRUB		092-23 STP	13/23
28560	Homosassa River Daybeacon 56	TRUB	1114	092-23 STP	13/23
28585	Homosassa River Daybeacon 59	TRUB	1114	092-23 STP	13/23
28600	Homosassa River Daybeacon 63	TRUB		092-23 STP	13/23
28605	Homosassa River Daybeacon 63A	TRUB		092-23 STP	13/23
28610	Homosassa River Daybeacon 64	TRUB		092-23 STP	13/23
28620	Homosassa River Daybeacon 66	TRUB		092-23 STP	13/23
28640	Homosassa River Daybeacon 70	TRUB		092-23 STP	13/23
32390	Bahia De Mayaguez Buoy 10	DISCONTINUED FOR DREDGING	25673	033-20 SJN	36/20
35885	Elba Island Cut Light 4	TRLB	11507	288-21 CHA	50/21
36060	Wilmington River Light 38	TRLT	11507	240-22 CHA	38/22
37830	Cumberland Sound Lighted Buoy 32	RELOCATED FOR DREDGING	11503	034-23 JAX	11/23
37960	Amelia River Lighted Buoy 8	RELOCATED FOR DREDGING	11503	200-20 JAX	41/20
38355	Pablo Creek Buoy 4	TRUB	11491	024-21 JAX	04/21
38893	Tolomato River Light 58A	DISCONTINUED FOR DREDGING	11485	168-20 JAX	37/20
39540	Matanzas River Buoy 81D	DISCONTINUED	11485	107-17 JAX	16/17
40500	Ponce De Leon Cut Buoy 2	RELOCATED DUE TO SHOALING	11485	132-22 JAX	34/22
46240	Jupiter Inlet Buoy 2	TRLB	11472	037-23 MIA	11/23
47824	Biscayne Bay Buoy 7A	DISCONTINUED	11467	051-22 MIA	12/22
47828	Biscayne Bay Buoy 7B	DISCONTINUED	11467	051-22 MIA	12/22
50712	St Lucie River Daybeacon 8A	Other	11472	064-21 MIA	14/21

		Big Marco Pass-Gordon Pass Temporary Buoy 1B	ESTABLISHED	11430		42/22	
		Capri Pass Temporary Buoy 5	ESTABLISHED	11430		42/22	
		Cooper River Temporary Lighted Buoy 72A	ESTABLISHED	11524	242-22 CHA	39/22	
		Gunnison Cut Temporary Buoy 73A	ESTABLISHED			42/21	
		Savannah River Entrance Temporary V- AIS Range Front Light	ESTABLISHED	11505		22/22	
		Savannah River Entrance Temporary V- AIS Range Rear Light	ESTABLISHED	11505		22/22	
ТЕМРО	RARY CHANG	ES CORRECTED					
	LLNR	Aid Name	Status	Chart No.	BNM Ref.	LNM St	LNM End
None							
PLATFO	ORM TEMPORA	ARY CHANGES					
Na	ame	Status		Position	BNM Ref.	LNM St	LNM End
None							
		ARY CHANGES CORRECTED					
				Position	PNM Dof	LNM St	I NM End
None	ame	Status		Position	BNM Ref.	LINIM SL	LNM End
		SECTION IV - (CHART CORREC	TIONS			
	ction contains co	n contains corrections to federally and private prrective actions affecting chart(s). Correction decide which chart(s) are to be corrected. Th	s appear numerically by	/ chart number, and	pertain to that cha		tion.
Chart Number	Chart Edition	Edition Last Local Notice Horizonta Date to Mariners Datum R		Current Local Notice to Mari	ners		
I 12327 Chart Ti		III. 19-APR-97 Last LNM: 26/97 NAD 83 / YORK HARBOR - RARITAN RIVER	I .	. I 27/97			
	ADD NAT	NEW YORK HARBOR	CGD01 at 40-41-	09.001N 074-02-48	3.001W		
	I.Green rective C ction	Dican I	I . Position				
		e chart correction action is temporary in natur are toward the light from seaward. The nom					noted.
4148	3rd E <i>Title:</i> Havana to	Ed. 01-OCT-18 Last LNM: 37/21					21/23
	Main Panel 42	20 HAVANA TO TAMPA BAY Page/Side	9: -	CCD07			
(Temp)	CHANGE	Whale Harbor Channel Daybeacon 6 TRLB "WR6", Q R		CGD07 at 24-56-14	4.014N	080-36	5-20.488W
11411 Chart1		Ed. 01-JUL-20 Last LNM: 26/22 al Waterway Tampa Bay to Port Richey ICW -TAMPA BAY TO PORT RICHEY. Pag					21/23
(Temp)	RELOCATE	Anclote River Light 29 TRLB, Q G		CGD07 from 28-09- to 28-09	-58.309N -58.190N		6-47.428W 6-47.367W
11425	41st						21/23
Gnaili		al Waterway Charlotte Harbor to Tampa Ba CW-CHARLOTTE HARBOR TO TAMPA BA	-				
				CGD07			

	RELOCATE	Longboat Pass Buoy 2A			from 27-26-19.786N to 27-26-18.856N CGD07	082-41-48.978W 082-41-48.915W
	RELOCATE	Longboat Pass Buoy 3			from 27-26-23.352N to 27-26-22.942N	082-41-47.372W 082-41-47.433W
11459 Chart		m Beach and Approache		NAD 83		21/23
	Main Panel 35	3 Port of Palm Beach ar	nd Approaches Page/S	Side: -		
	LAST EDITION	05-Jul-23. Comparable of coverage is available. Se Nautical Charts" in Section	: 11459 will be published. It or larger scale Electronic Nav ee "Cancellation of NOAA Pa on I of this LNM for details. //www.charts.noaa.gov/MCI	vigational Chart (ENC) per and Raster A list of all canceled	NOS 	
11467 Chart		I Waterway West Palm I		NAD 83		21/23
	CHART FL-10	SW - WEST PALM BEAC	H TO MIAMI. Page/Side: I	N/A	CGD07	
	RELOCATE	Biscayne Bay Daybeacor	1 3 4		from 25-49-35.474N to 25-49-35.437N	080-10-23.510W 080-10-23.497W
11472 Chart		I Waterway Palm Shore	Last LNM: 08/22 s to West Palm Beach;Lox VEST PALM BEACH. Page			21/23
	RELOCATE	Indian River (South Sect	ion) Daybeacon 47		CGD07 from 27-54-18.554N to 27-54-18.541N	080-30-31.779W 080-30-31.780W
	Main Panel 29	1 PALM SHORES TO W	EST PALM BEACH FLORI	DA KK-LL Page/S		
	LAST EDITION	02-Aug-23. Comparable	: 11472 will be published. It or larger scale Electronic Na ble. See "Cancellation of NC	avigational Chart	NOS 	
		Nautical Charts" in Section	on I of this LNM for details. //www.charts.noaa.gov/MCI	A list of all canceled		
11476 Chart	24th <i>Title:</i> Cape Cana	Nautical Charts" in Section NOAA charts is at https:	on I of this LNM for details.	A list of all canceled		21/23
	Title: Cape Cana	Nautical Charts" in Section NOAA charts is at https:, Ed. 01-JUN-19 veral to Bethel Shoal	on I of this LNM for details. //www.charts.noaa.gov/MCl	A list of all canceled D/Dole.shtml. NAD 83		21/23
	Title: Cape Cana Main Panel 30	Nautical Charts" in Section NOAA charts is at https: Ed. 01-JUN-19 veral to Bethel Shoal 6 CAPE CANAVERAL T	on I of this LNM for details. //www.charts.noaa.gov/MCI Last LNM: 10/21	A list of all canceled D/Dole.shtml. NAD 83 ge/Side: -	CGD07 from 28-23-51.699N to 28-23-52.607N CGD07	21/23 080-33-25.699W 080-33-24.669W
Chart (Temp)	Title: Cape Cana Main Panel 30	Nautical Charts" in Section NOAA charts is at https:, Ed. 01-JUN-19 veral to Bethel Shoal 6 CAPE CANAVERAL T Canaveral Harbor Approx	on I of this LNM for details. //www.charts.noaa.gov/MCI Last LNM: 10/21 O BETHEL SHOAL Pa	A list of all canceled D/Dole.shtml. NAD 83 ge/Side: -	from 28-23-51.699N to 28-23-52.607N CGD07 from 28-24-37.241N to 28-24-38.747N	080-33-25.699W
Chart (Temp)	Title: Cape Cana Main Panel 30 RELOCATE RELOCATE	Nautical Charts" in Section NOAA charts is at https:, Ed. 01-JUN-19 veral to Bethel Shoal 6 CAPE CANAVERAL T Canaveral Harbor Approx Canaveral Harbor Entrar	on I of this LNM for details. //www.charts.noaa.gov/MCI Last LNM: 10/21 O BETHEL SHOAL Pa ach Channel Lighted Buoy 8	A list of all canceled D/Dole.shtml. NAD 83 ge/Side: -	from 28-23-51.699N to 28-23-52.607N CGD07 from 28-24-37.241N to 28-24-38.747N CGD07 from 28-24-29.417N to 28-24-27.995N	080-33-25.699W 080-33-24.669W 080-34-28.628W
Chart (Temp) (Temp)	Title: Cape Cana Main Panel 300 RELOCATE RELOCATE RELOCATE	Nautical Charts" in Section NOAA charts is at https:, Ed. 01-JUN-19 veral to Bethel Shoal 6 CAPE CANAVERAL T Canaveral Harbor Approx Canaveral Harbor Entrar Canaveral Harbor Entrar No new editions of chart 02-Aug-23. Comparable (ENC) coverage is availa Nautical Charts" in Section	on I of this LNM for details. //www.charts.noaa.gov/MCI Last LNM: 10/21 O BETHEL SHOAL Pa ach Channel Lighted Buoy 8 nce Channel Lighted Buoy 10	A list of all canceled D/Dole.shtml. NAD 83 ge/Side: -	from 28-23-51.699N to 28-23-52.607N CGD07 from 28-24-37.241N to 28-24-38.747N CGD07 from 28-24-29.417N	080-33-25.699W 080-33-24.669W 080-34-28.628W 080-34-28.575W 080-34-46.018W
Chart (Temp) (Temp) (Temp) 11478	Title: Cape Cana Main Panel 30 RELOCATE RELOCATE RELOCATE LAST EDITION 26th Title: Port Canav	Nautical Charts" in Section NOAA charts is at https:, Ed. 01-JUN-19 veral to Bethel Shoal 6 CAPE CANAVERAL T Canaveral Harbor Approx Canaveral Harbor Entrar Canaveral Harbor Entrar Canaveral Harbor Entrar No new editions of chart 02-Aug-23. Comparable (ENC) coverage is availa Nautical Charts" in Section NOAA charts is at https:, Ed. 01-OCT-18 reral;Canaveral Barge Ca	on I of this LNM for details. //www.charts.noaa.gov/MCI Last LNM: 10/21 O BETHEL SHOAL Pa ach Channel Lighted Buoy 10 nce Channel Lighted Buoy 11 c Channel Lighted Buoy 11 c 11476 will be published. It or larger scale Electronic Na ble. See "Cancellation of NC on I of this LNM for details. //www.charts.noaa.gov/MCI Last LNM: 22/20 anal Extension	A list of all canceled D/Dole.shtml. NAD 83 ge/Side: -	from 28-23-51.699N to 28-23-52.607N CGD07 from 28-24-37.241N to 28-24-38.747N CGD07 from 28-24-29.417N to 28-24-27.995N NOS	080-33-25.699W 080-33-24.669W 080-34-28.628W 080-34-28.575W 080-34-46.018W 080-34-46.450W
Chart (Temp) (Temp) (Temp) 11478	Title: Cape Cana Main Panel 30 RELOCATE RELOCATE RELOCATE LAST EDITION 26th Title: Port Canav	Nautical Charts" in Section NOAA charts is at https:, Ed. 01-JUN-19 veral to Bethel Shoal 6 CAPE CANAVERAL T Canaveral Harbor Approx Canaveral Harbor Entrar Canaveral Harbor Entrar Canaveral Harbor Entrar No new editions of chart 02-Aug-23. Comparable (ENC) coverage is availa Nautical Charts" in Section NOAA charts is at https:, Ed. 01-OCT-18	on I of this LNM for details. //www.charts.noaa.gov/MCI Last LNM: 10/21 O BETHEL SHOAL Pa ach Channel Lighted Buoy 10 nce Channel Lighted Buoy 11 c Channel Lighted Buoy 11 c 11476 will be published. It or larger scale Electronic Na ble. See "Cancellation of NC on I of this LNM for details. //www.charts.noaa.gov/MCI Last LNM: 22/20 anal Extension	A list of all canceled D/Dole.shtml. NAD 83 ge/Side: -	from 28-23-51.699N to 28-23-52.607N CGD07 from 28-24-37.241N to 28-24-38.747N CGD07 from 28-24-29.417N to 28-24-27.995N NOS	080-33-25.699W 080-33-24.669W 080-34-28.628W 080-34-28.575W 080-34-46.018W 080-34-46.450W
Chart (Temp) (Temp) (Temp) 11478	Title: Cape Cana Main Panel 30 RELOCATE RELOCATE RELOCATE LAST EDITION 26th Title: Port Canav	Nautical Charts" in Section NOAA charts is at https:// Ed. 01-JUN-19 veral to Bethel Shoal 6 CAPE CANAVERAL T Canaveral Harbor Approx Canaveral Harbor Entrar Canaveral Harbor Entrar Canaveral Harbor Entrar No new editions of chart 02-Aug-23. Comparable (ENC) coverage is availa Nautical Charts" in Section NOAA charts is at https:// Ed. 01-OCT-18 reral;Canaveral Barge Ca	on I of this LNM for details. //www.charts.noaa.gov/MCI Last LNM: 10/21 O BETHEL SHOAL Pa ach Channel Lighted Buoy 10 nce Channel Lighted Buoy 11 c Channel Lighted Buoy 11 c 11476 will be published. It or larger scale Electronic Na ble. See "Cancellation of NC on I of this LNM for details. //www.charts.noaa.gov/MCI Last LNM: 22/20 anal Extension	A list of all canceled D/Dole.shtml. NAD 83 ge/Side: -	from 28-23-51.699N to 28-23-52.607N CGD07 from 28-24-37.241N to 28-24-38.747N CGD07 from 28-24-29.417N to 28-24-27.995N NOS	080-33-25.699W 080-33-24.669W 080-34-28.628W 080-34-28.575W 080-34-46.018W 080-34-46.450W
Chart (Temp) (Temp) (Temp) 11478 <i>Chart</i>	Title: Cape Cana Main Panel 30 RELOCATE RELOCATE RELOCATE LAST EDITION 26th Title: Port Canav CHART FL-PO	Nautical Charts" in Section NOAA charts is at https:// Ed. 01-JUN-19 veral to Bethel Shoal 6 CAPE CANAVERAL T Canaveral Harbor Approximation Canaveral Harbor Entrar Canaveral Harbor Entrar Canaveral Harbor Entrar No new editions of chart 02-Aug-23. Comparable (ENC) coverage is availa Nautical Charts" in Section NOAA charts is at https:// Peral;Canaveral Barge Ca ORT CANAVERAL. Page	on I of this LNM for details. //www.charts.noaa.gov/MCI Last LNM: 10/21 O BETHEL SHOAL Pa ach Channel Lighted Buoy 10 nce Channel Lighted Buoy 11 ince Channel Lighted Buoy 12 ince Channel Lighted Buoy 12	A list of all canceled D/Dole.shtml. NAD 83 ge/Side: - will be canceled on avigational Chart DAA Paper and Raster A list of all canceled D/Dole.shtml. NAD 83	from 28-23-51.699N to 28-23-52.607N CGD07 from 28-24-37.241N to 28-24-38.747N CGD07 from 28-24-29.417N to 28-24-27.995N NOS 	080-33-25.699W 080-33-24.669W 080-34-28.628W 080-34-28.575W 080-34-46.018W 080-34-46.450W 21/23 080-33-25.699W
Chart (Temp) (Temp) (Temp) 11478 <i>Chart</i> (Temp)	Title: Cape Cana Main Panel 300 RELOCATE RELOCATE RELOCATE LAST EDITION 26th Title: Port Canav CHART FL-PO RELOCATE RELOCATE	Nautical Charts" in Section NOAA charts is at https:, Ed. 01-JUN-19 veral to Bethel Shoal 6 CAPE CANAVERAL T Canaveral Harbor Approx Canaveral Harbor Entrar Canaveral Harbor Entrar Canaveral Harbor Entrar No new editions of chart 02-Aug-23. Comparable (ENC) coverage is availa Nautical Charts" in Section NOAA charts is at https:, Ed. 01-OCT-18 reral;Canaveral Barge Ca ORT CANAVERAL. Page Canaveral Harbor Approx	on I of this LNM for details. //www.charts.noaa.gov/MCI Last LNM: 10/21 O BETHEL SHOAL Pa ach Channel Lighted Buoy 1 ace Channel Lighted Buoy 1 Last LNM: 22/20 anal Extension e/Side: N/A ach Channel Lighted Buoy 8	A list of all canceled D/Dole.shtml. NAD 83 ge/Side: -	from 28-23-51.699N to 28-23-52.607N CGD07 from 28-24-37.241N to 28-24-37.241N to 28-24-37.241N to 28-24-29.417N to 28-24-27.995N NOS CGD07 from 28-23-51.699N to 28-23-52.607N CGD07 from 28-24-37.241N to 28-24-38.747N	080-33-25.699W 080-33-24.669W 080-34-28.628W 080-34-28.575W 080-34-46.018W 080-34-46.450W 21/23 080-33-25.699W 080-33-24.669W 080-34-28.628W

	Main Panel 287	7 PORT CANAVERAL	Page/Side: -		Noc	
	LAST EDITION	30-Aug-23. Comparable o (ENC) coverage is availab Nautical Charts" in Section	11478 will be published. It r larger scale Electronic Na le. See "Cancellation of NO n I of this LNM for details. / www.charts.noaa.gov/MCD	vigational Chart AA Paper and Raster A list of all canceled	NOS 	
11481 Chart1	••	s to Port Canaveral	Last LNM: 44/18	NAD 83		21/23
	Main Panel 323	3 APPROACHES TO POP	RT CANAVERAL Page	/Side: -	CGD07	
(Temp)	RELOCATE	Canaveral Harbor Approa	ch Channel Lighted Buoy 8		from 28-23-51.699N to 28-23-52.607N CGD07	080-33-25.699W 080-33-24.669W
(Temp)	RELOCATE	Canaveral Harbor Entranc	e Channel Lighted Buoy 10		from 28-24-37.241N to 28-24-38.747N CGD07	080-34-28.628W 080-34-28.575W
(Temp)	RELOCATE	Canaveral Harbor Entranc	e Channel Lighted Buoy 13		from 28-24-29.417N to 28-24-27.995N CGD07	080-34-46.018W 080-34-46.450W
(Temp)	RELOCATE	Canaveral Harbor Entranc	e Channel Lighted Buoy 15		from 28-24-33.586N to 28-24-33.381N NOS	080-36-57.119W 080-37-00.599W
	LAST EDITION	30-Aug-23. Comparable o (ENC) coverage is availab Nautical Charts" in Section	11481 will be published. It r larger scale Electronic Na le. See "Cancellation of NO n I of this LNM for details. / www.charts.noaa.gov/MCD	vigational Chart AA Paper and Raster A list of all canceled		
11484	25th I	Ed. 01-FEB-19	Last LNM: 10/21	NAD 83		21/23
Chart1		eon Inlet to Cape Canave	eral			
	Main Panel 289	PONCE DE LEON INLE	T TO CAPE CANAVERAL	Page/Side: -	CGD07	
(Temp)	RELOCATE		ch Channel Lighted Buoy 8		from 28-23-51.699N to 28-23-52.607N CGD07	080-33-25.699W 080-33-24.669W
(Temp)	RELOCATE	Canaveral Harbor Entranc	e Channel Lighted Buoy 10		from 28-24-37.241N to 28-24-38.747N CGD07	080-34-28.628W 080-34-28.575W
(Temp)	RELOCATE		e Channel Lighted Buoy 13		from 28-24-29.417N to 28-24-27.995N NOS	080-34-46.018W 080-34-46.450W
	LAST EDITION	02-Aug-23. Comparable o (ENC) coverage is availab Nautical Charts" in Section	11484 will be published. It r larger scale Electronic Na le. See "Cancellation of NO n I of this LNM for details. / www.charts.noaa.gov/MCD	vigational Chart AA Paper and Raster A list of all canceled	-	
11485	39th I	Ed. 01-SEP-20	Last LNM: 24/22	NAD 83		21/23
Chart1		I Waterway Tolomato Riv	er to Palm Shores			
	Main Panel 279	O TOLOMATO RIVER TO	PALM SHORES FLORIDA	A FF-GG Page/Sid		
	LAST EDITION	02-Aug-23. Comparable o (ENC) coverage is availab Nautical Charts" in Section	11485 will be published. It r larger scale Electronic Na le. See "Cancellation of NO n I of this LNM for details. www.charts.noaa.gov/MCD	vigational Chart AA Paper and Raster A list of all canceled	NOS 	
11489 Chart1	41st I <i>Title:</i> Intracoasta	Ed. 01-OCT-19 I Waterway St. Simons S	Last LNM: 24/22 ound to Tolomato River	NAD 83		21/23
		•	TOLOMATO RIVER BB-0	CC Page/Side: -	NOC	
	LAST EDITION	02-Aug-23. Comparable o (ENC) coverage is availab Nautical Charts" in Section	11489 will be published. It r larger scale Electronic Na le. See "Cancellation of NO n I of this LNM for details. www.charts.noaa.gov/MCD	vigational Chart AA Paper and Raster A list of all canceled	NOS 	
11491 Chart1	40th I <i>Title:</i> St. Johns F	Ed. 01-SEP-19 River-Atlantic Ocean to Ja	Last LNM: 26/22 acksonville	NAD 83		21/23
	Main Panel 26	5 ST JOHNS RVR - ATLA	NTIC OCEAN TO JACKS	ONVILLE FL Page	e/ Side: - NOS	

LAST EDITION						
	No new editions of chart 30-Aug-23. Comparable of (ENC) coverage is availab Nautical Charts" in Section NOAA charts is at https://	or larger scale Electronic ole. See "Cancellation of on I of this LNM for deta	Novigational Chart NOAA Paper and Raster ils. A list of all canceled			
-	Ed. 01-FEB-19 Entrance Cumberland So 9 ST MARYS ENTRANCI	• •	NAD 83 ND AND KINGS BAY		21/	/23
LAST EDITION	No new editions of chart 30-Aug-23. Comparable of (ENC) coverage is availab Nautical Charts" in Sectio NOAA charts is at https:/	or larger scale Electronic ole. See "Cancellation of on I of this LNM for deta	Novigational Chart NOAA Paper and Raster ils. A list of all canceled	NOS 		
11505 5th E ChartTitle: Savannah	••••	Last LNM: 21/22	NAD 83		21/	/23
	00 SAVANNAH RIVER A	PPROACH. Page/Side	:: A			
LAST EDITION	No new editions of chart 02-Aug-23. Comparable of (ENC) coverage is availab Nautical Charts" in Section NOAA charts is at https:/	or larger scale Electronic ole. See "Cancellation of on I of this LNM for deta	Novigational Chart NOAA Paper and Raster ils. A list of all canceled	NOS 		
	Sound, Brunswick Harb		NAD 83		21/	/23
Main Panel 24	6 ST SIMONS SOUND BI		& TURTLE RIVER Pa	ige/Side: - NOS		
LAST EDITION	No new editions of chart 02-Aug-23. Comparable of (ENC) coverage is availat Nautical Charts" in Sectio NOAA charts is at https://	or larger scale Electronic ole. See "Cancellation of on I of this LNM for deta	Novigational Chart NOAA Paper and Raster ils. A list of all canceled			
11507 36th	Ed. 01-JUN-15	Last LNM: 08/22	NAD 83		21/	/23
	al Waterway Beaufort Riv 7 BEAUFORT RIVER TO		d			
Main Panel 24	•	ST SIMONS SOUND S 11507 will be published or larger scale Electronic ble. See "Cancellation of on I of this LNM for deta	d IDE A. Page/Side: A . It will be canceled on c Navigational Chart NOAA Paper and Raster ils. A list of all canceled	NOS 		
Main Panel 24 LAST EDITION 11512 66th	7 BEAUFORT RIVER TO No new editions of chart 02-Aug-23. Comparable of (ENC) coverage is availab Nautical Charts" in Sectio NOAA charts is at https://	ST SIMONS SOUND S 11507 will be published or larger scale Electronic ole. See "Cancellation of in I of this LNM for deta /www.charts.noaa.gov/l Last LNM: 21/22	d IDE A. Page/Side: A . It will be canceled on c Navigational Chart NOAA Paper and Raster ils. A list of all canceled	NOS 	 21/	/23
Main Panel 24 LAST EDITION 11512 66th ChartTitle: Savannah	 7 BEAUFORT RIVER TO No new editions of chart 02-Aug-23. Comparable of (ENC) coverage is availab Nautical Charts" in Section NOAA charts is at https:// Ed. 01-JUN-20 	ST SIMONS SOUND S 11507 will be published or larger scale Electronic ole. See "Cancellation of in I of this LNM for deta /www.charts.noaa.gov/I Last LNM: 21/22 d	d IDE A. Page/Side: A . It will be canceled on Navigational Chart NOAA Paper and Raster ils. A list of all canceled MCD/Dole.shtml. NAD 83		 21/	/23
Main Panel 24 LAST EDITION 11512 66th ChartTitle: Savannah Main Panel 23	7 BEAUFORT RIVER TO No new editions of chart 02-Aug-23. Comparable of (ENC) coverage is availat Nautical Charts" in Sectio NOAA charts is at https:// Ed. 01-JUN-20 River and Wassaw Sound	ST SIMONS SOUND S 11507 will be published or larger scale Electronic ole. See "Cancellation of in I of this LNM for deta /www.charts.noaa.gov/I Last LNM: 21/22 d ID WASSAW SOUND - 11512 will be published or larger scale Electronic ole. See "Cancellation of in I of this LNM for deta	d IDE A. Page/Side: A . It will be canceled on Navigational Chart NOAA Paper and Raster ils. A list of all canceled MCD/Dole.shtml. NAD 83 Page/Side: - . It will be canceled on Navigational Chart NOAA Paper and Raster ils. A list of all canceled	NOS NOS	 21/ 	/23
Main Panel 24 LAST EDITION 11512 66th ChartTitle: Savannah Main Panel 23 LAST EDITION 11513 29th ChartTitle: St. Helena	 7 BEAUFORT RIVER TO No new editions of chart 02-Aug-23. Comparable of (ENC) coverage is availat Nautical Charts" in Sectio NOAA charts is at https:// Ed. 01-JUN-20 River and Wassaw Sound 1 SAVANNAH RIVER AN No new editions of chart 02-Aug-23. Comparable of (ENC) coverage is availat Nautical Charts" in Sectio No new editions of chart 02-Aug-23. Comparable of (ENC) coverage is availat Nautical Charts" in Sectio NOAA charts is at https:// Ed. 01-AUG-19 Sound to Savannah River 	ST SIMONS SOUND S 11507 will be published or larger scale Electronic ole. See "Cancellation of in I of this LNM for deta /www.charts.noaa.gov/l Last LNM: 21/22 d ID WASSAW SOUND - 11512 will be published or larger scale Electronic ole. See "Cancellation of in I of this LNM for deta /www.charts.noaa.gov/l Last LNM: 21/22 or	d IDE A. Page/Side: A . It will be canceled on Navigational Chart NOAA Paper and Raster ils. A list of all canceled MCD/Dole.shtml. NAD 83 Page/Side: - . It will be canceled on NoAA Paper and Raster ils. A list of all canceled MCD/Dole.shtml. NAD 83			/23
Main Panel 24 LAST EDITION 11512 66th ChartTitle: Savannah Main Panel 23 LAST EDITION 11513 29th ChartTitle: St. Helena	 7 BEAUFORT RIVER TO No new editions of chart 02-Aug-23. Comparable of (ENC) coverage is availat Nautical Charts" in Sectio NOAA charts is at https:// Ed. 01-JUN-20 River and Wassaw Sound 1 SAVANNAH RIVER AN No new editions of chart 02-Aug-23. Comparable of (ENC) coverage is availat Nautical Charts" in Sectio NOAA charts is at https:// Ed. 01-AUG-19 	ST SIMONS SOUND S 11507 will be published or larger scale Electronic ole. See "Cancellation of in I of this LNM for deta /www.charts.noaa.gov/l Last LNM: 21/22 d ID WASSAW SOUND - 11512 will be published or larger scale Electronic ole. See "Cancellation of in I of this LNM for deta /www.charts.noaa.gov/l Last LNM: 21/22 or	d IDE A. Page/Side: A . It will be canceled on Navigational Chart NOAA Paper and Raster ils. A list of all canceled MCD/Dole.shtml. NAD 83 Page/Side: - . It will be canceled on NoAA Paper and Raster ils. A list of all canceled MCD/Dole.shtml. NAD 83	NOS 		
Main Panel 24 LAST EDITION 11512 66th ChartTitle: Savannah Main Panel 23 LAST EDITION 11513 29th ChartTitle: St. Helena Main Panel 25	 7 BEAUFORT RIVER TO No new editions of chart 02-Aug-23. Comparable of (ENC) coverage is availat Nautical Charts" in Sectio NOAA charts is at https:// Ed. 01-JUN-20 River and Wassaw Sound 1 SAVANNAH RIVER AN No new editions of chart 02-Aug-23. Comparable of (ENC) coverage is availat Nautical Charts" in Sectio No new editions of chart 02-Aug-23. Comparable of (ENC) coverage is availat Nautical Charts" in Sectio NOAA charts is at https:// Ed. 01-AUG-19 Sound to Savannah River 	ST SIMONS SOUND S 11507 will be published or larger scale Electronic ole. See "Cancellation of in I of this LNM for deta /www.charts.noaa.gov/I Last LNM: 21/22 d ID WASSAW SOUND - 11512 will be published or larger scale Electronic ole. See "Cancellation of in I of this LNM for deta /www.charts.noaa.gov/I Last LNM: 21/22 or O SAVANNAH RIVER - 11513 will be published or larger scale Electronic ole. See "Cancellation of in I of this LNM for deta	d SIDE A. Page/Side: A . It will be canceled on Navigational Chart NOAA Paper and Raster ils. A list of all canceled MCD/Dole.shtml. NAD 83 Page/Side: - . It will be canceled on NOAA Paper and Raster ils. A list of all canceled MCD/Dole.shtml. NAD 83 Page/Side: - . It will be canceled on NAD 83 Page/Side: - . It will be canceled on Navigational Chart NOAA Paper and Raster ils. A list of all canceled on Navigational Chart NOAA Paper and Raster ils. A list of all canceled			
Main Panel 24 LAST EDITION 11512 66th ChartTitle: Savannah Main Panel 23 LAST EDITION 11513 29th ChartTitle: St. Helena Main Panel 25 LAST EDITION	 7 BEAUFORT RIVER TO No new editions of chart 02-Aug-23. Comparable of (ENC) coverage is availab Nautical Charts" in Sectio NOAA charts is at https:// Ed. 01-JUN-20 River and Wassaw Sound 1 SAVANNAH RIVER AN No new editions of chart 02-Aug-23. Comparable of (ENC) coverage is availab Nautical Charts" in Sectio NOAA charts is at https:// Ed. 01-AUG-19 Sound to Savannah Rives 3 ST HELENA SOUND To No new editions of chart 30-Aug-23. Comparable of (ENC) coverage is availab NOAA charts is at https:// Ed. 01-AUG-19 Sound to Savannah Rives 3 ST HELENA SOUND To No new editions of chart 30-Aug-23. Comparable of (ENC) coverage is availab Nautical Charts" in Sectio NOAA charts is at https:// 	ST SIMONS SOUND S 11507 will be published or larger scale Electronic ole. See "Cancellation of in I of this LNM for deta /www.charts.noaa.gov/I Last LNM: 21/22 d ID WASSAW SOUND - 11512 will be published or larger scale Electronic ole. See "Cancellation of in I of this LNM for deta /www.charts.noaa.gov/I Last LNM: 21/22 or O SAVANNAH RIVER - 11513 will be published or larger scale Electronic ole. See "Cancellation of in I of this LNM for deta /www.charts.noaa.gov/I Last LNM: 03/22 oges	d SIDE A. Page/Side: A . It will be canceled on Navigational Chart NOAA Paper and Raster ils. A list of all canceled MCD/Dole.shtml. NAD 83 Page/Side: - . It will be canceled on NOAA Paper and Raster ils. A list of all canceled MCD/Dole.shtml. NAD 83 Page/Side: - . It will be canceled on NAAD 83 Page/Side: -	NOS 	 21/ 	
Main Panel 24 LAST EDITION 11512 66th ChartTitle: Savannah Main Panel 23 LAST EDITION 11513 29th ChartTitle: St. Helena Main Panel 25 LAST EDITION 11516 32nd ChartTitle: Port Royal Main Panel 22	 7 BEAUFORT RIVER TO No new editions of chart 02-Aug-23. Comparable of (ENC) coverage is availab Nautical Charts" in Sectio NOAA charts is at https:// Ed. 01-JUN-20 River and Wassaw Sound 1 SAVANNAH RIVER AN No new editions of chart 02-Aug-23. Comparable of (ENC) coverage is availab Nautical Charts" in Sectio NOAA charts is at https:// Ed. 01-AUG-19 Sound to Savannah Rives 3 ST HELENA SOUND To No new editions of chart 30-Aug-23. Comparable of (ENC) coverage is availab NOAA charts is at https:// Ed. 01-AUG-19 Sound to Savannah Rives 3 ST HELENA SOUND To No new editions of chart 30-Aug-23. Comparable of (ENC) coverage is availab Nautical Charts" in Sectio NOAA charts is at https:// Ed. 01-DEC-13 Sound and Inland Passa 	ST SIMONS SOUND S 11507 will be published or larger scale Electronic ble. See "Cancellation of in I of this LNM for deta /www.charts.noaa.gov/I Last LNM: 21/22 d ID WASSAW SOUND - 11512 will be published or larger scale Electronic ble. See "Cancellation of in I of this LNM for deta /www.charts.noaa.gov/I Last LNM: 21/22 or O SAVANNAH RIVER - 11513 will be published or larger scale Electronic ole. See "Cancellation of in I of this LNM for deta /www.charts.noaa.gov/I Last LNM: 03/22 or AND INLAND PASSAC	d SIDE A. Page/Side: A . It will be canceled on : Navigational Chart NOAA Paper and Raster ils. A list of all canceled MCD/Dole.shtml. NAD 83 Page/Side: - . It will be canceled on : Navigational Chart NOAA Paper and Raster ils. A list of all canceled MCD/Dole.shtml. NAD 83 Page/Side: - . It will be canceled on : Navigational Chart NOAA Paper and Raster ils. A list of all canceled MCD/Dole.shtml. NAD 83 NaD 83 SES. Page/Side: N/A	NOS 	 21/ 	/23

02-Aug-23. Comparable or larger scale Electronic Navigational Chart (ENC) coverage is available. See "Cancellation of NOAA Paper and Raster Nautical Charts" in Section I of this LNM for details. A list of all canceled NOAA charts is at https://www.charts.noaa.gov/MCD/Dole.shtml.		
11518 38th Ed. 01-APR-12 Last LNM: 19/22 NAD 83 ChartTitle: Intracoastal Waterway Casino Creek to Beafort River Main Panel 224 ICW CASINO CREEK TO BEAUFORT RIVER SIDE A. Page/Side: A		21/23
LAST EDITION No new editions of chart 11518 will be published. It will be canceled on 02-Aug-23. Comparable or larger scale Electronic Navigational Chart (ENC) coverage is available. See "Cancellation of NOAA Paper and Raster Nautical Charts" in Section I of this LNM for details. A list of all canceled NOAA charts is at https://www.charts.noaa.gov/MCD/Dole.shtml.	NOS 	
11521 32nd Ed. 01-AUG-18 Last LNM: 19/22 NAD 83 ChartTitle: Charleston Harbor and Approaches Main Panel 230 CHARLESTON HARBOR AND APPROACHES Page/Side: -		21/23
LAST EDITION No new editions of chart 11521 will be published. It will be canceled on 30-Aug-23. Comparable or larger scale Electronic Navigational Chart (ENC) coverage is available. See "Cancellation of NOAA Paper and Raster Nautical Charts" in Section I of this LNM for details. A list of all canceled NOAA charts is at https://www.charts.noaa.gov/MCD/Dole.shtml.	NOS 	
11524 54th Ed. 01-JUN-15 Last LNM: 26/22 NAD 83 ChartTitle: Charleston Harbor Main Panel 215 CHARLESTON HARBOR. Page/Side: A		21/23
LAST EDITION No new editions of chart 11524 will be published. It will be canceled on 30-Aug-23. Comparable or larger scale Electronic Navigational Chart (ENC) coverage is available. See "Cancellation of NOAA Paper and Raster Nautical Charts" in Section I of this LNM for details. A list of all canceled NOAA charts is at https://www.charts.noaa.gov/MCD/Dole.shtml.	NOS 	-
11528 3rd Ed. 01-MAR-19 Last LNM: 19/22 NAD 83 <i>ChartTitle:</i> Charleston Harbor Entrance and Approach Main Panel 257 CHARLESTON HARBOR ENTRANCE AND APPROACH Page/Sid	de: - NOS	21/23
LAST EDITION No new editions of chart 11528 will be published. It will be canceled on 30-Aug-23. Comparable or larger scale Electronic Navigational Chart (ENC) coverage is available. See "Cancellation of NOAA Paper and Raster Nautical Charts" in Section I of this LNM for details. A list of all canceled NOAA charts is at https://www.charts.noaa.gov/MCD/Dole.shtml.		
11531 23rd Ed. 01-SEP-12 Last LNM: 39/20 NAD 83 ChartTitle: Winyah Bay to Bulls Bay Main Panel 229 WINYAH BAY TO BULLS BAY. Page/Side: N/A		21/23
LAST EDITION No new editions of chart 11531 will be published. It will be canceled on 30-Aug-23. Comparable or larger scale Electronic Navigational Chart (ENC) coverage is available. See "Cancellation of NOAA Paper and Raster Nautical Charts" in Section I of this LNM for details. A list of all canceled NOAA charts is at https://www.charts.noaa.gov/MCD/Dole.shtml.	NOS 	
11532 23rd Ed. 01-SEP-19 Last LNM: 39/20 NAD 83 ChartTitle: Winyah Bay Main Panel 212 WINYAH BAY Page/Side: -		21/23
LAST EDITION No new editions of chart 11532 will be published. It will be canceled on 02-Aug-23. Comparable or larger scale Electronic Navigational Chart (ENC) coverage is available. See "Cancellation of NOAA Paper and Raster Nautical Charts" in Section I of this LNM for details. A list of all canceled NOAA charts is at https://www.charts.noaa.gov/MCD/Dole.shtml.	NOS 	
11534 40th Ed. 01-SEP-19 Last LNM: 10/21 NAD 83 ChartTitle: Intracoastal Waterway Myrtle Grove Sound and Cape Fear River to Casino Creek		21/23
Main Panel 202 MYRTLE GROVE SOUND AND CAPE FEAR RIVER TO CASINO CRE LAST EDITION No new editions of chart 11534 will be published. It will be canceled on 02-Aug-23. Comparable or larger scale Electronic Navigational Chart	EK Page/Side: - NOS 	

11535 ChartTitle	13th Ed. :: Little River Inlet to	01-FEB-12 Winyah Bay Er	Last LNM: 39/20 trance	NAD 83		21/23
	AST EDITION No ne 30-Au (ENC) Nautic	w editions of char g-23. Comparable coverage is availa al Charts" in Sect	TO WINYAH BAY ENTR t 11535 will be published or larger scale Electronic able. See "Cancellation of ion I of this LNM for deta ://www.charts.noaa.gov/	. It will be canceled on Navigational Chart NOAA Paper and Raster ils. A list of all canceled	NOS 	
This s	action contains adva	nce notice of ann			incoming temporary chan	nges such as dredging, etc.

This section contains advance notice of approved projects, changes to aids to navigation, or upcoming temporary changes such as dredging, etc. Mariners are advised to use caution while transiting these areas.

SUMMARY OF ADVANCED APPROVED PROJECTS

Approved Project(s) None

Advance Notice(s)

SOUTH CAROLINA – SEACOAST – CHARLESTON HARBOR AND APPROACHES – CHARLESTON ENTRANCE – CHARLESTON HARBOR - CHARLESTON HARBOR NORTH CHANNEL - COOPER RIVER

The following changes have been approved to the Aids to Navigation System for the above waterways:

All aids to navigation in the above channels from Charleston Entrance LB C (LLNR 200) to Cooper River LB 60 (LLNR 2925) will be permanently relocated to a position approximately 36ft/12yds, outside of the channel toe. In addition, Charleston Entrance LB 2A (LLNR TBD) and Cooper River LB 60A (LLNR TBD) will be established using the same criteria/distance outside the channel toe. Mariners are advised to keep an eye out in future Local Notice to Mariners publications for all position changes. Chart corrections and Light List changes will be published as the aids are permanently relocated/established at their newly assigned positions.

Charts: 11524 11528

SOUTH CAROLINA - CHARLESTON HARBOR - COOPER RIVER

The following changes have been approved to the Aids to Navigation System in the Charleston Harbor Channel.

Drum Island Channel RFL (LLNR 2705) will be permanently relocated to approximate position: 32-48-37.501N/079-54-37.113W. An all-around additional light mounted on top of the RFL Optic, displaying the same Q R flash characteristics and synchronized with the RFL will be established.

Drum Island Channel RRL (LLNR 2710) will be permanently relocated to approximate position: 32-48-34.809N/079-54-32.197W. Drum Island Channel RRL Passing Light (LLNR 2710.1) will be permanently established. Two (2) synchronized optics will be mounted on opposite ends of the structure platform and display a FI W 6s flash characteristic. Chart 11524 LNM: 35/22

GEORGIA – ST SIMONS SOUND The following changes have been approved to the Aids to Navigation System for the above waterways:

Cedar Hammock RFL (LLNR 6195) will be changed to a 24 hour optic with the flash characteristic remaining a Q G. All day marks will be permanently discontinued. In addition, the RFL will be relocated from 31-06-00.881N/081-28-05.071W to approximate position: 31-06-02.52N/081-27-57.913W. The RFL structure will also include (1) additional light mounted on top of and synchronized with the RFL optic.

Cedar Hammock RRL (LLNR 6200) will be changed to a 24 hour optic with the flash characteristic remaining an Iso G 6s. All day marks will be permanently discontinued. In addition, the RRL will be relocated from 31-05-50.223N/081-28-52.144W to approximate position: 31-05-58.964N/081-28-13.654W.

Cedar Hammock RR Passing Lights (LLNR TBD) will be established on the NW and SE corners of the platform for Cedar Hammock RRL. Both optics will be synchronized and display a flash characteristic of FL W 2.5s.

Chart 11506

GEORGIA – SAVANNAH RIVER AND WASSAW SOUND – LOWER FLATS RANGE

The following changes have been approved to the Aids to Navigation system in the Savannah River:

Lower Flats Range Front Light (LLNR 4830) will be relocated to approximate position 32-04-17.195N/080-57-16.944W. Lower Flats Range Rear Light (LLNR 4835) will be relocated to approximate position 32-04-16.700N/080-57-13.509W. Chart 11512

GEORGIA – DOBOY SOUND TO FERNANDINA

The following changes have been approved to the Aids to Navigation system in the St. Simons Sound Entrance Channel.

LNM: 40/21

Ref. LNM

Project Date

LNM: 50/20

LNM: 05/22

will allow for a more reliable and cost effective optic to be used for this aid without degrading safe navigation while approaching or exiting the St. Simons Sound Entrance Channel. Chart 11502 LNM: 03/23

St. Simons Sound LB STS (LLNR 515/6030) will have the nominal range of the optic reduced from 7NM to 5NM. This reduction to the nominal range

GEORGIA - INTRACOASTAL WATERWAY – BEAUFORT RIVER TO ST. SIMONS SOUND – SAVANNAH RIVER TO ST. SIMONS SOUND - ELBA ISLAND CUT

The following changes have been approved to the Aids to Navigation System in the Georgia Intracoastal Waterway in the Elba Island Cut Channel off of the Savannah River:

Permanently relocate Elba Island Cut LT 2 (LLNR 35880) to approximate position 32-04-16.114N/080-58-22.621W. Light characteristics will change from an FI R 4s to FI R 2.5s.

Permanently relocate Elba Island Cut LT 4 (LLNR 35885) to approximate position 32-04-13.547N/080-58-30.212W. Permanently relocate Elba Island Cut LT 6 (LLNR 35890) to approximate position 32-04-05.586N/080-58-53.696W. Permanently relocate Elba Island Cut DBN 8 (LLNR 35895) to approximate position 32-03-54.409N/080-59-26.680W. Chart 11507 LNM: 11/22

GEORGIA - INTRACOASTAL WATERWAY - ST. SIMONS SOUND TO TOLOMATO RIVER - JEKYLL CREEK

Jekyll Creek Jetty RFL (LLNR 37290) will be permanently discontinued and converted to a red lateral lighted aid. This RFL serves no purpose as an RFL due to the RRL being permanently discontinued last year. Jekyll Creek DBN 10 (LLNR 37310) will be permanently discontinued.

The following changes have been approved to the Aids to Navigation system in the Cumberland River:

FLORIDA - CHARLOTTE HARBOR TO TAMPA BAY - VENICE INLET The following change has been approved to the Aid to Navigation system in the Venice Inlet.

The following changes have been approved to the Aids to Navigation system in the Jekyll Creek Channel:

Jekyll Creek LT 10 (LLNR 37310) will be established in approximate position: 31-05-21.372N/081-26-27.674W. This light will be installed on the structure of the current Jekyll Creek Jetty RFL and provide a Q R flash characteristic.

GEORGIA - INTRACOASTAL WATERWAY - ST SIMONS SOUND TO TOLOMATO RIVER - CUMBERLAND RIVER

Jekyll Creek DBN 10A (LLNR 37311) will be established in approximate position: 31-05-16.614N/081-26-18.659W. This DBN will be installed on the structure of current DBN 10.

Chart 11489

11489

Chart

Cumberland River LT 35 (LLNR 37405) will be relocated due to the water depth at current location being too deep for CG assets to effect repairs. The aid will be relocated approximately 453yds south of its current location in a depth of 15ft. This change will ensure safe navigation and keep the same alignment with the surrounding aids in the Cumberland River. Cumberland River LT 35 (LLNR 37405) will be relocated to approximate position 30-57-14.700N/081-25-44.460W.

Venice Inlet Daybeacon 2A (LLNR 21440) in position 27-06-45.542N/082-28-03.811W, will be permanently discontinued. Chart 11425 LNM: 50/22

FLORIDA - ST. JOHNS RIVER - SHERMAN CUT

The following changes have been approved to the Aids to Navigation System in the Sherman Cut Channel of the St. Johns River:

Sherman Cut RFL (LLNR 7235) will be relocated to approximate position: 30-22-44.220N/081-26-46.188W to align with the newly dredged channel. Sherman Cut RRL (LLNR 7240) will be relocated to approximate position: 30-22-26.194N/081-27-03.893W to align with the newly dredged channel.

In addition, both Sherman Cut RFL and Sherman Cut RRL will be changed to a 24 hour optic. All day marks will be permanently discontinued. Chart 11491 LNM: 51/20

FLORIDA - ST. JOHNS RIVER - MILE POINT

The following changes have been approved to the Aids to Navigation System in the Mile Point Channel of the St. Johns River:

Mile Point Lower RFL (LLNR 7260) will be relocated to approximate position: 30-22-44.551N/081-27-11.480W to align with the newly dredged channel

Mile Point Lower RRL (LLNR 7265) will be relocated to approximate position: 30-22-43.316N/081-27-14.558W to align with the newly dredged channel.

In addition, both Mile Point Lower RFL and Mile Point Lower RRL will be changed to a 24 hour optic. All day marks will be permanently discontinued. Chart 11491 LNM: 06/21

FLORIDA - ST. JOHNS RIVER - MILE POINT

The following changes have been approved to the Aids to Navigation System in the Mile Point Channel of the St. Johns River:

Mile Point Upper RFL (LLNR 7287) will be relocated to approximate position: 30-22-44.266N/081-27-12.139W to align with the newly dredged channel.

Mile Point Upper RRL (LLNR 7290) will be relocated to approximate position: 30-22-34.772N/081-26-58.725W to align with the newly dredged channel.

LNM: 35/22

LNM: 49/21

FLORIDA - ST. JOHNS RIVER

11491

The following changes have been approved to the Aids to Navigation System in the St. Johns River:

Training Wall RFL (LLNR 7295) will be relocated to approximate position: 30-23-48.120N/081-28-41.707W to align with the newly dredged channel. Training Wall RRL (LLNR 7300) will be relocated to approximate position: 30-23-57.479N/081-28-54.848W to align with the newly dredged channel.

In addition, both Mile Point Upper RFL and Mile Point Upper RRL will be changed to a 24 hour optic. All day marks will be permanently discontinued.

In addition, both Training Wall RFL and Training Wall RRL will be changed to a 24 hour optic. All day marks will be permanently discontinued. Chart 11491 LNM: 01/21

FLORIDA - PALM SHORES TO WEST PALM BEACH - LAKE WORTH INLET

The following change has been approved to the following Aid to Navigation system in Lake Worth Inlet:

Lake Worth Inlet Light 5 (LLNR 10205) will permanently be changed to Lake Worth Inlet Lighted Buoy 5 (LLNR 10205) and will continue to display an FI G 6s characteristic. Due to the deterioration of the current structure and the inability for a CG asset to properly rebuild, replacing the light with a lighted buoy will allow CG assets a much safer evolution when servicing the aid. This change will provide mariners with a more reliable signal while transiting Lake Worth Inlet.

Chart 11472

Chart

FLORIDA - STRAITS OF FLORIDA - FOWEY ROCKS TO ALLIGATOR REEF

The following change has been approved to the Aids to Navigation System in the Straits of Florida:

Pacific Reef Light (LLNR 935) optic to be upgraded to a more reliable LED (Light-emitting diode) lantern and the nominal range reduced to 7NM. Charts: 411 11013 11450 11460 11466 11469 LNM: 33/14

FLORIDA – INTRACOASTAL WATERWAY – ST SIMONS SOUND TO TOLOMATO RIVER – FERNANDINA BEACH - ST JOHNS **RIVER - KINGSLEY CREEK - SOUTH AMELIA RIVER**

The following changes have been approved to the Aids to Navigation System in Kingsley Creek and South Amelia River:

Kingsley Creek Cutoff RFL (LLNR 38020) and Kingsley Creek Cutoff RRL (LLNR 38025) will be permanently discontinued. These range lights provide no lateral significance and are not providing mariners with an accurate depiction of the channel center. With shifting shoals in the main channel the current range does not provide the proper range quality.

In addition, South Amelia River DBN 19 (LLNR 38040) will be permanently converted to South Amelia River LT 19 (LLNR 38040) and display a Q G flash characteristic. Along with this change South Amelia River LT 19 will be relocated to approximate position: 30-36-34.560N/081-28-47.880W. Chart 11489 INM: 07/21

FLORIDA – INTRACOASTAL WATERWAY – TOLOMATO RIVER TO PALM SHORES – BANANA RIVER

The following changes have been approved to the Aids to Navigation System in the Banana River:

FLORIDA - INTRACOASTAL WATERWAY – MIAMI TO MARATHON – TARPON BASIN

The U.S. Coast Guard will convert the fixed aids in the Banana River, south of the Canaveral Barge Canal, to floating aids. The current water depths prohibit the assigned maintenance vessel from repairing damage to the fixed piles. Upon becoming discrepant, these aids will be replaced with floating aids displaying similar characteristics. Chart 11485

Tarpon Basin Light 50 (LLNR 50415) nominal range will be reduced from 5NM to 4NM.

FLORIDA - INTRACOASTAL WATERWAY - ST. LUCIE INLET TO FORT MEYERS AND LAKE OKEECHOBEE - OKEECHOBEE WATERWAY - ST. LUCIE RIVER

The following change has been approved to the Aids to Navigation System in the St. Lucie River:

The following change has been approved to the Aids to Navigation System in Tarpon Basin:

Woods Point Daybeacon 1 (LLNR 50760) will be changed to Woods Point Buoy 1 (LLNR 50760). This change will give mariners a more reliable signal when transiting this channel.

Chart 11428

11450

25667

Chart

WEST INDIES – PUERTO RICO – BAHIA DE FAJARDO AND APPROACHES – LAS CROABAS

The following change has been approved to the Aid to Navigation system in the Las Croabas channel:

Las Croabas DBN 2 (LLNR 31170) will be changed to Las Croabas B 2 (LLNR 31170) and will remain at is current assigned position. The current daybeacon has been destroyed several times and without a Coast Guard asset to rebuild, therefore a contractor has to be procured and the aid remains discrepant longer than it should. This change should reduce the amount of discrepancies and when discrepant CG assets in the area will be able to correct in a more-timely manner. Chart

LNM: 16/21

LNM: 20/23

LNM: 08/21

LNM: 39/20

LNM: 44/16

LNM: 24/20

SECTION VI - PROPOSED CHANGES

Periodically, the Coast Guard evaluates its system of aids to navigation to determine whether the conditions for which the aids to navigation were established have changed. When changes occur, the feasibility of improving, relocating, replacing, or discontinuing aids are considered. This section contains notice(s) of non-approved, proposed projects open for comment. SPECIAL NOTE: Mariners are requested to respond in writing to the District office unless otherwise noted (see banner page for address).

PROPOSED WATERWAY PROJECTS OPEN FOR PUBLIC COMMENT

Proposed Project(s)

None

Closing Docket No.

Ref. LNM

Proposed Change Notice(s)

SOUTH CAROLINA – WINYAH BAY – WINYAH BAY CHANNEL

The following changes have been proposed to the aids to navigation system in the Winyah Bay Channel. The aids to navigation listed below will have the AIS signal permanently secured. In the event a major storm threatens the area, the AIS signal may be energized as a temporary measure.

Winyah Bay Rng A FL (LLNR 1875) MMSI: 993672112 Winyah Bay Rng A RL (LLNR 1880) MMSI: 993672113 Winyah Bay Rng B FL (LLNR 1910) MMSI: 993672114 Winyah Bay Rng B RL (LLNR 1915) MMSI: 993672115 Winyah Bay Rng C FL (LLNR 1940) MMSI: 993672116 Winyah Bay Rng C RL (LLNR 1945) MMSI: 993672117 Winyah Bay Rng D FL (LLNR 1970) MMSI: 993672118 Winyah Bay Rng D RL (LLNR 1975) MMSI: 993672119 Winyah Bay Lower Rng E FL (LLNR 2000) MMSI: 993672120 Winyah Bay Lower Rng E RL (LLNR 2005) MMSI: 993672121 Winyah Bay Upper Rng E FL (LLNR 2045) MMSI: 993672122 Winyah Bay Upper Rng E RL (LLNR 2050) MMSI: 993672123 Rabbit Island Chnl RFL (LLNR 2115) MMSI:9936722124 Rabbit Island Chnl RRL (LLNR 2120) MMSI 9936722125 Winyah Bay Chnl LBB 4 (LLNR 1885) MMSI: 993672127 Winyah Bay Chnl LB 7 (LLNR 1900) MMSI: 9936722128 Winyah Bay Chnl LB 8 (LLNR 1905) MMSI: 993672129 Winyah Bay Chnl LB 11 (LLNR 1930) MMSI: 993672130 Winyah Bay Chnl LB 12 (LLNR 1935) MMSI: 993672131 Winyah Bay Chnl LB 16 (LLNR 1965) MMSI: 993672132 Winyah Bay Chnl LB 18 (LLNR 1990) MMSI: 993672133 Winyah Bay Chnl LB 30 (LLNR 2100) MMSI: 993672134 Winyah Bay Chnl LT 33 (LLNR2110) MMSI: 993672135 Winyah Bay Chnl LB 39 (LLNR 2145) MMSI: 993672136 Winyah Bay Chnl LB 40 (LLNR 2150) MMSI: 993672137 Sampit Pt Chnl LT S (LLNR 2165) MMSI: 993672138

All comments should be emailed to: D07-SMB-DPWPublicComments@uscg.mil or andrew.m.engle@uscg.mil with Winyah Bay AIS as the subject line and be received by June 19, 2023. Comments can also be mailed to Commander (DPW), Seventh Coast Guard District 909 SE 1st Avenue (STE 406) Brickell Federal Plaza Bldg Miami FL 33131.

Chart 11531

SOUTH CAROLINA - CHARLESTON ENTRANCE - CHARLESTON HARBOR

The following changes have been proposed to the aids to navigation system in the Charleston Entrance Channel. The aids to navigation listed below will be moved 125 ft off the channel toe to provide additional room for commercial vessels to maneuver inside of the Charleston Entrance Channel.

Charleston Entrance LB C (LLNR 200/2370) Charleston Harbor LB 2 (LLNR 2370.2) Charleston Harbor LB 2A (LLNR 2370.21) Charleston Harbor LB 4 (LLNR 2370.4) Charleston Harbor LB 4 (LLNR 2370.6) Charleston Harbor LB 6 (LLNR 2370.7) Charleston Harbor LB 9 (LLNR 2375.5) Charleston Harbor LB 9 (LLNR 2375.5) Charleston Harbor LB 10 (LLNR 2380) Charleston Harbor LB 11 (LLNR 2395.5) Charleston Harbor LB 12 (LLNR 2400) Charleston Harbor LB 13 (LLNR 2400.2) Charleston Harbor LB 14 (LLNR 2400.5) Charleston Harbor LB 15 (LLNR 2405) Charleston Harbor LB 16 (LLNR 2405)

All comments should be emailed to: D07-SMB-DPWPublicComments@uscg.mil or andrew.m.engle@uscg.mil with Charleston Harbor Relocations as the subject line and be received by June 19, 2023. Comments can also be mailed to Commander (DPW), Seventh Coast Guard District 909 SE 1st Avenue (STE 406) Brickell Federal Plaza Bldg Miami FL 33131.

Chart 11528

LNM: 16/23

LNM: 16/23

SOUTH CAROLINA – WINYAH BAY/CHARLESTON ENTRANCE – CHARLESTON HARBOR

The U.S. Coast Guard is proposing the following change to the Aids to Navigation system in the Winyah Bay and Charleston Harbor Channels. The following aids to navigation will have their sound signal device permanently removed from the buoy hull. The positions and flash characteristics will remain unchanged.

Winyah Bay Channel LB 4 (LLNR 1885) will have the bell permanently removed.

Charleston Harbor Channel LB 18 (LLNR 2420) will have the bell permanently removed.

Charleston Harbor Channel LB 22 (LLNR 2440) will have the bell permanently removed.

All comments should be emailed to: D07-SMB-DPWPublicComments@uscq.mil or Andrew.m.engle@uscq.mil with Sector Charleston Bell Reduction as the subject line. Comments can also be mailed to: Commander (dpw), Seventh Coast Guard District, 909 SE 1st Ave (STE 406) Brickell Plaza Federal Bldg, Miami, FL. 33131-3050 to be received by May 29, 2023.

Charts: 11524 11528

11524

SOUTH CAROLINA-CHARLESTON HARBOR-CHARLESTON HARBOR NORTH CHANNEL The U.S. Coast Guard is proposing the following changes to the Aids to Navigation system in the Charleston Harbor North Channel. This change

will align the Bennis Reach Range with the newly relocated centerline of the Bennis Reach Channel. This will ensure the safe navigation of marine traffic transiting within the Bennis Reach Channel. Bennis Reach RFL (LLNR 2505.5) will be relocated to approximate position 32-47-15.433N/079-55-25.965W with an approximate focal height of 29'. The flash characteristics of the optic will remain a Q R. Two passing lights displaying a FI W 2.5s will be mounted on opposite corners of the

platform with both lights synchronized. Bennis Reach RRL (LLNR 2506) will be relocated to approximate position 32-47-22.658N/079-55-42.841W with an approximate focal height of 71'. The new position will keep the RRL on land, located on the top level of a parking garage in downtown Charleston. The flash characteristics of the optic will remain a R Iso 6s.

Al comments should be emailed to: D07-SMB-DPWPublicComments@uscg.mil or Andrew.m.engle@uscg.mil with Bennis Reach Range as the subject line. Comments can also be mailed to: Commander (dpw), Seventh Coast Guard District, 909 SE 1st Ave (STE 406) Brickell Plaza Federal Bldg, Miami, FL. 33131-3050 to be received by June 6, 2023.

GEORGIA – ALTAMAHA SOUND The following change is being proposed to the aids to navigation system in the Altamaha Sound waterway. Altamaha Sound Shoal Light (LLNR 5960) will be permanently discontinued. This aid to navigation does not serve any purpose given there are no lateral aids within Altamaha Sound. Coast Guard assets are presently unable to service this light due to severe shoaling. Altamaha Sound Shoal Light is currently being advertised as discrepant, missing one of the three pilings, both day marks, and the optics. Upon approval of this proposal, we will recommend to NOAA to chart the remaining two pilings on the appropriate charts to display a "piling" symbol.

All comments should be emailed to: D07-SMB-DPWPublicComments@uscg.mil or andrew.m.engle@uscg.mil with Altamaha Sound Shoal Light as the subject line. Comments can also be mailed to Commander (DPW), Seventh Coast Guard District 909 SE 1st Avenue (STE 406) Brickell Federal Plaza Bldg Miami FL 33131 to be received by June 25, 2023.

Chart 11507

Chart

FLORIDA - KEY WEST HARBOR AND APPROACHES - KEY WEST MAIN CHANNEL

The U.S. Coast Guard is proposing the following changes to the Aids to Navigation System in the Key West Main Channel.

Key West Main Channel Lighted Buoy 3A (LLNR 14825) flash characteristics will be changed from FI G 6s to FI G 4s.

Western Triangle Lighted Buoy 5 (LLNR 14830) flash characteristics will be changed from FI G 4s to FI G 2.5s.

All comments should be emailed to: D07-SMB-DPWPublicComments@uscq.mil or Jessica.a.Wolchak-Benggio@uscq.mil with Key West Main Channel as the subject line. Comments can also be mailed to Commander (dpw), Seventh Coast Guard District, 909 SE 1st Ave (STE 406) Brickell Plaza Federal Building, Miami FL 33131-3050 to be received by June 9, 2023.

Chart 11441

FLORIDA - DRY TORTUGAS - GARDEN KEYS - FORT JEFFERSON EAST CHANNEL

The U.S. Coast Guard is proposing the following changes to the Aids to Navigation System in Dry Tortugas National Park.

The following aids to navigation will be permanently discontinued:

Fort Jefferson East Channel Daybeacon 2 (LLNR 15465)

Fort Jefferson East Channel Daybeacon 3 (LLNR 15470)

Fort Jefferson East Channel Daybeacon 5 (LLNR 15475)

Fort Jefferson East Channel Daybeacon 6 (LLNR 15480) Fort Jefferson East Channel Daybeacon 7 (LLNR 15485)

Fort Jefferson East Channel Daybeacon 8 (LLNR 15490)

Fort Jefferson East Channel Daybeacon 9 (LLNR 15495)

Dry Tortugas Southeast Channel Daybeacon 5 (LLNR 15465) will be established in approximate position 24-38-09.969N / 082-52-29.999W

All comments should be emailed to: D07-SMB-DPWPublicComments@uscg.mil or Jessica.a.Wolchak-Benggio@uscg.mil with Dry Tortugas National Park as the subject line. Comments can also be mailed to Commander (dpw), Seventh Coast Guard District, 909 SE 1st Ave (STE 406) Brickell Plaza Federal Building, Miami FL 33131-3050 to be received by June 9, 2023.

Chart 11434 LNM: 17/23

LNM: 12/23

LNM: 01/23

LNM: 15/23

LNM: 15/23

FLORIDA - GULF OF MEXICO - TAMPA BAY AND ST. JOSEPH SOUND - TAMPA BAY ENTRANCE

The U.S. Coast Guard is proposing the following changes to the Aids to Navigation System in the Tampa Bay Entrance.

Tampa Bay Lighted Buoy T (LLNR 1390/22225) will have the RACON signal T (-) permanently discontinued.

All comments should be emailed to: D07-SMB-DPWPublicComments@uscg.mil or jessica.a.wolchak-benggio@uscg.mil with Tampa Bay Lighted Buoy T as the subject line. Comments can also be mailed to Commander (dpw), Seventh Coast Guard District, 909 SE 1st Ave (STE 406) Brickell Plaza Federal Building, Miami, FL. 33131-3050 to be received by June 9, 2023.

Chart 11412 LNM: 15/23

FLORIDA - ANCLOTE KEYS TO CRYSTAL RIVER - HOMOSASSA BAY - HOMOSASSA RIVER

The U.S. Coast Guard is proposing the following changes to the Aids to Navigation System in the Homosassa River. The aids to navigation listed below will permanently be changed from Homosassa River Daybeacon 33 (LLNR 28455) to Homosassa River Buoy 33 (LLNR 28455) Homosassa River Daybeacon 34 (LLNR 28460) to Homosassa River Buoy 34 (LLNR 28460) Homosassa River Daybeacon 46 (LLNR 28520) to Homosassa River Buoy 46 (LLNR 28520) Homosassa River Daybeacon 47 (LLNR 28525) to Homosassa River Buoy 47 (LLNR 28525) Homosassa River Daybeacon 54 (LLNR 28550) to Homosassa River Buoy 54 (LLNR 28550) Homosassa River Daybeacon 55 (LLNR 28555) to Homosassa River Buoy 55 (LLNR 28555) Homosassa River Daybeacon 56 (LLNR 28560) to Homosassa River Buoy 56 (LLNR 28560) Homosassa River Daybeacon 59 (LLNR 28585) to Homosassa River Buoy 59 (LLNR 28585) Homosassa River Daybeacon 62 (LLNR 28595) to Homosassa River Buoy 62 (LLNR 28595) Homosassa River Daybeacon 63 (LLNR 28600) to Homosassa River Buoy 63 (LLNR 28600) Homosassa River Daybeacon 63A (LLNR 28605) to Homosassa River Buoy 63A (LLNR 28605) Homosassa River Daybeacon 64 (LLNR 28610) to Homosassa River Buoy 64 (LLNR 28610) Homosassa River Daybeacon 66 (LLNR 28620) to Homosassa River Buoy 66 (LLNR 28620) Homosassa River Daybeacon 70 (LLNR 28640) to Homosassa River Buoy 70 (LLNR 28640) Homosassa River Daybeacon 75 (LLNR 28680) to Homosassa River Buoy 75 (LLNR 28680)

All comments should be emailed to: D07-SMB-DPWPublicComments@uscg.mil or jessica.a.wolchak-benggio@uscg.mil with Homosassa River ATON Change as the subject line. Comments can also be mailed to Commander (dpw), Seventh Coast Guard District, 909 SE 1st Ave (STE 406) Brickell Plaza Federal Building, Miami, FL. 33131-3050 to be received by July 9, 2023.

Chart 11400 LNM: 19/23

SECTION VII - GENERAL

This section contains information of general concern to the Mariners. Mariners are advised to use caution while transiting these areas.

DREDGING AND MARINE CONSTRUCTION CAUTIONS

Mariners are cautioned to stay clear of dredge, booster, floating (pontoon) and submerged pipelines, barges, derricks and operating wires associated with dredging and marine construction operations. Operators of vessels of all types should be aware that dredges and floating pipelines are held in place by cables, attached to anchors some distance away from the equipment. Buoys are attached to the anchors so that the anchors may be moved as the dredge advances and the location of the submerged pipelines are marked by buoys on each side of the channel. Mariners are cautioned to strictly comply with the Inland Rules of the Road when approaching, passing and leaving the area of operations, and remain a safe distance away from the dredge, booster, buoys, cables, pipeline, barges, derricks, wires and related equipment. Dredging projects are usually conducted 24/7.

Sequence of Notices:

South Carolina, Georgia, Florida Atlantic Coast, Straits of Florida, Florida Keys, Florida Gulf Coast, Florida ICW, West Indies.

SOUTH CAROLINA - LITTLE RIVER LNLET TO WINYAH BAY ENTRANCE - NORTH MYRTLE BEACH: Ocean Outfall Construction project.

Manson Construction Co. will be constructing a trestle and excavating an underwater coffer cell commencing on or about March 1, 2023 with an estimated completion date of December 31, 2023. This operation will start on the beach and extend seaward from 18th Avenue North, North Myrtle Beach to complete an outfall structure installation. During this process there will be obstructions in the water at the location of the trestle and the structure in the water, adjacent to the trestle. The trestle will go from the beach through the surf zone and 1200 feet out to open water. These operations will pose a hazard to vessels traveling within 1200 feet of the beach and mariners need to take caution. The obstruction will have lights and signage to better show its position in the water. For further information contact: the Project Manager, David French at (904) 431-2920. LNM: 12/23

Chart 11535

update SOUTH CAROLINA - LITTLE RIVER LNLET TO WINYAH BAY ENTRANCE - MYRTLE BEACH: Cable Laying (update May 16, 2023).

Marine Contractors and Consultants (MCC) and Guice Offshore will be conducting pre-lay grapnel runs (Route clearance) and cable laying operations to include diving operations. Operations will be conducted May 15, 2023 through May 24, 2023, 24 hours a day, 7 days a week. Vessel GO AMERICA will be monitoring VHF-FM Channel 16 and Channel 72. The area of work is bound by the follow coordinates:

33 38.7995N / 078 55.4504W 33 36.2517N / 078 52.0319W 33 34.9924N / 078 49.3257W 33 39.0480N / 078 55.6340W

It is requested that other vessels give at least 600 feet separation from the subject vessel, when sighted, in consideration of their restricted

LNM: 20/23

LNM: 39/22

LNM: 15/21

LNM: 20/23

LNM: 47/18

May 16, 2023). maneuverability. For further information contact: Captain Christos Dimou - FIRMINA Project Manager (617) 671-4634 or c.dimou@mcc.com.cy Chart 11535 LNM: 19/23

SOUTH CAROLINA - LITTLE RIVER LNLET TO WINYAH BAY ENTRANCE - MYRTLE BEACH: Cable Laying (update

SOUTH CAROLINA – CHARLESTON HARBOR – BENNIS REACH: AIS Signal Activation and Changes to Aids to Navigation. The U.S. Coast Guard has temporarily established the following Virtual Aids with V-AIS signals:

Bennis Reach Temporary Range Front Light in position 32-47-15.433N/079-55-25.965W. MMSI# 993672689 assigned. Bennis Reach Temporary Range Rear Light in position 32-47-22.658N/079-55-42.841W. MMSI# 993672510 assigned. Chart 11524 LNM: 17/23

SOUTH CAROLINA - CHARLESTON HARBOR - COOPER RIVER: Naval Vessel Protection Zone. Joint Base Charleston will be conducting explosive operations at Wharf Alpha on the Cooper River in Goose Creek, SC from May 22, 2023, to May 28, 2023. Mariners are advised a Naval Vessel Protection Zone exists around all U.S. Naval Vessels greater than 100 feet in length. Mariners are urged to use caution while transiting the area.

This MSIB can be viewed at https://homeport.uscg.mil/port-directory/charleston. For questions or concerns regarding this MSIB, please contact onscene security assets via VHF-FM Channel 16, Joint Base Port Operations (843) 794-7746, Sector Charleston Waterways Management Division at (843) 740-3184, or the Sector's 24-hour Command Center at (843) 740-7050. Chart 11524

SOUTH CAROLINA - CHARLESTON HARBOR - COOPER RIVER: Wharf Bravo Debris Wharf Bravo at Joint Base Charleston is destroyed. There is a concentration of debris in the immediate vicinity of the wharf. Mariners are advised to exercise caution while transiting the area. For more information, please contact U.S. Coast Guard Sector Charleston Waterways Management Division at (843) 323-7761.

SOUTH CAROLINA - CHARLESTON HARBOR - ASHLEY RIVER: Citadel Marina Maintenance Dredging (Update: January 5,

2023. The ONEISCAU will perform minor maintenance dredging within the Marina basin and does not anticipate encroaching upon the navigation waters of the Ashley River. The vessel plans to remain at least 0.5 mile to 1 mile away from any channel markers. For further information, contact:

Chart 11524

update

2023). Maintenance Dredging is being conducted within The Citadel Marina in Charleston with an estimated completion date on or around December 31,

Chart 11524

Richard Spelman, Save The Sea Islands, (843) 870-7074.

update SOUTH CAROLINA – FOLLY RIVER: Shoaling (Update: May 23, 2023). Shoaling has been reported to a depth of two-feet in the channel extending from Folly River Lighted Buoy 2 (LLNR 3734) through Folly River Buoy 16 (LLNR 3750.7). Additional shoaling exists between Folly River Buoy 16 (LLNR 3750.7) and Folly River Buoy 17A (LLNR 3750.9).

Starting May 24, 2023 through May 25, 2023, the U.S. Coast Guard will be relocating several aids to navigation from the federal channel to positions in the river that mark the best available water depths. For questions or concerns, please contact the Sector Charleston 24-hour Command Center at (843) 740-3184. Mariners are advised to transit the area with caution.

SOUTH CAROLINA - STONO AND NORTH EDISTO RIVERS – NORTH EDISTO RIVER – STEAMBOAT CREEK: Oyster Farm Project (Update: May 27, 2022). Kalista/Sanders Oyster Farm will be conducting construction activities in Steamboat Creek near the North Edisto River and Edisto Island in

Charleston, South Carolina. The activities include the installation of a total of 700 floating OysterGro cages in one project area. The cages will be configured in 28 trawls (or groups) of 25 cages per trawl, with each end of the trawl being anchored by an auger. From the shoreline, the trawls will be established 50 feet from the MLW line and continue channelward with 25 feet of spacing between parallel trawls. The perimeter of the project will extend up to approximately 205 feet wide and 1,685 feet in total linear length. The project area will be marked with five temporary white "Danger Obstruction" buoys which will be relocated as the project progresses and eventually replaced by permanent markers. Operations began around July 13, 2020 and are expected to conclude during September 2023. For further information regarding this project, please contact USCG Sector Charleston, Waterways Management Division at (843) 323-7761. LNM: 28/20

SOUTH CAROLINA – ATLANTIC OCEAN/CALIBOGUE SOUND - ST HELENA SOUND TO SAVANNAH RIVER – HILTON HEAD ISLAND: Dredging Operations(Update: February 6, 2023).

Gator Dredging will be conducting dredging on the southern end of Hilton Head Island beginning November 14, 2022 with an estimated completion date of June 2, 2023. The dredge MIRANDA JO will be dredging Baynard Creek, Braddock Creek, and Harbour Town on a 24 hours a day 7 days a week basis. A pipeline will be connecting these areas to the placement disposal area to the south of Hilton Head Island. Mariners are urged to use extreme caution in the area, minimize wake, and proceed with caution after passing arrangements have been made with MIRANDO JO on VHF channels 16 or 68. Floating and submerged high density polythylene (HDPE) pipeline will be utilized in the hydraulic dredging

operations of the channel & marina. Pipeline, work vessels, dredge barge, booster pump barge(s) and buoys will be visibly lighted and marked. Equipment will be in the area until all work is complete and can change configuration daily. Vessels and/or equipment will be in multiple locations at the same time. For further information, contact: Zach Wiand at (727) 385-7727. Charts: 11512 11513 11516 LNM: 44/22

SOUTH CAROLINA - INTRACOASTAL WATERWAY - CASINO CREEK TO BEAUFORT RIVER - WINYAH BAY - CHARLESTON HARBOR: Severe Shoaling.

There is severe shoaling at low-tide depths of 2 feet across the ICW in the vicinity of Isle of Palms between Winyah Bay-Charleston Harbor Daybeacon 117A (LLNR 34510.5) 32-47-11.607N/079-48-33.383W and Winyah Bay-Charleston Harbor Daybeacon 119 (LLNR 34520) 32-46-49.809N/079-49-23.561W. Mariners are advised to use extreme caution while transiting the area.

Chart 11518

Chart 11521

SAVANNAH RIVER: Shoaling. Shoaling has been reported to be encroaching into the channel in the vicinity of Ramshorn Creek LT 39 (LLNR 35825) and Ramshorn Creek LB 40 (LLNR 35827) causing significantly decreasing of the channel width. Mariners are advised to transit the area with caution.

Chart 11507

Chart 11507

Chart 11512

Chart 11512

SAVANNAH RIVER - WATTS CUT: Dredging Operations (Update: May 2, 2023). Southern Dredging Co., Inc. dredge CHEROKEE will be working in the Watts Cut portion between White Point Light 108 (LLNR 34945) and Watts Cut

The U.S. Coast Guard Marine Safety Unit (MSU) Savannah received notification from a large commercial vessel that their starboard anchor was lost in the Savannah anchorage area at position 31-58-46.080N / 080-30-55.620W. Mariners are advised to exercise caution if intending to anchor

near that location. As a reminder, notification should be immediately made if any vessel encounters a loss of anchor or anchoring capability. For further information regarding this notice or make notification about loss of anchor, contact the United States Coast Guard MSU Savannah, GA Command Duty Officer at (912) 247-0073.

update GEORGIA - SAVANNAH RIVER: Maintenance Dredging (Update: May 23, 2023).

GEORGIA - SAVANNAH ANCHORAGE: Possible Anchoring Hazard.

questions, please do not hesitate to call Marinex Construction, Inc: (843) 722-9083.

Marinex Construction, Inc. and the dredge WADMALAW is mobilizing to work in the Savannah River, just upriver of Ocean Terminal. Work will be performed on the Georgia Side in Savannah River, Savannah GA from roughly Ocean Terminal to Colonial Terminal/Safe Harbor Yachts area. Dredging is set to begin on May 15, 2023. The dredge will commence dredging and will operate on 24 hour 7 days a week basis with an estimated completion date of May 27, 2023. The dredge will then move near the Moran tug docks. Dredging will take place predominantly on the

GEORGIA - SAVANNAH RIVER: Dredging Operations (Update: May 8, 2023). Marinex Construction, Inc. dredge HAMPTON ROADS will be conducting dredging operations upriver of Marsh Island Turing Basin, across from Dundee Canal. Dredging downriver on the South Carolina side of the channel beginning April 27, 2023. The company does not anticipate dredging near any channel markers. The estimated time of completion in this area is expected to be June 1, 2023. Operations will continue, 24 hours per day, 7 days per week in this area. The dredge can be reached on VHF channels 13 and 16 for any concerned traffic. For further information, contact: Thomas Payne at (843) 722-9083.

red side from Fig Island Turning Basin to the USACE Depot, and the green side from Fig Island Turning Basin to the tug docks. Should you have any

Charts: 11512 11514

GEORGIA – ATLANTIC OCEAN - TYBEE ISLAND TO DOBOY SOUND - SAVANNAH RIVER ENTRANCE: AIS Signal Activation and Changes to Aids to Navigation. The U.S. Coast Guard has temporarily established the following Virtual Aids with V-AIS signals:

Savannah River Entrance Temporary V-AIS Range Front Light in position 31-58-11.743N/080-44-04.783W. MMSI# 993672999 assigned. Savannah River Entrance Temporary V-AIS Range Rear Light in position 31-58-29.345N/080-45-23.199W. MMSI# 993672301 assigned. Chart 11512 LNM: 22/22

GEORGIA – LITTLE OGEECHEE, GROVE RIVER, HOOVER CREEK: Construction Activities. The U.S. Coast Guard Marine Safety Unit (MSU) Savannah received notification from Georgia Power company of construction activities to replace transmission line structures at position 31-57-46.73N / 081-11-18.29W. The project will take place from May 2023 to March 2024 and spans tidal marshes and several waterways including Little Ogeechee River, Hoover Creek, and Grove River. Mariners are advised to exercise caution if intending to transit or anchor near that location.

Chart 11512 LNM: 16/23

GEORGIA - OSSABAW AND ST. CATHERINES SOUNDS – OSSABAW SOUND: Shoal (UPDATE: April 23, 2018).

GEORGIA - SAPELO AND DOBOY SOUNDS - SAPELO SOUND: Shoaling.

Significant shoaling has been found between Ossabaw North Channel Daybeacon 10 (LLNR 5760) in position 31-51-43.038N/081-02-05.559W and Ossabaw Sound North Channel Daybeacon 12 (LLNR 5770) in position 31-51-52.171N/081-03-26.282W.

The U.S. Coast Guard has received reports of shoaling encroaching in the Sapelo River Inlet, in the vicinity of Sapelo Sound Bouy 5 (LLNR 5850) and Sapelo Sound Bouy 6 (LLNR 5855). All mariners are requested to transit the area with caution.

GEORGIA - DOBOY SOUND TO FERNANDINA - ST ANDREWS SOUND: Sunken Vessel Marked With Temporary Buoy. St Andrew Sound Lighted Wreck Buoy non-lateral temporarily established in position: 31-00-51.000N / 081-20-59.460W in approximately 25 ft of water. Aid is attached to the outrigger of the sunken shrimp vessel it is marking. Wreckage is mostly submerged with outriggers barely visible above the water. Aid is marked with a yellow buoy and amber light with a quick flash with a 4 nm nominal range. All mariners are requested to transit the

area with caution.

LNM: 15/23

LNM: 28/22

LNM: 08/23

INM: 03/23

LNM: 07/23

LNM: 14/18

LNM: 50/21

SOUTH CAROLINA - INTRACOASTAL WATERWAY - BEAUFORT RIVER TO ST. SIMONS SOUND - CHARLESTON HARBOR -

LNM: 35/22 SOUTH CAROLINA - INTRACOASTAL WATERWAY - BEAUFORT RIVER TO ST. SIMONS SOUND - CHARLESTON HARBOR -

Light 143 (LLNR (35055), commencing on or about May 2, 2023. The Dredge will operate on a 24 hour per day, 7 day per week basis until approximately Junel 15, 2023. To ensure safe passage in the vicinity of the operation, boaters should establish contact with the dredge on VHF marine channels 13 and 16. The points of contact for this project are Neil Rodgers at (843) 729-1269 or Michael Kitchell at (843) 830-1015.

The COTP Savannah may be contacted by phone at (912) 652-4353. VHF-FM channel 16 will also be monitored for any concerned traffic.

Chart 11502

GEORGIA- INTRACOASTAL WATERWAY - BEAUFORT RIVER TO ST. SIMONS SOUND - VERNON RIVER: Hazard to Navigation (Update: May 6, 2020).

Vernon River Light 86 (LLNR 36260) is destroyed. Aid rebuilt displaying "WR86" FI Q R characteristics approximately 14.5 yards channelward from remains of old structure in new position 31-52-18.845N/081-04-33.783W. The remains of the old structure in position 31-52-18.834N/081-04-34.288W is sticking out of the water at low-tide and pose a hazard to navigation. Mariners are advised to exercise extreme caution while transiting the area. LNM: 50/18

Chart 11507

GEORGIA - INTRACOASTAL WATERWAY - ST. SIMONS SOUND TO TOLOMATO RIVER - UMBRELLA CREEK: Shoaling.

There are reports of shoaling in the vicinity of the following aids to navigation with depths of 1 foot observed at mean low water.

-Umbrella Creek Daybeacon A8 (LLNR 37435) in position 31-01-15.831N/081-29-11.183W -Umbrella Creek Daybeacon A9 (LLNR 37440) in position 31-01-12.720N/081-29-07.980W -Umbrella Creek Daybeacon A10 (LLNR 37443) in position 31-00-59.534N/081-28-58.680W -Umbrella Creek Daybeacon A11 (LLNR 37445) in position 31-00-57.219N/081-28-54.698W Chart 11489

GEORGIA - INTRACOASTAL WATERWAY - ST SIMONS SOUND TO TOLOMATO RIVER - CUMBERLAND RIVER: Severe Shoaling. There is severe shoaling to depths of 2 feet in the vicinity of where Cumberland River and Crooked River meet at Cumberland River Daybeacon 59A (LLNR 37607) and Cumberland River Light 60 (LLNR 37610). Mariners are advised to use extreme caution while transiting the area. Chart 11489 LNM: 14/23

FLORIDA - ST. MARYS ENTRANCE CUMBERLAND SOUND AND KINGS BAY - AMELIA RIVER - FERNANDINA HARBOR: Dredaina.

Cashman Dredging and Marine Contracting Company, LLC will begin dredging operations in Fernandina Harbor, on or about April 6, 2023. Dredging operations will be conducted within the Federal Navigation Channel and Turning Basin located in the Amelia River, Fernandina Harbor. The project will involve the Trailing Suction Hopper Dredge MIGHTY QUINN with the Tug DISCOVERY COAST removing shoaled material from the 35 & 36-Foot project areas located in Cuts 4, 5 & 6 and then transit to the Fernandina Ocean Dredged Material Disposal Site (ODMDS) to dispose of the dredged material by open bottom dumping. The MIGHTY QUINN will be followed by the dredge DALE PYATT with the dump scows KURT SCHULTE and MERC SHEVLIN and the tug MISS ILA. The dredges will be supported by the survey/crew vessel SURVEY 7, drag barge SKIP and various other support vessels. All vessels will monitor VHF -FM channels 16,13 and 12. Mariners are urged to transit at their slowest safe speed to minimize wake and proceed with caution after passing arrangements have been made. Dredges will operate 7 days a week, 24 hours a day. The work is scheduled to be completed on or before June 20, 2023. For further information, contact: Aaron J. Barton, Project Manager, at (617) 645-3697. Chart 11503 LNM: 13/23

FLORIDA - St Johns River - Fishweir Creek: Dredging. Underwater Mechanix Services will be Dredging Little Fishweir Creek, Upstream Big Fishweir Creek and into the St Johns River. Vessels being used are a 120 ft x30 ft Barge with Long Reach Excavator (Little Fishweir Creek), 120 ft x30 ft Spud Barge (mouth of Big FIshweir Creek) for mooring, material will be transported by 120 ft x30 ft barge with Tug boat, and a 45 ft x15 ft Barge Mini Excavators (upstream Big Fishweir Creek).

Dredged fill will be transported to Bartram Island by tug boat MOBRO BARGES. They will be monitoring VHF-FM Channels 13 and 16. Hours of operations will be Monday to Saturday, 12 hours (Sunrise to Sunset). Dredging will commence November 28, 2022, with an estimated completion date of July 16, 2023. For further information please contact Najam Us Sagib (904-426-6681) or Chad Kasin (904-654-3943). Chart 11491

FLORIDA – St Johns River: Dredging. Norfolk Dredging Company's mechanical dredge VIRGINIAN will begin dredging operations at the Naval Station Mayport Entrance Channel in Jacksonville, FL on or about January 27, 2023. Operations will be conducted 24 hours per day, 7 days a week. The Dredge will be loading mud scows, and a tug will tow them to the Jacksonville ODMDS located approximately four nautical miles east of the tip of the south jetty bounded by the following coordinates:

30-21-30.836N / 081-18-33.302W 30-21-30.843N / 081-17-25.319W 30-20-30.897N / 081-17-25.325W 30-20-30.902N / 081-17-00.720W 30-17-49.742N / 081-17-00.723W 30-17-49.740N / 081-18-33.304W

Upon completion of maintenance dredging in the Mayport Entrance Channel, the dredge VIRGINIAN will work the turning basin, Destroyer slip, small boat basin and Navy Fuel pier 111. The project is expected to continue until approximately May 30, 2023.

The dredge operators will standby on channels VHF-FM 13 and 16. Traffic should call 60 minutes prior to expected time of passage. All mariners are requested to stay clear of the dredge, barges, cranes, tugs and scows. Mariners are cautioned to strictly comply with the Rules of the Road when approaching, passing, and leaving the area of operations, and remain a safe distance away from the dredge, buoys, cables, barges, cranes, wires, and related equipment.

All fishnets, crab-pots and structures that may be in the vicinity and that may hinder the free navigation of attending vessels and equipment must be removed prior to the commencement of the work. For further information contact: Norfolk Dredging Company (757) 547-9391. Charts: 11490 11491

While conducting hydrographic surveys USACE discovered what appears to be a sunken vessel in the Blount Island Turning Basin in approximate position 30-23-08.076N / 081-32-21.672W. The top of the vessel is at a water depth of 43-44 feet MLLW and measures about 35-40 feet long by 10-12 feet wide.

Chart 11491

FLORIDA – St Johns River – Blount Island Turning Basin: Sunken vessel.

FLORIDA - ST AUGUSTINE - SALT RUN CHANNEL: Dredge Operations.

Brance Diversified will be dredging the Salt Run Channel in Saint Augustine, FL. A hopper barge will be spudded down measuring 110 ft x 32 ft in

LNM: 48/22

LNM: 20/18

LNM: 49/22

LNM: 04/23

approximate position, 29-54.082N / 081-18.309W where 3 buoys will also be located. Vessels on site can be contacted on VHF channel 16. The estimated completion date of the project is approximately June 1, 2023. For more information contact Brance Diversified at (904) 748-0050.

Chart 11480

FLORIDA - CAPE CANAVERAL: Dredge Operations. The Dredge BALTIMORE will commence dredging operations in the entrance channel of Cape Canaveral on approximately May 25, 2023 the project

28-18-44N/080-31-00W. The dredge operators will standby on VHF-FM channels 13 and 16. Traffic should call 60 minutes prior to the expected time of passage.

FLORIDA - PORT OF FORT PIERCE: Vessel draft restrictions.

(LLNR 10145) have been reported as low as 4.3 feet across the channel.

quadrant, approximately 315 degrees to 225 degrees true.

Scows will be towed from the jobsite to the Ocean and Nearshore Disposal Areas. The center of the offshore disposal area is located at the following location:

All mariners are requested to stay clear of the dredge, barges, derricks, and operating wires about the dredge. Operators of vessels of all types should be aware that the barges are held in place by cables, attached to anchors some distance away from the equipment. Buoys are attached to the anchors so that the anchors can be moved as the dredge advances. Mariners are cautioned to strictly comply with the Inland Rules of the Road when approaching, passing, and leaving the area of operations, and remain a safe distance away from the dredge, buoys, cables, barges, derricks, wires, and related equipment. Owners and lessees of fishnets, crab pots and other structures that may be in the vicinity and that may hinder the free navigation of attending vessels and equipment must remove these from the area where tugs, tender boats and other attendant equipment will be navigating. Since the project will be conducted 24 hours per day 7 days a week, all fishnets, crab pots and structures in the general area must be removed prior to the commencement of the work. Chart 11481

is expected to continue until approximately October 31, 2023. The second dredge VIRGINIAN will arrive on-site approximately June 4, 2023.

The Port of Fort Pierce is open with restrictions by order of the Captain of the Port (COTP) effective immediately: All transiting vessel draft is limited to 20 feet or less. These requirements will remain in effect until further notice. This notice applies to the Port of Fort Pierce only. Ouestions regarding this notice or required actions should be directed to the Maritime Transportation System Recovery Unit at (786) 295-9051.

Marine Safety Information Bulletin updates are available on Homeport at http://homeport.uscg.mil/miami under "Port Conditions". The COTP may be reached at telephone (833) 642-7271, or via Channel 16 VHF FM Marine Radio through Coast Guard Sector Miami. Chart 11472 LNM: 47/22

FLORIDA - PALM SHORES TO WEST PALM BEACH - ST LUCIE INLET: Shoaling.

FLORIDA - JUPITER INLET TO FOWEY ROCKS - JUPITER INLET: Jupiter Inlet Light. Jupiter Inlet Light (LLNR 725) will be switching to back-up lighting equipment until further notice. During this period, the main light will be

Shoaling has been reported around Jupiter Inlet Buoy 2 (LLNR 46240). Water depths have been reported as low as 3 feet. Mariners are advised to transit the area with caution. Charts: 11466 11474

FLORIDA - JUPITER INLET TO FOWEY ROCKS - JUPITER INLET: Shoaling (Update: March 13, 2023).

The Port of Palm Beach is open with restrictions by order of the Captain of the Port (COTP) effective immediately: All transiting vessel draft is limited to 30 feet or less at high tide, and 27 feet or less at low tide. These requirements will remain in effect until further notice. This notice applies to the Port of Palm Beach only.

Questions regarding this notice or required actions should be directed to the Maritime Transportation System Recovery Unit at (786) 295-9051. Marine Safety Information Bulletin updates are available on Homeport at http://homeport.uscg.mil/miami under "Port Conditions". The COTP may be reached at telephone (833) 642-7271, or via Channel 16 VHF FM Marine Radio through Coast Guard Sector Miami. Chart 11472

Shoaling has been reported in Boca Raton Inlet. Water depths in the main channel, approximately 140 yards outside the jetties have been reported as low as 2 - 4.5 feet in the channel. All mariners are advised to use extreme caution when transiting the area.

FLORIDA - JUPITER INLET TO FOWEY ROCKS - HILLSBORO INLET: Shoaling. Shoaling has been reported in Hillsboro Inlet. Water depths in the vicinity of Hillsboro Inlet Entrance Daybeacon 5 (LLNR 10303) have been reported as low as 4 feet in the main channel. All mariners are advised to use extreme caution when transiting the area.

For Miami and Miami Harbor notices, see FLORIDA - INTRACOASTAL WATERWAY

FLORIDA - PORT OF PALM BEACH: Vessel draft restrictions.

LNM: 19/23

LNM: 19/23

LNM: 23/20

LNM: 49/22

LNM: 10/23

LNM: 47/22

LNM: 49/22

LNM: 49/22

FLORIDA - ST AUGUSTINE - SALT RUN CHANNEL: Dredge Operations.

Shoaling has been reported in St Lucie Inlet Florida. Water depths in the vicinity of St Lucie Inlet Buoy 8 (LLNR 10140) and St Lucie Inlet Light 9

Chart 11472

extinguished and the back-up light energized. The Back-up light may be partially obstructed from the Northwest quadrant to the Southwest

Charts: 11466 11474

FLORIDA – JUPITER INLET TO FOWEY ROCKS – BOCA RATON INLET: Shoaling.

Chart 11466

Chart 11466

FLORIDA - MIAMI

STRAITS OF FLORIDA AND APPROACHES-STRAITS OF FLORIDA: Flows through the Straits of Florida, (7) Underwater Research Mooring Buoys (Update: October 18, 2021). The U.S. Department of State Bureau of Oceans and International Environmental and Scientific Affairs have approved the install of Research

Mooring Buoys stretching roughly from the Florida Keys to Cuba. Moorings labeled (EFL5, EFL6, EFL7 and EFL15) fall within the US Exclusive Economic Zone. The program aimed at measuring the flows between Cuba and Florida. The Research Vessel B/O Justo Sierra will be conducting marine scientific research studying the measurement of inflows/outflows of the Gulf and currents/temperatures. The research apparatus is anchored by a 2000 pound weight and held vertical by a flotation balloon at 130 feet below the surface. Mariners are to avoid close proximity, or any other interference of these buoy's data gathering function.

Location of moorings deployed during CANEK39: (EFL1) 23-18.899N/081-06.563W (EFL2) 23-29.533N/081-09.222W (EFL3) 23-40.337N/081-12.424W (EFL4) 23-49.577N/081-14.029W (EFL5) 24-01.887N/081-16.688W (EFL15) 24-08.869N/081-19.288W (EFL6) 24-13.156N/081-21.929W (EFL7) 24-24.139N/081-24.021W

STRAITS OF FLORIDA - FOWEY ROCKS TO ALLIGATOR REEF: Hazard to Navigation (Update: September 10, 2015). The U.S. Coast Guard received a report in 2013 of a s/v allision with Pacific Reef Light (LLNR 935). The vessel was located approximately 250 yards west of the structure and has 6 feet of mast protruding above the water. The area surrounding the structure is a hazard to navigation. Mariners are urged to avoid the area.

Pacific Reef Light (LLNR 935) is extinguished. A Temporary Light (TRLT) with FI Q W characteristics, with a 4NM range was placed on the NE corner of the aid approximately 8 feet above the waterline. The TRLT may not be visible from certain angles depending on the mariners approach. LNM: 50/13

STRAITS OF FLORIDA - FOWEY ROCKS TO ALLIGATOR REEF - THE ELBOW: Hazard to Navigation. (Update: September 23, 2017). Elbow Reef Light 6 (LLNR 950) is extinguished and missing all daymarks. A Temporary Light (TRLT) with FI Q W characteristics has been affixed to

the damaged structure on the north facing side of the platform approximately 6 feet above the waterline, decreasing the nominal range to 4NM.

LNM: 09/14 FLORIDA – FLORIDA KEYS – LA SIESTA RESORT: Private Aid Hazard to Navigation. Private aid La Siesta Resort Daybeacon 2 (LLNR 12810) is reported destroyed with wreckage approximately 1 foot above the waterline. Chart 11442

A temporary AIS Virtual signal with MMSI: 993672986 has been energized to mark the location of Smith Shoal Light (LLNR 1200) due to the optic being extinguished. Mariners are advised to proceed with caution through the area. Chart 11434

Private aid Big Marco River Daybeacon 26 (LLNR 16900) is destroyed. The remains of the wreckage poses a hazard to navigation. Chart 11430 LNM: 14/19

FLORIDA - GULF OF MEXICO - SOMBRERO KEY TO DRY TORTUGAS: Smith Shoal Light AIS Virtual signal.

unlit buoy has also been temporarily established as Capri Pass Buoy 5 in approximate position: 25-58-25.750N / 081-44-55.788W. Chart 11430 LNM: 03/22

Shoaling has been reported to be 12 inches or less in the middle of Big Marco Pass. All Mariners are urged to exercise caution while transiting these areas and plan routes accordingly.

FLORIDA - LOSTMANS RIVER TO WIGGINS PASS - BIG MARCO PASS - GORDON PASS: Shoaling (Update: January 30, 2023). Shoaling has been reported between Big Marco Pass Channel Daybeacon 1A (17100) and Big Marco Pass-Gordon Pass Channel Daybeacon 3 (LLNR 17165). A temporary unlighted buoy labeled "1B" has been established in approximate position 25-58-42.791N/081-44-21.232W. Big Marco-Gordon Pass Channel Daybeacon 3 (LLNR 17165) has been converted to "Danger Shoal" due to shoaling on the west side of the channel. Chart 11430

Shoaling has been reported in the Gulf Intracoastal Waterway (GIWW) between Naples, Florida and Marco Island, Florida. Water depths between Big Marco Pass-Gordon Pass Daybeacon 65 (LLNR 17415) and Big Marco Pass-Gordon Pass Daybeacon 71 (LLNR 17435) have been reported as low as 5 feet across the channel.

Chart 11430

Chart 11430

LNM: 10/18

LNM: 48/19

LNM: 09/19

LNM: 43/12

LNM: 08/22

LNM: 11/21

FLORIDA – LOSTMANS RIVER TO WIGGINS PASS – BIG MARCO RIVER: Private Aid/Hazard to Navigation.

FLORIDA - LOSTMANS RIVER TO WIGGINS PASS – CAPRI PASS: Shoaling and Aids To Navigation Changes. Due to severe shoaling in Capri Pass, Capri Pass Daybeacon 5 (LLNR 16965) has been temporarily renamed Capri Pass Danger Shoal Daybeacon. An

FLORIDA - LOSTMANS RIVER TO WIGGINS PASS - BIG MARCO PASS

The TRLT may not be visible from certain angles depending on the mariners approach.

FLORIDA - LOSTMANS RIVER TO WIGGINS PASS - BIG MARCO PASS-GORDON PASS: Shoaling.

FLORIDA - WEST COAST - LOSTMANS RIVER TO WIGGINS PASS: Private Aids' positions. The Coast Guard has received a report that Private Aids to Navigation may not be in the advertised positions as displayed on charts and the Light

FLORIDA - WEST COAST - LOSTMANS RIVER TO WIGGINS PASS: Private Aids' positions. List in the following waterways. Mariners are advised to use caution in this area until the positions can be verified.

Addison Bay Factory Bay West Channel Factory Bay East Channel Black Water River Port of Islands Marina Caxambas Breakwater

Chart 11430

FLORIDA - GULF OF MEXICO - CHATHAM RIVER TO CLAM PASS - MARCO ISLAND/SAND DOLLAR ISLAND: Dredging Operations and Beach Disposal (Update: May 8, 2023).

Ahtna Marine and Construction Co. will be conducting dredging operations in the vicinity of Hideaway Beach, Marco Island beginning on or about October 24, 2022 and estimated to be complete no later than May 31, 2023. The project involves multiple dredging components to support the restoration of the west face of Sand Dollar Island for improved tidal flushing of the lagoon system and restored beach and berm configuration along Sand Dollar Island for improved storm protection and resiliency to over wash and shoaling of the lagoon system. The dredging components include the following:

- Dredging of the Sand Trap at the north end of Sand Dollar Island with beach disposal on Sand Dollar Island.
- Dredging of the Borrow Area Extension to Tigertail Lagoon, with beach disposal on Sand Dollar Island and Hideaway Beach.
- Dredging of the North Flow Channel with disposal on to Sand Dollar Island.
- Dredging of the South Flow Channel involving relocation over washed to be placed as part of the beach side restoration of Sand Dollar Island.

The project is located on Marco Island, Collier County. The sand placement site is located on Sand Dollar Island and the sand trap is located at the northern end of Sand Dollar Island adjacent to Tigertail Beach. A portion of the sand trap is located within the Outstanding Florida Waters of the Rookery Bay Aquatic Preserve.

The dredge will be disposing of the material via floating, submerged and landward pipelines at nearshore borrow area and placed on the Sand Dollar Island. Portions of the pipeline closest to the dredge will remain floating and will be marked with flashing lights at night. The remaining pipeline will be run on the beach or sunk to allow boating traffic to enter the channels. Boaters are urged to stay clear of the area between the beach and the dredge to avoid potential interference with the pipeline. Boaters are urged to take caution around working vessels and keep wake to a minimum.

Mariners are urged to transit at their slowest safe speed to minimize wake and proceed with caution after arrangements have been made with the dredge MAYA CAELYN on VHF Channel 16 or 79. For further information, contact: Anthony Cavo at (954) 568-0007. *PLEASE SEE ADDITIONAL ENCLOSURE AT THE END OF THIS NOTICE*

Chart 11430

FLORIDA - FORT MYERS TO CHARLOTTE HARBOR AND WIGGINS PASS - NEW PASS: Pelican Landing Beach Park **Nourishment Project.**

Energy Resources, Inc. will begin work on the Pelican Landings Community Association Beach Nourishment Project in the vicinity of New Pass. A temporary submerged pipe will be installed from the north abutment of New Pass Bridge to the nearby Pelican Landing Beach Park. Operations expect to begin January 9, 2023, until approximately May 31, 2023. For additional information, please contact: Mike Reinhardt (636) 532-9558. Chart 11427 LNM: 01/23

FLORIDA - FORT MYERS TO CHARLOTTE HARBOR AND WIGGINS PASS - WIGGINS PASS: Shoaling and ATON Changes. Due to significant and seasonal low tide conditions the private aids to navigation in Wiggins Pass are no longer reliable. Permanent fixed private aids to navigation dayboards have been removed and unmarked structures may still be present. Temporary floating private aids to navigation have been established to mark best water. Mariners are advised to exercise caution while transiting the area. Chart 11427 INM: 45/21

FLORIDA - FORT MYERS TO CHARLOTTE HARBOR AND WIGGINS PASS – SAN CARLOS BAY - FORT MYERS BEACH – US COAST GUARD STATION: Building/Pier Reconstruction Project (Update: September 2, 2022). Ebsary Foundation Company is conducting construction activities in the vicinity of Coast Guard Station Fort Myers Beach, located at 719 San Carlos

Dr, Fort Myers Beach, Florida. The work is expected to continue until approximately June 2023. Ebsary Foundation Company will be demolishing the existing marine structures and rebuilding a new seawall. All mariners transiting the area are advised to exercise caution while passing any barges or equipment. For waterways information or concerns, please contact USCG Sector St. Petersburg Waterways Management Division at (813) 228-2191 ext 3 or D07-SMB-Tampa-WWM@uscg.mil. Chart 11427 LNM: 02/22

FLORIDA - CHARLOTTE HARBOR TO TAMPA BAY - BIG SARASOTA PASS: SEVERE SHOAL (Update: September 15, 2020). The U.S. Coast Guard has received reports of shoaling in the vicinity of private aids Big Sarasota Pass Daybeacon 11A (LLNR 21510.5), and Big Sarasota Pass Daybeacon 13 (LLNR 21515). Shoaling in this area is known to vary in severity and shift throughout the year. Mariners are advised to proceed with extreme caution and remain a safe distance from Daybeacons 11A and 13 due to surrounding shoal and reduced water depth. Chart 11425 LNM: 03/19

FLORIDA - CHARLOTTE HARBOR TO TAMPA BAY - LONGBOAT PASS: Shoaling. The Coast Guard has received a report of shoaling in Longboat Pass from Longboat Pass Buoy 2A (LLNR 21759) and Longboat Pass Buoy 3 (LLNR 21760) east toward the north end of Greer Island. Mariners are advised to use caution while transiting Longboat Pass as the shoal has shifted and has been reported less than 5 feet in some areas. All mariners exercise caution while transiting the area. Chart 11425

FLORIDA – GULF OF MEXICO - TAMPA BAY ENTRANCE: Construction near Sunshine Skyway Bridge. Beginning on or about May 24, 2023, daytime barge and small boat operations will be deploying concrete structures west of the recreational area of the south Sunshine Skyway Bridge in approximate position 027-35-07.76N / 082-37-17.66W. MISS SHERRY will be monitor VHF-FM Ch 16. The

LNM: 43/22

LNM: 17/23

LNM: 04/21

estimated completion date is August 31, 2023. Boaters are requested to use caution while in area. The construction barge will be lighted for nighttime anchorage. For further information please contact Matt McGee (304) 207-2374.

Shoreline Foundation inc. will be conducting construction work on the Fort Desoto Park pier from March 2022 until approximately July 2023. During this time work boats, barges, and cranes will be utilized to complete the work. Waterway access and restrictions are not associated with this project. Some equipment may remain in waters in the vicinity of pier overnight. All mariners are advised to use caution when transiting through this area and avoid this area if possible while construction is ongoing. For further information please contact shoreline foundation inc. at (954) 985-0460

The U.S. Coast Guard has received reports of shoaling in the vicinity of Big Bend Channel Light 5 (LLNR 23060) position 27-48-34.735N/082-25-52.706W. Mariners are advised to use caution while transiting the area. Chart 11416 LNM: 22/20

Orion Marine will conduct mechanical clamshell dredge operations at miscellaneous berths and shipping channels within Tampa Harbor and Port Tampa Bay from April 19, 2023 until the anticipated completion date of August 31, 2023. Work hours are 12 hours per day Monday through Friday (5 days per week) during daylight. Mechanical Clamshell Dredging will be performed within Port Tampa Bay (also inclusive of Port Sutton Channel, Port Sutton Turning Basin, Ybor Channel, Upper and Lower Sparkman Channels, East Bay Channel and Channel Extensions, Port Redwing, and Big Bend Channel). Loaded scow barges will be transported from the dredge areas to the east bay offloading location south of the shrimp docks. The area is marked with visibly lighted battered piles and turbidity curtain.

Approximate Location of Temporary Features North of Disposal Island 2D: MP1A Mooring Pile #1A 24 inch Round Steel 27-53-16.65N/082-25-55.62W MP2A Mooring Pile #2A 24 inch Round Steel 27 53 10.05/(062 25 53.02/W MP2A Mooring Pile #2A 24 inch Round Steel 27-53-16.45N/082-25-54.78W MP3A Mooring Pile #3A 24 inch Round Steel 27-53-16.31N/082-25-53.88W

FLORIDA – TAMPA BAY – PORT MANATEE: Dredging.

Mariners are urged to use extreme caution in the area, transit at their slowest safe speed to minimize wake, and proceed with caution after passing arrangements have been made on VHF - FM Channels 13, 16 or 79 with contact vessel M-1702 (HS Liebherr 895 HD). Offloader barge at north side of Disposal Island 2D is not present during summer operations in East Bay, however mooring piles are still present. Vessels and mooring piles will be visibly lighted. For further information, contact: Thomas Mitchell at (813) 220-5948 or Brian Yaksh at (904) 236-0036. Chart 11416

FLORIDA – TAMPA BAY – PORT MANATEE: Dredging. Gator Dredging will be dredging portions of the entrance channel and turning basin to Port Manatee in Manatee County, Florida. Dredging operations are expected to begin on or around February 2023 and will be complete no later than June 2023. The dredge will be disposing of the material via floating, submerged and landward pipelines. The disposal area is the Upland Contained Disposal Facility located landward of Tampa Bay, north of Port Manatee. The Portions of the pipeline closest to the dredge will remain floating and will be marked with flashing lights at night. The pipeline will be sunk along the shoreline. Boaters are urged to maintain safe distance from the dredge to avoid potential interference with the pipeline. Mariners are urged to transit at their slowest safe speed to minimize wake and proceed with caution after arrangements have been made. The dredge BRITTYN B may be reached on VHF Channels 16 and 79. For further information contact: Tyler McDougal (727) 776-8910. Chart 11416 LNM: 08/23

Orion Marine Group, will be dredging portions of the entrance channel to Port Manatee in Manatee County, Florida. Dredging operations are expected to begin on or around May 10, 2023 and will be complete no later than June 30, 2023. The dredge will be disposing of the material via sow. The disposal area is the upland contained disposal facility located landward of Tampa Bay, north of Port Manatee. Mariners are urged to transit at their slowest safe speed to minimize wake and proceed with caution after arrangements have been made. The dredge may be reached on VHF-FM channels 16 and 79.

FLORIDA – TAMPA BAY – YBOR CHANNEL: Rehabilitation Project. Orion Marine Construction, Inc. will be conducting a rehabilitation project at Berth 268 on the west side of Ybor Channel, Channel side District downtown Tampa. The second phase of the project will begin March 1, 2023, and is estimated to be completed by October 24, 2023. A 130 ft x 52 ft construction crane barge named ORION IS-1301 and a 150 ft x 52 ft material barge named Orion IS-1505 along with in-water construction equipment will be present throughout this project. Tugboat named ORION BRAVE will also be on site but not necessarily manned throughout the day. The construction designation zone will be bound by 27-56-50.68N / 082-26-36.15W and 27-56-56.49N / 082-26-36.65W. Work hours are Monday - Friday from 7 am - 5:30 pm. Mariners are urged to use extreme caution in the area, transit at their slowest safe speed to minimize wake, and proceed with caution. For further information regarding this project please contact the following: Paul Pucovsky (813) 791-8078, Bryan McDewell (813) 508-6898, or Thomas Dau (813) 894-9240.

FLORIDA – TAMPA BAY – SPARKMAN CHANNEL: Demolition Project (Update: April 3, 2023). Orion Marine Construction, Inc. will be conducting a demolition project near Berth 246 on the east side of Sparkman Channel at Argos Cement. The project will begin April 27, 2023, and is estimated to be completed by May 31, 2023. A 130 ft x 52 ft construction crane barge named ORION IS-1301 and a 150 ft x 52 ft material barge named Orion IS-1505 along with in-water construction equipment will be present throughout this project. Tugboat named ORION BRAVE will also be on site but not necessarily manned throughout the day. The construction designation zone will be bound by 27-56-12.18N / 082-26-40.77W and 27-56-15.27N / 082-26-39.33W. Work hours are Monday – Friday from 7 am – 5:30 pm. Mariners are urged to use extreme caution in the area, transit at their slowest safe speed to minimize wake, and proceed with caution. For further information regarding this project please contact the following: Paul Pucovsky (813) 791-8078, Bryan McDewell (813) 508-6898, or Thomas Dau (813) 894-

LNM: 20/23

LNM: 11/22

LNM: 16/23

LNM: 19/23

LNM: 08/23

FLORIDA – GULF OF MEXICO - TAMPA BAY ENTRANCE: Construction near Sunshine Skyway Bridge.

FLORIDA – GULF OF MEXICO - TAMPA BAY ENTRANCE - FORT DESOTO PARK: Pier Construction.

FLORIDA – TAMPA BAY – HILLSBOROUGH BAY - TAMPA HARBOR: Maintenance Dredging.

Chart 11416

Chart 11416

Chart 11415 FLORIDA - TAMPA BAY - BIG BEND CHANNEL: Shoaling.

Chart 11415

FLORIDA – TAMPA BAY – SPARKMAN CHANNEL: Demolition Project (Update: April 3, 2023). 9240.

FLORIDA - TAMPA BAY TO PORT RITCHIE - ANCLOTE RIVER: Dredging (Update: April 25, 2023). Diamond Services will be performing dredging operations in the Anclote River Channel cut 3, cut 5, turning basin, and as directed by USACE. Material

barge. Configuration of equipment will change daily. DIAMOND 6 and tugboat LADY LAFON will be monitoring VHF-FM 13 and 16. For further information, contact: Jose Figueroa, dredging supervisor at (985) 360-8483. Chart 11411 FLORIDA - TAMPA BAY TO PORT RICHEY - SEA FOREST CUT CHANNEL: Private Aid Hazard to Navigation. Private aid Sea Forest Cut Channel Daybeacon 9 (LLNR 26451.8) is reported destroyed. The wreckage may pose a hazard to navigation.

Chart 11411 LNM: 46/19

The U.S. Coast Guard has observed shoaling in South Amelia River in the vicinity of South Amelia River Daybeacon 34 (LLNR 38100) in position 30-34-15.435N/081-28-00.227W. The shoal has extended southwest in the channel. Chart 11489

FLORIDA - INTRACOASTAL WATERWAY - ST. SIMONS SOUND - TOLOMATO RIVER - GUNNISON CUT AND SISTER CREEK: Shoaling (Update: July 6, 2021).

Shoaling has been reported in the vicinity of Gunnison Cut Light 72 (LLNR 38265) 30-26-57.881N/081-26-53.346W to Sisters Creek Light 75 (LLNR 38305) 30-26-18.540N/081-27-14.400W. Estimated depth reported to be shallower than 5.5 feet at MLLW. A temporary Buoy 73A has been established and relocated to position 30-26-42.015N/081-26-59.385W. Chart 11489

FLORIDA - INTRACOASTAL WATERWAY - AMELIA ISLAND TO SAINT AUGUSTINE - PONTE VERDA BEACH: Dredging. Southwind Construction Corp. will be conducting Hydraulic Dredging with upland disposal placement beginning March 21, 2023, with an estimated completion date of June 30, 2023. Operations will be conducted 7 days a week/ 24 hours a day. Areas to be dredged include Intracoastal Waterway - Palm Valley, South Reach Cut SJ-8 thru Cut SJ-13 with fill placement near Ponte Vedra Beach, Florida. Vessels being used are the dredge vessel ANDI RAE and workboats PROUD MARY and MISS LEANNE. Vessels will be monitoring VHF - FM channels 13 and 16. Due to submerged and floating pipeline associated with dredging operation; use extreme caution in the area. Mariners are urged to transit at the slowest safe speed to minimize wake and proceed with caution after passing arrangements have been made. Pipeline and vessels will be visibly lighted and marked pursuant to Coast Guard regulations. Submerged pipeline will be positioned from the active dredging areas while traversing along the westernmost shoreline and along the upland pipeline access corridor to the placement area. For Further Information contact: Darrell Stewart, Project Manager at (812) 867-7220.

The Coast Guard has received a report that the daybeacons approaching Indian Cove Marina (1 - 8) may not be in the advertised positions as displayed on charts and the Light List. Mariners are advised to use caution in this area until the positions can be verified. Chart 11485 LNM: 06/21

FLORIDA - INTRACOASTAL WATERWAY - TOLOMATO RIVER TO PALM SHORES – SKYES CREEK: Construction and Dredging (Update: April 3, 2023).

Gator Dredging will be conducting dredging and construction activities north of the E Merritt Island Causeway. Operations will be conducted 30 minutes after sunrise until 30 minutes before sunset Monday through Saturday until September 15, 2023. Mariners are urged to use extreme caution in the area, transit at their slowest safe speed to minimize wake, and proceed with caution after passing arrangements have been made with EMILY LANE on VHF CH 68. Floating and submerged high density polyethylene (HDPE) pipeline associated with the hydraulic dredging operations of the canals will be utilized. Pipeline, work vessels, dredge barge, booster pump barge(s) and buoys will be visibly lighted and marked and will be in the area until all work is complete and can change configuration daily. Vessels and/or equipment will be in multiple locations at the same time. For further information, contact: Charlie Gertz at (727) 902-6055.

Chart 11485

Chart 11488

Chart 11416

FLORIDA - INTRACOASTAL WATERWAY - PORT CANAVERAL - MOSQUITO LAGOON TO EAU GALLIE - CANAVERAL BARGE CANAL: Shoaling.

Mariners are advised that the Canaveral Barge Canal is experiencing various degrees of shoaling and may not be maintained to charted depths. Mariners utilizing this canal are advised to proceed with extreme caution and to refer to the most recent hydrographic survey results posted to the Jacksonville Army Corp of Engineers website for the last recorded depths in the canal prior to transiting the canal.

Chart 11478

FLORIDA - INTRACOASTAL WATERWAY - ST. SIMONS SOUND - TOLOMATO RIVER - SOUTH AMELIA RIVER: Shoaling.

will be transferred to upland disposal area. Operations will commence around January 19, 2023 until around June 30, 2023, during daylight hours. Mariners are requested to use extreme caution when operating in the vicinity of dredging operations and minimize wake and proceed with caution after passing arrangements are made. High pressure floating and submerged pipelines will be utilized and clearly marked. Submerged pipe will be placed on channel bottom at 9 feet MLLW. Equipment used will be floating and submerged pipeline, tugboats, spud barge, hopper barges, booster

FLORIDA - INTRACOASTAL WATERWAY - TOLOMATO RIVER TO PALM SHORES – INDIAN COVE MARINA: Channel daybeacons.

LNM: 18/22

LNM: 37/22 FLORIDA - INTRACOASTAL WATERWAY - PALM SHORES TO WEST PALM BEACH - TORTOISE ISLAND AND SAMSON ISLAND

- WITHIN GRAND CANAL AND ADJACENT CANALS: Restoration Dredging Operations (Update: February 24, 2022). Gator Dredging will continue muck removal operations within the Grand Canal and adjacent canals within a subdivision, north of Samson Island Park and south of Patrick Air Force Base. Operations will begin on or about October 1, 2019 until approximately September 28, 2023 - Monday through Saturday, 30 minutes after sunrise until 30 minutes before sunset. The dredge DANI L will monitor VHF-FM Channels 16 and 68. Mariners are urged to use extreme caution in the area, transit at their slowest safe speed to minimize wake, and proceed with caution after passing arrangements

have been made. Floating and submerged high density polyethylene pipeline associated with the hydraulic dredging operations of the canals will be utilized. Pipeline, work vessels, dredge barge, booster pump barge(s) and buoys will be visibly lighted and will be in the area until all work is

LNM: 52/22

LNM: 08/23

LNM: 33/18

LNM: 18/17

LNM: 13/23

complete. The configuration will change daily and Vessels and/or equipment will be in multiple locations at the same time. For further information, contact: Charlie Gertz at (727) 902-6055. *PLEASE SEE ADDITIONAL ENCLOSURE AT THE END OF THIS NOTICE*

Chart 11472

Chart 11472

information, contact: Clinton S. Hodges at (561) 965-2198.

Charts: 11459 11466 11467 11472

update FLORIDA - INTRACOASTAL WATERWAY - PALM SHORES TO WEST PALM BEACH: Eau Gallie Causeway

immediately south of the Eau Gallie Causeway. Barges will arrive onsite on April 21, 2023. Work will begin on April 24, 2023, with an estimated completion date of June 9, 2023. They will have barges in the river to facilitate work at the existing structures (poles) but will not be blocking or impeding the channel. Local law enforcement will be supporting them in the water to aid in communicating with vessels in the area while work is

- WITHIN GRAND CANAL AND ADJACENT CANALS: Restoration Dredging Operations (Update: February 24, 2022).

FLORIDA - INTRACOASTAL WATERWAY - PALM SHORES TO WEST PALM BEACH - TORTOISE ISLAND AND SAMSON ISLAND

Transmission Lines (Update: May 23, 2023). Florida Power and Light's contractor will be performing work on their existing overhead transmission line where it crosses the Indian River

Charts: 11472 11476 LNM: 16/23 FLORIDA - INTRACOASTAL WATERWAY - PALM SHORES TO WEST PALM BEACH: Indian River Shoaling/ATON changes. Shoaling has been reported in the vicinity of Indian River South Section Davbeacon 65A (LLNR 43675) and Indian River South Section Davbeacon 65B (LLNR 43673). Water depths in the vicinity of Indian River South Section Daybeacons 65A & 65B have been reported as low as 4 feet.

occurring. Their onsite contractor lead will be Lanny Griffin: (601) 397-7918 with Irby Construction.

FLORIDA - INTRACOASTAL WATERWAY - PALM SHORES TO WEST PALM BEACH: Waterway Construction Project (Update: January 30, 2023). ATL Diversified Inc., will be conducting land based excavation on an island in Jupiter and transporting the material to West Palm Beach via the

Intracoastal Waterway. Up to 18,000 cubic yards will be transported by material barges (130 feet to 200 feet in length) to approximately 6,500 linear feet north of the Southern Blvd Bridge where it will be placed in the water. Material placement will take place west of the navigable channel. Project Duration is expected as August 1, 2022 to June 1, 2023 and will take place 24 hours per day on a 7 day a week basis. For further

LNM: 30/22 FLORIDA - INTRACOASTAL WATERWAY - PALM SHORES TO WEST PALM BEACH: Indian River Shoaling.

Shoaling has been reported between Indian River South Section Daybeacon 188 (LLNR 45195) and Indian River South Section Daybeacon 190 (LLNR 45260). Water Depths in the vicinity of Indian River South Section Daybeacon 188 and Daybeacon 190 have been reported as low as 5.0 feet on the west side of the channel. Indian River (South Section) TRLB 188A has been established in position 27-26-53.783N, 080-18-51.795W with quick flashing red light. Chart 11472 LNM: 40/20

FLORIDA - INTRACOASTAL WATERWAY - PALM SHORES TO WEST PALM BEACH - INDIAN RIVER: Shoaling. Shoaling has been reported between Indian River South Section Daybeacon 228 (LLNR 45840) and ERNEST F. LYONS Bridge. Water depths in the vicinity of Indian River South Section Daybeacon 228 (LLNR 45840) and ERNEST F. LYONS Bridge have been reported as low as 2.0 feet on the west side of the channel. Chart 11472

FLORIDA – INTRACOASTAL WATERWAY - PALM SHORES TO WEST PALM BEACH - NORTH PALM BEACH: PGA Waterfront Seawall Replacement (Update: February 7, 2023).

Brother's Construction, Inc. will begin dredging for the seawall replacement adjacent to 11511 Ellison Wilson Road, North Palm Beach, Florida. Operations to begin on May 16, 2022 and will last until approximately September 1, 2023. Timber piles will be placed to support turbidity curtain and will stay in place for the duration of the seawall replacement. For additional information, please contact Lyza Nichols, Project Manager, at (772) 260-0828 or, Jay Diekman, Onsite Supervisor, at (772) 260-1680. Chart 11472

update FLORIDA – MIAMI HARBOR – MIAMI MAIN CHANNEL – GOVERNMENT CUT: Fisher Island Heavy Marine Construction (Update: May 23, 2023).

Ebsary Foundation Company is conducting heavy marine construction with a crane on a barge at the ferry terminal on Fisher Island. The project includes seawall and Ferry Terminal demolition and installment at approximate position: 25-45-51N/080-08-21W.

Personnel are on site working Monday through Friday, 7 AM to 5 PM until the estimated completion of June 30, 2023. Vessels are requested to transit the area at their slowest safe speed to minimize wake to reduce the risk of injury to personnel and damage to the facility and equipment. For further information, contact: Chris Miyares at (305)-877-5496, or Griffen Perkins at (305)-989-5418. Charts: 11467 11468

FLORIDA – MIAMI TO MARATHON – BISCAYNE BAY: Dredging (Update: October 17, 2022). Fincantieri Infrastructure Florida & GLF USA will be conducting pile driving, dredging and water sampling in the vicinity of Biscayne Bay Aquatic Preserve and Government Cut at furture MSC berths 8 and 9 (25-46-21.1332N/080-9-25.5348W to 25-46-9.1848N/080-8-57.0084W). The project is estimated to continue through December 15, 2023, hours of operation are 6:30am to 6:30pm, seven days a week.

GLF Construction Corporation will be mobilizing a Crane Barge (54 feet x 150 feet), Service Barge (30 feet X 150 feet), and a Push Boat (15 feet x 25 feet) to the project site on or around June 16, 2022. The equipment is being mobilized to install and maintain the turbidity control system required to perform both land and water-based dredging works.

During the installation of the system the above equipment will be operating in the area south of the north navigation channel adjacent to Port Miami. If and when necessary, the equipment will be moved along the southern edge of the north navigation channel to perform any maintenance. Upon arrival at the site the GLF equipment will be positioned inside the Turbidity Control System south of the Navigation Channel and will not move out until completion of the work. GLF will continuously monitor VHF Channel 16 and use Channel 9 to maneuver barge and vessels. For further information, contact: Joshua Lewis at (912) 674-4636 or joshua.lewis@fl.fcinfrastructure.com

Chart 11468

LNM: 27/22

LNM: 12/22

LNM: 18/21

INM: 19/22

LNM: 38/19

LNM: 22/21

Tricon Group Inc will be performing rehab/repair on the dock and seawall at 300 Biscayne Blvd Way, Aston Martin residences. The work is expected to commence March 13, 2023 with an estimated completion date of November 31, 2023. The contractor will have a barge alongside the dock but will not obstruct the main waterway at any point during this project. Mariners are urged to use extreme caution in the area, transit at their slowest safe speed to minimize wake, and proceed with caution. For further information contact: Ivan Diaz Marrero (305) 484-8021.

FLORIDA - INTRACOASTAL WATERWAY - MIAMI TO MARATHON - BOCA CHITA CHANNEL: Private Aid Hazard to Navigation.

Private aid Featherbed Bank Shoal Daybeacon X (LLNR 49725) is destroyed. The remains of the wreckage poses a hazard to navigation.

FLORIDA - INTRACOASTAL WATERWAY - ST. LUCIE INLET TO FORT MYERS AND LAKE OKEECHOBEE - ST LUCIE RIVER: Shoaling reported. Shoaling has been reported in St Lucie River Florida. Water depths in the vicinity of St Lucie River Daybeacon 8 (LLNR 50710), St Lucie River

Daybeacon 8A (LLNR 50712), and St Lucie River Daybeacon 10 (LLNR 50715) have been reported as low as 1 foot and encroaching the channel. The Coast Guard has removed the dayboards from St Lucie River Daybeacon 8A (LLNR 50712) and replaced them with Danger Shoal Dayboards. Lighted Buoy (TRLB) "8A" has been set channelward of "Danger Shoal" daybeacon in approximately 4 feet of water with a guick flashing red light. Chart 11428 LNM: 14/21

FLORIDA - INTRACOASTAL WATERWAY - LAKE OKEECHOBEE - ROUTE 2 TORREY ISLAND: Navigation Channel. Okeechobee Waterway Route 2 at Torrey Island is CLOSED due to vegetation (tussocks) in the navigation channel. For further information, contact: Kriss Zeller at 863-983-8101.

FLORIDA - INTRACOASTAL WATERWAY - ST. LUCIE INLET TO FORT MYERS AND LAKE OKEECHOBEE - OKEECHOBEE WATERWAY: Shoaling. Shoaling has been reported in Lake Okeechobee between Taylor Creek Bar Light 1 (LLNR 51890) and Taylor Creek Daybeacon 6 (LLNR 51915).

Water depths in the vicinity of Taylor Creek Bar Light 1 (LLNR 51890) and Taylor Creek Daybeacon 6 (LLNR 51915) have been reported as low as 3.0 feet. Chart 11428 LNM: 25/21

FLORIDA - ST. LUCIE INLET TO FORT MYERS AND LAKE OKEECHOBEE - PARADISE YACHT CLUB: Private Aid/Hazard to Navigation. Private aid Paradise Yacht Club Daybeacon 7 (LLNR 52940) reported destroyed with 4 feet of wreckage posing a hazard to navigation.

Chart 11428 LNM: 02/20

FLORIDA - INTRACOASTAL WATERWAY - CHARLOTTE HARBOR TO TAMPA BAY - FISHERY RESTAURANT CHANNEL: Private Aid/Hazard to Navigation. Private Aid Fishery Restaurant Channel Daybeacon 3 (LLNR 56665) reported destroyed. The pile remaining is approximately 1 foot above the

Chart 11425 FLORIDA - INTRACOASTAL WATERWAY - CHARLOTTE HARBOR TO TAMPA BAY – SIESTA KEY – TAMPA BAY/PALMA SOLA

BAY: Private Aids' positions. The Coast Guard has received a report that the following Private Aids to Navigation may not be in the advertised positions as displayed on charts and the Light List. Mariners are advised to use caution in this area until the positions can be verified.

Cove Sound Moorings Daybeacon 2 (LLNR 59655)

waterline and poses a hazard to navigation.

Palma Sola Bay Channel Daybeacon 24 (LLNR 59885)

The Coast Guard has received a report of shoaling in the vicinity of the northeast side of Three Rooker Bar and St. Joseph Sound Daybeaconn 35A (LLNR 62265). Mariners are urged to exercise caution while transiting the area.

WEST INDIES - PUERTO RICO - BAHIA DE SAN JUAN - SAN ANTONIO APPROACH CHANNEL: Hazard to Navigation - Collision at PIER 3 in San Juan Harbor

A cruise ship made contact with and collapsed two steel breasting dolphins at Pier 3 in San Juan Harbor. Currently, there are two large orange markers (Cherry Fenders) marking the wreckage. Chart 25670

FLORIDA - INTRACOASTAL WATERWAY - TAMPA BAY TO PORT RICHEY - ST. JOSEPH SOUND: Shoaling.

WEST INDIES – PUERTO RICO – BAHIA DE FAJARDO AND APPROACHES: Hazard to Navigation. Las Croabas Daybeacon 2 (LLNR 31170) was destroyed during Hurricane Maria. The remains of the steel pile are outside of the channel in shoal water. A TRUB is marking the remains.

Deployment (Update: November 22, 2021). The United States Navy has installed subsurface coral restoration structures offshore of Ilsa de Viegues within the boundaries of the former Navy training range (UXO-16), for a Navy environmental restoration project. The structures include 2 geodesic spheres that are 8 feet diameter, and will be moored to the seafloor such that the tops of the structures will sit at 24 feet below the surface. These structures will not be sitting directly on

WEST INDIES – PUERTO RICO - PASAJE DE VIEQUES AND RADAS ROOSEVELT: Subsurface Coral Restoration Structures

LNM: 50/22

INM: 10/23

LNM: 20/20

LNM: 04/22

LNM: 31/22

LNM: 08/19

LNM: 10/18

FLORIDA - MIAMI TO MARATHON - BISCAYNE BAY: Dock and Seawall Repair.

Chart 11428

Chart 11468

Chart 11425

Chart 11411

Chart 25667

Deployment (Update: November 22, 2021).

the seafloor - they will be in the mid-water, moored to the seafloor (which is approximately 55 feet deep at this location) with a 3-anchor system, without surface marker buoys.

The structures are expected to remain in place until at least July 2023 in the approximate coordinates: 18-06-01.49N / 065-36-17.97W 18-05-59.94N / 065-36-17.17W For further information, contact: Jessica Carilli, US Navy, at (760)815-2629. Chart 25664

WEST INDIES - VIRGIN ISLANDS - ST.THOMAS - RED HOOK: Navigational AIDs Unreliable. The Navigational Aids located in Red Hook, St. Thomas may be unreliable. Not all ruins and dangers are marked or known due to the 2017

Hurricane's IRMA and MARIA. The Lights on the aids may be unreliable and the aids should be considered unlighted.

Daylight restrictions are in effect for all vessels except the Ferries. Mariners must use extreme caution when navigating through the area and report all sightings to USCG Sector San Juan via VHF-FM Channel 16 or (787) 289-2041. Chart 25649

WEST INDIES - VIRGIN ISLANDS - ST.CROIX - CHRISTIANSTED HARBOR CHANNEL: Navigational AIDs Unreliable. The Navigational Aids located in Christiansted Harbor Channel, St. Croix may be unreliable. Not all hazards and dangers are marked or known due to the 2017 Hurricane's IRMA and MARIA. The lights on the aids may be unreliable and the aids should be considered unlighted. Mariners must use extreme caution when navigating through the area and report all sightings to USCG Sector San Juan via VHF-FM Channel 16 or (787) 289-2041. INM: 04/19

Coakley Bay Light 1 (LLNR 33055) is destroyed. The steel pile wreckage is broken 3 feet above the waterline and poses a hazard to navigation. Chart 25641 LNM: 49/17 WEST INDIES - VIRGIN ISLANDS - ST. CROIX - LIME TREE BAY: Hazard to Navigation. The U.S. Coast Guard received a report of shoaling in approximate position 17-41.24N/064-45.07W that has encroached into the cross channel in Lime Bay Tree around and near Lime Tree Bay Channel Junction Light LK (LLNR 33190). The water depths in the shoal areas are estimated to be 18

to USCG Sector San Juan via VHF-FM Channel 16 or (787) 289-2041. Chart 25641 LNM: 42/17 WEST INDIES - VIRGIN ISLANDS - ST. JOHN - PILLSBURY SOUND - CRUZ BAY: NAVIGATIONAL AIDS UNRELIABLE. The Navigational Aids located in Cruz Bay, St. John may be unreliable. Not all ruins and dangers are marked or known due to the 2017 Hurricanes

IRMA and MARIA. The Lights on the aids may be unreliable and the aids should be considered unlighted. Mariners are advised to use extreme caution when navigating through the area and report all sightings to USCG Sector San Juan via VHF-FM Channel 16 or (787) 289-2041.

feet to 22 feet MLLW. Mariners are advised to exercise extreme caution. Mariners are advised to exercise extreme caution and report all sightings

WEST INDIES - HAITI: NAVIGATIONAL AIDS UNRELIABLE (Update: July 27, 2020).

WEST INDIES - VIRGIN ISLANDS - ST. CROIX: Hazard to Navigation.

The Navigational Aids located in Cap Haitien, Port-Au-Prince, and near Port-Au-Prince South Pier may be unreliable. Lights on some aids are from sources other than the U.S. Coast Guard, may be unreliable, and should be considered unlit. In addition, not all ruins and dangers are marked. Mariners are advised to use extreme caution when navigating the area. LNM: 49/13

LNM: 45/21

LNM: 47/17

INM: 47/17

SECTION VIII - LIGHT LIST CORRECTIONS

An Asterisk *, indicates the column in which a correction has been made to new information

(1) No.	(2) Name and Location	(3) Position	(4) Characteristic	(5) Height	(6) Range	(7) Structure	(8) Remarks	
21759	Longboat Pass Buoy 2A	27-26-18.856N 082-41-48.915W				Red nun.		21/23
21760	Longboat Pass Buoy 3	* 27-26-22.942N 082-41-47.433W				Green can.		21/23
43485	Indian River (South Section) Daybeacon 47	* 27-54-18.541N 080-30-31.780W				SG-SY on pile.		21/23

WEST INDIES – PUERTO RICO - PASAJE DE VIEQUES AND RADAS ROOSEVELT: Subsurface Coral Restoration Structures

SECTION VIII - LIGHT LIST CORRECTIONS (Continued)								
(1) No.	(2) Name and Location	(3) Position	(4) Characteristic	(5) Height	(6) Range	(7) Structure	(8) Remarks	
48335	Biscayne Bay Daybeacon 34	25-49-35.437N 080-10-23.497W			Т	R-TY on pile.		21/23

*

ENCLOSURES		
1. Summary of Bridge Construction and Repair/Drawbridge Status		
Weekly Updates		
2. US Navy Exercise and Eastern Range Operations Warning Areas		
Atlantic Ocean - South Carolina - Georgia - Florida		
	LNM:	32/20
3. Uncrewed Surface Vehicles (USVs)		
Straits of Florida		44.00
	LNM:	11/23
4. Ahtna Marine		
Sand Dollar Island, FL		
	LNM:	43/22
5. Gator Dredging Restoration Dredging Operations		
Sampson Island, FL		
	LNM:	25/21
6. Marine Safety Information, Broadcast Notice to Mariners Flyer.		
SC, GA, FL		
	LNM:	18/23

Brendan C. McPherson Rear Admiral, U.S. Coast Guard Commander, Seventh Coast Guard District

BRIDGE INFORMATION

This section contains information related to bridges. This includes rulemaking, temporary deviation to drawbridge operations, construction, maintenance and repairs. A vessel delay at a drawbridge may be reported to the Coast Guard by using the Vessel_Delay_Report.pdf included at the end of this section.

LNM 21/23

A: SPECIAL NOTICES:

FLORIDA - NEW SMYRNA - BRADANO CANAL - BARRACUDA BLVD BRIDGE: Bridge Demolition and Replacement

Gosalia Concrete Constructors on behalf of the bridge owner, FDOT will be conducting the demolition, removal and replacement of the Barracuda Blvd Bridge and approaching seawalls over Canal Bradano in New Smyrna beginning January 11, 2023. The canal will be flagged closed as the existing bridge is removed until summer of 2023. Boat traffic will be stopped for approximately 5 minutes at a time as bridge pieces are lifted away by crane. For more information, contact Tony Litvinas, Gosalia Concrete Constructors at (305) 216-2685. Chart: 11472 I NM: 03/23

FLORIDA – AICW – JUPITER – INDIANTOWN ROAD BRIDGE: Rulemaking / Temporary Deviation The Florida Department of Transportation (FDOT) is authorized to temporarily deviate from drawbridge operation regulation 33 CFR 117.261(g) that governs the Indiantown Road Drawbridge, across the Atlantic Intracoastal Waterway (AICW), mile 1006.2, at Jupiter, Florida.

Under this temporary deviation, the Indiantown Road Drawbridge is allowed to remain closed to navigation including tugs and tugs with tows, daily from 7 a.m. to 9 a.m. and 4:30 p.m. to 6:30 p.m. beginning on Monday, March 13, 2023, until 11:59 p.m. on September 7, 2023. Public vessels of the United States and vessels in distress shall be passed at any time.

This authorization will assist with an anticipate increase in vehicle traffic across the Indiantown Road Bridge when the US1 Jupiter Federal Bridge removed from the waterway and replaced. The only alternate route for land traffic to access the mainland is via the Donald Ross Bridge approximately 4.5 miles south of the Indiantown Road Bridge. The regulation which governs the Indiantown Road Bridge is under consideration for a temporary final rule change.

FLORIDA - AICW - BISCAYNE BAY - EAST 79TH STREET BRIDGE: Rulemaking / UPDATE 05/15/2023 The Coast Guard modified the operating schedule that governs the East 79th Street Bridge crossing Miami Beach Channel, mile 2.20 at Miami Beach, FL. This action places the East 79th Street Bridge crossing Miami Beach Channel, Miami Beach FL on a once an hour opening schedule during peak traffic hours, Monday through Friday, except Federal holidays. The Final Rule was published in the Federal Register (USCG-2022-0371) on May 11, 2023, and is effective June 12, 2023. With this permanent change the drawbridge shall operate as follows:

- 1. Monday through Friday (except on Federal holidays)
 - 7 a.m. to 10 a.m., and 4 p.m. to 7 p.m., the draw need only open on the hour;
 - 10 a.m. to 4 p.m. the draws need only open on the hour and half hour;
 - 7 p.m. to 7 a.m. the draws shall open on signal.
- 2. Saturday, Sunday, and Federal holidays the draw shall open on signal.

If you have questions on this permanent change, call or e-mail Ms. Jennifer Zercher, Bridge Management Specialist, Seventh Coast Guard District, telephone 305-415-6740, email Jennifer.N.Zercher@uscg.mil

Chart: 11467

Chart: 11472

FLORIDA – FLORIDA KEYS – SUGARLOAF KEY TO KEY WEST – SHARK KEY BRIDGE: Damaged Bridge with Debris The Shark Channel pedestrian bridge is damaged with debris falling into the water. Mariners are advised to use caution in the area and avoid transiting under the bridge. For more information, contact Florida Keys Overseas Heritage Trail Assistant Park Manager, Jimmy Chandler at (305) 360-7958. Chart: 11446 I NM: 22/22

FLORIDA – OLD TAMPA BAY – GANDY (US 92) BRIDGE: Fender Damage / Repairs/ UPDATE

FDOT will be performing emergency repairs to the western fender system at the Gandy (US 92) Bridge, across Old Tampa Bay, mile 2.5, Tampa, FL. Temporary fenders and navigation lights have been placed along the damages section.

UPDATE 5/2/2023: Repairs will take place, January 1, 2023 through May 2023. Work hours are Monday through Saturday 7 a.m. to 6 p.m. The channel will be obstructed by 5 feet on the western side of the channel at the fenders. All mariners are advised to use extreme caution while transiting the area due to the potential of floating debris and broken piles. If you have questions or concerns transiting this waterway, please call or e-mail U.S. Coast Guard, Sector Saint Petersburg Waterways Management Division; telephone (813) 228-2191, Ext 3 or e-mail D07-SMB-Tampa-WWM@uscg.mil Chart: 11416 LNM: 30/22

В. **BRIDGE CONSTRUCTION / REPAIR**

SR 25 (Houlian) Bridge Causton Bluff (Islands Expy) I-95 Bridges

BRIDGE

Cesery Blvd Bridge SR 23, First Coast Expressway SR 206, Crescent Beach Bridge Barracuda Boulevard Bridge SR 44 / Whitehair Bridge CFRC (SunRail) Bridge SR 405 (NASA Pkwy) Bridges SR 404 (Pineda Cswy) Bridge SR 404 (Pineda Cswy) Bridge FEC R/R Bridge SR 91 Bridge

LOCATION GA-Savannah River

GA-AICW- Wilmington River FL-Nassau River FL-St Johns River-Arlington River FL-St Johns River-Jacksonville **FL-AICW-Matanzas River** FL-Bradano Canal-New Smyrna FL-St Johns River-Deland FL-St Johns River-Lake Monroe FL-AICW-Indian River FL-AICW-Indian River FI -Banana River FI -Sebastian River FL-St Lucie River-C24 Canal

FEB 25 **Bridge Construction Bridge Construction Bridge Repairs Bridge Repairs** Bridge Construction Bridge Repairs Bridge Replacement Bridge Replacement **Bridge Repairs** Bridge Replacement Bridge Repairs NOV 23 Bridge Repairs NOV 23 Bridge Replacement JUI 23

TYPE OF WORK

Bridge Repairs

LNM 06/23

05/23/2023

LNM: 23/22

EST COMP DATE

NOV 23 APR 25 **JAN 24 MAY 23** OCT 23 AUG 23 AUG 23 AUG 23 **NOV 25**

MAY 23

FFC D/D Dridge	FL-Loxahatchee River	Dridge Deplessment	JUL 23
FEC R/R Bridge		Bridge Replacement	
A1A North Cswy Bridge	FL-AICW-Ft. Pierce	Bridge Replacement	NOV 25
US1/SR5 (Jupiter Federal) Bridge	FL-AICW-Loxahatchee River	Bridge Replacement	SEP 25
Blue Heron Blvd Bridge	FL-AICW-Lake Worth-Palm Beach	Bridge Repairs	NOV 23
Southern Blvd Bridge	FL-AICW-Lake Worth Lagoon	Bridge Replacement	JUN 23
Royal Park Blvd Bridge	FL-AICW-Palm Beach	Bridge Repairs	OCT 23
NE 163 rd St (Sunny Isles) Bridges	FL-AICW-Sunny Isles Beach	Bridge Repairs	APR 23
Broad Causeway	FL-AICW-Biscayne Bay	Bridge Repairs	DEC 23
I-595 Bridge	FL-New River Canal (South Fork)	Bridge Construction	DEC 24
I-95 Bridge	FL-Dania Cut-Off Canal	Bridge Construction	JUL 24
Sheridan Street Bridge	FL-AICW-Hollywood	Bridge Repairs	JUN 23
Liberty Avenue Pedestrian Bridge	FL-Collins Canal	Bridge Construction	AUG 23
SR-836 Dolphin Expressway	FL-Miami River	Bridge Construction	OCT 24
17 th Ave Bridge	FL- Miami River	Bridge Repairs	JUL 23
SR 886 (Port Blvd)	FL-AICW-Miami Harbor	Bridge Repairs	MAY 23
Channel Five Bridge	FL-Florida Keys-Channel Five	Bridge Repairs	SEP 23
Long Key Bridge	FL-Florida keys-Long key	Bridge Repairs	JUN 24
Bimini Drive Bridge	FL-Florida Keys-Duck Key	Bridge Replacement	AUG 23
Seaview Drive Bridge	FL-Florida Keys-Duck Key	Bridge Replacement	APR 24
Harbour Drive Bridge	FL-Florida Keys-Duck Key	Bridge Replacement	MAR 25
Sanibel Causeway Bridge	FL-San Carlos Bay	Bridge Repairs	DEC 23
I-75 Hwy Bridge	FL-Manatee River	Bridge Modification	DEC 24
Sunshine Skyway Bridge	FL-Tampa Bay	Bridge Repairs	AUG 23
SR 687, 4 th Street	FL-West Coast-Big Island Gap	Bridge Construction	DEC 23
40 th Ave NE Bridge	FL-Tampa Bay-Placido Bayou	Bridge Replacement	JUN 23
Gandy (US 92) Bridge	FL-Old Tampa Bay	Bridge Repairs	MAY 23
Howard Frankland (I-275) Bridge	FL-Old Tampa Bay	Bridge Replacement	NOV 24

C. DRAWBRIDGE STATUS SUMMARY

The following is a list of known drawbridge discrepancies, restrictions, and closures in navigable waters of the Seventh Coast Guard District. Additional information regarding bridges can be found in Volume 4 (Cape Henry to Key West) or Volume 5 (Gulf of Mexico, Puerto Rico and Virgin Islands) of the U.S. Coast Pilot, 33 CFR 117, or by calling (305) 415-6946. Unless otherwise noted in the date column, the described status will be in effect until further notice. Mariners knowing of bridge activities not listed below are urged to notify the Seventh Coast Guard District Bridge Branch.

The Coast Guard has received numerous questions regarding Bridge Regulations and where to locate them. Bridge Regulations can be found online utilizing the Electronic Code of Federal Regulations (e-CFR). Click the attached hyperlink which will direct you to Title 33 part 117 Drawbridge Operation Regulations, Subpart A - General requirements and Subpart B - Specific Requirements. Subpart A - General Requirements is the Operational requirements for bridge owners, bridge operators and mariners as set forth in the CFR. Subpart B - Specific Requirements, in which the bridges are listed by the State and waterway where the bridge is located. https://www.ecfr.gov/cgi-bin/text-idx?tpl=/ecfrbrowse/Title33/33cfr117_main_02.tpl if a specific "movable" bridge is not listed, that bridge operates on an "on demand" for opening.

BRIDGE	LOCATION	<u>STATUS</u>	DATE / TIME
Lady's Island (Woods Memorial)	SC-AICW-Beaufort	Temp Deviation	June 10, 2023 (7:30am-10am) July 4, 2023 (7:30am-10am) November 4, 2023 (7:15am – 9:45am) November 23, 2023 (7:15am to 9:45am)
SR 25 (Houlihan) Bridge	GA-Savannah River	Temp Deviation	November 7, 2022 – May 30, 2023
Bridge of Lions	FL-AICW-Matanzas River	Temp Deviation	July 4, 2023 (8:00pm to 11:00pm)
CFRC (SunRail) Bridge	FL-St Johns River-Lake Monroe	Temp Deviation	October 21, 2022 – August 21, 2023
Indiantown Road	FL-AICW-Jupiter	Temp Deviation	March 13, 2023 – September 7, 2023
Whitehair Bridge (SR 44)	FL-St Johns River-Deland	Temp Deviation	February 27, 2023 – August 31, 2023
NASA Causeway	FL-AICW-Addison Point	Temp Deviation	March 21, 2023 – June 30, 2023
Royal Park Blvd Bridge	FL-AICW-Palm Beach	Temp Deviation	May 8, 2023 – October 31, 2023
NE 14 th Street/ E. Atlantic Boulevard	FL-AICW-Pompano Beach	Temp Deviation	July 4, 2023 (9:00pm to 11:00pm) July 5, 2023 (9pm to 11pm – alternate date)
Sheridan Street Bridge	FL-AICW-Hollywood	Temp Deviation	May 30, 2023 – June 30, 2023
West 79 th Street Bridge	FL-AICW-Biscayne Bay	Temp Deviation	May 8, 2023 – June 30, 2023
Stickney Point & Siesta Key Bridges	FL-GICW-Siesta Key	Temp Deviation	July 4, 2023 (9:00pm to 11:59pm)
Dunedin Causeway	FL-GICW-St Joseph Sound	Temp Deviation	May 21, 2023 (7:00am to 10:00am) 11pm July 3, 2023 - 2am July 4, 2023

D. BRIDGE INFORMATION

SOUTH CAROLINA – AICW – LADY'S ISLAND (WOODS MEMORIAL) BRIDGE: Temporary Deviation

The Coast Guard has authorized a temporary deviation to the operating schedule to the Lady's Island Bridge across the Atlantic Intracoastal Waterway mile 536.0, Beaufort, South Carolina. The bridge need not open for navigation, including tugs with tows, for the following events:

- June 10, 2023, from 7:30 a.m. to 10 am to facilitate Madison's Miracles, Inc. 5K
- July 4, 2023, from 7:30 a.m. to 10 a.m. to facilitate the 2nd Annual July 4th 5K, Help of Beaufort
- November 4, 2023, from 7:15 a.m. to 9:45 a.m. to facilitate the Swing Bridge Run
- November 23, 2023, from 7:15 a.m. to 9:45 a.m. to facilitate the Turkey Trot 5K

Public Vessels and vessels in emergency situations should be passed at any time. Vessels that may pass through the bridge without an opening may do so at any time. For waterways guestions or drawbridge operating issues, contact Sector Charleston Waterways Management Division at (843) 323-7761 or the Sector's 24-hour Command Center Line at (843) 740-7050.

Chart: 11518

GEORGIA – SAVANNAH RIVER – SR 25 (HOULIHAN) BRIDGE: Bridge Replacement / Temporary Deviation

Scott Bridge has been contracted by the Georgia Department of Transportation (GDOT) to replace the SR 25 (Houlihan) Bridge across the Savannah River, mile 21.6, near Port Wentworth, GA. The bridge replacement project will consist of replacing the existing swing bridge with a high-level fixed bridge. When completed, the new high-level fixed bridge will provide a horizontal clearance of 123 feet between the fender system and a vertical clearance 55 feet at Mean Low Water (MLW), 46 feet at Mean High Water (MHW). The project will commence November 1, 2022, and is estimated to be completed February 2025.

The new bridge will be built upstream of the existing swing bridge. There will be in-water construction equipment in the vicinity of the swing bridge 24 hours a day. All in-water equipment will be properly lighted. The west channel through the swing bridge will be obstructed and closed to navigation for the duration of the project. The east channel will be available for navigation unless a channel closure is authorized by the Coast Guard. Mariners will be notified of any future changes to navigation.

Temporary Deviation UPDATE 04/26/2023: The contractor is authorized to temporarily deviate from drawbridge operating regulation 33 CFR 117.371(a) that govern the SR 25 (Houlihan) Bridge from 7 a.m. on November 7, 2022, until 7 a.m. on May 30, 2023. Under this temporary deviation the swing bridge shall open if at least a 48-hour advanced notice is given. Contact GDOT District 5 Savannah Area 5 Office at (912) 651-2144, for an opening.

For waterways questions or swing bridge operating issues, please contact the United States Coast Guard at (912) 247-0073. VHF-FM channel 16 will also be monitored for any concerned traffic. LNM: 44/22

Chart: 11514

GEORGIA - AICW - WILMINGTON RIVER- CAUSTON BLUFF (ISLAND EXPWY) CR 787 BRIDGE: Bridge Replacement / UPDATE 11/15/2022

Prince Contracting has been contracted by the Georgia Department of Transportation to replace the CR 787 (Island Expressway) Drawbridges across the AICW (Wilmington River), at mile 579.9, in Savannah, GA. The bridge replacement project will replace the existing dual span bascule bridges with dual span high level fixed bridges. When completed, the new high-level fixed bridges will provide a horizontal clearance of 170 feet between the fender system and a vertical clearance 65 feet at Mean High Water (MHW). The project has started and is estimated to be completed Summer 2023. Construction for the first of the two high level fixed bridges is complete, immediately north of the existing bascule bridges, and now spans the waterway providing 65 feet of vertical clearance and 100 feet of horizontal clearance between the fender systems. Construction of the second high level fixed bridge is pending the demolition of the existing bascule span, which has not started.

The drawbridges have been placed in the open to navigation position and will remain so until the spans are permanently removed from the waterway. Mariners are advised to pass the site at their slowest safe speed. For waterways questions or drawbridge operating issues, please contact the United States Coast Guard at (912) 247-0073. VHF-FM channel 16 will also be monitored for any concerned traffic.

Chart: 11507

FLORIDA - ST JOHNS RIVER - ARLINGTON RIVER - CESERY BLVD BRIDGE: Bridge Repairs

Oceanik.US has been contracted by the Florida Department of Transportation (FDOT) to conduct repairs to the Cesery Blvd Bridge, across the Arlington River, mile 1.3, at Jacksonville, FL. The project is scheduled to begin January 1, 2023, and end January 2024. The contractor will have floating construction equipment, small work platforms and support vessels, in and around the bridge structure. All in-water equipment will be properly lighted and located outside of the navigational channel during non-working hours. All boaters are advised to transit the area with caution and at a slow speed. For waterways related questions, contact Coast Guard Sector Jacksonville Waterways Management Division at (904) 714-7631 or via email at D07-DG-SECJAX-WATERWAYS@uscg.mil. Chart: 11491

FLORIDA – NASSAU RIVER – I-95 BRIDGES: Bridge Repairs/Construction Superior Construction on behalf of the bridge owner, Florida Department of Transportation (FDOT), will be conducting bridge repairs on the I-95 Bridges over the Nassau River at mile marker 22.1. The project will consist of rehab work on the substructure of the bridges and include a temporary work trestle installed from the banks of the river. Barges will also be present at the location and will remain in the water along the outside of the channel. The 2 center spans of the bridge will be left open during construction. The project is expected to continue until April 2025. For further information, contact: Rick Hamilton at (904) 635-5194, or Tyler Houghton at (904) 528-1297.

Chart: 11488

FLORIDA – ST. JOHNS RIVER – BLACK CREEK – SR 23 FIRST COAST EXPRESSWAY: Bridge Construction UPDATE 8/2/2022

Sacyr Construction SA has advised the Coast Guard that they will be building SR-23 First Coast Expressway over Black Creek. The contractor will have floating equipment in Black Creek in the vicinity of the bridge and will consist of sectional barges, cranes, and other work vessels. Obstructions in water may consist of concrete and steel pilings in the footprint of the bridge foundations. Please use caution while boating in the vicinity of the bridge. Sacyr will maintain a minimum 80.0 Feet of channel while performing bridge work activities. The bridge now spans the waterway and provides a fixed vertical clearance of 31.5 feet MHW. In-water work will be taking place Monday-Saturday 7:00 AM - 7:00 PM. This work is anticipated to continue in the waterway from August 2022 through May 2023. For waterways related questions, contact Coast Guard Sector Jacksonville Waterways Management Division at (904) 714-7661 or via email at D07-DG-SECJAX-WATERWAYS@uscg.mil.

Chart: 11491

LNM: 20/20

FLORIDA – AICW – MATANZAS RIVER – ST AUGUSTINE – BRIDGE OF LIONS: Temporary Deviation

Florida Department of Transportation (FDOT) is authorized to temporarily deviate from drawbridge operation regulation 33 CFR 117.261 (d) that governs the Bridge of Lions (SR A1A) Drawbridge, across the Atlantic Intracoastal Waterway (AICW), mile 777.9, at St. Augustine, Florida. Under this temporary

LNM: 14/21

LNM: 34/19

LNM: 42/22

LNM: 07/23

FLORIDA – AICW – MATANZAS RIVER – CRESCENT BEACH BRIDGE: Bridge Repairs Seacoast Inc has been contracted by the Florida Department of Transportation (FDOT) to conduct repairs to the Crescent Beach (SR 206), across the

and vessels able to pass beneath the bridge without the drawbridge opening, may do so at any time.

AICW Matanzas River, mile 788.6, at Crescent Beach, FL. The project is scheduled to begin February 6, 2023, and end October 2023, with work hours scheduled Monday through Friday 7:00am to 5:00pm with some night work also taking place. The contractor will have floating construction equipment, small work platforms and support vessels, in and around the bridge structure. All boaters are advised to transit the area with caution and at a slow speed. For waterways related questions, contact Coast Guard Sector Jacksonville Waterways Management Division at (904) 714-7631 or via email at D07-DG-SECJAX-WATERWAYS@uscg.mil.

FLORIDA – ST JOHNS RIVER – DELAND – SR 44 / WHITEHAIR BRIDGE: Bridge Replacement / Temporary Deviation

Chart 11485

Chart: 11485

Superior Construction Company Southeast, LLC has been contracted by the bridge owner, FDOT, to replace the SR 44 / Whitehair Bridge, across the St. Johns River, mile 146.0, near Deland, FL. The project consists of replacing the bascule bridge with a high-level fixed bridge immediately south of the existing bridge. The bascule bridge will remain operational during construction. The new fixed vertical clearance is 45.6 feet above normal high water, and the horizontal clearance will be 115 feet between the fenders. The contractor will have floating construction equipment, small work platforms and support vessels, in and around the bridge structure. All in-water equipment will be properly lighted. All boaters are advised to transit the area with caution and at a slow speed. For waterways related questions, contact Coast Guard Sector Jacksonville Waterways Management Division at (904) 714-7631 or via email at D07-DG-SECJAX-WATERWAYS@uscg.mil.

deviation, the Bridge of Lions (SR A1A) Bridge is allowed to remain closed to navigation including tugs and tugs with tows during Tuesday July 4, 2023, from 8:00 p.m. to 11:00 p.m. to facilitate the city of St. Augustine Independence Day Celebration. Public vessels of the United States, vessels in distress,

UPDATE: 02/28/2023 Florida Department of Transportation (FDOT) is authorized to temporarily deviate from drawbridge operation regulation 33 CFR 117.5. Under this temporary deviation, the SR 44 (Whitehair) Bridge need only open on the hour from 6 a.m. on Monday, February 27, 2023, until 11:59 p.m. on Thursday, August 31, 2023. Tugs with tows and vessels declaring an emergency shall be passed at any time. LNM: 46/22

Chart: N/A

FLORIDA – ST JOHNS RIVER – LAKE MONROE – CFRC (SUNRAIL) RAILROAD BRIDGE: Bridge Painting / Closure UPDATE

Florida Department of Transportation is authorized to temporarily deviate from drawbridge operation regulation 33 CFR 117.5 that governs CFRC (SunRail) Railroad Bridge across St. Johns River, mile 160.9, at Sanford, Florida. Under this temporary deviation, the CFRC Railroad Bridge need not open to marine traffic each weekend during the designated times listed below from October 21, 2022, through August 21, 2023:

- 11:30 p.m. on Friday until 8 a.m. on Saturday.
- 9 p.m. on Saturday until 8 a.m. on Sunday.
- -9 p.m. on Sunday until 5 a.m. on Monday.
- At all other times, the bridge will operate per 33 CFR 117.5, or be left in the open position when trains are not crossing

For waterways related questions, contact Coast Guard Sector Jacksonville Waterways Management Division at (904) 714-7661 or via email at D07-DG-SECJAX-WATERWAYS@uscg.mil.

Chart: N/A

LNM: 32/22

FLORIDA – AICW – INDIAN RIVER – NASA CAUSEWAY (John F. Kennedy Space Center) BRIDGE: Bridge Replacement/Temporary Deviation UPDATE

Orion Marine Construction, Inc. will be conducting the removal and replacement of the NASA Causeway (John F. Kennedy Space Center) Bridge across the AICW (Indian River), mile 885.0, at Titusville, Florida beginning December 12th, 2021, through November 12, 2025. Demolition and Construction activities will be performed from several crane barges and deck barges within the vicinity of the bridge. Normal Operations are anticipated 10 hours per day, 6 days per week. Night work may be required.

Orion Marine and NASA anticipate the opening of the newly constructed NASA Causeway fixed bridge to be completed and vehicle traffic routed onto it beginning June 9, 2023. Once vehicular traffic is routed to the new bridge, the removal of the existing bascule structure will commence. The removal of each bascule leaf will require a partial to complete blockage of the channel for up to four hours duration each occurrence. Outside of these four-hour periods, the bridge will be locked in the open position and allow for vessels to transit the channel and pass through the span. There will be other periods during the scope of the operation when the channel may be partially obstructed up to 50 feet by a barge and an advance notice of 2 hours would be needed to fully clear the channel. At all times, vessels which can pass safely would be able to do so.

UPDATE 05/23/2023:

NASA is authorized to temporarily deviate from drawbridge operation regulation 33 CFR 117.261(I) that governs John F. Kennedy Space Center (NASA Causeway) Bridge across the Atlantic Intracoastal Waterway, mile 885.0, at Addison Point, Florida.

Under this temporary deviation, the John F. Kennedy Space Center (NASA Causeway) Bridge is allowed to extend evening curfew hours and remain closed to navigation from 3:30 p.m. to 6:00 p.m. Monday through Friday, beginning March 21, 2023 until June 30, 2023.

Periodically the contractor will be working in the navigable channel directly south of the existing bascule bridges in support of the bridge replacement project. During this time, the channel will be partially to fully obstructed by spud barges with cranes which will be installing a fender system and precast girders. Approximately 30 feet of horizontal clearance will be available to mariners during the installation of the fender piles. During the installation of the precast girders, the channel may be obstructed up to 8 hours each day. During all operations that impact the navigation channel, Orion will monitor marine radio channels and have resources available to move spud barges from the channel to remove navigation restrictions which may take 30 minutes to 1 hour.

Once vehicle traffic is diverted on or around June 9, 2023 the original bridge will be locked in the open position and the abatement process will begin. The channel may be partially obstructed by up to 50 feet during the hours of 7:30 am until 5:00 pm with a 2-hour advance notice needed for removal to clear the channel. Vessels which can pass can do so at any time. From 5:00 pm to 7:30 am each day the channel would not be obstructed. On approximately June 23rd through July 3rd, the bridge will remain in the open position for marine vessels to pass, but the channel will be partially to fully blocked by barges for periods of up to 4 hours during the active removal of the bascule leaves. Cranes and barges will be unable to clear the channel during these periods in which the bascule leaves are being removed. In between the removal of each section, the cranes and barges could be relocated to allow for vessel traffic. From 5:00 pm to 7:30 am each day the channel would not be obstructed.

The construction vessels on the project will monitor channels 13, 16 and Working Channel 1. Mariners are urged to use extreme caution in the area, transit at their slowest safe speed to minimize wake, and proceed with caution after passing arrangements have been made. For further information contact: Travis Flowers at (813) 393-8184, or Grant Garner at (407)-865-3576. LNM: 50/21

Chart: 11485

LNM: 11/23

LNM 50/22

LNM: 42/22

LNM: 51/22

LNM: 23/22

LNM: 37/21

LNM: 27/20

LNM: 18/23

Oceanik.US has been contracted by the Florida Department of Transportation (FDOT) to conduct repairs to the SR 404 Pineda Causeway Bridge, across the AICW, mile 908.6, at Palm Shores, FL. The project is scheduled to begin October 26, 2022, and end November 2024. The contractor will have floating construction equipment, small work platforms and support vessels, in and around the bridge structure. All in-water equipment will be properly lighted and located outside of the navigational channel during non-working hours. All boaters are advised to transit the area with caution and at a slow speed. For waterways related questions, contact Coast Guard Sector Jacksonville Waterways Management Division at (904) 714-7631 or via email at D07-DG-SECJAX-WATERWAYS@uscg.mil.

Oceanik.US has been contracted by the Florida Department of Transportation (FDOT) to conduct repairs to the SR 404 Pineda Causeway Bridge, across the Banana River, mile 5.0, at Satellite Beach, FL. The project is scheduled to begin October 26, 2022, and end November 2024. The contractor will have floating construction equipment, small work platforms and support vessels, in and around the bridge structure. All in-water equipment will be properly lighted and located outside of the navigational channel during non-working hours. All boaters are advised to transit the area with caution and at

Chart: 11485

FLORIDA – BANANA RIVER – SR 404 PINEDA CAUSEWAY BRIDGE: Bridge Repairs

a slow speed. For waterways related questions, contact Coast Guard Sector Jacksonville Waterways Management Division at (904) 714-7631 or via email at D07-DG-SECJAX-WATERWAYS@uscg.mil. Chart: 11472

FLORIDA – SAINT SEBASTIAN RIVER – FEC R/R BRIDGE: Bridge Replacement UPDATE 03/28/2023

foundations from the water, as well as removing the temporary work trestle. The anticipated date for complete removal of the work trestle is July 1, 2023. There are still a few temporary navigation openings in place; as the contractor removes the trestle sequentially from south to north, the main navigation channels should be free of temporary restrictions by June 1, 2023. For waterways questions or drawbridge operating issues, please contact USCG Sector Miami Waterways Division at (305) 535-4317, email SectorMiamiWaterways@uscg.mil Charts: 11476. 11472 LNM: 24/20

The replacement of the FEC RR Bridge across the Saint Sebastian River is complete. The contractor is in the process of removing the existing

FLORIDA – ST LUCIE RIVER – C-24 CANAL: Bridge Repairs UPDATE 03/07/2023

FLORIDA - AICW - INDIAN RIVER - A1A NORTH CAUSEWAY: Bridge Replacement

Elite Industrial Painting, Inc. on behalf of the Bridge owner, FDOT, will be conducting refurbishing of the SR 91 Bridge (Florida Turnpike) crossing the C-24 canal in St Lucie, FL. The contractor intends to work on both spans at once with a 1'9" reduction in vertical clearance due to the installation of a structure on the underside of the span to allow for the work. The horizontal width clearance is expected to be reduced from approximately 70 feet to approximately 37 feet with only half of the channel to remain open to marine traffic. The project was originally scheduled to begin in mid-January 2023 and continue for approximately 5.5 weeks but was delayed. The new scheduled commencement date is March 13 and continue through May 31, 2023. For Waterways question concerning the sr 91, or St Lucie River please contact USCG Sector Miami Waterways Division at (305) 535-4317, email SectorMiamiWaterways@uscg.mil Chart: 11474

Vecellio & Grogan, Inc. ("V&G"), on behalf of the bridge owner, FDOT, will begin construction operations for the replacement of the A1A North Causeway Drawbridge across the AICW, mile 964.8, at Ft. Pierce, FL on May 16, 2022. Early construction activities include clearing and grubbing of associated land side roadways and preparing for temporary work trestle (platform) installation on the northeast side of the existing A1A North Causeway Bridge. V&G anticipates mobilizing in-water work equipment (laydown barges, crane barges, tugs, etc.) early 2023 and commencing in-water work operations that will not affect the navigable waterway. All in-water equipment will be properly lighted. Anticipate future waterway restrictions and/or closures. All mariners are requested to use caution and transit the area at a slow speed. For waterways questions or drawbridge operating issues, please contact USCG Sector Miami Waterways Division at (305) 535-4317, email SectorMiamiWaterways@uscg.mil

Charts: 11475, 11472

FLORIDA – AICW – LOXAHATCHEE RIVER – US1/SR5 (JUPITER FEDERAL) BRIDGE: Bridge Replacement UPDATE: 04/24/2023 Johnson Brothers Corp, on behalf of Florida Department of Transportation (FDOT) will begin construction activities for the replacement of the US1

Jupiter Federal Bridge across the Atlantic Intracoastal Waterway mile 1004.8, Jupiter. Equipment will be present in the vicinity of the current bridge beginning October 11, 2021. The contractor has begun demolition of the old US1 / Jupiter Federal Bridge with existing bascule piers removal starting 4/1/2023 and continuing through 7/1/2023. Barges will be obstructing one-half of the channel. A 2-hour advanced notice will be required for a full channel passage, please notify Clay Bores (407)-488-0738. All vessels are advised to transit the area with caution. For waterways questions or drawbridge operating issues, call or e-mail Coast Guard Sector Miami, FL, Waterways Management Division, telephone 305-535-4317, email SectorMiamiWaterways@uscg.mil

Chart: 11472

FLORIDA – LOXAHATCHEE RIVER – FEC R/R BRIDGE: Bridge Replacement UPDATE 03/28/2023

Scott Bridge Company Inc., acting on behalf of the bridge owner Florida East Coast (FEC) Railway, has completed the replacement of the Loxahatchee River Railroad Bridge. The contractor will continue working in the location including the removal of barges and work platforms north of the navigation channel. The barges are expected to be removed by May 1 and the work platform by July 1, 2023. At no time will the navigation channel be blocked by work activities. For waterways questions, call or e-mail Coast Guard Sector Miami, FL, Waterways Management Division, telephone 305-535-4317, email SectorMiamiWaterways@uscg.mil Charts: 11474, 11472

FLORIDA – AICW – LAKE WORTH – PALM BEACH - BLUE HERON BLVD (SR A1A): Bridge Repairs Jones Benitez Corporation on behalf of the Bridge Owner FDOT is conducting repairs to the Blue Heron Blvd Bridge over Lake Worth on the AICW Mile 1017.2 at Palm Beach, FL from March 20, 2023, with an estimated completion of November 2, 2023. The project will include repairing concrete on the bridge foundations, piers, columns, and beams with a barge measuring 40 feet by 40 feet in the vicinity of the bridge. Navigation will not be impeded through the bridge. For further information contact Jones Benitez Corporation at (305)-821-1699

Chart: 11472

FLORIDA – AICW – PALM BEACH – ROYAL PARK BLVD BRIDGE: Bridge Repairs /Temporary Deviation

Seminole Equipment, Inc., on behalf of the bridge owner Florida Department of Transportation (FDOT), is authorized to temporarily deviate from drawbridge operation regulation 33 CFR 117.261(v) that governs the Royal Park Blvd Bridge crossing the Atlantic Intracoastal Waterway (AICW), mile 1022.6 at Palm Beach, Florida. Under this temporary deviation, the Royal Park Blvd Bridge is authorized to operate under the following conditions from 8 a.m. on May 8, 2023, through 6:00 p.m. on October 31, 2023:

- From 8:00 a.m. to 6:00 p.m., single leaf openings will be provided on the hour and half hour. A full opening will be provided with a 4-hour advance notice to the bridge tender.

- At all other times, the bridge will operate per the drawbridge operating schedule.

Additionally, the Coast Guard has authorized a 2-foot reduction to the vertical clearance under one span.

Public vessels of the United States, vessels in distress, and vessels able to pass beneath the bridge without the drawbridge opening shall be passed at any time. For further information contact Seminole Equipment at (727) 944-4481, or Coast Guard Sector Miami, FL, Waterways Management Division, (305) 535-4317, <u>SectorMiamiWaterways@uscg.mil</u>.

Chart: 11472

LNM: 14/23

FLORIDA – AICW – LAKE WORTH – SOUTHERN BOULEVARD (SR 80) BRIDGE: Bridge Replacement / Waterway Obstruction:

Southland Holdings, LLC, on behalf of the bridge owner, Florida Department of Transportation (FDOT), was contracted to replace with the Southern Blvd Bridge along the same alignment as the old bridge. The new bascule bridge is complete, open to vehicle traffic and will operate per 33 CFR 117.261(w). The new bascule bridge provides 25 feet of vertical clearance at the center of the bridge at mean high water and 125 feet of horizontal clearance between the fenders. The contractor will be obstructing the waterway immediately north of the bascule bridge. After October 16th there will be intermittent restricted horizontal clearances through the temporary bridge channel for demolition of the temporary bridge main piers, footings, and pile removals through the end of the year.

All in-water equipment is lighted for the safety of navigation. All mariners are requested to use caution when transiting the area. Questions regarding the ongoing construction of the Southern Blvd Bridge may be directed to Mr. Clay Bores, 407-488-0738. For waterways questions or drawbridge operating issues, call or e-mail Coast Guard Sector Miami, FL, Waterways Management Division, telephone 305-535-4317, email

SectorMiamiWaterways@uscg.mil

UPDATE 04/04/2023: Due to emergency repairs, the Southern Blvd Bridge will provide a single-leaf opening per drawbridge operation regulation 33 CFR 117.261(w) until June 16, 2023. A full opening will not be provided. The single-leaf opening will provide at least 60 feet of horizontal clearance. Charts: 11472, 11467 LNM: 09/20

FLORIDA – AICW – POMPANO BEACH – NE 14TH STREET AND E. ATALNTIC BLVD BRIDGES: <u>Temporary Deviation</u>

The Florida Department of Transportation (FDOT) is authorized to temporarily deviate from drawbridge operation regulation 33 CFR 117.261(cc) that governs the NE 14th Street Drawbridge, mile 1055.0, and 33 CFR 117.261(bb-3) which governs the E. Atlantic Boulevard (SR 814) Drawbridge, mile 1056.0, across the Atlantic Intracoastal Waterway (AICW), at Pompano Beach, Florida. Under this temporary deviation, the NE 14th Street and the E. Atlantic Blvd Drawbridges are allowed to remain closed to navigation including tugs and tugs with tows, from 9 p.m. to 11 p.m. on Tuesday, July 4, 2023, to facilitate the City of Pompano Beach July 4th Extravaganza. Wednesday July 5, 2023, is authorized as an alternate date in case the event is postponed due to inclement weather. Public vessels of the United States, vessels in

2023, is authorized as an alternate date in case the event is postponed due to inclement weather. Public vessels of the United States, vessels in distress, and vessel able to pass beneath the bridge without the drawbridge opening shall be passed at any time. Chart: 11467

FLORIDA – NEW RIVER – FORT LAUDERDALE - SE 3RD AVE BRIDGE: <u>Temporary Deviation</u>

Broward County is authorized to temporarily deviate from drawbridge operation regulation 33 CFR 117.313(a) that governs the SE 3rd Avenue Bridge across the New River (Tarpon River), mile 1.4 at Fort Lauderdale, Florida. Under this temporary deviation, the SE 3rd Avenue Bridge is allowed to remain closed to navigation including tugs and tugs with tows, from 7:30 a.m. to 9 a.m. on Sunday, May 7, 2023, to facilitate the Walk like MADD & MADD Dash 5K. Public vessels of the United States, vessels in distress, and vessels able to pass beneath the bridge without the drawbridge opening shall be passed at any time.

FLORIDA – SOUTH FORK NEW RIVER – DAVIE - I-595 BRIDGE: <u>Bridge Construction UPDATE 04/04/2023</u> Archer Western-de Moya Joint Venture III, on behalf of the bridge owner, Florida Department of Transportation (FDOT), requested an extension to allow the fender system to remain temporarily removed and restrict the channel at the I-595 Bridge across the New River Canal (South Fork), mile 4.5, at Davie Florida. The authorized navigation clearance at this location is 44.9 feet of vertical clearance at Mean High Water (MHW) and 40 feet of horizontal clearance between the fender systems. The Coast Guard is authorizing the request to allow the fender system to remain removed from the navigable channel at the I-595 Bridge across the South Fork of the New River Canal through December 31, 2024, with the following conditions:

- Work is being conducted 7 days a week from 6 a.m. to 6 p.m.
- Work barges will be present with full channel blockage at times. The barge/equipment can be moved for boats requiring the full width of channel with one hour advance notice to the contractor listed below.
 - All in-water will be properly lighted.

Boaters should contact Chris Thorthon (954) 605-4235 or Cloyce Poling (561) 718-2129 to request passage. For waterways questions, call or e-mail Coast Guard Sector Miami, FL, Waterways Management Division, telephone 305-535-4317, email <u>mailto:D07-PF-SECMIAMI-MARINE-PERMITS@USCG.MIL</u> SectorMiamiWaterways@uscg.mil

Chart: 11467

FLORIDA – DANIA CUT-OFF CANAL – I-95 BRIDGE: Bridge Construction

Archer Western-de Moya Joint Venture III, has been contracted by bridge owner, Florida Department of Transportation (FDOT), to widen the existing bridge structure to support additional vehicle travel lanes at the I-95 Bridge across the Dania Cut-Off Canal, mile 3.6, at Dania Beach Florida. This project is estimated to be completed July 2024. Work continues on the bridge structures, however in-water construction equipment has been temporarily removed from the waterway. The fender system has been temporarily removed from the waterway, all mariners are reminded to use caution when transiting through the structure. When in-water work resumes, future impacts to navigation may occur. The Coast Guard will provide mariners with an advanced notice of future waterway impacts. For waterways questions, please contact USCG Sector Miami Waterways Division at (305) 535-4317, email <u>SectorMiamiWaterways@uscg.mil</u>

Chart: 11467

FLORIDA – AICW -HOLLYWOOD – SHERIDAN STREET BRIDGE: Bridge Repairs / Temporary Deviation

PCL Civil Constructors Inc., acting on behalf of the bridge owner, Florida Department of Transportation (FDOT), is authorized to temporarily deviate from drawbridge operation regulation 33 CFR 117.261(bb)(10) that governs the Sheridan Street Bridge across the Atlantic Intracoastal Waterway, mile 1070.5, at Hollywood, Florida. Under this temporary deviation, the Sheridan Street Bridge is authorized to operate as follows from May 30, 2023, through June 30, 2023, Sunday through Friday:

LNM: 41/19

LNM: 30/20

LNM: 18/23

LNM: 11/23

Quinn Construction, on behalf of the bridge owner FDOT, will be rehabilitating the West 79th Street Bridge over the AICW mile 1084.6, Miami, FL. The project consists of pontoon boats as well as a work float but is not anticipated to affect or impede navigation through the federal navigation channel (bascule bridge span). Under this temporary deviation, the West 79th Street Bridge is authorized to operate as follows from May 8, 2023, through June 30, 2023, Monday

- From 10:00 p.m. through 6:00 a.m. the bridge is allowed to remain closed to navigation except that an opening will be provided between 12:00 a.m. and 1:00 a.m., daily with a 24-hour advance notice. Vessels able to pass beneath the bridge without the drawbridge opening, may do so at any time. For further information, contact: PCL Civil Constructors Inc. at (561) 232-9773 or USCG Sector Miami Waterways email SectorMiamiWaterways@uscg.mil.

the AICW mile 1081.4, Bay Harbor, FL. The project consists of pontoon boats as well as a work float but is not anticipated to affect or impede navigation through the federal navigation channel (bascule bridge span). Work commenced on February 28, 2023, and is expected to continue until December of

through Friday: From 9.:30 a.m. until 3:30 p.m.. Monday through Friday, the drawbridge is allowed to remain closed to navigation, except that full openings will

- be provided with a 4-hour notice to the bridge tender.
- At all other times, the drawbridge shall operate per 33 CFR 117.261(mm-1) providing full openings.

Vessels able to pass beneath the bridge without the drawbridge opening, may do so at any time. For waterways questions, please contact USCG Sector Miami Waterways Division at (305) 535-4317, email SectorMiamiWaterways@uscq.mil. LNM: 20/23

Chart: 11467

Chart: 11467

FLORIDA-COLLINS CANAL-MIAMI BEACH-LIBERTY AVE PEDESTRIAN BRIDGE: Bridge Repairs/Canal Closure

Harbour Construction, on behalf of the bridge owner, The City of Miami Beach, will conduct repairs and replacement of the Liberty Avenue Pedestrian Bridge over Collins Canal in Miami Beach. The canal to be closed for navigation for up to 50 feet on both sides of the bridge construction site until the completion date of August 15, 2023. For further information contact: Harbor Construction/Aaron Osborne at (305) 673-7080. Chart: 11467 LNM: 12/23

FLORIDA - AICW - MIAMI RIVER - SR 836 DOLPHIN EXPRESSWAY BRIDGE: Bridge Construction

Archer Western/De Moya Group (CJV) will commence operations on the SR 836 Bridge mile 2.4 over the Miami River acting on behalf of the bridge owner, Miami-Dade Expressway Authority. Work is scheduled to begin on 15 March 2020 and continue through October 2024. There will be a work barge on scene outside the navigable channel. Vessels are advised to transit the area with caution, maintaining a no wake speed. Future updates will be provided via the local Notice to Mariners as the project progresses. For information on the I-395/SR 836/I-95 Design-Build Project and work on SR 836 Bridge, please contact Community Outreach Specialist Oscar Gonzalez at ogonzalez@mrgmiami.com or via cell phone at 786-280-0983. Chart: 11467 I NM: 10/20

Kiewit Infrastructure South, Co. has been contracted by Miami-Dade County to conduct emergency repairs on the 17th Avenue Bascule Bridge (north side) on the Miami River mile 2.6. Repairs are expected to begin in February 2023 continue for approximately 6 months until late July 2023. Motorized vessels including a 10'x30' self-propelled material derrick and/or 20' work boat will be in the water and will be able to be moved to not obstruct the channel. The bridge has been placed in the open to navigation position and will remain so until repairs are completed. For further information contact: Patrick Teakle at (602) 214-4189 or patrick.teakle@kiewit.com Chart: 11465 LNM: 52/22

FLORIDA – AICW – MIAMI HARBOR – PORT BLVD (SR 886) BRIDGE: Bridge Repairs UPDATE: 04/18/2023 Kiewit Infrastructure South Co., on behalf of the bridge owner, Florida Department of Transportation (FDOT), will be performing rehab/repair work on the Port Blvd (SR 886) Bridge across the AICW at Miami, FL through late 2023. The in-water work is scheduled to begin in November 2022 and will last through May 2023. The contractor will have a barge assembly in the water underneath the bridge. They will be moving from pier to pier underneath the bridge with the barge assembly, however they will not obstruct the main waterway at any point during this project. All mariners are requested to transit

FLORIDA - FLORIDA KEYS - CHANNEL FIVE BRIDGE: Bridge Repairs Freyssinet, Inc on behalf of the bridge owner, Florida Department of Transportation (FDOT) will be performing rehab/repair work on the Channel Five Bridge between Lower Matecumbe Key and Long Key Bight from April 19, 2021 through September 1, 2023. There will be barges, floating work platforms and work boats in the area behind the fender systems. All mariners are advised to proceed with caution and transit the area at a no wake speed. For waterways related questions, contact, Coast Guard Sector Key West Waterways, 305-292-8768 or email: SKWWaterways@uscg.mil. Chart: 11449 LNM: 14/21

M & J Construction, on behalf of the Bridge Owner, FDOT will be performing bridge repairs at the US1/SR5 Hwy Bridge across Long Key Channel. The project is expected to being 2/13/2023 and end 6/30/2024. The contractor will have work barges and associated equipment in the water around the bridge for the duration of the project. Work hours will be Monday through Saturday from 7:00am to 5:00pm. The navigational channel may be partially obstructed during work hours due to an under-bridge moveable work platform. During non-working hours, the bridge will be unobstructed, and the equipment will be moved to the northeast corner of the bridge. For waterways related questions, contact, Coast Guard Sector Key West Waterways, 305-292-8768 or email: SKWWaterways@uscg.mil

FLORIDA – FLORIDA KEYS – DUCK KEY – DUCK KEY BRIDGES: Bridge Replacement Monroe County has conducted strengthening repairs to the Duck Key Bridges using the installation of steel beams to support the existing structures until the replacement of the bridges complete. Construction has begun on the replacement of the bridges. Unrestricted navigational alternatives are available for marine traffic during construction and the duration of the reduced vertical clearances.

FLORIDA – AICW – BISCAYNE BAY – BROAD CAUSEWAY BRIDGE: Bridge Repairs

Engineer Control Systems, on behalf of the bridge owner City of Bay Harbor Islands, will be conducting repair work on the Broad Causeway Bridge over

2023. For further information, contact: Armando Cardona at (786) 586-0597. Chart: 11467

FLORIDA – AICW – BISCAYNE BAY – West 79th Street BRIDGE: Bridge Rehab / Temporary Deviation

FLORIDA – FLORIDA KEYS – LONG KEY: Bridge Repairs

Chart: 11449

the area with caution. Chart: 11467

LNM: 32/22

LNM: 02/23

FLORIDA - AICW - MIAMI RIVER - 17th AVE BRIDGE: Bridge Repairs

FLORIDA – OLD TAMPA BAY – HOWARD FRANKLAND (I-275) BRIDGE: Bridge Replacement (UPDATE: March 30, 2021)

Archer Western/Traylor Bros. JV has started construction of the new I-275 Howard Frankland Bridge crossing Old Tampa Bay. Bridge work will be performed Monday-Friday (7:00am-5:00pm) with occasional Saturdays (7:00am-5:00pm) until estimated project completion in late 2024. Concrete piles and foundations are being installed approximately 150ft north of the existing Howard Frankland Bridge and are in line with the existing bridge piers.

Bimini Drive-vertical clearance temporarily reduced to - 11ft Expected Replacement Completion Date: August 2023 Harbour Drive- vertical clearance temporarily reduced to - 11ft Expected Replacement Completion Date: March 2025 Seaview Drive-vertical clearance temporarily reduced to - 11ft Expected Replacement Completion Date: April 2024

FLORIDA – MANATEE RIVER – I-75 HWY BRIDGES: Bridge Modification

FLORIDA - TAMPA BAY - SUNSHINE SKYWAY BRIDGE: Bridge Repairs

For questions regarding this project contact, Mr. Antonio M. Gonzalez at 305-345-5484. For waterways related questions, contact, Coast Guard Sector Key West Waterways, 305-292-8768 or email: SKWWaterways@uscg.mil. Chart: 11449 LNM: 12/21

FLORIDA – FORT MYERS TO CHARLOTTE HARBOR – SAN CARLOS BAY - SANIBEL CAUSEWAY: Bridge Repairs UPDATE: 05/23/2023

Superior Construction on behalf of the bridge owner, Lee County will be performing construction work on the Sanibel Causeway Bridges and surrounding waterway between Fort Myers and Sanibel Island. The scope of work includes driving sheet pile and adding stone at multiple areas to restore the causeway post Hurricane lan damage. Multiple work barges and smaller vessels will be located in the surrounding area during the course of construction, expected to continue through December 2023. Navigation is not anticipated to be obstructed through the main channels. Punta Rassa Boat Ramp in Fort Myers is closed until further notice and cannot be accessed from the water or roadway. Chart: 11427 LNM: 50/22

FLORIDA - CHARLOTTE HARBOR - BOCA GRANDE BAYOU: Temporary Bridge Kelly Brothers Inc. on behalf of the Gasparilla Island Water Association, has installed a temporary bridge at Boca Grande Bayou, mile 0.45 Gasparilla Island, Lee County, FL. Lat/Long: 26.753529, -82.258293. The temporary bridge is located adjacent to the existing roadway bridge over the Boca Grande Bayou. This bridge, or parts of it, will be removed during the busiest boating season (January 15 - May 1) to provide unrestricted access to the waterway. Vessels are urged to transit the area with extreme caution and remain a safe distance from the work site. For further information please contact U.S. Coast Guard Sector St. Petersburg at 727-824-7506 or via email at D07-SMB-Tampa-WWM@uscg.mil.

Charts: 11426, 11425

FLORIDA - GICW - SIESTA KEY/ROBERTS BAY - STICKNEY POINT AND SIESTA KEY DRAWBRIDGES: Temporary Deviation

Florida Department of Transportation (FDOT) is authorized to temporarily deviate from drawbridge operation regulation 33 CFR 117.287 (c)(1) that governs the Stickney Point (SR 72) Drawbridge, mile 68.6 Gulf Intracoastal Waterway (GICW), and 33 CFR 117.287 (c)(2) that governs the Siesta Key (SR 758) Drawbridge, mile 71.6 GICW, at Siesta Key Florida. Under this temporary deviation, the Stickney Point and Siesta Key Drawbridges will be allowed to remain closed to navigation including tugs and tugs with tows, from 9:00 p.m. to 11:59 p.m. on Tuesday, July 4, 2023, to facilitate the Siesta Key 4th of July Celebration. Public vessels of the United States and vessels in distress shall be passed at any time. Chart: 11425 I NM: 16/23

The Florida Department of Transportation (FDOT) is reconstructing the interchange at I-75 and US 301. New bridges will be constructed over the Manatee River for a northbound exit ramp and a southbound entrance ramp. They will be compatible with the ultimate section for future mainline traffic. All vessels and tie-off moorings will be properly lighted for the safety of navigation. At this time no false work or cofferdams are anticipated. The existing navigational channel will remain open to boaters. When overhead work is required at the existing channel, the contractor will be providing at least 60 days' notice. If you have guestions regarding this project, call or e-mail U.S. Coast Guard. Sector Saint Petersburg Waterways Management Division; telephone 727-824-7506, e-mail D07-SMB-Tampa-WWM@uscg.mil. Chart: 11415

M&J \Construction, on behalf of the bridge owner, Florida Department of Transportation will be conducting repairs on the Sunshine Skyway Bridge beginning June 1, 2023 and anticipates completing the project by August 2023. The contractor will have barges and associated equipment in the water around the bridge piers. The main channel will not be obstructed. The channels that will be obstructed by 50% are the bents outside the main channel. At no point in time will construction commence in the main channel. The main channel will be kept open for all vessels. Work hours are 7:00 a.m. to 5:00 p.m. Monday to Saturday. Mariners are strongly advised to exercise extreme caution when navigating in the area and to proceed at the slowest safe speed to minimize wake. If you have questions regarding this project, call or e-mail U.S. Coast Guard, Sector Saint Petersburg Waterways Management Division; telephone 727-824-7506, e-mail D07-SMB-Tampa-WWM@uscg.mil.

Charts: 11415, 11416

FLORIDA – OLD TAMPA BAY – BIG ISLAND GAP - SR 687 4TH STREET BRIDGES: Bridge Replacement Superior Construction, on behalf of the bridge owner. Florida Department of Transportation will be replacing the SR 687 4th Street Bridges across Big

Island Gap, Tampa, FL. (LAT/LONG 27.8955833, -82.63888889). Demolition and reconstruction of both the northbound and southbound bridge structures is expected to commence in February 2022 with an estimated completion during December 2023. The contractor will have safety boats and associated construction equipment in and around the bridge. All in-water equipment will be properly lighted. There will be sporadic channel closures which will occur for short durations. All mariners are advised to transit the area will caution and at a slow speed. For waterways questions please contact U.S. Coast Guard Sector St. Petersburg at 727-824-7506 or via email at D07-SMB-Tampa-WWM@uscg.mil Chart: 11416 LNM: 06/22

FLORIDA – OLD TAMPA BAY – PLACIDO BAYOU – 40TH AVE NE BRIDGE: Bridge Construction UPDATE 04/04/2023

Orion Marine Construction, Inc. is presently working on the 40th Ave NE Bridge's superstructure and anticipates completing the project by Summer 2023. Although minimal in-water construction activities will occur, the company will have some floating equipment in the bridge's vicinity, including a carpenter barge and skiff. Minimal impedance is anticipated within the navigational channel. The construction work will take place between 7:00 AM to 5:30 PM from Monday to Saturday. Mariners are strongly advised to exercise extreme caution when navigating in the area and to proceed at the slowest safe speed to minimize wake. For further information regarding this construction project, please contact Amy Alston at (813) 205-4651 or Juan Frenes at (813) 215-3437. LNM: 05/21

Chart: 11416

LNM: 38/22

LNM: 20/23

LNM: 18/19

Barges will be moved in the vicinity of the bridge on a daily basis during the course of the work. Buoys have been placed to mark seagrass boundaries. Twelve temporary 36-inch steel pilings have been installed for the purpose of mooring barges used during the construction. Each pile is lighted on the top with a white solar powered 360-degree light and banded near the top with retro reflective tape. The pilings have been installed north of the roadway in a line from 27-55-17.787N / 082-36-36.686W to 27-55-12.639N / 082-36-49.280W near the western terminus of the bridge. Mariners are advised to use caution now and for the duration of the construction work at this location. For further information contact Mike Banfield, Construction Manager, Archer Western/Traylor Bros. JV at (813) 498-8706 or USCG Sector St. Petersburg at (813) 228-2191. Chart: 11416 LNM: 10/20

FLORIDA – GICW – ST JOSEPH SOUND – DUNEDIN CAUSEWAY BRIDGE: Temporary Deviation UPDATE 04/13/2023

Pinellas County is authorized to temporarily deviate from drawbridge operation regulation 33 CFR 117.5 that governs the Dunedin Causeway Bascule Bridge across the Gulf Intracoastal Waterway (St Joseph Sound), mile 141.9 at Dunedin, Florida. Under this temporary deviation, the Dunedin Causeway Bascule Bridge is allowed to remain closed to navigation including tugs and tugs with tows, from 11:00 p.m. on Monday, July 3, 2023, until 2:00 a.m. on Tuesday, July 4, 2023, to facilitate the Midnight Run 2023.

Public vessels of the United States, vessels in distress, and vessels able to pass beneath the bridge without the drawbridge opening, may do so at any time.

Chart: 11411

LNM: 11/23

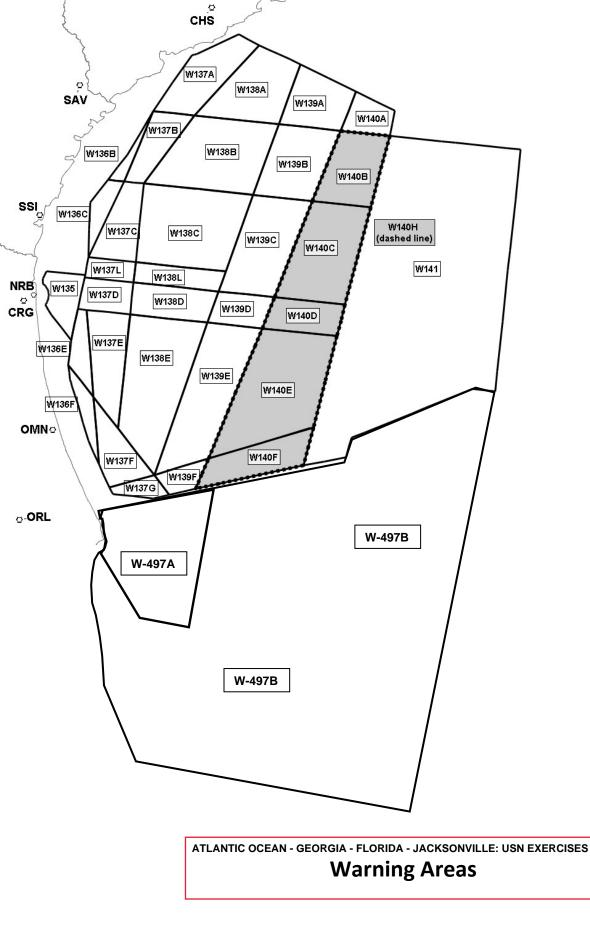
U.S. COAST GUARD REPORT OF DELAY AT DRAWBRIDGE PER 33 CFR 117.5

BRIDGE NAME:	DATE:
MILE :WATERWAY:	
1. Name/ Type of Vessel:	Direction of Travel :
2. Vessel Owner (Name):	
(Address):	
3. Name of Pilot (if applicable):	
(Address):	
4. Time vessel signaled for bridge opening:	
5. Location of vessel when signal was given:	
6. Time and location of vessel when delay began:	
7. Method of signal for bridge opening: () Radie	o () Sound () Visual.
(If sound or visual signal was used, specify:)
8. Time bridge operator acknowledged signal:	
9. Method of bridge operator acknowledgement: () Radio () Sound () Visual
(If sound or visual signal was used, specify:)
10. Did bridge operator acknowledgement indicate() Could be opened immediately?() Could not be opened immediately?	e the bridge,
11. If land traffic crossed the bridge:	
Time land traffic started across the bridge	
Time land traffic stopped crossing the bridge	
Did land traffic stop on the bridge?	
Duration land traffic stopped on the bridge	
12. Time drawbridge opened for navigation	
13. Additional comments:	
I certify the above information is true to the best of 1 in levying fines against the bridge owner.	my knowledge and understand this statement may be used by the U.S. Coast Guard
Signature	
Telephone	
Mariners may complete and return to:	

Seventh Coast Guard District 909 SE 1st Avenue, Suite 432 Miami, FL 33131 Attn: Bridge Office Email: Jennifer.n.Zercher@uscg.mil

Confidentiality: Names of vessels or persons will not be released without prior authorization

Mariners are reminded Federal Drawbridge Regulations state that no vessel owner or operator shall signal for a drawbridge opening unless necessary for the highest fixed point of the vessel to transit through the bridge (33 CFR 117.11). Requesting an opening for clearance of any nonstructural vessel appurtenance that is not essential to navigation (33 CFR 117.4) is considered unnecessary.




NOT TO BE USED FOR NAVIGATIONAL PURPOSES



UNCREWED SURFACE VEHICLES IN WATER

Straits of Florida March 21st - August 15th, 2023

SAILDRONE, INC. will be conducting operations with four Uncrewed Surface Vehicles (USVs), called SAILDRONE VOYAGERs, IVO the Straits of Florida. These vehicles will be deployed from Key West, FL, and will conduct 24 hr operations for the aforementioned duration. Vehicles are monitored remotely 24/7 by the SAILDRONE Mission Control Team.



SAILDRONE VOYAGERs are primarily wind-powered Uncrewed Surface Vehicles (USVs) equipped with an electric thruster used for survey operations.

VESSELS ARE REQUESTED TO TRANSIT THE AREA WITH CAUTION, AND REMAIN GREATER THAN 500 METERS AWAY FROM THE USVs.

•	AIS:	Yes	•	Length	33 ft
•	Color:	Orange	•	Width:	4 ft
•	Lights:	Tricolor on masthea	d •	Height:	21ft
•	Radar Reflecting:	Yes	•	Draft:	7 ft



SAILDRONE MISSION CONTROL (510) 722-6070 missioncontrol@saildrone.com



Project Location: Marco Island, FL



NOT TO BE USED FOR NAVIGATIONAL PURPOSES



FLORIDA-INTRACOASTAL WATERWAY-PALM SHORES TO WEST PALM BEACH-TORTOISE ISLAND AND SAMSON ISLAND- WITHIN GRAND CANAL AND ADJACENT CANALS: Restoration Dredging

Dredging Commence Date: Dredging Completion Date:

October 1st, 2019 November 1st, 2023 (anticipated)


Hours of Operation: Days of Operation: Name of Dredge Vessel: VHF Channels Monitored: Land Contact: Secondary Land Contact:


30 minutes after sunrise until 30 minutes before sunset Monday through Saturday Miranda Jo Channel 16 Charlie Gertz (Project Superintendent) Cell: (727) 902-6055

Chris Coughlin (Project Manager) Cell: (727) 742-4704

Mariners are urged to use extreme caution in the area, transit at their slowest safe speed to minimize wake, and proceed with caution after passing arrangements have been made. Floating and submerged hig density polyethylene (HDPE) pipeline associated with the hydraulic dredging operations of the canals will be utilized. Pipeline, work vessels, dredge barge, booster pump barge(s) and buoys will be visibly lighted and marked according to Coast Guard regulations and will be in the area until all work is complete and can change configuration daily. Vessels and/or equipment will be in multiple locations at

the same time. PLEASE SEE MAP FOR DETAILS ON WHERE THIS EQUIPMENT CAN BE LOCATED.





U.S. Coast Guard Seventh District Marine Safety Information

Broadcast Notice to Mariners (BNM)

The Coast Guard is unveiling a new manner of releasing BNM's. Traditionally, the Coast Guard has relied solely on transmitting these notices via voice transmissions on maritime VHF-FM frequencies. In addition to these traditional methods, the Coast Guard will now be offering the same notices delivered directly to an email inbox or by visiting a website. This new method allows a mariner:

- To receive important notices to an email inbox of choice immediately upon publication by the Coast Guard.
- The ability to review recent notices in a selectable area through a searchable database on the Coast Guard's Navigation Center (NAVCEN) website.

To View or Subscribe:

- Visit the NAVCEN's website by scanning the QR code below or by entering: <u>https://www.navcen.uscg.gov/broadcast-notice-to-mariners-</u> <u>search?district=7</u>
- Follow the onscreen instructions to search and view current BNM's or to sign up for email notifications for the respective area(s) you wish to receive notices for.
- 3. Enter the email of your choice and click submit.

