U.S. Department of Homeland Security United States Coast Guard

P through Z

PRIV - Private Aid

LOCAL NOTICE TO MARINERS

District 8 MRS

Week: 38/23

Mississippi River System

LIGHT LIST VOLUME V NOTICE NUMBER 38-23 September 20, 2023

LIGHT LIST REFERENCE: COMDTPUB P16502.5, Vol V, 2023 Edition. CONTENTS: Rivers are listed in alphabetical order and are included only when there is information to report. Broadcast Notice to Mariners Covered in this Edition **Originating Unit** Beginning BNM's Ending BNM's 0267 - 23 (UM) 0060 - 23 (LM) 0255 - 23 (UM) 0057 - 23 (LM) Sector Upper Mississippi River Sector Lower Mississippi River Sector Ohio Vallev 0394 - 23 (OV) 0413 - 23 (OV) 0093 - 23 (DWB) OB DWB 0096 - 23 (DWB) COAST GUARD DISTRICT 8, WATERWAYS, (504) 671-2327, 7:00 a.m. until 3:30 p.m. (CST) GENERAL LNM QUESTIONS, COMMENTS, OR SUGGESTIONS MAY BE E-MAILED TO: D8MarineInfo@uscg.mil COMMENTS REGARDING SECTION VI - PROPOSED CHANGES MAY ALSO BE EMAILED TO: LocalNoticeFeedback@uscg.mil NIS WATCHSTANDER PHONE (703) 313-5900, 24-HOURS A DAY INTERNET ADDRESS https://www.navcen.uscg.gov/

MISSISSIPPI RIVER SYSTEM LNM VIA INTERNET https://www.navcen.uscg.gov/ MISSISSIPPI RIVER SYSTEM LIGHT LIST VIA INTERNET https://www.navcen.uscg.gov/pdf/lightLists/LightList_V5_2023.pdf

ABBREVIATIONS

I through O

I - Interrupted

A through H

ADRIFT - Buoy Adrift AICW - Atlantic Intracoastal Waterway Al - Alternating B - Buoy BKW - Breakwater bl - Blast BNM - Broadcast Notice to Mariner bu - Blue C - Canadian CHAN - Channel CGD - Coast Guard District C/O - Cut Off CONT - Contour CRK - Creek CONST - Construction DAYMK/Davmk - Davmark DBN/Dbn - Daybeacon DBD/DAYBD - Dayboard DEFAC - Defaced DEST - Destroyed **DISCON** - Discontinued DMGD/DAMGD - Damaged ec - eclipse EST - Established Aid ev - every EVAL - Evaluation EXT - Extinguished F - Fixed fl - flash FI - Flashing G - Green GIWW - Gulf Intracoastal Waterway HAZ - Hazard to Navigation HBR - Harbor HOR - Horizontal Clearance

ICW - Intracoastal Waterway IMCH - Improper Characteristic INL - Inlet INOP - Not Operating INT - Intensity ISL - Islet Iso - Isophase kHz - Kilohertz LAT - Latitude LB - Lighted Buoy LBB - Lighted Bell Buoy LHB - Lighted Horn Buoy LGB - Lighted Gong Buoy LONG - Longitude LNM - Local Notice to Mariners LT - Light LT CONT - Light Continuous LTR - Letter LWB - Lighted Whistle Buoy LWP - Left Watching Properly MHz - Megahertz MISS/MSNG - Missing Mo - Morse Code MRASS - Marine Radio Activated Sound Signal MSLD - Misleading N/C - Not Charted NGA - National Geospatial-Intelligence Agency NO/NUM - Number NOS - National Ocean Service NW - Notice Writer **OBSCU** - Obscured **OBST** - Obstruction **OBSTR** - Obstruction Oc - Occulting

Q - Quick R - Red RACON - Radar Transponder Beacon Ra ref - Radar reflector RBN - Radio Beacon **REBUILT - Aid Rebuilt RECOVERED - Aid Recovered** RED - Red Buoy **REFL** - Reflective RRL - Range Rear Light **RELIGHTED - Aid Relit RELOC** - Relocated **RESET ON STATION - Aid Reset on Station** RFL - Range Front Light RIV - River RRASS - Remote Radio Activated Sound Signal s - seconds SEC - Section SHL - Shoaling si - silent SIG - Signal SND - Sound SPM - Single Point Mooring Buoy SS - Sound Signal STA - Station STRUCT - Structure St M - Statute Mile TEMP - Temporary Aid Change TMK - Topmark TRLB - Temporarily Replaced by Lighted Buoy TRLT - Temporarily Replaced by Light TRUB - Temporarily Replaced by Unlighted Buoy USACE - Army Corps of Engineers W - White



Additional Abbreviations Specific to this LNM Edition:

RIAC - River Industry Action Committee MMSI - Mobile Maritime Service Identity AIS - Automatic Identification System ATON - Aids To Navigation COTP - Captain of The Port TRDBN - Temporary Replaced by Daybeacon C.F.S. - Cubic Feet per Second CFR - Code of Federal Regulations IAW - In Accordance With h.p. - horse power MPH - Miles Per Hour TVA - Tennessee Valley Authority INC - Incorporated IENC - Inland Electronic Navigation Chart WAP - Waterway Action Plan MSIB - Marine Safety Information Bulletin L/D - Lock and Dam

HT - Heiaht

SECTION I - SPECIAL NOTICES

This section contains information of special concern to the Mariner.

The Department of Homeland Security (DHS) encourages the maritime public to report information concerning suspicious activity to the local

DEPARTMENT OF HOMELAND SECURITY SUSPICIOUS ACTIVITY

WESTERN RIVERS FLOATING AIDS TO NAVIGATION

Federal Bureau of Investigation Joint Terrorism Task Force (JTTF) Office, http://www.fbi.gov/about-us/investigate/terrorism/terrorism_ittfs, or to other appropriate authorities. The U.S. Coast Guard reminds the maritime industry that they may also report information concerning suspicious activity to the www.AmericasWaterwayWatch.org, the National Response Center (NRC) 1-800-424-8802 or 1-877-24WATCH. INM:02-19

The U.S. Coast Guard is responsible for placing and maintaining all aids to navigation. Buoys are set to mark project depths taking into consideration the prevailing river stages and obstructions. Buoy positions on the Inland Electronic Navigation Chart (IENC) are approximate, and subject to change depending on prevailing river stages and obstructions.

Buoys should always be given as wide a berth in passing as possible, consistent with the length and width of the vessel or tow and the width of the bend or crossing.

Buoys should always be used with caution. They may be carried off position by high water, accumulation of drift, ice, or sunk by collision or other causes. In those circumstances buoy marks will remain on the IENC and indicate the last known position of the buoy. Presence of a buoy mark on the IENC does not necessarily mean a buoy will be physically on position. When buoys are missing they will be replaced as soon as possible. LNM: 16-19

At times, throughout our area of responsibility, multiple U.S. Government Agencies conduct GPS testing. These tests vary in duration, affected range from the test site and potential impact to the maritime user as they may affect systems that rely on GPS such as E-911, AIS and DSC. More information is available at the U.S. Coast Guard Navigation Center Website, https://www.navcen.uscg.gov. During these periods, GPS users are encouraged to report any GPS outages that they may experience, to the Navigation Information Service (NIS) by calling (703) 313-5900 or by using the NAVCEN Website to submit a GPS problem report.

During periods of high/low water flow conditions on the Mississippi River System, Captains of the Port, will issue Safety Advisories for their specific areas of responsibility via Broadcast Notice to Mariners. Mariners are encouraged to monitor the Sector Broadcast Notice to Mariners to ensure they are receiving the most up-to-date information.

LNM: 03-23

LNM: 07-19

LNM: 04-23

LNM: 09-23

GPS TESTING

HIGH/LOW WATER FLOW CONDITIONS

Attached as an enclosure to this LNM is a USACE Huntington District Notice to Navigation Interests 23-09, regarding maintenance and repair operations.

USACE HUNTINGTON DISTRICT - RESTRICTED AREAS AT NAVIGATION STRUCTURES

ARKANSAS RIVER - USACE CHANNEL STATUS REPORTS Attached as enclosures to this LNM, are USACE Arkansas River Channel Status Reports.

UPPER MISSISSIPPI RIVER - SEPTEMBER MARINE EVENTS/PLANNED RIVER CLOSURES

OHIO RIVER - SEPTEMBER MARINE EVENTS/PLANNED RIVER CLOSURES

Attached as an enclosure to this LNM is U.S. Coast Guard Sector Ohio Valley notice of marine events and planned river closures for September.

SUNSET OF NOAA PRINTED CHARTS

river closures.

**** Cancellation of NOAA Paper and Raster Nautical Charts **** The National Oceanic and Atmospheric Administration (NOAA) is undertaking a multi-year program to end production and maintenance of its suite

of over 1,000 traditional paper nautical charts and all associated raster chart products and services, including: Print-on-Demand (POD) paper nautical charts, Full-size chart PDF files, BookletChart[™] PDF files, NOAA raster navigational charts (NOAA RNC®), the NOAA RNC tile service, and the online RNC viewer. Six months notice of the intent to cancel a specific chart is provided in a "Last Edition" notice. The final cancellation of a chart is made in a

Attached as an enclosure to this LNM is U.S. Coast Guard Sector Upper Mississippi MSIB 04-23, September notice of marine events and planned

"Canceled" notice. Both types of notices will appear in LNM Section IV, "Chart Correction". A comprehensive list of all canceled NOAA charts is available at: http://www.charts.noaa.gov/MCD/Dole.shtml.

Traditional paper nautical chart production is ending to enable the creation and maintenance of larger scale, more up-to-date, higher guality coverage of NOAA's electronic navigational chart (NOAA ENC®) product. This will significantly enhance the amount of charted detail available to mariners. More information about NOAA's program to sunset traditional paper charts is on the NOAA Coast Survey website at: https://nauticalcharts.noaa.gov/charts/farewell-to-traditional-nautical-charts.html.

An online NOAA Custom Chart application at: https://devgis.charttools.noaa.gov/pod is available to create chart images from ENC data, which may then be printed. Notices to Mariners will not be issued for NOAA Custom Charts.

LOWER MISSISSIPPI RIVER - CHANNEL CONDITION/SAFETY ADVISORY - UPDATE The U.S. Coast Guard COTP Ohio Valley has issued a low water Safety Advisory between approximate Miles 953.8 and 869.0. The USACE maintained depths and widths, may not be attainable on all buoy lines. It is recommended that mariners monitor all gauge readings, for safe navigation. The U.S. Coast Guard COTP Lower Mississippi River with the concurrence of the Lower Mississippi River Committee, recommend the following limits for tows:

Transiting southbound between Miles 953.8 and 869.0

Drafts no greater than 9.6 feet.

Barges to be configured no more than 5 wide total, and loaded barges no more than 5 wide.

Transiting northbound between Miles 953.8 and 869.0

Drafts no greater than 9.6 feet.

Barges to be configured no more than 5 wide total, and loaded barges no more than 4 wide.

Barges currently in the system, with drafts greater than the advised depths, should be placed as near to the center of the tow as possible. Mariners are requested to contact U.S. Coast Guard Sector Ohio Valley via VHF-FM Channel 16 or at (502) 779-5425, to report areas of shoaling, hazardous conditions or missing aids to navigation.

LOWER MISSISSIPPI RIVER - CHANNEL CONDITION/SAFETY ADVISORY The U.S. Coast Guard COTP Lower Mississippi River has issued a low water Safety Advisory between approximate Miles 869.0 and 303.0. The USACE maintained depths and widths, may not be attainable on all buoy lines. It is recommended that mariners monitor all gauge readings, for safe navigation. The U.S. Coast Guard COTP Lower Mississippi River with the concurrence of the Lower Mississippi River Committee, recommend the following limits for tows:

Transiting between Miles 869.0 and 482.0

Drafts no greater than 9.6 feet.

Barges to be configured no more than 6 wide.

Transiting between Miles 482.0 and 303.0

Drafts no greater than 10.0 feet.

Barges to be configured no more than 6 wide.

Barges currently in the system, with drafts greater than the advised depths, should be placed as near to the center of the tow as possible. Mariners are requested to contact U.S. Coast Guard Western Rivers Command Center via VHF-FM Channel 16 or at (866) 777-2784, to report areas of shoaling, hazardous conditions or missing aids to navigation.

LOWER MISSISSIPPI RIVER - CHANNEL CONDITION/SAFETY ADVISORY The U.S. Coast Guard COTP Lower Mississippi River with the concurrence of the Lower Mississippi River Committee, has placed a tow restriction from Mile 782.0 to Mile 777.0. All southbound tows are restricted to no more than 20 barges, after daylight hours. Mariners are requested to contact U.S. Coast Guard Sector Western Rivers Command Center via VHF-FM Channel 16 or at (866) 777-2784, to report areas of shoaling,

INM: 38-23

LNM: 10-21

LNM: 35-23

LNM: 35-23

LNM: 37-23

hazardous conditions or missing aids to navigation.

Upper Mississippi River and Illinois Waterway.

Upper Mississippi River MSIB 05-23, extreme low water advisory.

UPPER MISSISSIPPI RIVER - ILLIONIOS RIVER - CHANNEL CONDITIONS/SAFETY ADVISORY Due to extreme low water, U.S. Coast Guard Sector Upper Mississippi River has issued a Safety Advisory for the Upper Mississippi River between

UPPER MISSISSIPPI RIVER/ILLINOIS WATERWAY - BARGE/RAIL COLLISION RISK

TENNESSEE RIVER/CUMBERLAND RIVER - SEPTEMBER - OCTOBER/MARINE EVENTS/PLANNED RIVER CLOSURES Attached as an enclosure to this LNM is U.S. Coast Guard Marine Safety Detachment Nashville notice of marine events and planned river closures for September and October.

Attached as an enclosure to this LNM is U.S. Coast Guard Sector Upper Mississippi River MSIB 08-21, regarding barge/rail collision risk on the

Miles 185.4 and 109.9, and on the Illinois River Between Miles 0.0 and 187.0. Attached as an enclosure to this LNM is U.S. Coast Guard Sector

LNM: 35-23

SECTION II - DISCREPANCIES

This section lists all reported and corrected discrepancies related to Aids to Navigation in this edition. A discrepancy is a change in the status of an aid to navigation that differs from what is published or charted.

DISCREPANCIES (
DISCREPANCIES	(FEDERAL AIDS)

LLNR	Aid Name	Status	Chart No. BNM Ref.	LNM St	LNM End
280	Karns Island Upper Light	STRUCT DEST	0651OV	31/18	
990	Milligan Bend Light	STRUCT DEST	0642LM	51/19	
1010	Webber Falls Jetty Light	STRUCT DEST	0641LM	51/19	
1020	Bluff View Light	STRUCT DEST	0640LM	51/19	
1055	Hisaw Bottom Light	LT EXT	0196LM	40/18	
1070	Brier Creek Light	STRUCT DEST	0205LM	31/15	
1077	Sandtown Bottom Light	STRUCT DEST	0457LM	39/19	
1200	Black Rock Daybeacon	STRUCT DEST	0379LM	35/19	
1205	Gans Light	STRUCT DEST	0335LM	33/19	
1213	Non Lateral Mark 330.4	STRUCT DEST	0087LM	05/16	
1220	Onion Creek Daybeacon	STRUCT DMGD	0334LM	33/19	
1223	Non Lateral Mark 328.5	STRUCT DMGD	0333LM	33/19	
1225	Tucker Lake Light	STRUCT DEST	0332LM	33/19	
1230	Mcnabb Bottom Daybeacon	STRUCT DEST	0332LM	33/19	
1240	Deadman Slough Light	STRUCT DEST	0330LM	33/19	
1255	Wilsons Rock Light	STRUCT DMGD	0380LM	35/19	
1265	Peno Point Daybeacon	DAYMK DMGD	0580LM	47/19	
1267	Non Lateral Mark 313.9	STRUCT DEST	0089LM	05/16	
1315	Garrison Creek Daybeacon	DAYMK MISSING	0377LM	35/19	
1360	Crawford County Daybeacon	STRUCT DEST	0378LM	35/19	
1365	Jeffrey Light	DAYMK MISSING	0376LM	35/19	
1390	Fort Chaffee Light	STRUCT DEST	0579LM	47/19	
1395	Haroldton Light	DAYMK MISSING	0578LM	47/19	
1400	New Haroldton Light	STRUCT DEST	0574LM	47/19	
1420	Gun Club Lake Daybeacon	DAYMK MISSING	0582LM	47/19	
1427	Big Creek Daybeacon	DAYMK MISSING	0575LM	47/19	

LNM: 38-23

LNM: 15-23

LNM: 29-23

1430	Arbuckle Island Light	STRUCT DEST	0091LM	05/16
1435	Clear Creek Light	DAYMK MISSING	0584LM	41/19
1445	Crooked Slough Light	STRUCT DEST	0583LM	47/19
1455	Mulberry River Daybeacon	STRUCT DEST	0041UM	11/17
1510	Moores Creek Light	LT IMCH/STRUCT DMGD	0394LM	44/16
1515	Roseville Daybeacon	DAYMK MISSING	0604LM	50/19
1520	O'Kane Island Light	LT IMCH/STRUCT DMGD	0393LM	44/16
1525	Alix Bottom Light	STRUCT DEST	0605LM	50/19
1530	County Line Daybeacon	STRUCT DEST	0606LM	50/19
1532	Non Lateral Mark 246.3	DAYMK MISSING	0607LM	50/19
1535	Kalamazoo Light	DAYMK MISSING	0608LM	50/19
1562	Non Lateral Mark 236.3	DAYMK MISSING	0609LM	50/19
1615	Dublin Daybeacon	STRUCT DEST	0610LM	50/19
1650	Bunker Hill Upper Daybeacon	STRUCT DEST	0639LM	51/19
1660	Bunker Hill Lower Daybeacon	STRUCT DEST	0643LM	51/19
1695	Dardanelle Reach Light	DAYMK DMGD	0204LM	31/15
1697	Non Lateral Mark 201.4	STRUCT DEST	0200LM	41/18
1700	Elberta Light	DAYMK MISSING	0611LM	50/19
1705	Old Neely Daybeacon	DAYMK MISSING	0612LM	50/19
1708	Non Lateral Mark 197.9	STRUCT DEST	0052LM	13/17
1710	Point Bar Cutoff Light	DAYMK MISSING	0613LM	50/19
1715	Hola Bend Cutoff Light	DAYMK MISSING	0614LM	50/19
1725	Reeds Ferry Light	DAYMK MISSING	0615LM	50/19
1733	Non Lateral Mark 189.8	DAYMK MISSING	0616LM	50/19
1735	Sweeden Island Light	LT EXT/DAYMK MISSING	0617LM	50/19
1738	Non Lateral Mark 188.8	DAYMK MISSING	0618LM	50/19
1745	Wilson Light	STRUCT DEST	0620LM	50/19
1770	Willow Bend Lower Daybeacon	DAYMK MISSING	0621LM	50/19
1798	Non Lateral Mark 175.6	DAYMK MISSING	0622LM	50/19
1800	Point Remove Creek Light	DAYMK MISSING	0623LM	50/19
1815	Ellis Island Light	STRUCT DEST	0630LM	51/19
1817	Non Lateral Mark 171.2	DAYMK MISSING	0631LM	51/19
1845	Stane Reach Upper Daybeacon	DAYMK DMGD	0634LM	51/19
1850	Stane Reach Light	DAYMK DMGD	0635LM	51/19
1890	Belk Corner Light	DAYMK MISSING/STRUCT DMGD	0558LM	45/19
1903	Non Lateral Mark 150.9	DAYMK MISSING	0560LM	45/19
1915	Bigelow Middle Daybeacon	DAYMK DMGD	0563LM	45/19
1920	Bigelow Lower Light	DAYMK MISSING	0538LM	44/19
1930	Tri County Light	STRUCT DEST	0370LM	41/16
1940	Beaver Dam Creek Daybeacon	STRUCT DMGD	0636LM	51/19
1948	Non Lateral Mark 138.8	DAYMK MISSING	0539LM	44/19
1953	Non Lateral Mark 137.6	DAYMK MISSING	0540LM	44/19
1960	Palarm Light	DAYMK MISSING	0541LM	44/19
1975	Maumelle River Upper Daybeacon	STRUCT DEST	0565LM	45/19
1988	Non Lateral Mark 130.6	DAYMK MISSING	0542LM	44/19
2030	Burns Park Light	STRUCT DEST	0514LM	42/19
2045	Waterworks Bend Light	DAYMK DMGD	0515LM	42/19
2130	Willow Bar Light	LT EXT	0524LM	42/19
2143	Non Lateral Mark 106.5	DAYMK MISSING	0637LM	51/19

2160	Estes Place Light	DAYMK IMCH/STRUCT DMGD	0396LM	44/16
2199	Non Lateral Mark 92.0	STRUCT DEST	0398LM	44/16
2370	Ste. Marie Bend Lower Daybeacon	STRUCT DEST	0407LM	45/16
2435	Richland Bend Middle Daybeacon	STRUCT DEST	0099LM	16/18
2485	Little Bayou Meto Lower Daybeacon	DAYMK DMGD	0094LM	15/18
2498	Cummins Bend Daybeacon	STRUCT DEST	0103LM	06/16
2540	Sample Island Light	STRUCT DEST	0106LM	06/16
2550	Sample Island Lower Light	STRUCT DEST	0107LM	06/16
2665	Owens Lake Daybeacon	DAYMK DMGD	0110LM	06/16
3655	Cages Bend Light	STRUCT DEST	0660OV	38/19
3680	Lindsley Island Lower Light	LT EXT	0193OV	22/23
3965	Watkins Daybeacon	STRUCT DEST	0245OV	19/17
4250	Shammels Mound Landing Light	STRUCT DEST	0010OV	02/16
4285	Saline Creek Light	STRUCT DEST/TRUB	0221OV	26/16
4315	Pryors Creek Light	STRUCT DEST	0030OV	02/20
4340	Devils Elbow Light	STRUCT DEST	0306OV	16/18
4365	Bleidt Landing Light	STRUCT DEST/TRUB	0137OV	17/21
4390	Crooked Creek Light	STRUCT DEST/TRUB	0383OV	36/16
4425	Commerce Landing Light	STRUCT DEST	0520OV	42/22
4455	Prison Farm Landing Light	STRUCT DEST	0145OV	17/21
4500	Kuttawa Bar Light	STRUCT DEST	0243OV	12/18
4505	Money Cliff Light	STRUCT DEST	0364OV	19/18
6810	Halls Landing Daybeacon	STRUCT DMGD	0024MI	07/23
6885	Lacon Light	STRUCT DEST	0261UM	38/23
6905	Woodyard Creek Light	STRUCT DEST	0260UM	38/23
6930	Spring Branch Light	STRUCT DEST	0262UM	38/23
6985	Sand Point Lower Light	STRUCT DEST	0102UM	20/22
6990	Circle Light	STRUCT DMGD	0102UM	20/22
6995	Spring Bay Daybeacon	STRUCT DEST	0102UM	20/22
7035	Drolls Point Light	STRUCT DEST/TRLB	0233UM	23/20
7585	Frederick Light	STRUCT DEST	0539UM	29/19
7650	Briggs Landing Light	LT EXT/STRUCT DMGD	0890UM	51/19
7695	Moores Island Light	STRUCT DEST	0037UM	12/22
7705	Wilson Island Daybeacon	DAYMK DMGD	0104UM	18/21
7850	Florence Light	LT EXT	0055UM	14/22
9150	Washita Point Light	LT EXT	0395LM	33/20
9185			04201 M	
9437	Preston Peninsula Light	REDUCED INT	0420LM	46/16
9456	Preston Peninsula Light Black Dog Upper Daybeacon	REDUCED IN I DAYMK MISSING	0420LM 0181UM	46/16 31/23
1010-				
10185	Black Dog Upper Daybeacon	DAYMK MISSING	0181UM	31/23
10185 10195	Black Dog Upper Daybeacon Six Mile Cut Lower Daybeacon	DAYMK MISSING DAYMK MISSING	0181UM 0178UM	31/23 31/23
	Black Dog Upper Daybeacon Six Mile Cut Lower Daybeacon Cedar Point Light	DAYMK MISSING DAYMK MISSING REDUCED INT	0181UM 0178UM 0031LM	31/23 31/23 18/22
10195	Black Dog Upper Daybeacon Six Mile Cut Lower Daybeacon Cedar Point Light Dean Island Light	DAYMK MISSING DAYMK MISSING REDUCED INT REDUCED INT	0181UM 0178UM 0031LM 0327LM	31/23 31/23 18/22 33/19
10195 10210	Black Dog Upper Daybeacon Six Mile Cut Lower Daybeacon Cedar Point Light Dean Island Light Brandywine Chute Light	DAYMK MISSING DAYMK MISSING REDUCED INT REDUCED INT REDUCED INT	0181UM 0178UM 0031LM 0327LM 0031LM	31/23 31/23 18/22 33/19 18/22
10195 10210 10225	Black Dog Upper Daybeacon Six Mile Cut Lower Daybeacon Cedar Point Light Dean Island Light Brandywine Chute Light Island 40 Foot Light	DAYMK MISSING DAYMK MISSING REDUCED INT REDUCED INT REDUCED INT STRUCT DEST	0181UM 0178UM 0031LM 0327LM 0031LM 0232LM	31/23 31/23 18/22 33/19 18/22 49/18
10195 10210 10225 10540	Black Dog Upper Daybeacon Six Mile Cut Lower Daybeacon Cedar Point Light Dean Island Light Brandywine Chute Light Island 40 Foot Light Harbert Point Light	DAYMK MISSING DAYMK MISSING REDUCED INT REDUCED INT REDUCED INT STRUCT DEST LT EXT	0181UM 0178UM 0031LM 0327LM 0031LM 0232LM 0256LM	31/23 31/23 18/22 33/19 18/22 49/18 36/15
10195 10210 10225 10540 10545	Black Dog Upper Daybeacon Six Mile Cut Lower Daybeacon Cedar Point Light Dean Island Light Brandywine Chute Light Island 40 Foot Light Harbert Point Light Stumpy Point Light	DAYMK MISSING DAYMK MISSING REDUCED INT REDUCED INT REDUCED INT STRUCT DEST LT EXT STRUCT DEST	0181UM 0178UM 0031LM 0327LM 0031LM 0232LM 0256LM 0249LM	31/23 31/23 18/22 33/19 18/22 49/18 36/15 52/18
10195 10210 10225 10540 10545 10625	Black Dog Upper Daybeacon Six Mile Cut Lower Daybeacon Cedar Point Light Dean Island Light Brandywine Chute Light Island 40 Foot Light Harbert Point Light Stumpy Point Light Delta Lower Light	DAYMK MISSING DAYMK MISSING REDUCED INT REDUCED INT REDUCED INT STRUCT DEST LT EXT STRUCT DEST STRUCT DEST	0181UM 0178UM 0031LM 0327LM 0031LM 0232LM 0236LM 0249LM 0118LM	31/23 31/23 18/22 33/19 18/22 49/18 36/15 52/18 06/16
10195 10210 10225 10540 10545 10625 10650	Black Dog Upper Daybeacon Six Mile Cut Lower Daybeacon Cedar Point Light Dean Island Light Brandywine Chute Light Island 40 Foot Light Harbert Point Light Stumpy Point Light Delta Lower Light Miller Point Light	DAYMK MISSING DAYMK MISSING REDUCED INT REDUCED INT REDUCED INT STRUCT DEST LT EXT STRUCT DEST STRUCT DEST	0181UM 0178UM 0031LM 0327LM 0031LM 0232LM 0256LM 0249LM 0118LM 0171LM	31/23 31/23 18/22 33/19 18/22 49/18 36/15 52/18 06/16 14/16

10700	Sunflower Cut-Off Foot Light	STRUCT DEST	0115LM	06/16
10710	Ludlow Bar Light	DAYMK DMGD	0018LM	04/18
10715	Wood Cottage Light	STRUCT DEST	0114LM	06/16
10720	Knowlton Light	STRUCT DEST	0113LM	06/16
10730	Mason Landing Daybeacon	STRUCT DEST	0172LM	14/16
10815	Riverton Middle Bar Light	STRUCT DEST	0113LM	21/18
10885	Cypress Bend Light	STRUCT DEST	0032LM	07/18
10895	Eutaw Bar Light	STRUCT DEST	0365LM	35/19
10905	Mounds Crevasse Lower Light	STRUCT DEST	0114LM	21/18
10910	Boliver Light	STRUCT DEST	0069LM	11/18
10955	Miller Bend Light	STRUCT DEST	0030LM	06/18
10965	La Grange Towhead Light	STRUCT DEST	0367LM	35/19
11050	Vaucluse Bend Light	STRUCT DEST	0028LM	06/18
11070	Anconia Point Light	STRUCT DEST	0368LM	35/19
11080	Lakeport Light	STRUCT DEST	0369LM	35/19
11085	Walnut Point Light	STRUCT DEST	0370LM	35/19
11125	Corregidor Light	STRUCT DEST	0080LM	05/16
11130	Sarah Island Light	STRUCT DEST	0371LM	35/19
11170	Stack Island Light	STRUCT DEST	0372LM	35/19
11180	STACK ISLAND LOWER LIGHT	STRUCT DEST	0373LM	35/19
11195	Chinaman Light	STRUCT DEST	0374LM	35/19
11210	Fitler Point Daybeacon	STRUCT DEST	0170LM	28/17
11215	Seitz Light	STRUCT DEST	0448LM	38/19
11220	Cottonwood Bar Pointway Light	STRUCT DEST	0449LM	38/19
11245	Willow Point Light	DAYMK DMGD	0450LM	38/19
11250	Belle Island Corner Daybeacon	STRUCT DEST	0451LM	38/19
11270	Cabin Teele Light	STRUCT DEST	0452LM	38/19
11275	Marshall Point Cut-Off Daybeacon	STRUCT DEST	0453LM	38/19
11280	Joseph Henry Daybeacon	STRUCT DEST	0454LM	38/19
11407	Coggins Light	STRUCT DEST	0296LM	29/16
11415	Reid Bedford Point Light	STRUCT DEST	0463LM	39/19
11425	Diamond Light	STRUCT DEST	0464LM	39/19
11430	Sargent Point Light	LT IMCH/DAYMK DMGD	0465LM	39/19
11440	Cannon Point Light	STRUCT DEST	0294LM	41/17
11455	Buckridge Light	STRUCT DEST	0467LM	39/19
11470	Grand Gulf Island Light	STRUCT DEST	0468LM	39/19
11505	Old Levee Light	LT IMCH/DAYMK DMGD	0470LM	39/19
11520	Ashland Light	LT IMCH/DAYMK DMGD	0471LM	39/19
11530	Hole In The Wall Light	LT IMCH/REDUCED INT	0472LM	39/19
11540	Giles Bend Cut-Off Light	STRUCT DEST	0171LM	28/17
11680	Bob Boles Light	STRUCT DEST		18/23
11700	Fort Adams Light	STRUCT DEST	0402LM	36/19
11795	Morganza Crevasse Light	STRUCT DEST	0400LM	36/19
11835	Bayou Sara Bend Light	STRUCT DEST	0399LM	36/19
11860	Port Hudson Light	STRUCT DEST	0581NO	36/19
11940	Ben Burman Light	STRUCT DEST	0549LM	44/19
12175	Minnesota River Mouth Daybeacon	STRUCT DMGD	0180UM	31/23
12185	Goiner Daybeacon	STRUCT DMGD	0177UM	31/23
13165	Lock 5A Light	LT EXT	0172UM	20/20

13230	Island 74 Light	STRUCT DEST/TRUB	0380UM	34/20
13430	Root River Upper Light	STRUCT DEST/HAZ NAV	0172UM	20/20
13510	Perry Ruby Light	STRUCT DEST	0061UM	12/17
13535	Britts Landing Daybeacon	DAYMK DMGD/STRUCT DMGD	0310UM	42/22
13720	Crooked Slough Head Daybeacon	STRUCT DEST/TRUB	0482UM	26/19
13725	Crooked Slough Head Light	STRUCT DEST/TRUB	0482UM	26/19
13765	Island 158 Daybeacon	DAYMK DMGD	0310UM	43/22
13895	Clayton Daybeacon	STRUCT DEST	0310UM	43/22
13915	Clayton Lower Daybeacon	STRUCT DEST/TRUB	0240UM	31/18
14010	Cassville Upper Daybeacon	STRUCT DEST	0546UM	29/19
14030	Cassville Lower Light	STRUCT DEST	0546UM	29/19
14105	Maquoketa Island Light	STRUCT DEST	0460UM	25/19
14230	Nine-Mile Island Light	STRUCT DEST	0410LM	36/17
14260	Stone Slough Light	STRUCT DEST	0454UM	25/19
14275	Fever River Light	STRUCT DEST/TRUB	0485UM	45/18
14295	Pulaski Light	STRUCT DEST	0485UM	45/18
14385	Arnold Towhead Light	STRUCT DEST	0449UM	25/19
14445	Sabula Lower Light	STRUCT DEST	0446UM	25/19
14460	Smith Bay Light	STRUCT DEST	0048UM	13/22
14475	Elk River Light	DAYMK DMGD	0257LM	31/21
14610	Adams Island Light	STRUCT DEST	0074UM	21/23
14980	Hershey Chute Upper Light	STRUCT DEST	0074UM	21/23
15170	Edwards Island Upper Light	STRUCT DEST/TRUB	0403UM	26/16
15240	Benton Island Light	STRUCT DEST	0073UM	21/23
15475	Waggoner PT Lighted Buoy	MISSING	0138UM	26/23
15785	Sny River Light	STRUCT DEST	0114UM	22/22
16065	Elswood Lower Light	STRUCT DEST	0030UM	16/23
16110	Hastings Landing Daybeacon	STRUCT DMGD	0282UM	39/22
16120	Cuivre Island Light	STRUCT DEST	0282UM	39/22
16200	Portage Des Sioux Light	LT EXT	0088UM	18/22
16910	Ste. Genevieve Island Light	STRUCT DEST	0557UM	30/19
17970	Fitzhugh Daybeacon	STRUCT DEST	0055UM	19/23
17975	Lower Blencoe Bend Daybeacon	STRUCT DEST	0055UM	19/23
17985	Wahle Daybeacon	STRUCT DEST	0055UM	19/23
23285	Cluster Upper Light	STRUCT DEST	07210V	34/18
23330	Brown Island Light	STRUCT DEST		20/23
24110	Old Lock No. 17 Lower Daybeacon	STRUCT DEST		39/20
25355	Sciotoville Light	LT EXT	0095OV	11/23
26047	Sunken Barge Lighted Buoy WR	MISSING	0519OV	51/21
26047	Sunken Barge Lighted Buoy WR	SINKING/LT EXT	0199OV	22/23
26470	Notch Lick Light	STRUCT DEST	0210OV	23/21
27090	Wolf Creek Light	LT EXT	0064OV	05/22
27520	Robert Mann Light	STRUCT DEST	0269OV	21/22
27540	Water Works Light	STRUCT DMGD	0179OV	12/22
27855	Graham Varble Light	STRUCT DEST	0134OV	17/21
27935	Dekoven Light	STRUCT DEST	0294OV	23/22
29231.34	Westdale Middle Daybeacon	STRUCT DEST/TRUB	0121LM	44/22
29241.25	Smith Island Lower Daybeacon	STRUCT DEST	0202LM	26/21
29272	Deloges Middle Daybeacon	DAYMK IMCH		36/20

29467	Hog Lake Daybeacon	STRUCT DEST		36/20
29618	Red River Entrance Light	STRUCT DEST		37/20
29665	Dry Cypress Daybeacon	STRUCT DEST		37/20
29690	Bayou Cocodrie Upper Daybeacon	STRUCT DEST		37/20
29695	Bayou Cocodrie Daybeacon	STRUCT DEST		37/20
29710	Grassy Lake Daybeacon	DAYMK MISSING		37/20
29725	Alligator Bayou Daybeacon	STRUCT DEST	0216LM	33/17
29750	Timber Lake Daybeacon	STRUCT DEST		37/20
29755	Naples Daybeacon	STRUCT DEST		37/20
29775	Three Rivers Junction Light	STRUCT DEST		37/20
29780	Barbre Daybeacon	STRUCT DEST		37/20
29785	Torras Daybeacon	STRUCT DEST		37/20
29795	Oak Grove Daybeacon	STRUCT DEST		37/20
29845	Houden Point Daybeacon	STRUCT DEST	0255UM	30/21
31995	Dry Creek Light	STRUCT DEST	0402OV	31/20
32140	Chambers Daybeacon	STRUCT DEST	0178OV	11/13
32170	Diamond Island Lower Daybeacon	STRUCT DEST	0177OV	11/13
32190	Savannah Bend Upper Daybeacon	STRUCT DEST	0039OV	04/23
32335	Brodies Landing Light	STRUCT DEST	0041OV	04/23
32350	Crooked Creek Light	STRUCT DEST	0042OV	04/23
32445	Sales Light	TRUB/STRUCT DEST	0269OV	19/14
32460	Reynoldsburg Island Light	STRUCT DEST/TRUB	0290OV	15/18
32465	Shirley Light	STRUCT DEST	0040OV	04/23
32480	Higgins Light	STRUCT DEST	0342OV	27/15
32510	Hurricane Creek Light	STRUCT DEST	0043OV	04/23
32530	Standing Rock Upper Light	STRUCT DEST	0658OV	41/13
32570	Fort Henry Light	STRUCT DEST	0160OV	19/21
32595	Blood River Light	STRUCT DEST/TRUB	0138OV	17/21
32600	Clyde Light	LT EXT	0581OV	44/15
32605	Newburg Light	STRUCT DEST	0362OV	29/15
32710	Twenty-One Mile Light	STRUCT DEST	0108OV	13/23
32715	Chottes Creek Light	STRUCT DEST	0107OV	13/23
32750	Haddock Ferry Light	LT EXT/DAYMK MISSING	0106OV	13/23
32765	Big Chain Light	STRUCT DEST	0105OV	13/23
32780	Mud Creek Light	STRUCT DEST	0036OV	04/23
32825	W. L. Berry Light	STRUCT DEST	0110OV	13/23

DISCREPANCIES (FEDERAL AIDS) CORRECTED

		LLNR	Aid Name	Status	Chart No.	BNM Ref.	LNM St	LNM End
--	--	------	----------	--------	-----------	----------	--------	---------

None

DISCREPANCIES (PRIVATE AIDS)

LLNR	Aid Name	Status	Chart No. BNM R	ef. LNM St LNM End	l
1685	Oakley Dock Light	LT EXT	0307LM	44/14	-
1690	Mobley Dock Light	LT EXT	0454LM	48/13	
2013	City of Little Rock No Wake Buoy	OFF STA	0015LM	21/23	
2100	Oakley Light	LT EXT	0520LM	42/19	
2337	Island Harbor Marina Light	LT EXT		45/16	

2340	Century Tube Lights (2)	LT EXT		45/16
2400	Pickett And Davison Lights (2)	LT EXT	0481LM	50/13
3725	Lakewood Marina Lights (4)	LT IMCH	0439OV	34/15
3750	Dupont Dock Lights (2)	OFF STA/LT EXT	0305OV	26/15
3795	Nashville Water Intake Lights (2)	LT EXT		44/11
3805	Holnam Dock Lights (2)	LT EXT		44/11
3815	Kerr-Mcgee Dock Lights (2)	LT EXT		44/11
3820	Cohen Terminal Lights (2)	LT EXT		44/11
3930	Alcoa Chemical Dock Lights (2)	MSLD SIG/LT EXT	0216OV	14/10
3960	Hunter Marine Transport Dock Lights	LT EXT		47/08
	(2)			
3995	Riverview Marina Lights (2)			47/08
4055	Clarksville Boat Club Dock Lights (2)	LT EXT	0533OV	34/12
6170	Quantum Chemical Dock Lights (2)	LT EXT	0436UM	31/01
6650	S. T. Services Terminal Lights (2)	LT EXT		41/14
6695	Continental Grain Company Light	LT EXT		41/14
7225	Cargo Carriers Dock Lights (2)	LT EXT		25/08
7235	Pekin Boat Club Breakwater Light	LT EXT		05/16
7250	Shell Dock Lights (2)	LT EXT	0123UM	16/02
7255	Adm Growmark Mooring Light	LT EXT	0122UM	16/02
7260	Sours Grain Tramway Light	LT EXT	0279UM	21/03
7265	Tomen Dock Light	LT EXT		25/08
7295	Adm Growmark Mooring Lights (3)	LT EXT	0281UM	21/03
7460	Cargill Mooring Lights (2)	LT EXT	0284UM	21/03
7620	Cargill Dock Lights (2)	LT EXT		35/08
7725	Cargill Terminal Lights (2)	LT IMCH	0171UM	26/18
7730	Public Service Co. Dock Lights (6)	LT EXT	0119UM	20/18
7730	Public Service Co. Dock Lights (6)	LT IMCH	0171UM	26/18
7760	Adm Growmark Grain Elevator Lights	LT IMCH	0171UM	26/18
9440	(2) Black Dog Lights (5)	LT EXT	0185UM	43/16
9475	Pollution Control Station Light	LT EXT	01050M	31/23
9965	Huffman Grain Light	STRUCT DEST	0131LM	08/16
10300	Cargill Dock Light	LT EXT	0361LM	34/01
				36/02
10390	Peavey Lights (2)		0398LM	
10395	Suburban Propane Dock Light	LT EXT	0396LM	36/02
10415	Western Tar Products Dock Light	LT EXT	0394LM	36/02
11943	Bear Industries Barge Dock Lights (4)	LT EXT	0600NO	30/17
11990	Riverside Dock Lights (2)		0695UM	40/01
12080	University Dock Lights (3)		0696UM	40/01
12215	Koch Fuel Dock Lights (2)			35/16
12320	Newport Terminal Lights (2)	LT EXT		35/16
12385	Shiely Dock Lights (2)	LT IMCH		35/16
12712	City of Red Wing Metering Station	MISSING		42/16
12768	Special Light Consolidated Grain and Barge Loading Dock Piling Lights (2)	MISSING		42/16
12930	Alma City Dock Light/Daymarks (3)	MISSING		42/16
13405	G. Heileman Brewery Dock Light	MISSING		42/16
14756	Isle Of Capri Casino Marina Daybeacon	MISSING		03/16
15345	Koch Nitrogen Dock Light	LT EXT		41/14

15425	Hall Towing Light	STRUCT DEST	0280UM	25/20
15822	Hannibal Intake Light	LT EXT	0358UM	32/20
16100	Jersey County Grain Dock Lights (2)	LT EXT		19/16
16205	Piasa Harbor Light	LT EXT	0131UM	22/15
16220	Con-Agra Mooring Lights (2)	LT EXT		21/16
16230	Alton Marina Breakwater Lights (3)	LT EXT	0131UM	22/15
16265	Amoco Dock Light	STRUCT DEST		35/09
16280	Amoco Dock Lights (4)	LT EXT		35/09
16310	Sioux City/New Orleans Terminal Light	STRUCT DEST		35/09
16380	Western Dock Lights (9)	LT IMCH		34/08
16390	Adm-Growmark Dock Lights (4)	LT EXT	0776UM	44/01
16430	Union Electric Coal Dock Lights (2)	LT EXT	0305UM	34/08
16445	Continental Cement Lights (2)	LT EXT	0305UM	34/08
16505	Peavey Company Dock Lights (3)	LT EXT	0305UM	34/08
16530	Cahokia Marine Terminal Lights (2)	LT EXT	0305UM	34/08
16540	Slay Bulk Terminal Lights (2)	LT EXT	0305UM	34/08
16545	Peavey Lights (3)	LT EXT	0305UM	34/08
16550	Eagle Marine Industries Light	LT IMCH	0305UM	34/08
16560	Phillips Pipeline Lights (2)	LT EXT	0305UM	34/08
16565	Growmark Dock Lights (2)	LT EXT	0305UM	34/08
16575	Eagle Marine Dock Lights (2)	LT EXT	0305UM	34/08
16600	J.H. Collier Barge Mooring Lights (2)	LT EXT	0305UM	34/08
16605	Clark Oil Refining Dock Lights (4)	LT EXT	0305UM	34/08
16609	Alcoa Foil Lights (2)	LT EXT	0305UM	34/08
16615	Hci Chemtech Dock Lights (2)	LT EXT	0305UM	34/08
16617	Semmaterials Terminal Lights (2)	LT EXT	0305UM	34/08
16630	American Commercial Dock Lights (2)	LT EXT	0305UM	34/08
16655	Bussen Terminal Light	LT EXT	0305UM	34/08
18700	Bunge Dock Lights (3)	MISSING/LT EXT		18/08
19185	St. Joseph L & P Dock Light	LT IMCH		17/08
19415	Leavenworth Water Intake Lights (2)	LT EXT	0104UM	39/07
19460	Smoot Grain Dock Lights (2)	LT EXT	0385UM	39/07
19505	Board Of Public Utilities Light	LT EXT	0386UM	39/07
19535	Public Utilities Intake Lights (3)	LT EXT		38/08
19660	Continental Grain Dock Lights (4)	LT EXT	0181UM	24/08
19695	Kansas City Power And Light Company	LT EXT	0181UM	24/08
20870	Lights (2) U.E. Callaway Intake Lights (2)	LT EXT	0522UM	52/20
22873	Moon Township Municipal Authority	OFF STA	0108OV	14/21
24005	Back Channel Outfall Danger Buoy Bens Run Light	LT EXT		, 03/20
24580	Ohio Power Coal Dock Light	LT EXT	0480OV	44/21
25820	Cargill Barge Loading Facility Light	LT EXT	0552OV	40/09
26290	Boone County Sand And Gravel Lights	LT EXT	0769OV	40/00
26833	(2) Transmontaige Dock Lights (2)	LT EXT	0286OV	28/21
26860	Dupont Chemical Lights (2)	LT EXT	0330OV	17/18
27590	Transmontaigne Dock Lights (4)	LT EXT		40/21
29997	Cityview at Riverwalk Dock Light	LT EXT	0284OV	28/23
32900	Ergon Dock Lights (2)	LT IMCH		17/13

	Alcosan-Mascaro Temporary Lighted Danger Buoy	MISSING			24/22	
DISCREPANCIE	S (PRIVATE AIDS) CORRECTED					
LLNR	Aid Name	Status	Chart No.	BNM Ref.	LNM St	LNM End
None						
PLATFORM DIS	SCREPANCIES					
Name	Status		Position	BNM Ref.	LNM St	LNM End
None						
PLATFORM DIS	SCREPANCIES CORRECTED					
Name	Status		Position	BNM Ref.	LNM St	LNM End

None

SECTION III - TEMPORARY CHANGES and TEMPORARY CHANGES CORRECTED

This section contains temporary changes and corrections to Aids to Navigation for this edition. When charted aids are temporarily relocated for dredging, testing, evaluation, or marking an obstruction, a temporary correction shall be listed in Section IV giving the new position.

	ARY CHAN	IGES					
	LLNR	Aid Name	Status	Chart No.	BNM Ref.	LNM St	LNM End
-	7015	Blue Creek Point Lower Lighted Buoy	TRUB		0379UM	51/21	
	7030	Drolls Point Upper Lighted Buoy	TRUB		0379UM	51/21	
	7040	Peoria Heights Lighted Buoy	TRUB		0379UM	51/21	
	10455	Armstrong Bar Light	RELOCATED			23/18	
	11275	Marshall Point Cut-Off Daybeacon	TRDBN			49/16	
	11280	Joseph Henry Daybeacon	TRDBN			49/16	
	29880	Kinnikinnic River Daybeacon	DISCONTINUED			21/20	
TEMPOR	ARY CHAN	IGES CORRECTED					
_	LLNR	Aid Name	Status	Chart No.	BNM Ref.	LNM St	LNM End
None							
PLATFOR		RARY CHANGES					
	ie	Status		Position	BNM Ref.	LNM St	LNM En
Nam							
None		RARY CHANGES CORRECTED					
None		RARY CHANGES CORRECTED		Position	BNM Ref.	LNM St	LNM En

SECTION V - ADVANCE NOTICES

This section contains advance notice of approved projects, changes to aids to navigation, or upcoming temporary changes such as dredging, etc. Mariners are advised to use caution while transiting these areas.

SUMMARY OF ADVANCED APPROVED PROJECTS

Approved Project(s) None

Project Date Ref. LNM

Advance Notice(s)

UPPER MISSISSIPPI RIVER

The Coast Guard will be making the following Aid to Navigation Change after August 9, 2023: Change Stone Slough Light (LLNR-14260) at Mile 563.5, Left Descending Bank, in approximate position 42-21-02.115N/090-26-23.619W, showing Fl (2)R 5s, to Stone Slough Daybeacon (LLNR-14260) CNR upstream, CNR downstream. LNM: 32/23

UPPER MISSISSIPPI RIVER The Coast Guard will be making the following Aid to Navigation Change after August 9, 2023:

Change Arnold Towhead Light (LLNR-14385) at Mile 543.2, Left Descending Bank, in approximate position 42-09-26.489N/090-12-50.124W, showing FI (2)R 5s, to Arnold Towhead Daybeacon (LLNR-14385) TR upstream, TR downstream on tree. LNM: 32/23

UPPER MISSISSIPPI RIVER

The Coast Guard will be making the following Aid to Navigation Changes after October 3, 2023:

The Coast Guard will be making the following Aid to Navigation Changes after October 3, 2023:

The Coast Guard will be making the following Aid to Navigation Change after August 9, 2023:

OHIO RIVER The Coast Guard will be making the following Aid to Navigation Change after October 3, 2023:

Discontinue Cluster Upper Light (LLNR- 23285) at Mile 51.1, Right Descending Bank, in approximate position 40-33-55.001N/080-39-21.266W. LNM: 32/23

Discontinue Giles Bend Cut-Off Light (LLNR-11540) at Mile 367.7, Left Descending Bank, in approximate position 31-37-04.908N/091-23-48.764W.

Discontinue Cannon Point Light (LLNR-11440) at Mile 418.3, Left Descending Bank, in approximate position 32-07-19.909N/091-03-20.120W. Discontinue Grand Gulf Island Light (LLNR-11470) at Mile 404.9, Left Descending Bank, in approximate position 31-59-46.907N/091-05-04.546W.

Discontinue Sabula Lower Light (LLNR-14445) at Mile 533.6, Right Descending Bank, in approximate position 42-02-34.260N/090-10-02.383W.

LOWER MISSISSIPPI RIVER

LOWER MISSISSIPPI RIVER

LOWER MISSISSIPPI RIVER

LOWER MISSISSIPPI RIVER

Discontinue Belle Island Corner Daybeacon (LLNR-11250) at Mile 458.6, Left Descending Bank, in approximate position 32-30-41.486N/091-06-21.974W.

Discontinue Joseph Henry Daybeacon (LLNR-11280) at Mile 445.2, Left Descending Bank, in approximate position 32-22-45.044N/090-59-47.378W. LNM: 32/23

Discontinue Rosehill Light (LLNR-11260) at Mile 454.8, Right Descending Bank, in approximate position 32-27-39.071N/091-06-08.644W.

The Coast Guard will be making the following Aids to Navigation Changes after October 3, 2023: Discontinue Seitz Light (LLNR-11215) at Mile 472.1, Left Descending Bank, in approximate position 32-40-08.162N/091-06-09.338W. Discontinue Fitler Bend Light (LLNR-11200) at Mile 478.6, Left Descending Bank, in approximate position 32-44-11.310N/091-04-21.500W. Discontinue Cottonwood Bar Pointway Light (LLNR-11220) at Mile 470.2, Right Descending Bank, in approximate position 32-39-51.980N/091-08-13.870W.

Discontinue Milliken Bend Daybeacon (LLNR-11265) at Mile 452.6, Right Descending Bank, in approximate position 32-26-25.620N/091-04-18.876W.

Discontinue Willow Point Light (LLNR-11245) at Mile 461.6, Left Descending Bank, in approximate position 32-33-23.281N/091-05-43.782W.

LOWER MISSISSIPPI RIVER

The Coast Guard will be making the following Aids to Navigation Changes after October 24, 2023:

Discontinue Gold Dust Bar Light (LLNR-10065) at Mile 793.4, Left Descending Bank, in approximate position 35-44-25.300N/089-50-21.400W. Discontinue Island 30 Lower Daybeacon (LLNR-10100) at Mile 785, Right Descending Bank, in approximate position 35-40-51.700N/089-56-46.400W. Discontinue Howard Daybeacon (LLNR-10175) at Mile 763.7, Right Descending Bank, in approximate position 35-29-48.228N/090-01-08.796W. Discontinue Brandywine Chute Upper Daybeacon (LLNR-10205) at Mile 752.7, Left Descending Bank, in approximate position 35-22-13.080N/090-04-31.908W.

Discontinue Sycamore Chute Daybeacon (LLNR-10240) at Mile 740.3, Left Descending Bank, in approximate position 35-12-13.392N/090-03-33.876W.

Discontinue Star Landing Daybeacon (LLNR-10475) at Mile 707.2, Left Descending Bank, in approximate position 34-54-09.972N/090-14-39.552W. Discontinue Peters Daybeacon (LLNR-10500) at Mile 692.0, Right Descending Bank, in approximate position 34-48-04.032N/090-28-40.908W. Discontinue Mhoon Bend Daybeacon (LLNR-10515) at Mile 683.4, Left Descending Bank, in approximate position 34-43-29.442N/090-30-55.256W.

LNM: 35/23

The Coast Guard will be making the following Aids to Navigation Changes after October 3, 2023:

LOWER MISSISSIPPI RIVER

Discontinue Natchez Beam Light (LLNR-11550) at Mile 364.8, Left Descending Bank, in approximate position 31-34-33.467N/091-24-04.561W. LNM: 32/23

LNM: 32/23

LNM: 32/23

LNM: 32/23

LNM: 32/23

The Coast Guard will be making the following Aid to Navigation Change after October 3, 2023: Discontinue Hart Light (LLNR-11495) at Mile 389.8, Left Descending Bank, in approximate position 31-51-34.789N/091-14-50.572W.

area.

additional information.

ALLEGHENY RIVER

OHIO RIVER

Proposed Project(s)

None

None

The Coast Guard will be making the following Aid to Navigation Change after October 24, 2023: Discontinue Old Lock No. 17 Lower Daybeacon (LLNR- 24110) at Mile 167.6, Right Descending Bank, in approximate position 39-21-58.421N/081-23-57.062W. LNM: 35/23

Discontinue Karns Island Upper Light (LLNR-280) at Mile 27.4, Right Descending Bank, in approximate position 40-39-09.171N/079-41-32.511W.

The Coast Guard will be making the following Aid to Navigation Change after October 24, 2023:

SECTION VI - PROPOSED CHANGES Periodically, the Coast Guard evaluates its system of aids to navigation to determine whether the conditions for which the aids to navigation were established have changed. When changes occur, the feasibility of improving, relocating, replacing, or discontinuing aids are considered. This section contains notice(s) of non-approved, proposed projects open for comment. SPECIAL NOTE: Mariners are requested to respond in writing to the District office unless otherwise noted (see banner page for address).

PROPOSED WATERWAY PROJECTS OPEN FOR PUBLIC COMMENT

SECTION VII - GENERAL

Sixth Street Bridge; A containment system is installed below low steel and follows the contour of the bridge. Vertical clearance is reduced approximately 1-foot for the middle, 100 feet of the navigation span. A work barge will be located outside of the navigation channel and will not

Continuing until further notice, concrete and deck repairs will be conducted on the I-64 Bridge. All vessels are directed to use the main navigation

left descending bridge pier. Mariners are urged to exercise caution in the area. Mariners may contact the USACE Little Rock District Office at (501)

daylight hours. M/V LOIS BIDDER will monitor VHF-FM Channel 13. Mariners are urged to maintain a proper lookout and exercise caution in the

This section contains information of general concern to the Mariners. Mariners are advised to use caution while transiting these areas.

ALLEGHENY RIVER **MILE 0.6 - BRIDGE MAINTENANCE**

ARKANSAS RIVER MILE 300.4 - BRIDGE MAINTENANCE

channel. Mariners may contact the I-64 Bridge crew on VHF-FM Channel 13 or 16, for further information.

MILE 299.6 - BRIDGE MAINTENANCE Continuing until further notice, concrete and deck repairs will be conducted on the I-540 Bridge. All vessels are directed to use the main navigation

MILE 118.2 - BRIDGE PROTECTION CELL DAMAGE The upstream left descending pier protection cell at the Clinton Presidential Park Bridge in the vicinity of Mile 118.2, is damaged and leaning into the

324-5096 or via e-mail at: ceswl-op-om@usace.army.mil, for additional information.

affect navigation. Mariners are advised to transit the bridge with extreme caution.

channel. Mariners may contact the I-540 Bridge crew on VHF-FM Channel 13 or 16, for further information.

CUMBERLAND RIVER **MILE 190.4 - BRIDGE MAINTENANCE** Louisville and Nashville (CSX) Railroad Drawbridge; Vertical clearance is reduced by 4 feet due to installed containment system. The bridge remains

MILE 103.3 - DOCK REPAIRS Continuing until January 11, 2024, Southern Marine Construction will be conducting dock repairs at Mile 103.3. Work will be conducted daily, during

MILE 45.0 - AID TO NAVIGATION

LNM: 38-22

LNM: 48-21

LNM: 35-22

LNM: 37-23

Proposed Change Notice(s)

Closing

Ref. LNM

LNM: 35/23

Docket No.

LNM: 13-23

LNM: 13-23

fully operational. Mariners are advised to contact the bridge tender via VHF-FM Channel 16 or the maintenance supervisor, at (989) 717-3192, for

have been made.

exercise caution in the area.

A nun buoy has been reported missing in the vicinity of Mile 45.0. Mariners are urged to exercise caution in the area.

Louisville and Nashville Railroad Drawbridge; Due to construction, the drawbridge will open on demand from 6:00 a.m. to 4:30 p.m., daily. At all other times the drawbridge will be kept in the open-to-navigation position.

MILE 287.3 - BRIDGE MAINTENANCE

MILE 217.5 - MILE 216.7 - DREDGE OPERATION

McDonough Street Bridge; Due to cleaning and painting of the drawbridge, mariners are requested to provide a one-hour advance notice to the

Continuing until further notice, M/V CREVE COEUR is conducting dredging operations between approximate Miles 217.5 and 216.7. Work will be conducted from 6:00 a.m. to 6:00 p.m., 7-days a week. The M/V CREVE COEUR will monitor VHF-FM Channel 14 or 82 and requests 30-minutes advance notice of passage. Mariners are urged to transit the area at their slowest safe speed to minimize their wake and proceed with caution

due to containment/work platform below the bridge deck. Mariners are urged to exercise caution while transiting under the bridge. Mariners may

shall initiate the closing sequence for an approaching train by broadcasting the closure on VHF-FM Channel 16, 10-minutes prior to closure and

Shoaling has been reported along the RDB in the vicinity of Mile 927.6, extending past the green buoy line. Mariners are urged to favor the LDB and

with caution. Mariners are requested to contact U.S. Coast Guard Sector Ohio Valley via VHF-FM Channel 16, or at (502) 779-5425, to report areas

MILE 189.1 - BRIDGE MAINTENANCE Continuing until further notice, bridge maintenance will be conducted on the Lacon Highway Bridge. Vertical clearance may be reduced by 30 feet,

after passing arrangements have been made.

MILE 151.2 - BRIDGE OPERATION Pekin Railroad Drawbridge; Continuing until further notice, the bridge will be unattended and left in the open-to-navigation position. The bridge

MILE 111.6 - CHANNEL CONDITION Shoaling has been reported in the vicinity of Mile 111.6. Mariners are urged to exercise caution in the area.

MILE 79.0 - MILE 61.0 - CHANNEL CONDITION Due to shoaling and low water conditions between approximate Miles 79.0 and 61.0, mariners are advised to favor the sailing line and recommend

MILE 62.5 - DREDGE OPERATION

LOWER MISSISSIPPI RIVER **MILE 927.6 - CHANNEL CONDITION**

MILE 884.0 - MILE 882.0 - PUMP INSTALLATION

MILE 870.0 - MILE 869.0 - CHANNEL CONDITION The channel has been moved towards the LDB and reduced to 480 feet between Miles 870.0 and 869.0. Mariners are urged to transit the area

of shoaling, hazardous conditions or missing aids to navigation.

LNM: 36-23

LNM: 33-23

Joliet Harbor Bridges; Due to ongoing bridge work, mariners are required to provide 1-hour advance notice, when requesting drawspan openings. LNM: 19-20

LNM: 26-23

LNM: 38-23

LNM: 31-23

LNM: 34-22

LNM: 36-23

towing vessels limit barge draft to 9 feet. Mariners are urged to exercise caution while transiting the area, and report any areas of shoaling or LNM: 37-23

LNM: 38-23

LNM: 37-23

LNM: 31-23

MILE 45.0 - AID TO NAVIGATION

GREEN RIVER MILE 8.3 - BRIDGE OPERATION

ILLINOIS WATERWAY MILE 288.7 - MILE 287.3 - BRIDGE REPAIRS

bridge operator for a bridge opening.

immediately prior to closing. If no mariners respond to the broadcast, the operator of the bridge may begin the closing sequence. For additional information, mariners may contact Joe Ballou, with Union Pacific Railroad, at (708) 990-8513.

contact the Lacon Highway Bridge crew via VHF-FM Channel 13 or 16.

groundings to the Western Rivers Command Center, at (314) 269-2332.

Continuing until further notice, mariners are advised of pump installations being conducted at the New Madrid Power Station intake structures. Mariners are urged to transit at their slowest safe speed to minimize wake from Mile 884.0 to Mile 882.0.

Continuing until further notice, the Dredge GOETZ is conducting dredging operations in the vicinity of Mile 62.5. Operations will be conducted 24hours a day, 7-days a week. Dredge GOETZ will monitor VHF-FM Channel 13, 16 or 82A and requests 30-minutes advance notice of passage. Mariners are urged to transit the area at their slowest safe speed to minimize their wake and proceed with caution after passing arrangements

(314) 269-2332.

Cross channel shoaling has been reported between approximate Miles 791.0 and 790.0. Mariners are urged to exercise caution in the area.

MILE 740.0 - MILE 735.0 - DREDGE OPERATION

Shoaling has been reported between approximate Miles 737.8 and 736.0, along the sailing line. Mariners are urged to exercise caution in the area.

MILE 734.7 - BRIDGE MAINTENANCE

MILE 710.5 - CHANNEL CONDITION Shoaling has been reported along the LDB in the vicinity of Mile 710.5. Mariners are urged to exercise caution in the area.

MILE 622.0 - MILE 617.0 - DREDGE OPERATION Continuing until further notice, the Dredge HURLEY is conducting dredging operations between approximate Miles 622.0 and 617.0. Work will be

Shoaling has been reported in the vicinity of Mile 525.0, along the LDB. Mariners are urged to exercise caution in the area.

Continuing until further notice, the M/V MARGARET D., is conducting dredging operations in the vicinity of Mile 794.4. Work will be conducted from

UPPER MISSISSIPPI RIVER MILE 794.4 - DREDGE OPERATION

arrangements have been made.

MILE 694.5 - CHANNEL CONDITION Shoaling has been reported in the vicinity of Mile 694.5. Mariners are urged to exercise caution in the area.

MILE 241.4 - LOCK CLOSURE Continuing until December 29, 2023, L/D Nr. 25 will have 18 intermittent closures for installation of floating mooring bits and placement of concrete

Navigation Bulletin 23-09, regarding temporary delays/closures at L/D Nr. 25, at Mile 241.4

MILE 640.9 - MILE 640.6 - SUBMERGED BUOY

LNM: 38-23

LNM: 37-23

INM: 38-23

LNM: 37-23

LNM: 17-23

LNM: 37-23

LNM: 36-23

LNM: 38-23

LNM: 37-23

LNM: 37-23

LNM: 38-23

LNM: 36-23

LNM: 28-23

MILE 791.0 - MILE 790.0 - CHANNEL CONDITION

Commencing September 20, 2023, and continuing until further notice, the Dredge JADWIN is conducting dredging operations from Mile 740.0 to Mile

735.0. Work will be conducted 24-hours a day, 7-days a week. All traffic will be stopped for an initial period of 24-hours. When dredging, removed material is pumped through a pontoon pipeline, which may be crossing the channel, and is placed outside of the navigation channel. Mariners should be on the lookout for tender boats, barges, small survey boats, and pipeline when transiting the dredge area. Mariners are requested to contact the Dredge JADWIN prior to transiting via VHF-FM Channel 13, or at (601) 618-2157, to make passing arrangements. Mariners are urged transit the area at their slowest safe speed to minimize their wake and proceed with caution after passing arrangements have been made.

spoils outside of the navigation channel. The Dredge HURLEY will monitor VHF-FM Channel 13 or 16. Vessels desiring to transit the area are requested to contact the Dredge HURLEY at Mile 622.0 for southbound vessels, and at Mile 617.0, for northbound vessels. Mariners are urged to

A submerged buoy has been reported at approximate Mile 640.7, LDB. The submerged buoy is reportedly not marked. Mariners are urged to exercise caution when transiting this area. For further information, mariners may contact U.S. Coast Guard Western Rivers Command Center, at

in the miter gate recess. Closures of up to 12-hours can be expected during this time. Attached as an enclosure to this LNM, is USACE St. Louis

transit the area at their slowest safe speed and proceed with caution after passing arrangements have been made.

MILE 737.8 - MILE 736.0 - CHANNEL CONDITION

Memphis Highway Bridge; Due to maintenance on the bridge, a containment system is installed and will hang 2 feet below low steel following the contour of the bridge. Mariners are advised to transit the area with caution.

conducted 24-hours a day, 7-days a week. The floating plant will consist of the Dredge HURLEY and associated tender vessels, small boats and barges. Dredge spoils are pumped through pontoon pipeline or self-floating pipeline, which may cross the navigation channel, with placement of

MILE 525.0 - CHANNEL CONDITION

MILE 518.6 - CHANNEL CONDITION Shoaling has been reported in the vicinity of Mile 518.6. Mariners are urged to exercise caution in the area.

MILE 437.2 - MILE 437.0 - CHANNEL CONDITION Shoaling has been reported along the green buoy line in the vicinity of Mile 437.2. Mariners are urged to exercise caution in the area.

7:00 a.m. until 7:00 p.m., Monday through Friday. The M/V MARGARET D., will monitor VHF-FM Channel 12 and requests 30-minutes advance notice of passage. Mariners are urged to transit the area at their slowest safe speed to minimize their wake and proceed with caution after passing

MILE 241.4 - LOCK CLOSURE

MILE 222.7 - CHANNEL CONDITION Shoaling has been reported in the vicinity of Mile 222.7. Mariners are urged to exercise caution in the area.

MILE 220.0 - CHANNEL CONDITION Shoaling has been reported in the vicinity of Mile 220.0. Mariners are urged to transit the area with caution.

MILE 168.6 - BRIDGE MAINTENANCE Jefferson Barracks Dual Bridge; Due to a containment system installed below low steel, vertical clearance has been reduced to 84 feet. Mariners

MILE 154.1 - CHANNEL CONDITION Shoaling has been reported in the vicinity of Mile 154.1. Mariners are urged to exercise caution in the area.

are advised to transit the bridge with caution.

conditions, or missing aids to navigation.

transiting this area.

Multiple groundings have been reported in the Chester and Cape Girardeau areas, between approximate Miles 110.0 and 52.0. Mariners are requested to transit the area with caution and contact U.S. Coast Guard Sector Ohio Valley via VHF-FM Channel 16, to report shoaling, hazardous

MILE 60.0 - MILE 50.0 - CHANNEL CONDITION

MILE 49.5 - SUBMERGED OBJECT A submerged object has been reported 150 feet from the LDB, in the vicinity of Mile 49.5. Mariners are urged to use extreme caution when

MILE 28.0 - DREDGE OPERATION

Mormom Trails Dual Highway Bridge; Continuing until September 22, 2023, vertical clearance may be reduced due to snooper trucks conducting an inspection of the bridge. The inspection will be conducted daily, from 8:00 a.m. to 5:00 p.m. Mariners are urged to exercise caution in the area.

OHIO RIVER MILE 75.0 - MILE 76.5 - SECURITY ZONE On September 20, 2023, from 11:30 a.m. until 1:30 p.m., the U.S. Coast Guard COTP Pittsburgh has issued a Security Zone closing the river

MILE 111.5 - PIPE REPLACEMENT OPERATION Continuing until December 30, 2023, pipe replacement operations will be conducted along the right descending bank, in the vicinity of Mile 111.5.

Mariners may contact the U.S. Coast Guard Sector Ohio Valley via VHF-FM Channel 16, for further information. Mariners are requested to transit the area at their slowest safe speed to minimize their wake and proceed with caution.

LNM: 33-23

LNM: 36-23

LNM: 36-23

LNM: 37-23

INM: 17-22

INM: 36-23

LNM: 38-23

LNM: 38-23

LNM: 37-23

LNM: 38-23

LNM: 38-23

LNM: 36-23

LNM: 38-23

LNM: 36-23

bridge. The inspection will be conducted from 8:00 a.m. until 5:00 p.m., Monday through Friday. Mariners are urged to transit the area with caution.

Clark Highway Bridge; Continuing until further notice, vertical clearance may be reduced due to snooper trucks conducting an inspection of the

day, 7-days a week. The floating plant will consist of the Dredge POTTER, tender boats, small boats, barges and pipeline. While dredging, dredge spoils will be pumped through a pontoon line or self-floating pipeline, which may be crossing the channel and is placed outside of the navigation channel. The Dredge POTTER will monitor VHF-FM Channel 13 or 16 and requests 30-minutes advance notice of passing. Mariners are urged to

between approximate Miles 75.0 and 76.5. Entry of vessels or persons into this zone is prohibited unless granted by U.S. Coast Guard COTP

transit the area at their slowest safe speed and proceed with caution after passing arrangements have been made.

MILE 202.4 - BRIDGE MAINTENANCE

MILE 110.0 - MILE 52.0 - CHANNEL CONDITION

Shoaling has been reported between approximate Miles 60.0 and 50.0. Mariners are urged to exercise caution in the area.

Continuing until September 22, 2023, the Dredge POTTER will be conducting dredging operations at Mile 28.0. Work will be conducted 24-hours a

MISSOURI RIVER MILE 626.5 - BRIDGE MAINTENANCE

MILE 8.6 - CHANNEL CONDITION

Pittsburgh. U.S. Coast Guard Sector Ohio Valley may be contacted via VHF-FM Channel 16, for further information.

Shoaling has been reported in the vicinity of Mile 8.6, extending 100 yards off the LDB into the channel, with depths below 9 feet. There is a can buoy marking the low water dike. Mariners are urged to transit the RDB of the channel and exercise caution in the area.

Continuing until November 15, 2023, Edge Engineering and Science will perform diving operations to salvage freshwater mussels, between Mile 281.0 and 282.0, LDB. The mussels will be relocated to approximate Mile 284.0, LDB. Work will be conducted from 7:00 a.m. to 7:00 p.m., 7-days a week. The contractor's floating plant will consist of multiple dive boats, 24 feet in length or less. The contractor will monitor VHF-FM Channel 16. Mariners are urged to transit the area at their slowest safe speed to minimize their wake and proceed with caution.

MILE 308.8 - BRIDGE MAINTENANCE Sixth Street Bridge; Due to cleaning and painting of the bridge, a containment system is installed and will hang 4 feet below low steel and follows the contour of the bridge. Vertical clearance is reduced to 70.4 feet above normal pool. Mariners are advised to transit the bridge with extreme caution.

Simeon Willis Dual Bridge; Continuing until September 29, 2023, vertical clearance may be reduced due to snooper trucks conducting an inspection of the bridge. The inspection will be conducted daily, during daylight hours. A safety boat will be on scene monitoring VHF-FM Channel 13 or 16. Mariners may contact David Rust, at (859) 468-7412, for additional information. Mariners are requested to transit the area at their slowest safe speed to minimize their wake and proceed with caution.

Continuing until October 13, 2023, Foertsch Contracting, LLC., will be constructing a mooring structure in the vicinity of Mile 323.5. Work will be conducted from 6:00 a.m. until 6:00 p.m., Monday through Friday. The floating plant will consist of the M/V ELLIE GRACE, one crane barge, crew boats and material barges. The contractor's floating plant will monitor VHF-FM Channels 13 and 16. During non-working hours, the floating plant will be moored at the worksite outside of the channel. Mariners are urged to transit the area at their slowest safe speed to minimize their wake and proceed with caution.

MILE 436.2 - L/D CLOSURE Continuing until further notice, the Captain Anthony Meldahl L/D auxiliary chamber, in the vicinity of Mile 436.2, will be closed. This closure is due to safety concerns resulting from the condition of the miter gates. During the auxiliary chamber closure, the main chamber will be available for lockage. Mariners are urged to contact the lockmaster via VHF-FM Channel 13, for additional information.

Continuing until approximately September 21, 2023, Amherst Madison, a contractor for the USACE will conduct dredging operations at the Captain Anthony Meldahl L/D, in the vicinity of Mile 436.2. The contractor's floating plant will consist of the M/V KEITH A. BLOUNT, M/V BUS BROWN, 2 dump scows and one barge-mounted crane. Work will be conducted from 6:00 a.m. until midnight, 7-days a week. During non-working hours, the contractor's floating plant will be moored at the worksite and lighted accordingly. The contractor's floating plant will monitor VHF-FM Channel 13. Mariners are urged to transit the area at their slowest safe speed to minimize their wake and proceed with caution after passing arrangements have been made.

A nun buoy has been reported off station and partially submerged in the channel, in the vicinity of Mile 453.0. Mariners are advised to transit the area with caution.

Continuing until October 13, 2023, dive operations are being conducted in the vicinity of Mile 478.0, along the LDB, extending 100 yards toward the navigable channel. Work will be conducted from 7:00 a.m. until 5:00 p.m., daily. Mariners may contact the Allied dive vessel via VHF-FM Channel 13, or at (513) 233-5606. Mariners are urged to transit the area at their slowest safe speed and proceed with caution.

Continuing through September 25, 2023, C&B Energy will be conducting repairs to the pipeline, on the LDB, extending approximately 100 yards toward the main channel. Work will be conducted from 7:00 a.m. until 5:30 p.m., daily. M/V WAYNE C., will monitor VHF-FM Channel 13 or 16. Mariners may contact the project manager, at (859) 250-4712, for further information. Mariners are urged to use caution and maintain a proper lookout while transiting the area.

Continuing through January 31, 2024, Carlisle and Bray Enterprises will be installing two dolphins and keyway structure, at Mile 535.0. Work will be conducted 7-days a week, from 7:00 a.m. until 5:30 p.m. The contractor's equipment will consist of a barge mounted crane and pile hammers. Mariners are requested to transit the area at their slowest safe speed to minimize their wake and proceed with caution.

LIRC Railroad Bridge; Commencing September 25, 2023, and continuing until September 28, 2023, vertical clearance may be reduced due to snooper trucks conducting an inspection of the bridge. The inspection will be conducted daily from 6:30 a.m. until 6:30 p.m. A safety boat will be on scene monitoring VHF-FM Channel 16. Mariners are requested to transit the area at their slowest safe speed to minimize their wake and proceed with caution.

LNM: 32-23

LNM: 17-23

INM: 38-23

LNM: 34-23

LNM: 35-23

LNM: 38-23

LNM: 36-23

LNM: 38-23

LNM: 38-23

LNM: 31-23

LNM: 38-23

MILE 281.0 - MILE 284.0 - DIVE OPERATION

MILE 322.7 - BRIDGE MAINTENANCE

MILE 323.5 - MOORING STRUCTURE CONSTRUCTION

MILE 436.2 - DREDGE OPERATION

MILE 453.0 - AID TO NAVIGATION

MILE 478.0 - DIVE OPERATION

MILE 478.0 - MILE 479.0 - PIPELINE REPAIR

MILE 535.0 - DOLPHIN CONSTRUCTION

MILE 604.4 - BRIDGE MAINTENANCE

Continuing until November 10, 2023, Goettle will be constructing a concrete bulkhead and a temporary access road at the Duke Energy Gallagher Station, at Mile 610.0. Work will be conducted 7-days a week, from 7:00 a.m. until 5:00 p.m. The equipment will consist of small crafts to facilitate diving operations, and a turbidity curtain in the river near the work area. Mariners are requested to transit the area at their slowest safe speed to minimize their wake and proceed with caution.

Continuing until approximately September 30, 2025, Meuth Construction Supply Inc., is constructing a facility adjacent to the navigation channel between approximate Miles 789.0 and 791.3, RDB. Sixteen tri-tie dolphins will be constructed to anchor barges along the riverbank. Construction for this facility will be performed from a floating plant. The contractor's floating plant will never extend more than 180 feet from the shoreline, at normal pool. The construction contractor will monitor VHF-FM Channel 7, 13 or 16. Mariners are urged to transit the area with caution.

Continuing until September 29, 2023, the M/V MISS LINDA will be conducting dredging operations in the vicinity of Mile 792.7, LST 325 mooring dock. The contractor's floating plant will consist of the M/V MISS LINDA, 2 crane barges, crew boats and several material barges. Work will be conducted from 6:00 a.m. until 6:00 p.m., Monday through Friday. The M/V MISS LINDA will monitor VHF-FM Channel 13 or 16. During non-working hours, the floating plant will be moored at the worksite, outside the navigation channel. Mariners are urged to transit the area at their slowest safe speed to minimize their wake and proceed with caution.

The Primary (1,200-foot) chamber is scheduled to be closed through October 30, 2023, to allow miter gate repair by the Heavy Capacity Fleet. All traffic will pass through the Auxiliary (600-foot) chamber during the closure.

The Auxiliary (600-foot) chamber is scheduled to close from October 30, 2023, through November 17, 2023, to allow miter gate repairs by the Heavy Capacity Fleet. All traffic will pass through the Primary (1,200-foot) chamber during the closure.

Commencing September 25, 2023, and continuing until December 23, 2023, Luhr Bros Inc., will be conducting stone placement for constructing 7 dikes near the confluence of the Wabash and Ohio Rivers, below J.T. Myers L/D, between approximate Miles 849.0 and 850.0. The contractor's floating plant will consist of the M/V SHERYL, a spud barge with an excavator, and up to 8 material barges. Work will be conducted from 7:00 a.m. to 6:00 p.m., 7-days a week. The M/V SHERYL will monitor VHF-FM Channel 13, 16 or 72. Southbound vessels are requested to contact the M/V SHERYL prior to exiting J.T. Myers Locks, and Northbound vessels are requested to contact the M/V SHERYL at Ohio River Mile 852. Mariners are urged to transit the area at their slowest safe speed to minimize their wake and proceed with caution, after passing arrangements have been made.

MILE 865.0 - MILE 867.0 - AIDS TO NAVIGATION Multiple buoys have been reported off station between Miles 865.0 and 867.0. Mariners are urged to exercise caution in the area. LNM: 35-23

MILE 918.5 - L/D CLOSURE

Commencing September 22, 2023 and continuing until October 21, 2023, the Smithland L/D land chamber, in the vicinity of Mile 918.5, will be closed for the replacement of the land chamber miter gate machinery by the Light Capacity Fleet. The river chamber will be closed from October 22, 2023, through November 20, 2023, for the replacement of the river chamber miter gate machinery by the Light Capacity Fleet.

Continuing until September 24, 2023, the Olmsted L/D Land (1,200 foot) Chamber will be closed to navigation for maintenance. During the closure, all traffic will utilize the River (1,200 foot) Chamber. Upon the competition of the Land Chamber work, the River Chamber will be closed intermittently on a 10-day closed, 10-day open schedule. Mariners should exercise caution when transiting the area and take all direction from the Olmsted L/D.

Continuing through October 10, 2023, Luhr Bros. Inc., will conduct dredging operations between approximate Miles 966.0 and 975.0. The contractor's floating plant will consist of the Dredge BILL HOLMAN, M/V's LENARD, BUDDY, and ROBERT T., a shop barge, a spill barge, and floating pipeline sections. Work will be conducted 24-hours a day, 7-days a week. While dredging, the dredge pipeline may cross the navigation channel, requiring the pipeline to be opened to pass traffic. Mariners are urged to check into the Olmsted L/D early to be placed in the queue. Dredge BILL HOLMAN and M/V's LENARD and BUDDY will monitor VHF-FM Channel 13. Mariners are urged to transit the area at their slowest safe speed and proceed with caution after passing arrangements have been made.

LNM: 31-23

LNM: 39-22

LNM: 37-23

LNM: 33-23

LNM: 38-23

LNM: 37-23

LNM: 35-23

LNM: 05-23

LNM: 31-23

LNM: 38-23

MILE 789.0 - MILE 791.3 - FACILITY CONSTRUCTION

MILE 610.0 - CONCRETE BULKHEAD CONSTRUCTION

MILE 846.0 - L/D CLOSURE

MILE 792.7 - DREDGE OPERATION

MILE 849.0 - MILE 850.0 - STONE PLACEMENT/DIKE CONSTRUCTION

Shoaling has been reported in the vicinity of Mile 857.7. Mariners are urged to exercise caution in the area

MILE 857.7 - CHANNEL CONDITION

MILE 870.0 - MILE 872.0 - AIDS TO NAVIGATION

MILE 964.6 - L/D CLOSURE

Multiple buoys have been reported off station between Miles 870.0 and 872.0. Mariners are urged to exercise caution in the area.

MILE 966.0 - MILE 975.0 - DREDGE OPERATION - UPDATE

MILE 967.0 - MILE 975.0 - CHANNEL CONDITION/TRANSIT RESTRICTION - UPDATE Due to reduced channel width and ongoing dredging operations, mariners are to utilize a one-way traffic pattern while transiting from Mile 967.0 to Mile 975.0. Vessels transiting between Miles 972.0 and 975.0 must be able to maintain an upbound speed of 3 knots. Vessels unable to maintain 3 knots will require assistance. Tows are not to meet, pass or overtake and are recommended to favor the center of the sail line.

MILE 6.0 - CHANNEL CONDITION/AIDS TO NAVIGATION Severe shoaling has been reported in the vicinity of Mile 6.0, at the mouth of the Kinnickinnic River. The U.S. Coast Guard is unable to mark a navigable channel to the federal projects dimensions, and several buoys have been removed that were off station or presenting a misleading signal. Mariners are advised to proceed with caution while transiting through the Kinnickinnic Bar between Miles 6.6 and Mile 6.0 and transit at their slowest safe speed. Mariners may contact U.S. Coast Guard Western River Command Center at (314) 269-2332, for further information.

MILE 645.0 - MILE 633.0 - AIDS TO NAVIGATION Multiple buoys have been reported off station between approximate Miles 645.0 and 633.0. Mariners are urged to exercise caution in the area. LNM: 36-23

Continuing until September 28, 2023, Kentucky L/D, in the vicinity of Mile 22.4, will be closed for repairs from 6:00 a.m. until 6:00 p.m., daily. Vessels may transit via Barkley Lock as an alternate route during the closures.

LNM: 38-23

LNM: 33-23

LNM: 38-23

(1) (2) (3) (4) (5) (7) (6) No. Name and Location Mile Bank Characteristic Structure / Dayboard Remarks Up Down **BP One Pipeline Lighted** 38/23 6047 Remove from list. Danger Buoy SW * **BP One Pipeline Lighted** 6048 Remove from list. 38/23 Danger Buoy NE *

ENCLOSURES		
USACE Huntington District - Restricted Areas at Navigation Structures		
USACE Huntington District Notice to Navigation Interests 23-09, regarding maintenance and repair operations.	LNM:	03-23
USACE Channel Status Reports		
Arkansas River Channel Status Reports.	LNM:	09-23
UPPER MISSISSIPPI RIVER - SEPTEMBER MARINE EVENTS		
U.S. Coast Guard Sector Upper Mississippi MSIB 04-23	LNM:	35-23
OHIO RIVER - MARINE EVENTS		
U.S. Coast Guard Sector Ohio Valley notice of marine events and planned river closures for September.	LNM:	35-23
UPPER MISSISSIPPI RIVER - ILLIONIOS RIVER - CHANNEL CONDITIONS/SAFETY ADVISORY		
U.S. Coast Guard Sector Upper Mississippi River MSIB 05-23, extreme low water advisory.	LNM:	38-23
UPPER MISSISSIPPI RIVER/ILLINOIS WATERWAY - BARGE/RAIL COLLISION RISK		
Sector Upper Mississippi River MSIB 08-21.	LNM:	15-23

ST. CROIX RIVER

TENNESSEE RIVER

MILE 22.4 - L/D CLOSURE

SECTION VIII - LIGHT LIST CORRECTIONS An Asterisk *, indicates the column in which a correction has been made to new information

TENNESSEE RIVER/CUMBERLAND RIVER - SEPTEMBER/OCTOBER MARINE EVENTS

U.S. Coast Guard Marine Safety Detachment Nashville notice of marine events and planned river closures for September and October.

UPPER MISSISSIPPI RIVER - L/D Nr. 25 CLOSURES USACE St. Louis Navigation Bulletin 23-09, regarding temporary delays/closures at L/D Nr. 25

LNM: 33-23

Commander, Eighth Coast Guard District Hale Boggs Federal Building, Room 1230 500 Poydras Street, New Orleans, LA 70130-3310 Telephone (504) 671-2327 (Business Hours 7:00 a.m. - 3:30 p.m. Monday - Friday) (Nights, Weekends, Holidays) (855) 485-3727 RDML Barata LNM: 35-23



US Army Corps of Engineers®

HUNTINGTON DISTRICT

DATE: 06/28/2023

ATTN: CELRH-DE 502 8TH STREET HUNTINGTON WV 25701-2070 HTTP://WWW.LRH.USACE.ARMY.MIL/

POC: Kent C. Browning (304) 399-5239 NOTICE NUMBER: 201731-3 LOCAL NUMBER: 23-18 WATERWAY: KANAWHA RIVER OHIO RIVER

EFFECTIVE: 01/01/2023 07:00 thru 09/30/2023 15:30

REVISION TO NOTICE TO NAVIGATION 23-09

NOTICE TO NAVIGATION INTERESTS

TENTATIVE MAINTENANCE SCHEDULE FOR 2023

HUNTINGTON DISTRICT

Reference Notice to Navigation Interests 23-09, dated 2 March 2023. The schedule has been adjusted and is shown below. All other pertinent information remains the same.

PROJECT	<u>REPAIRS</u>	DATES	<u>REMARKS</u>
Meldahl L&D	Dewatering for Miter Gate Repairs	06 Mar - 15 Aug	Auxiliary Chamber Closure
Greenup L&D	Filling System Repairs	05 Jul - 15 Aug	Intermittent Primary Chamber Closure
Winfield L&D	Dam Gate Repairs	10 Jul - 29 Sep	No Closures

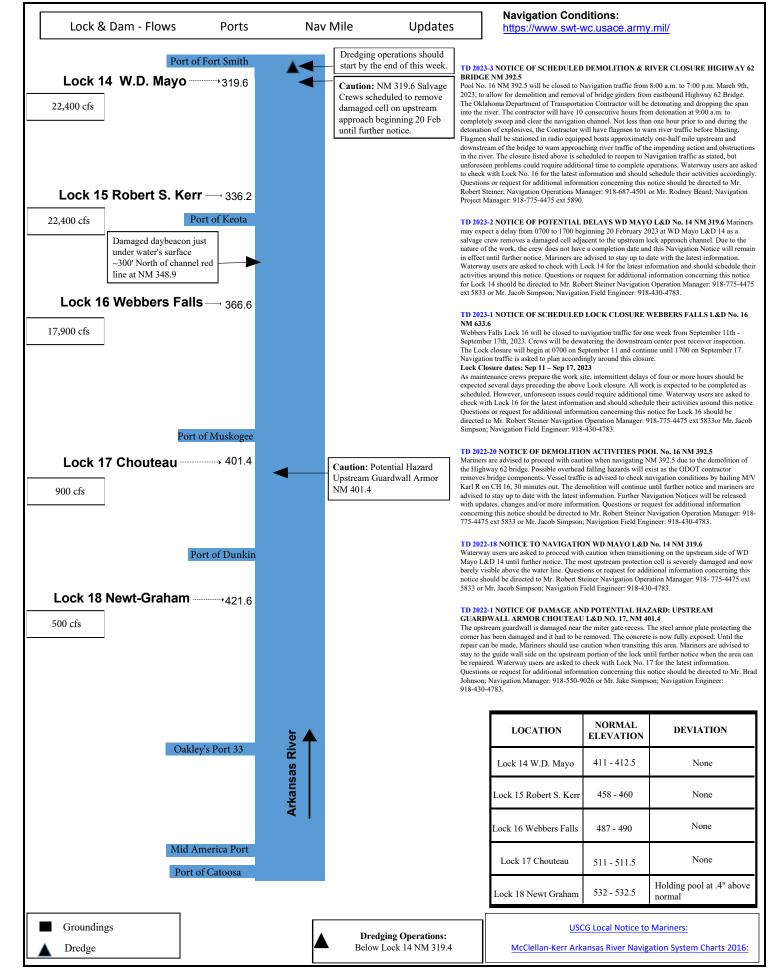
All interested parties should review the maintenance schedule for impact. Additional notices furnishing specific information and operating requirements for repairs resulting in major delays will be published prior to commencing the work items listed.

//signed//

KENT C. BROWNING Chief, Technical Support Branch



Tulsa District





MSIB Number: 04-23 Date: August 25, 2023 Contact: LCDR Richard Cherkauer Phone: (314) 269-2560 E-mail: Richard.G.Cherkauer@uscg.mil

This bulletin is used purely for informational purposes to assist the maritime community within the Sector Upper Mississippi River (SUMR) Area of Responsibility. Its purpose is to advise relevant parties of emerging information and situations that may impact our Marine Transportation System as well as facilitate cooperation among the involved parties regarding actions that we may be taking and/or that you may need to employ in the interest of safety/security.

September 2023 Notice of Marine Events and Planned River Closures

The Coast Guard received applications for the following events occurring during the month of September 2023. Each closure will also be broadcast via VHF Channel 16. These events are listed below:

		Lake of the Ozarks		
Date	Event	Event Duration	Location (mile marker)	Waterway Closure (Yes/No)
02 Sep	Celebrations Cruise Fireworks	8:45PM - 10:15PM	LOTO MM 0.5-1	Yes
03 Sep	Tan Tar A Resort Fireworks	8:45PM - 9:45PM	LOTO MM 25.8-26.2	Yes
03 Sep	Lodge of the Four Seasons Fireworks	8PM - 10:30PM	LOTO MM 13.8-14.2	Yes
03 Sep	Red Oaks Fireworks	9PM-10:30PM	LOTO Standing Rock Cove	No
	Uppe	Mississippi River and Tri	butaries	
Every Sun, Sat, Wed	Lake Davenport Sailing	9AM - 7:30PM	493.2 to 482.9	No
16 Sep	The Firecracker Race	9AM - 5PM	01 ILR-203 UMR	No
16 Sep	Major League Fishing/BFL	6AM – 4PM	Pools 9 and 10 (615.0- 679.2)	No
16 Sep	The Wilderness Inquiry Great River Race	8AM-4PM	843-852	No
		Missouri River	-	
15-16 Sep	18 th Annual Missouri River Outdoor Expo	9AM - 12PM	755	No
16 Sep	Gritty Growler	12PM - 3PM	106-80	No
23-27 Sep	Paddle MO Capitol to Capitol	9AM - 5PM	139-27	No

To receive the latest information, monitor marine VHF channels 14 and 16, the SUMR Port Directory at https://homeport.uscg.mil/port-directory/upper-mississippi-river-(st-louis). Questions may be directed to the Western Rivers Command Center at (314) 269-2332 or (314) 269-2463 - these numbers are continuously monitored. Or contact the Waterways Management staff at SUMRwaterways@uscg.mil.

Sincerely,

R. G. Cherkauer Chief, Waterways Management Division U.S. Coast Guard By Direction

DE LA KIVIEI



September 2023 Marine Event Notification & Planned River Closures

Date	Event	Time <u>River/ Mile Marker</u>		<u>Waterway</u> <u>Closure</u> (Yes/No)	
01SEP	CINCINNATI REDS FRIDAY NIGHT FIREWORK DISPLAY	2100	OHR 470.1-470.4	YES	
03-04SEP	RIVERFEST- NO WAKE	NOON 03SEP-0300 04SEP	OHR 464.0-473.0	NO	
03SEP	RIVERFEST FIREWORKS	1900- 2200	OHR 469.2-470.5	YES	
08EP	CINCINNATI REDS FRIDAY NIGHT FIREWORK DISPLAY	2100	OHR 470.1-470.4	YES	
22SEP	CINCINNATI REDS FRIDAY NIGHT FIREWORK DISPLAY	2100	OHR 470.1-470.4	YES	
24SEP	CABAN ON THE RIVER FIREWORKS DISPLAY	2000-2030	OHR 483.8	NO	
27SEP	J.M. STUART DEMOLITION 0715-1300 OHR 404-40		OHR 404-406	YES	

For any questions or concerns regarding marine events or scheduled river closures please call Marine Safety Detachment Cincinnati at (513) 921-9033 or email the Waterways Management Staff at <u>msdcincinnati@uscg.mil</u>.

Page 1 of 1

U.S. Coast Guard Sector Upper Mississippi River 1222 Spruce Street Ste. 7.103 St. Louis, MO 63103

MSIB Number: 05-23 Date: September 13, 2023 Contact: LCDR Richard Cherkauer Phone: (314) 269-2560 E-mail: Richard.G.Cherkauer@uscg.mil

This bulletin is used purely for informational purposes to assist the maritime community within the Sector Upper Mississippi River Area of Responsibility. Its purpose is to advise relevant parties of emerging information and situations that may impact our Marine Transportation System as well as facilitate cooperation among the involved parties regarding actions that we may be taking and/or that you may need to employ in the interest of safety/security.

Marine Safety Information Bulletin

Extreme Low Water Advisory for Sector Upper Mississippi River

The Captain of the Port Upper Mississippi River has issued a Safety Advisory for all waters of the Upper Mississippi River (UMR) from Mile Marker (MM) 185.4 TO MM 109.9 and the Illinois River (ILR) from MM 0.0 to MM 187 as a result of extreme low water conditions. This safety advisory is needed to protect vessels and mariners from hazards associated with low water, including possible shoaling and decreased channel widths. This safety advisory is effective immediately with the following provisions as listed in the Waterways Action Plan (WAP) Upper Mississippi River and Illinois River Annexes.

During periods of low water as listed in the low water watch phase of the WAP (*please refer to either the UMR* WAP or the ILR Annex for Low Watch and Low Action Water Levels for each zone) it is advised to take the following precautions:

- Advise deep draft vessels to depart any areas of low water with a reminder to transit at a slow speed near fleeting areas to minimize impact.
- Place heavy barges in the middle of a tow and be aware of shifting channels.

During periods of low water as listed in the low water action phase of the WAP it is advised to take the following precautions:

- Be aware of shifting channels, emergency dredging may be required at some locations.
- Consider restrictions on single skin barge movement.
- Be mindful of both barge and tender drafts to ensure a safe transit.

During periods of extreme low water as listed in the WAP it is advised to take the following precautions:

- Be prepared for severe restriction of navigation if conditions warrant.
- Fleeting may continue if conditions warrant.

Proactive risk mitigation strategies should be utilized to safely navigate in low water conditions. Operators should closely monitor river gauge readings while transiting pools and river systems. Owners, operators and port captains preparing barges must be mindful of the drafts, particularly anticipated under keel clearance, to ensure a safe transit.

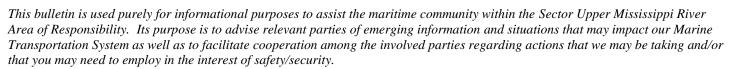
To receive the latest information, monitor marine VHF channels 14 and 16, the Upper Mississippi River Port Directory at <u>https://homeport.uscg.mil/port-directory/upper-mississippi-river-(st-louis)</u>. Hazardous conditions and marine casualty notifications should be made to the Western Rivers Command Center at (314) 269-2332 or (314) 269-2463.

Questions may be directed to the Western Rivers Command Center at (314) 269-2332 or (314) 269-2463 – these numbers are continuously monitored. Or contact the Waterways Management staff at <u>SUMRwaterways@uscg.mil</u>.

R. G. Cherkauer Lieutenant Commander U. S. Coast Guard Chief, Waterways Management Division

U.S. COAST GUARD Sector Upper Mississippi River

November 22, 2021 Marine Safety Information Bulletin # 08-21



Barge/Rail Collision Risk

This bulletin is in effect from November 22, 2021 until cancelled by the Captain of the Port.

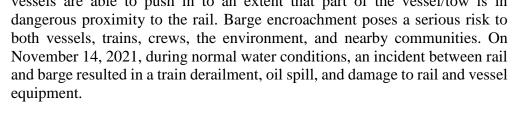
Sector Upper Mississippi River (UMR) received multiple reports of barges encroaching on railroad right of ways (tracks, rail beds) in 2019. This was further documented in Sector UMR MSIB 01-20 and the Waterway Action Plan (WAP). Approximately 45 known areas on the UMR and Illinois River pose a risk for barge/rail collisions due to the close proximity between the rail right of ways and the river bank. Where rails are located near the river's edge, vessels are able to push in to an extent that part of the vessel/tow is in

This risk can be mitigated by vessel operators being vigilant when selecting where they push vessels into the river bank during all water conditions. The approximately 45 known areas of concern (see attached consolidated graphic)

are marked with caution areas on both printed and electronic versions of the Inland River Electronic Navigation Charts (IENC). These caution areas are accompanied by a warning noting the risk of collision between trains and vessels, and/or rail bed embankment erosion due to the close proximity between the railroad tracks and the waterway.

Sector UMR urges all vessel operators to review the IENC and the WAP for their intended operating areas to identify river bank locations to avoid pushing in at, as well as other potential hazards, as part of their voyage planning procedures prior to operation.

Operators are reminded that Title 33 Code of Federal Regulations (CFR) § 207.300(m)(2)(ii) directly prohibits the mooring of craft directly to railroad tracks or the riverbank in vicinity of railroad tracks. Violation of this regulation can result in enforcement action being taken against the operator's Merchant Mariner Credential as well as a civil penalty against the operating company.







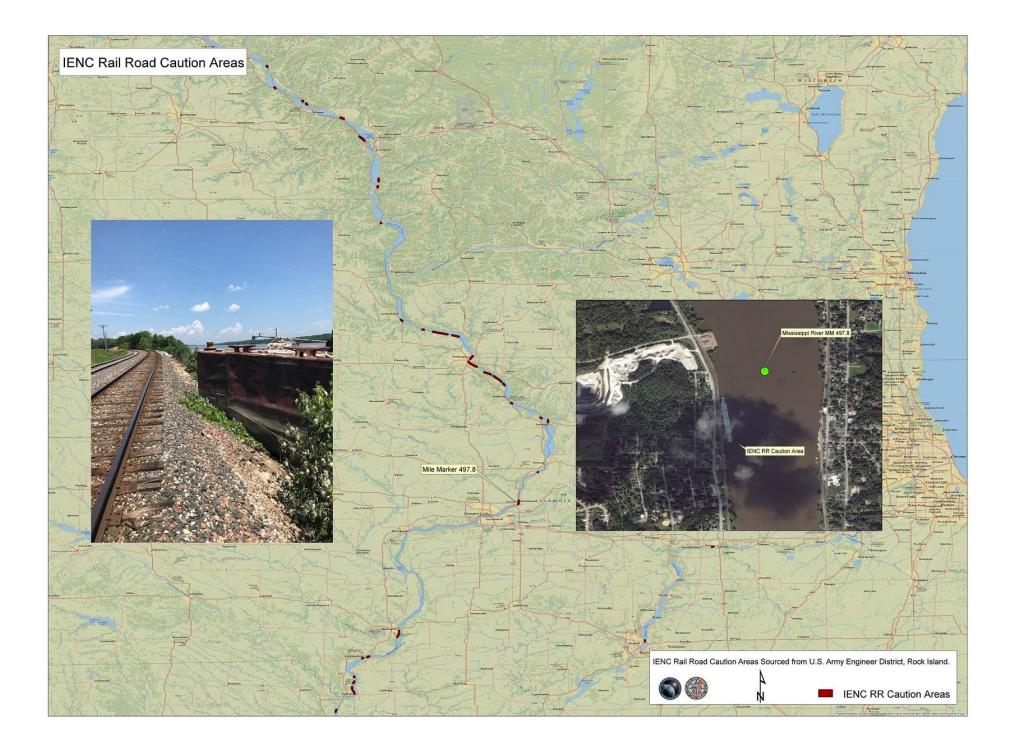


To receive the latest information, mariners should monitor marine VHF channels 14 and 16, and the Sector UMR Port Directory at <u>https://homeport.uscg.mil/port-directory/upper-mississippi-river-(st-louis)</u> for this and other MSIBs and port advisories. Hazardous conditions and marine casualties should immediately be reported to the Western Rivers Command Center via VHF channel 16 or by phone at (314) 269-2332 or (314) 269-2463 – these numbers are continuously monitored 24 hours a day. Questions about this MSIB may be directed to the Waterways Management staff at <u>sumrwaterways@uscg.mil</u>.

Sincerely,

IC

R.M. SCOTT Captain of the Port U.S. Coast Guard





September/October 2023 Marine Event Notification & Planned River Closures

<u>Date</u>	Event	Time	<u>River/ Mile Marker</u>	<u>Waterway</u> <u>Closure</u> <u>(Yes/No)</u>
09 Sept	Riverfest Cardboard Boat Races	1300-1430	Cumberland/125-126	Yes
16 Sept	Paddle for Pancreatic Cancer (PanCAN 5K)	1000-1200	Tennessee/453-455	No
17 Sept	Bridges to Bluffs	0900-1300	Tennessee River/648.7- 642	No
24 Sept	Ironman Chattanooga	0400-1100	Tennessee/467-464	Yes
30 Sept	Commonwealth Cup Regatta	0800-1600	Tennessee/23-35	No
1 Oct	15 th Annual Dragon Boat Festival	0800-1700	Cumberland/189.7- 192.1	Yes
6 Oct	Music City Head	0700-2000	Cumberland/189.5-196	Yes
14 Oct	Shoals Scholar Dollars Dragon Boat Festival	0700-1600	Tennessee/256-255	Yes
28 Oct	Chattajack	0700-1700	Tennessee/462.7-465.5	Yes

For any questions or concerns regarding marine events or scheduled river closures please call Marine Safety Detachment Nashville at (615) 736-5421 or email the staff at <u>msdnashville@uscg.mil</u>.

NOTICE TO NAVIGATION INTERESTS



US Army Corps of Engineers®

ST. LOUIS DISTRICT

ATTN: CEMVS-DE 1222 SPRUCE STREET ST. LOUIS MO 63103-2833 HTTP://WWW.MVS.USACE.ARMY.MIL/

DATE: 08/10/2023

POC: Danny Lunsford 573-242-3524 NOTICE NUMBER: 203408 LOCAL NUMBER: 23-09 WATERWAY: UPPER MISSISSIPPI

EFFECTIVE: 08/25/2023 06:00 thru 12/29/2023 18:00

<u>SCHEDULED LOCK CLOSURES - NESP PHASE 1</u> <u>Lock and Dam 25</u> <u>Upper Mississippi River mile 241.4</u>

- As part of NESP Phase 1, Lock 25 will have 18 intermittent closures for installation of floating mooring bit and placement of concrete in the miter gate recess. Closures of up to 12 hours at time, are scheduled from 25 August 2023 through 29 December 2023.
- 2. The scheduled closures are subject to change due to weather and or site conditions. All changes will be scheduled through RIAC on a weekly basis.
- 3. Each closure is scheduled from 0600 to 1800 hours on the following days:
 - 1. August 25 and 31
 - 2. September 7, 13, 19, and 25
 - 3. October 23, and 27
 - 4. November 2, 8, 14, 20, 30
 - 5. December 6, 12, 18, 22, and 29

4. All navigation interest should be alert for, and abide by, any special instructions that may be issued by the Lockmaster.

FOR THE DISTRICT ENGINEER:

//signed//

Andrew C. Schimpf, P.E, Rivers Project Manager