

# U.S. Department of Homeland Security

# **United States Coast Guard**

# LOCAL NOTICE TO MARINERS

**District: 11** Week: 20/24

CORRESPONDENCE TO:
COMMANDER
DISTRICT ELEVEN (DPW)
COAST GUARD ISLAND BUILDING 50-2
ALAMEDA, CA 94501-5100

REFERENCES: COMDTPUB P16502.6, Light List Volume VI, 2017 Edition, U.S. Chart No.1 12th Edition, and Coast Pilot Volume 7 49th Edition. These publications, along with corrections, are available at: https://nauticalcharts.noaa.gov/

BROADCAST NOTICE TO MARINERS - Information concerning aids to navigation and waterway management promulgated through BNM HB-0007-24, SF-0075-24, LA-0090-24, and SD-0034-24 have been incorporated in this notice, or will continue if still significant.

#### **SECTION I - SPECIAL NOTICES**

This section contains information of special concern to the Mariner.

#### SUBMITTING INFORMATION FOR PUBLICATION IN THE LOCAL NOTICE TO MARINERS

A complete set of guidelines with examples and contact information can be found at http://www.pacificarea.uscg.mil/Our-Organization/District-11/Prevention-Division/LnmRequest/ or call Waterways Management Branch at 510-437-2929 or e-mail D11-SMB-D11-LNM@uscg.mil. Please provide all Local Notice to Mariners submissions 14 days prior to the start of operations

LNM: 17/21

#### BRIDGE INFORMATION- PROJECTS, DISCREPANCIES, CORRECTIONS & REGULATORY

For all bridge related issues, including lighting, operation, obstructions, construction, demolition, etc. contact the Eleventh Coast Guard District Bridge Administrator 24 hour cell phone at 510-219-4366. Flotsam may accumulate on and near bridge piers and abutments. Mariners should approach all bridges with caution. A vessel delay at a drawbridge may be reported to the District Bridge Administrator by telephone, or by using the Delay\_Report\_11-2017.pdf included in the Enclosures section of this Local Notice to Mariners.

# BRIDGE INFORMATION-COMMUNICATIONS PROTOCOL-BENICIA/MARTINEZ UPRR BRIDGE- CARQUINEZ STRAIT

All mariners requiring a bridge lift at the Benicia-Martinez Union Pacific Railroad Bridge, mile 7.0, over the Carquinez Strait, California, should follow the protocol in the document entitled "Coordination of Communications for Union Pacific Railroad Lift Operations." Mariners can download a copy of the document by selecting the link BENICIA-MARTINEZ RR BRIDGE under the QUICK LINKS section at https://www.pacificarea.uscq.mil/vtssf.

## CAUTION TO BE USED IN RELIANCE UPON AIDS TO NAVIGATION

The aids to navigation depicted on charts comprise a system of fixed and floating aids to navigation with varying degrees of reliability. Prudent mariners will not rely solely on any single aid to navigation, particularly a floating aid to navigation. With respect to buoys, the buoy symbol is used to indicate the approximate position of the buoy body and the sinker which secures the buoy to the seabed. The approximate position is used because of the practical limitations in positioning and maintaining buoys and their sinkers in precise geographical locations. These limitations include, but are not limited to, inherent imprecision in position fixing methods, prevailing atmospheric and sea conditions, slope of and the material making up the seabed, the fact that buoys are moored to sinkers by varying length of chain, and the fact that the buoy body and/or sinker positions are not under continuous surveillance, but are normally checked only during periodic maintenance visits which often occur more than a year apart. Due to the forces of nature, the position of the buoy body can be expected to shift inside and outside the charted symbol. The mariner is also cautioned that buoys may be extinguished or sound signals may not function as the result of natural causes, collisions, or other accidents. For the foregoing reasons, a prudent mariner must not rely completely upon the position or operation of floating aids to navigation, but will also utilize bearings from fixed objects and aids to navigation on shore. Furthermore, a vessel attempting to pass close aboard always risks collision with a yawing buoy or with the obstruction that the buoy marks.

#### **NAVIGATION CENTER WEBSITE TRANSITION**

The U.S. Coast Guard Navigation Center is going to transition the Navigation Center website to a new, enhanced version in the first quarter of 2022. As part of this transition, URLs will be updated across the site including URLs linked to PDFs. Therefore, once the transition is complete, legacy site URLS will no longer function, including bookmarked URLs and URLs used in automatic downloading of data and/or products. Outdated URLs will automatically redirect to the home page of the site, and from there you will be able to easily navigate to your preferred page.

Below are a few of the "old"/new URL pairs listed for your convenience. Please note that the new URLs will not be active until we launch the new

website. Of course, once it is launched, the new URLs will be available for re-bookmarking. As a reminder, these are top level URLs that may contain additional links that you use.

This notice will be updated when the final launch date is determined and another notice will be issued to notify you when the site goes live. Questions/concerns may be directed to the NAVCENWebTEAM@uscg.mil.

Local Notices to Mariners (LNMs)

Current URLs: https://www.navcen.uscg.gov/?pageName=InmMain

Replacement: https://www.navcen.uscq.gov/local-notices-to-mariners-by-cq-district

**Light Lists Annual Publication** 

Current URLs: https://navcen.uscg.gov/?pageName=lightLists

Replacement: https://www.navcen.uscq.gov/light-list-annual-publication

Light List - Weekly

Current URLs: https://navcen.uscg.gov/?pageName=lightListWeeklyUpdates

Replacement: https://www.navcen.uscg.gov/weekly-light-lists

Light List - Corrections

Current URLs: https://navcen.uscg.gov/?pageName=lightListCorrections Replacement: https://www.navcen.uscg.gov/light-list-summary-of-corrections

LNM: 06/22

#### SAFETY NOTICE - NAVIGATIONAL RANGE AND SECTOR LIGHTS ON ELECTRONIC CHARTS

"The U.S. Coast Guard has become aware that the Range and Sector Light Characteristic labels are not displayed on Electronic Navigational Charts (ENCs) when used in an Electronic Chart Display and Information System (ECDIS) due to limitations of the S-52 ECDIS display specification. Mariners may query the ENC data directly within ECDIS or refer to the Light List for complete information on Range and Sector Light Characteristics."

LNM: 39/22

#### SOUTHERN CALIFORNIA - CHANNEL ISLANDS - AREA TO BE AVOIDED (ATBA) ENLARGED

In November of 2022, the International Maritime Organization (IMO) issued an adopted amendment, which goes into effect June 1, 2023. The amendment describes changes to the existing Area To Be Avoided (ATBA) around the Channel Islands, CA. As a result of these changes, the Area To Be Avoided (ATBA) has been significantly increased in size. Please be advised that, per an agreement with the USCG Headquarters, NOAA cartographers used more accurate points expressed in degrees, minutes, seconds, and hundredths of seconds, rather than the derived IMO positions published in the IMO circular, which are slightly degraded in terms of accuracy. For details, please see Enclosure included in this Local Notice to Mariners.

Charts: 18020 18022 18700 18720 18724 18725 18728 18729 18740 LNM: 21/23

#### SOUTHERN CALIFORNIA-SAN DIEGO BAY-MINIMIZE WAKE

The Navy Port Operations Manager requests that vessels slow to 7 kts when a vessel is moored in restricted area (33 CFR 334.865) located on the northeast side of North Island at 32-42-57N 117-11-22W, between San Diego Channel Lighted Buoy 20 (LLNR 1710) and San Diego Channel Lighted Buoy 22 (LLNR 1830). For more details or comments contact LT Rodriguez at 619-545-3232, Rigoberto.rodriguez3@navy.mil.

Chart 18773 LNM: 10/22

#### SUBMITTING INFORMATION FOR PUBLICATION IN THE LOCAL NOTICE TO MARINERS

Coast Guard District Eleven Waterways upgrade to E-Mail capabilities. All future requests for article submission in the District Eleven Local Notice to Mariners are requested to be E-Mailed to D11-SMB-SMB-D11-LNM@uscg.mil at least two weeks prior to the operation. For more details or comments please contact District Eleven Waterways Management Branch at 510-437-2929 or e-mail D11-SMB-D11-LNM@uscg.mil. Coast Guard District Eleven requests all Local Notice to Mariners submissions be E-Mailed to our office at least 14 days prior to the start of operations for timely submittal and publication.

LNM: 17/21

#### **SECTION II - DISCREPANCIES**

This section lists all reported and corrected discrepancies related to Aids to Navigation in this edition. A discrepancy is a change in the status of an aid to navigation that differs from what is published or charted.

#### **DISCREPANCIES (FEDERAL AIDS)**

LLNR	Aid Name	Status	Chart No. BNM Ref.	LNM St	LNM End
181	NOAA Environmental Lighted Buoy	LT EXT	18720 LA-0045-24	09/24	
	46025				

Morn Bay West breakwater Light							
16042   18600   5-0081-23   18600   5-0081-23   18600   5-0081-23   18600   5-0081-23   18600   5-0081-23   18600   5-0081-24   18600   18600   5-0081-23   18600   5-0081-23   18600   5-0081-24   18600   18600   5-0081-24   18600   18600   5-0017-24   18600	240	0	Morro Bay West Breakwater Light	SS INOP	18703	LA-0018-24	04/24
Pillar Point Harbor Approach Lighted Buoy P   Ser-0081-23   Bisson Ser-0091-24   Bisson Ser	297	7	,	MISSING	18680	SF-0180-23	49/23
860         San Francisco Approach Lighted Winstel Buoy SF Mile Rocks Light         RAC INOP         18649         SF-0090-22           448         Dart Tsunami Warning Lighted Buoy Station 46411         LT EXT         18610         SF-0097-24           490         Humbold Bay Entrance Lighted Whistle Humbold Bay Entrance Lighted Whistle Buoy HB         REDUCED INT         18620         HB-0013-22           1619         San Diego North Island Shallow Water Habitat Light D         STRUCT DEST         18773         SD-00028-24           2010         San Diego Roy Channel Lighted Buoy 32         LT EXT         18773         SD-0028-24           2295         Oceanside Breakwater Light 1         LT EXT         18757         SD-0028-24           2631         Ship Rock Light         LT EXT         18757         LA-0095-21           2641         Istmus Cove Harbor Reefs Light         STRUCT DMGD         1875         LA-0095-21           2810         Anaheim Bay Channel Buoy 7         OFF STA         1874         LA-0020-23           3330         Redondo Beach West Jetty Light 3         STRUCT DMGD         18764         LA-0021-23           385         Morro Bay West Breakwater Light         STRUCT DEST         1874         LA-0021-23           38640         Channel Islands Harbor South Jetty         LT EXT <td>330</td> <td>0</td> <td></td> <td>TMK MISSING</td> <td>18680</td> <td>SF-0081-23</td> <td>17/23</td>	330	0		TMK MISSING	18680	SF-0081-23	17/23
Mile Rocks Light	360	0	San Francisco Approach Lighted	RAC INOP	18649	SF-0040-22	17/22
Station 46411	365	5	,	LT EXT	18649	SF-0099-22	44/22
Humboldt Bay Entrance Lighted Whistle Broy HB	448	8	5 5 ,	MISSING	18010	SF-0017-24	06/24
1515   Sun Diego North Island Shallow Water Habitat Light D   San Diego North Island Shallow Water Habitat Light D   San Diego Ray Channel Lighted Buoy 32   LT EXT   18773   SD-0016-24   San Diego Ray Channel Lighted Buoy 32   LT EXT   18773   SD-0028-24   SD-002	490	0	Humboldt Bay Entrance Lighted Whistle	REDUCED INT	18620	HB-0013-23	46/23
Habitat Light D   San Diego Bay Channel Lighted Buoy 32	153	35		STRUCT DEST	18773	SD-0038-23	26/23
2295         Oceanside Breakwater Light 1         LT EXT/STRUCT DMGD         18758         SD-0025-24           2635         Ship Rock Light         LT EXT         18757         LA-0095-21           2641         Isthmus Cove Harbor Reefs Light         STRUCT DMGD         18757         LA-0018-21           2670         Santa Catalina Island West End Light         LT EXT         18759         LA-0013-19           2810         Anaheim Bay Channel Buoy 7         OFF STA         18749         LA-0062-22           3330         Redondo Beach West Jetty Light 3         STRUCT DEST         18744         LA-0021-23           3440         Channel Islands Harbor South Jetty Light 2         LT EXT         18725         LA-0088-24           Light 2         Southeast Reef Southern End Lighted Gong Buoy 15         STNOP         18703         LA-0018-24           4125         Southeast Reef Southern End Lighted Gong Buoy 1         SS INOP         18680         SF-0008-23           4610         Dakland Outer Harbor Entrance Lighted Gong Buoy 1         SINOP/STRUCT DMGD         18680         SF-0070-23           4625         Dakland Outer Harbor Range B Front Light         Light         18650         SF-0070-23           4680         Oakland Inner Harbor Light 13         MISSING/TRLB         18650         <	161	19	•	STRUCT DEST	18773	SD-0016-24	05/24
Ship Rock Light	201	10	San Diego Bay Channel Lighted Buoy 32	LT EXT	18773	SD-0028-24	17/24
2641	229	95	Oceanside Breakwater Light 1	LT EXT/STRUCT DMGD	18758	SD-0025-24	09/24
2670         Santa Catalina Island West End Light         LT EXT         18757         LA-0113-19           2810         Anaheim Bay Channel Buoy 7         OFF STA         18749         LA-0062-22           3330         Redondo Beach West Jetty Light 3         STRUCT DEST         18744         LA-0021-23           3640         Channel Islands Harbor South Jetty Light 2         LT EXT         18725         LA-0018-24           3835         Morro Bay West Breakwater Light         SS INOP         18680         SF-0004-24           4125         Southeast Reef Southern End Lighted Gong Buoy 1         SS INOP         18680         SF-0082-23           4125         Pillar Point Harbor Entrance Lighted Gong Buoy 1         SS INOP/STRUCT DMGD         18680         SF-0082-23           4610         Oakland Outer Harbor Range B Front Light         LT EXT         18649         SF-0092-23           4625         Oakland Outer Harbor Range A Rear Light         STRUCT DEST/TRLB         18650         SF-0070-23           4680         Oakland Inner Harbor Light 10         MISSING/TRLB         18650         SF-0067-23           4684         Oakland Inner Harbor Turn Basin Light         STRUCT DEST/TRUB         18650         SF-0052-21           4740         San Leandro Bay Airport Channel         STRUCT DEST/TRUB	263	35	Ship Rock Light	LT EXT	18757	LA-0095-21	26/21
2810         Anaheim Bay Channel Buoy 7         OFF STA         18749         LA-0062-22           3330         Redondo Beach West Jetty Light 3         STRUCT DEST         18744         LA-0021-23           3640         Channel Islands Harbor South Jetty Light 2         TEXT         18725         LA-0088-24           Light 2         Morro Bay West Breakwater Light         SS INOP         18703         LA-0018-24           4125         Southeast Reef Southern End Lighted Gong Buoy 15         SI NOP         18680         SF-0004-24           4125         Pillar Point Harbor Entrance Lighted Gong Buoy 1         SS INOP/STRUCT DMGD         18680         SF-0082-23           4610         Oakland Outer Harbor Range B Front Light         DAYMK MISSING         18650         SF-0070-23           4625         Oakland Outer Harbor Light 13         MISSING/TRLB         18650         SF-0070-23           4655         Oakland Unter Harbor Light 10         MISSING/TRLB         18650         SF-0067-23           4680         Oakland Inner Harbor Turn Basin Light         STRUCT DEST/TRLB         18650         SF-0052-21           4740         San Leandro Bay Airport Channel         STRUCT DEST/TRUB         18650         SF-0052-24           4745         Alameda Naval Air Station Channel Light 1         LT EXT	264	41	Isthmus Cove Harbor Reefs Light	STRUCT DMGD	18757	LA-0018-21	05/21
3330         Redondo Beach West Jetty Light 3         STRUCT DEST         1874         LA-0021-23           3640         Channel Islands Harbor South Jetty Light 2         LT EXT         18725         LA-0088-24           3835         Morro Bay West Breakwater Light         SS INOP         18703         LA-0018-24           4125         Southeast Reef Southern End Lighted Gong Buoy 15         SS INOP         18680         SF-0004-24           4130         Pillar Point Harbor Entrance Lighted Gong Buoy 1         SS INOP/STRUCT DMGD         18680         SF-0082-23           4245         Mile Rocks Light         LT EXT         18649         SF-0099-22           4610         Oakland Outer Harbor Range B Front Light         DAYMK MISSING         18650         SF-0099-22           4625         Oakland Outer Harbor Light 13         MISSING/TRLB         18650         SF-0032-24           4655         Oakland Inner Harbor Light 10         MISSING/TRLB         18650         SF-0067-23           4680         Oakland Inner Harbor Turn Basin Light         STRUCT DEST/TRLB         18650         SF-007-21           4684         Oakland Say Airport Channel         STRUCT DEST/TRLB         18650         SF-007-22           4745         Alameda Naval Air Station Channel         MISSING/TRLB         18650	267	70	Santa Catalina Island West End Light	LT EXT	18757	LA-0113-19	34/19
3640         Channel Islands Harbor South Jetty Light 2         LT EXT         18725         LA-0088-24           3835         Morro Bay West Breakwater Light         SS INOP         18703         LA-0018-24           4125         Southeast Reef Southern End Lighted Gong Buoy 15         SS INOP         18680         SF-0004-24           4130         Pillar Point Harbor Entrance Lighted Gong Buoy 1         SS INOP/STRUCT DMGD         18680         SF-0082-23           4245         Mile Rocks Light         LT EXT         1869         SF-009-22           4610         Oakland Outer Harbor Range B Front Light         DAYMK MISSING         18650         SF-0070-23           4625         Oakland Outer Harbor Light 13         MISSING/TRLB         18650         SF-0067-23           4680         Oakland Inner Harbor Light 13         MISSING/TRLB         18650         SF-0067-23           4684         Oakland Inner Harbor Turn Basin Light         STRUCT DMGD/TRLB         18650         SF-0097-21           4740         San Leandro Bay Alirport Channel         STRUCT DEST/TRUB         18650         SF-0097-22           4830         San Leandro Maria Channel Light 1         LT EXT/SS INOP         SF-0012-23           5252         Redwood Creek Light 11         STRUCT DEST/TRLB         SF-004-24 <t< td=""><td>283</td><td>10</td><td>Anaheim Bay Channel Buoy 7</td><td>OFF STA</td><td>18749</td><td>LA-0062-22</td><td>30/22</td></t<>	283	10	Anaheim Bay Channel Buoy 7	OFF STA	18749	LA-0062-22	30/22
Light 2   Southeast Reef Southern End   SS INOP   18703   LA-0018-24	333	30	Redondo Beach West Jetty Light 3	STRUCT DEST	18744	LA-0021-23	09/23
3835         Morro Bay West Breakwater Light         SS INOP         18703         LA-0018-24           4125         Southeast Reef Southern End Lighted Gong Buoy 1S         SS INOP         18680         SF-0004-24           4130         Pillar Point Harbor Entrance Lighted Gong Buoy 1         SS INOP/STRUCT DMGD         18680         SF-0082-23           4245         Mile Rocks Light         LT EXT         18649         SF-0099-22           4610         Oakland Outer Harbor Range B Front Light         DAYMK MISSING         18650         SF-0070-23           4625         Oakland Outer Harbor Range A Rear Light         STRUCT DEST/TRLB         18650         SF-0032-24           4650         Oakland Inner Harbor Light 13         MISSING/TRLB         18650         SF-0032-24           4680         Oakland Inner Harbor Light 10         MISSING/TRLB         18650         SF-0092-21           4684         Oakland Inner Harbor Turn Basin Light         STRUCT DEST/TRUB         18650         SF-0092-21           4740         San Leandro Bay Airport Channel         MISSING         18650         SF-0052-24           4745         Alameda Naval Air Station Channel         MISSING         18650         SF-0012-23           4830         Sar Leandro Bay Airport Channel Light 1         LT EXT         18650 <td>36</td> <td>40</td> <td>•</td> <td>LT EXT</td> <td>18725</td> <td>LA-0088-24</td> <td>20/24</td>	36	40	•	LT EXT	18725	LA-0088-24	20/24
Lighted Gong Buoy 1S	383	35	•	SS INOP	18703	LA-0018-24	04/24
Piliar Point Harbor Entrance Lighted Gong Buoy 1	41	.25		SS INOP	18680	SF-0004-24	20/24
4245         Mile Rock's Light         LT EXT         18649         SF-0099-22           4610         Oakland Outer Harbor Range B Front Light         DAYMK MISSING         18650         SF-0070-23           4625         Oakland Outer Harbor Range A Rear Light         STRUCT DEST/TRLB         18650         SF-0032-24           4655         Oakland Outer Harbor Light 10         MISSING/TRLB         18650         SF-0067-23           4680         Oakland Inner Harbor Turn Basin Light         STRUCT DMGD/TRLB         18650         SF-0097-21           4684         Oakland Inner Harbor Turn Basin Light         STRUCT DEST/TRUB         18650         SF-0097-21           4740         San Leandro Bay Airport Channel Daybeacon 6         MISSING         18650         SF-0033-22           4745         Alameda Naval Air Station Channel Eight 1         LT EXT/SS INOP         SF-0012-23           5225         Redwood Creek Light 11         STRUCT DEST/TRLB         SF-0012-23           5225         Redwood Creek Light 2         LT EXT         18650         SF-0014-23           5430         Berkeley Marina Channel Light 2         LT EXT         18650         SF-0040-24           5725         Richmond Harbor Channel Light 4         MISSING/TRLB         18653         SF-0040-24           5725<	413	30	Pillar Point Harbor Entrance Lighted	SS INOP/STRUCT DMGD	18680	SF-0082-23	17/23
Light         Oakland Outer Harbor Range A Rear Light         STRUCT DEST/TRLB         18650         SF-0032-24           4655         Oakland Outer Harbor Light 13         MISSING/TRLB         18650         SF-0067-23           4680         Oakland Inner Harbor Light 10         MISSING/TRLB         18650         SF-0052-21           4684         Oakland Inner Harbor Turn Basin Light         STRUCT DMGD/TRLB         18650         SF-0097-21           4740         San Leandro Bay Airport Channel         STRUCT DEST/TRUB         18650         SF-0033-22           4745         Alameda Naval Air Station Channel         MISSING         18650         SF-0052-24           4830         San Leandro Marina Channel Light 1         LT EXT/SS INOP         SF-0012-23           5225         Redwood Creek Light 11         STRUCT DEST/TRLB         SF-0148-23           5430         Berkeley Marina Channel Light 2         LT EXT         18650         SF-0066-22           5685         Richmond Harbor Channel Light 4         MISSING/TRLB         18653         SF-0040-24           5725         Richmond Harbor Channel Light 9         MISSING/TRLB         18653         SF-0198-22           5845         San Rafael Creek Light 3         STRUCT DEST         18653         SF-019-22           6095	424	45		LT EXT	18649	SF-0099-22	44/22
4625         Oakland Outer Harbor Range A Rear Light         STRUCT DEST/TRLB         18650         SF-0032-24 Light           4655         Oakland Outer Harbor Light 13         MISSING/TRLB         18650         SF-0067-23           4680         Oakland Inner Harbor Light 10         MISSING/TRLB         18650         SF-0052-21           4684         Oakland Inner Harbor Turn Basin Light         STRUCT DMGD/TRLB         18650         SF-0097-21           4740         San Leandro Bay Airport Channel         STRUCT DEST/TRUB         18650         SF-0033-22           Daybeacon 6         Alameda Naval Air Station Channel         MISSING         18650         SF-003-22           4745         Alameda Naval Air Station Channel         MISSING         18650         SF-0052-24           4830         San Leandro Marina Channel Light 1         LT EXT/SS INOP         SF-0012-23           5225         Redwood Creek Light 11         STRUCT DEST/TRLB         SF-0012-23           5430         Berkeley Marina Channel Light 2         LT EXT         18650         SF-008-22           5685         Richmond Harbor Channel Light 4         MISSING/TRLB         18653         SF-0098-22           5845         San Rafael Creek Light 3         STRUCT DEST         18653         SF-0152-20           6095	463	10	5	DAYMK MISSING	18650	SF-0070-23	14/23
4655         Oakland Outer Harbor Light 13         MISSING/TRLB         18650         SF-0067-23           4680         Oakland Inner Harbor Light 10         MISSING/TRLB         18650         SF-0052-21           4684         Oakland Inner Harbor Turn Basin Light         STRUCT DMGD/TRLB         18650         SF-0097-21           4740         San Leandro Bay Airport Channel         STRUCT DEST/TRUB         18650         SF-0033-22           4745         Alameda Naval Air Station Channel         MISSING         18650         SF-0052-24           Entrance Lighted Bell Buoy 1         LT EXT         SF-0012-23           4830         San Leandro Marina Channel Light 1         LT EXT         SF-0012-23           5225         Redwood Creek Light 11         STRUCT DEST/TRLB         SF-0148-23           5430         Berkeley Marina Channel Light 2         LT EXT         18650         SF-0086-22           5685         Richmond Harbor Channel Light 4         MISSING/TRLB         18653         SF-0040-24           5725         Richmond Harbor Channel Light 9         MISSING/TRLB         18653         SF-0109-22           5845         San Rafael Creek Light 3         STRUCT DEST         18653         SF-0109-23           6095         Mare Island Strait Light 2         STRUCT DMGD/TRLB <td>462</td> <td>25</td> <td>Oakland Outer Harbor Range A Rear</td> <td>STRUCT DEST/TRLB</td> <td>18650</td> <td>SF-0032-24</td> <td>10/24</td>	462	25	Oakland Outer Harbor Range A Rear	STRUCT DEST/TRLB	18650	SF-0032-24	10/24
4684         Oakland Inner Harbor Turn Basin Light B         STRUCT DMGD/TRLB         18650         SF-0097-21           4740         San Leandro Bay Airport Channel Daybeacon 6         STRUCT DEST/TRUB         18650         SF-0033-22           4745         Alameda Naval Air Station Channel Eight 1         MISSING         18650         SF-0052-24           4830         San Leandro Marina Channel Light 1         LT EXT/SS INOP         SF-0012-23           5225         Redwood Creek Light 11         STRUCT DEST/TRLB         SF-0148-23           5430         Berkeley Marina Channel Light 2         LT EXT         18650         SF-0086-22           5685         Richmond Harbor Channel Light 4         MISSING/TRLB         18653         SF-0040-24           5725         Richmond Harbor Channel Light 9         MISSING/TRLB         18649         SF-0098-22           5845         San Rafael Creek Light 3         STRUCT DEST         18653         SF-0109-23           6095         Mare Island Strait Light 2         STRUCT DMGD/TRLB         18655         SF-0152-20           6100         Mare Island Strait Light 23         LT EXT         18656         SF-0173-23           6240         Carquinez Strait Light 24A         STRUCT DMGD/TRLB         18656         SF-0109-21           6685	465	55	5	MISSING/TRLB	18650	SF-0067-23	14/23
4740         San Leandro Bay Airport Channel Daybeacon 6         STRUCT DEST/TRUB         18650         SF-0033-22           4745         Alameda Naval Air Station Channel Eight 1         MISSING         18650         SF-0052-24           4830         San Leandro Marina Channel Light 1         LT EXT/SS INOP         SF-0012-23           5225         Redwood Creek Light 11         STRUCT DEST/TRLB         SF-0148-23           5430         Berkeley Marina Channel Light 2         LT EXT         18650         SF-0086-22           5685         Richmond Harbor Channel Light 4         MISSING/TRLB         18653         SF-0040-24           5725         Richmond Harbor Channel Light 9         MISSING/TRLB         18653         SF-0098-22           5845         San Rafael Creek Light 3         STRUCT DEST         18653         SF-0199-23           6095         Mare Island Strait Light 2         STRUCT DMGD/TRLB         18655         SF-0152-20           6100         Mare Island Strait Light 3         STRUCT DEST/TRLB         18655         SF-0173-23           6240         Carquinez Strait Light 23         LT EXT         18656         SF-0108-23           6557         Suisun Bay Channel Light 24A         STRUCT DEST/TRLB         18656         SF-0109-21           6685         S	468	80	Oakland Inner Harbor Light 10	MISSING/TRLB	18650	SF-0052-21	02/22
4745         Daybeacon 6 Alameda Naval Air Station Channel Entrance Lighted Bell Buoy 1 San Leandro Marina Channel Light 1         MISSING         18650         SF-0052-24           4830         San Leandro Marina Channel Light 1         LT EXT/SS INOP         SF-0012-23           5225         Redwood Creek Light 11         STRUCT DEST/TRLB         SF-0148-23           5430         Berkeley Marina Channel Light 2         LT EXT         18650         SF-0086-22           5685         Richmond Harbor Channel Light 4         MISSING/TRLB         18653         SF-0040-24           5725         Richmond Harbor Channel Light 9         MISSING/TRLB         18653         SF-0098-22           5845         San Rafael Creek Light 3         STRUCT DEST         18653         SF-0109-23           6095         Mare Island Strait Light 2         STRUCT DEST/TRLB         18655         SF-0152-20           6100         Mare Island Strait Light 3         STRUCT DEST/TRLB         18655         SF-0173-23           6240         Carquinez Strait Light 23         LT EXT         18656         SF-0108-23           6557         Suisun Bay Channel Light 24A         STRUCT DEST/TRLB         18656         SF-0109-21           6760         San Joaquin River Light 39         STRUCT DMGD/TRLB         18656         SF-0102-24	468	84	<u> </u>	STRUCT DMGD/TRLB	18650	SF-0097-21	29/21
Entrance Lighted Bell Buoy 1 San Leandro Marina Channel Light 1 STRUCT DEST/TRLB SF-0012-23 S225 Redwood Creek Light 11 STRUCT DEST/TRLB SF-0148-23 S430 Berkeley Marina Channel Light 2 LT EXT 18650 SF-0086-22 S685 Richmond Harbor Channel Light 4 MISSING/TRLB 18653 SF-0040-24 S725 Richmond Harbor Channel Light 9 MISSING/TRLB 18653 SF-0098-22 S845 San Rafael Creek Light 3 STRUCT DEST 18653 SF-0109-23 6095 Mare Island Strait Light 2 STRUCT DMGD/TRLB 18655 SF-0152-20 6100 Mare Island Strait Light 3 STRUCT DEST/TRLB 18655 SF-0173-23 6240 Carquinez Strait Light 23 LT EXT 18656 SF-0008-23 6557 Suisun Bay Channel Light 24A STRUCT DEST/TRLB 18656 SF-0134-23 6685 San Joaquin River Light 8 STRUCT DMGD/TRLB 18656 SF-0109-21 6760 San Joaquin River Light 25 MISSING/TRLB 18661 SF-0012-24 6830 San Joaquin River Light 39 STRUCT DMGD 18661 SF-0119-23 7210 Sacramento River Deep Water Ship MISSING/TRLB 18656 SF-0101-21 Channel Light 10 Sacramento River Deep Water Ship MISSING/TRLB 18661 SF-0101-21	474	40		STRUCT DEST/TRUB	18650	SF-0033-22	15/22
5225         Redwood Creek Light 11         STRUCT DEST/TRLB         SF-0148-23           5430         Berkeley Marina Channel Light 2         LT EXT         18650         SF-0086-22           5685         Richmond Harbor Channel Light 4         MISSING/TRLB         18653         SF-0040-24           5725         Richmond Harbor Channel Light 9         MISSING/TRLB         18649         SF-0098-22           5845         San Rafael Creek Light 3         STRUCT DEST         18653         SF-0109-23           6095         Mare Island Strait Light 2         STRUCT DMGD/TRLB         18655         SF-0152-20           6100         Mare Island Strait Light 3         STRUCT DEST/TRLB         18655         SF-0173-23           6240         Carquinez Strait Light 23         LT EXT         18656         SF-0088-23           6557         Suisun Bay Channel Light 24A         STRUCT DEST/TRLB         18656         SF-0134-23           6685         San Joaquin River Light 8         STRUCT DMGD/TRLB         18656         SF-0109-21           6760         San Joaquin River Light 25         MISSING/TRLB         18661         SF-0119-23           7210         Sacramento River Deep Water Ship         MISSING/TRLB         18656         SF-0101-21           7230         Sacramento	474	45		MISSING	18650	SF-0052-24	12/24
5430         Berkeley Marina Channel Light 2         LT EXT         18650         SF-0086-22           5685         Richmond Harbor Channel Light 4         MISSING/TRLB         18653         SF-0040-24           5725         Richmond Harbor Channel Light 9         MISSING/TRLB         18649         SF-0098-22           5845         San Rafael Creek Light 3         STRUCT DEST         18653         SF-0109-23           6095         Mare Island Strait Light 2         STRUCT DMGD/TRLB         18655         SF-0152-20           6100         Mare Island Strait Light 3         STRUCT DEST/TRLB         18655         SF-0173-23           6240         Carquinez Strait Light 23         LT EXT         18656         SF-0008-23           6557         Suisun Bay Channel Light 24A         STRUCT DEST/TRLB         18656         SF-0134-23           6685         San Joaquin River Light 8         STRUCT DMGD/TRLB         18656         SF-0109-21           6760         San Joaquin River Light 25         MISSING/TRLB         18661         SF-0119-23           7210         Sacramento River Deep Water Ship Channel Light 10         MISSING/TRLB         18656         SF-0101-21           7230         Sacramento River Deep Water Ship         MISSING/TRLB         18661         SF-0140-23 <td>483</td> <td>30</td> <td>San Leandro Marina Channel Light 1</td> <td>LT EXT/SS INOP</td> <td></td> <td>SF-0012-23</td> <td>02/23</td>	483	30	San Leandro Marina Channel Light 1	LT EXT/SS INOP		SF-0012-23	02/23
5685         Richmond Harbor Channel Light 4         MISSING/TRLB         18653         SF-0040-24           5725         Richmond Harbor Channel Light 9         MISSING/TRLB         18649         SF-0098-22           5845         San Rafael Creek Light 3         STRUCT DEST         18653         SF-0109-23           6095         Mare Island Strait Light 2         STRUCT DMGD/TRLB         18655         SF-0152-20           6100         Mare Island Strait Light 3         STRUCT DEST/TRLB         18655         SF-0173-23           6240         Carquinez Strait Light 23         LT EXT         18656         SF-0008-23           6557         Suisun Bay Channel Light 24A         STRUCT DEST/TRLB         18656         SF-0134-23           6685         San Joaquin River Light 8         STRUCT DMGD/TRLB         18656         SF-0109-21           6760         San Joaquin River Light 25         MISSING/TRLB         18661         SF-0012-24           6830         San Joaquin River Light 39         STRUCT DMGD         18661         SF-0119-23           7210         Sacramento River Deep Water Ship Channel Light 10         MISSING/TRLB         18656         SF-0101-21           7230         Sacramento River Deep Water Ship         MISSING/TRLB         18661         SF-0140-23 <td>522</td> <td>25</td> <td>Redwood Creek Light 11</td> <td>STRUCT DEST/TRLB</td> <td></td> <td>SF-0148-23</td> <td>41/23</td>	522	25	Redwood Creek Light 11	STRUCT DEST/TRLB		SF-0148-23	41/23
5725       Richmond Harbor Channel Light 9       MISSING/TRLB       18649       SF-0098-22         5845       San Rafael Creek Light 3       STRUCT DEST       18653       SF-0109-23         6095       Mare Island Strait Light 2       STRUCT DMGD/TRLB       18655       SF-0152-20         6100       Mare Island Strait Light 3       STRUCT DEST/TRLB       18655       SF-0173-23         6240       Carquinez Strait Light 23       LT EXT       18656       SF-0008-23         6557       Suisun Bay Channel Light 24A       STRUCT DEST/TRLB       18656       SF-0134-23         6685       San Joaquin River Light 8       STRUCT DMGD/TRLB       18656       SF-0109-21         6760       San Joaquin River Light 25       MISSING/TRLB       18661       SF-0112-24         6830       San Joaquin River Light 39       STRUCT DMGD       18661       SF-0119-23         7210       Sacramento River Deep Water Ship Channel Light 10       MISSING/TRLB       18656       SF-0101-21         7230       Sacramento River Deep Water Ship       MISSING/TRLB       18661       SF-0140-23	543	30	Berkeley Marina Channel Light 2	LT EXT	18650	SF-0086-22	40/22
5845       San Rafael Creek Light 3       STRUCT DEST       18653       SF-0109-23         6095       Mare Island Strait Light 2       STRUCT DMGD/TRLB       18655       SF-0152-20         6100       Mare Island Strait Light 3       STRUCT DEST/TRLB       18655       SF-0173-23         6240       Carquinez Strait Light 23       LT EXT       18656       SF-0008-23         6557       Suisun Bay Channel Light 24A       STRUCT DEST/TRLB       18656       SF-0134-23         6685       San Joaquin River Light 8       STRUCT DMGD/TRLB       18656       SF-0109-21         6760       San Joaquin River Light 25       MISSING/TRLB       18661       SF-0119-23         7210       Sacramento River Deep Water Ship Channel Light 10       MISSING/TRLB       18656       SF-0101-21         7230       Sacramento River Deep Water Ship       MISSING/TRLB       18661       SF-0140-23	568	85	Richmond Harbor Channel Light 4	MISSING/TRLB	18653	SF-0040-24	10/24
6095         Mare Island Strait Light 2         STRUCT DMGD/TRLB         18655         SF-0152-20           6100         Mare Island Strait Light 3         STRUCT DEST/TRLB         18655         SF-0173-23           6240         Carquinez Strait Light 23         LT EXT         18656         SF-0008-23           6557         Suisun Bay Channel Light 24A         STRUCT DEST/TRLB         18656         SF-0134-23           6685         San Joaquin River Light 8         STRUCT DMGD/TRLB         18656         SF-0109-21           6760         San Joaquin River Light 25         MISSING/TRLB         18661         SF-0012-24           6830         San Joaquin River Light 39         STRUCT DMGD         18661         SF-0119-23           7210         Sacramento River Deep Water Ship Channel Light 10         MISSING/TRLB         18656         SF-0101-21           7230         Sacramento River Deep Water Ship         MISSING/TRLB         18661         SF-0140-23	572	25	Richmond Harbor Channel Light 9	MISSING/TRLB	18649	SF-0098-22	43/22
6100       Mare Island Strait Light 3       STRUCT DEST/TRLB       18655       SF-0173-23         6240       Carquinez Strait Light 23       LT EXT       18656       SF-0008-23         6557       Suisun Bay Channel Light 24A       STRUCT DEST/TRLB       18656       SF-0134-23         6685       San Joaquin River Light 8       STRUCT DMGD/TRLB       18656       SF-0109-21         6760       San Joaquin River Light 25       MISSING/TRLB       18661       SF-0119-23         6830       San Joaquin River Light 39       STRUCT DMGD       18661       SF-0119-23         7210       Sacramento River Deep Water Ship Channel Light 10       MISSING/TRLB       18661       SF-0101-21         7230       Sacramento River Deep Water Ship       MISSING/TRLB       18661       SF-0140-23	584	45	San Rafael Creek Light 3	STRUCT DEST	18653	SF-0109-23	48/23
6240         Carquinez Strait Light 23         LT EXT         18656         SF-0008-23           6557         Suisun Bay Channel Light 24A         STRUCT DEST/TRLB         18656         SF-0134-23           6685         San Joaquin River Light 8         STRUCT DMGD/TRLB         18656         SF-0109-21           6760         San Joaquin River Light 25         MISSING/TRLB         18661         SF-0012-24           6830         San Joaquin River Light 39         STRUCT DMGD         18661         SF-0119-23           7210         Sacramento River Deep Water Ship Channel Light 10         MISSING/TRLB         18661         SF-0101-21           7230         Sacramento River Deep Water Ship         MISSING/TRLB         18661         SF-0140-23	609	95	Mare Island Strait Light 2	STRUCT DMGD/TRLB	18655	SF-0152-20	49/20
6557         Suisun Bay Channel Light 24A         STRUCT DEST/TRLB         18656         SF-0134-23           6685         San Joaquin River Light 8         STRUCT DMGD/TRLB         18656         SF-0109-21           6760         San Joaquin River Light 25         MISSING/TRLB         18661         SF-0012-24           6830         San Joaquin River Light 39         STRUCT DMGD         18661         SF-0119-23           7210         Sacramento River Deep Water Ship Channel Light 10         MISSING/TRLB         18656         SF-0101-21           7230         Sacramento River Deep Water Ship         MISSING/TRLB         18661         SF-0140-23	610	00	Mare Island Strait Light 3	STRUCT DEST/TRLB	18655	SF-0173-23	47/23
6685         San Joaquin River Light 8         STRUCT DMGD/TRLB         18656         SF-0109-21           6760         San Joaquin River Light 25         MISSING/TRLB         18661         SF-0012-24           6830         San Joaquin River Light 39         STRUCT DMGD         18661         SF-0119-23           7210         Sacramento River Deep Water Ship Channel Light 10         MISSING/TRLB         18656         SF-0101-21           7230         Sacramento River Deep Water Ship         MISSING/TRLB         18661         SF-0140-23	624	40	Carquinez Strait Light 23	LT EXT	18656	SF-0008-23	02/23
6760 San Joaquin River Light 25 MISSING/TRLB 18661 SF-0012-24 6830 San Joaquin River Light 39 STRUCT DMGD 18661 SF-0119-23 7210 Sacramento River Deep Water Ship Channel Light 10 7230 Sacramento River Deep Water Ship MISSING/TRLB 18661 SF-0140-23	655	57	Suisun Bay Channel Light 24A	STRUCT DEST/TRLB	18656	SF-0134-23	36/23
6830 San Joaquin River Light 39 STRUCT DMGD 18661 SF-0119-23 7210 Sacramento River Deep Water Ship Channel Light 10 7230 Sacramento River Deep Water Ship MISSING/TRLB 18661 SF-0140-23	668	85	San Joaquin River Light 8	STRUCT DMGD/TRLB	18656	SF-0109-21	02/22
7210 Sacramento River Deep Water Ship MISSING/TRLB 18656 SF-0101-21 Channel Light 10 7230 Sacramento River Deep Water Ship MISSING/TRLB 18661 SF-0140-23	676	60	San Joaquin River Light 25	MISSING/TRLB	18661	SF-0012-24	05/24
Channel Light 10 7230 Sacramento River Deep Water Ship MISSING/TRLB 18661 SF-0140-23	683	30	San Joaquin River Light 39	STRUCT DMGD	18661	SF-0119-23	30/23
	72:	10		MISSING/TRLB	18656	SF-0101-21	32/21
	723	30	Sacramento River Deep Water Ship	MISSING/TRLB	18661	SF-0140-23	39/23

	Mare Island 3 TRLB	OFF STA		SF-0072-24	20/24
8195.1	Humboldt Bay Light 9	STRUCT DMGD	18620	HB-0014-23	01/24
8130	Humboldt Bay Entrance Lighted Whistle Buoy HB	REDUCED INT	18620	HB-0013-23	46/23
7815	Bodega Harbor Channel Daybeacon 7	STRUCT DEST/TRLB		SF-0046-23	08/23
7810	Channel Light 47 Bodega Harbor Channel Light 6	STRUCT DMGD/TRLB		SF-0028-21	08/23
7395	Channel Light 20 Sacramento River Deep Water Ship	MISSING/TRLB	18661	SF-0069-24	18/24
7260	Channel Light 16 Sacramento River Deep Water Ship	MISSING/TRLB	18661	SF-0108-21	05/23
7240	Channel Light 15 Sacramento River Deep Water Ship	STRUCT DEST/TRLB	18661	SF-0127-18	34/18
7235	Sacramento River Deep Water Ship	MISSING/TRLB	18661	SF-0100-20	42/23

# DISCR

LLNR	Aid Name	Status	Chart No. BNM Ref.	LNM St	LNM End
25	Mission Bay South Jetty Light 2	WATCHING PROPERLY	18765 SD-0033-24	19/24	20/24
45	Oceanside South Jetty Light 2	WATCHING PROPERLY	18758 SD-0032-24	18/24	20/24
2275	Mission Bay South Jetty Light 2	WATCHING PROPERLY	18765 SD-0033-24	19/24	20/24
2296	Oceanside South Jetty Light 2	WATCHING PROPERLY	18758 SD-0032-24	18/24	20/24

# DISCREPANCIES (PRIVATE AIDS)

LLNR	Aid Name	Status	Chart No.	BNM Ref.	LNM St	LNM End
20	Ocean Beach Pier Fog Sound Signal	SS INOP	18765	SD-0002-19	05/19	
158	Scripps Waverider Lighted Research Buoy 092	OFF STA	18746		45/18	
505	Scripps Waverider Lighted Research Buoy 168	LT EXT	18620	HB-0003-22	14/22	
1654	Shelter Island East Shoal Light	LT IMCH	18773		17/24	
1665	Americas Cup Harbor Daybeacon 2	LT IMCH	18773		17/24	
1665	Americas Cup Harbor Daybeacon 2	STRUCT DEST/TRUB	18773	SD-0001-22	02/22	
1670	Americas Cup Harbor Daybeacon 4	LT IMCH	18773		17/24	
1720	Navy San Diego Bay Mooring Buoy 19	LT EXT	18773	SD-0079-23	42/23	
2054	Sweetwater Channel Light 4	LT EXT	18773	SD-0019-24	02/24	
2056	Sweetwater Channel Light 6	LT EXT	18773	SD-0018-24	02/24	
2070	Coronado Cays Channel Daybeacon 3	STRUCT DEST	18773	SD-0098-17	36/17	
2090	Coronado Cays Channel Light 7	STRUCT DEST/TRUB	18773	SD-0046-22	31/22	
2159.1	Chula Vista Channel Shoal Light B	STRUCT DEST	18773	SD-0021-23	14/23	
2255	Chula Vista Channel Light 21	DAYMK MISSING	18773	SD-0017-24	03/24	
2288	Scripps Waverider Lighted Research Buoy 220	OFF STA	18765	SD-0041-20	30/20	
2289.1	Scripps Waverider Lighted Research Buoy 100	OFF STA	18765		22/20	
2289.4	Scripps "CORDC" Lighted Research Buoy	MISSING	18765		22/20	
2764.4	Catalina Sea Ranch SE Buoy	MISSING	18746	LA-0001-22	03/22	
2847	Long Beach Harbor Bait Barge LMB "NB"	OFF STA	18749		12/24	
2848	Harbor Bait Barge Lighted Mooring Buoy "LB"	MISSING	18749		12/24	
2856	Long Beach Harbor Mooring Buoy S-1	LT EXT	18749		17/24	
2860	Long Beach Harbor Harley Marine Mooring Buoy "H"	LT EXT	18749		12/24	
2866	Long Beach Harbor Manson Lighted Mooring Buoy M-1	LT EXT	18749		17/24	
2867.2	Long Beach Harbor Manson Lighted Mooring Buoy M-3	LT EXT	18749		17/24	

2870.1	Long Beach Harbor Manson Lighted Mooring Buoy M-4	LT EXT	18749		17/24
2871	Long Beach Harbor Brusco Lighted Mooring Buoy	LT EXT	18749	LA-0009-21	03/21
2871	Long Beach Harbor Brusco Lighted Mooring Buoy	LT EXT	18749		12/24
2872	Long Beach Harbor Lighted Mooring Buoy PT	LT EXT	18749		17/24
2875	Long Beach Harbor Bait Barge Lighted Mooring Buoy "FI"	MISSING	18749		12/24
2890	Shoreline Marina Breakwater Light East	LT EXT	18749		17/24
2895	Shoreline Marina Breakwater Light West	LT EXT	18749		17/24
2900	Shoreline Marina Entrance Light East	LT EXT	18749		17/24
2905	Shoreline Marina Entrance Light West	Improper light Char	18749		20/24
2965	Catalina Landing West Light	LT EXT	18749		12/24
3028	Pier F Fireboat Pier Light	LT EXT	18749		12/24
3337	King Harbor Channel Buoy 1	OFF STA	18744	LA-0028-24	07/24
3338	King Harbor Channel Buoy 2	OFF STA	18744	LA-0028-24	07/24
3339.2	REDONDO HARBOR LIGHT	LT EXT	18744	LA-0181-18	52/18
3400	El Segundo NRG Energy Buoy 6ES	SINKING	18744	LA-0153-21	39/21
3420	Hyperion Lighted Gong Buoy 10 ES	LT EXT	18744		16/20
4401	Richardson Bay Daybeacon 8	DAYMK DMGD	18653		15/20
4480	San Francisco Bay Anchorage 6 Lighted Mooring Buoy A	MISSING	18650		46/23
4480.1	San Francisco Bay Anchorage 6 Lighted Mooring Buoy B	MISSING	18650		46/23
4576	South Beach Harbor North Entrance Light 2	LT EXT	18650	SF-0047-21	11/21
4577	South Beach Harbor North Entrance Light 1	LT EXT	18650	SF-0046-21	10/21
4578	South Beach Harbor South Entrance Light 1	LT EXT	18650	SF-0091-20	33/20
4827.1	San Francisco Bay Anchorage 9 Lighted Mooring Buoy A	LT EXT	18650	SF-0012-20	04/20
4828.1	San Francisco Bay Anchorage 9 Lighted Mooring Buoy B	MISSING	18650		39/23
5025	Oyster Cove Marina Light 1	LT IMCH			20/24
5035	Oyster Cove Marina Light 3	Deteriorating paint -marks			20/24
5661	Southampton Shoal Outfall Lighted Buoy 1	SINKING/RAC INOP	18653	SF-0136-23	38/23
5662	Southampton Shoal Outfall Lighted Buoy 2	LT EXT	18653	SF-0059-21	14/21
5877.2	San Rafael Rock Quarry Mooring Buoy C	MISSING	18653		36/18
5960	Oleum Wharf West Lights (4)	LT EXT	18655		17/24
5965	Oleum Wharf East Lights (4)	LT EXT	18655		17/24
6115	Vallejo Yacht Club Light 2	REDUCED INT	18655		17/24
6120	Vallejo Marina South Entrance Light 2	LT IMCH	18655		17/24
6125	Vallejo Marina South Entrance Light 1	LT IMCH	18655		17/24
6136	Vallejo Marina North Entrance Light 2	LT IMCH	18655		17/24
6137	Vallejo Marina North Entrance Light 1	LT IMCH	18655		17/24
6255	Martinez Marina Light 1	LT IMCH	18656		17/24
6260	Martinez Marina Light 2	LT IMCH	18656		17/24
6281	Amorco Wharf East Lights	LT EXT	18656		17/24
6356	Suisun Bay Plains Products Pier Light (A)	LT EXT	18658		17/24
6357	(A) Suisun Bay Plains Products Pier Light (B)	LT EXT	18658		17/24

6358	Suisun Bay Plains Products Pier Light (C)	LT IMCH	18658		17/24	
6359	Suisun Bay Plains Products Pier Light (D)	LT EXT	18658		17/24	
6363	Avon Turning Basin North Light	LT EXT	18658		17/24	
6365	Avon Wharf West Lights	LT IMCH	18658		17/24	
6605	Pittsburg Marina East Basin Light 1	LT IMCH	18656		17/24	
6623	New York Slough Koch West Light	LT IMCH			39/18	
6624	New York Slough Koch East Light	LT EXT			39/18	
6645.5	Delta Diablo Outfall Lighted Buoy	LT EXT		SF-0005-22	02/22	
6677	Antioch Marina Entrance Light 1	LT IMCH	18656		17/24	
6677	Antioch Marina Entrance Light 1	LT IMCH	18656		18/23	
6678	Antioch Marina Entrance Light 2	LT IMCH	18656		17/24	
6678	Antioch Marina Entrance Light 2	LT IMCH	18656		39/23	
7650.1	Georgiana Slough Fish Barrier Warning Buoy 9	MISSING	18661		17/24	
7650.2	Georgiana Slough Fish Barrier Warning Buoy 10	MISSING	18661		17/24	
7650.3	Georgiana Slough Fish Barrier Warning Buoy 7	MISSING	18661		17/24	
7650.4	Georgiana Slough Fish Barrier Warning Buoy 8	MISSING	18661		17/24	
7650.5	Georgiana Slough Fish Barrier Warning Buoy 2	LT EXT	18661		17/24	
7650.6	Georgiana Slough Fish Barrier Warning Buoy 1	LT EXT	18661		17/24	
8325	Pacific Gas and Electric Dike Light	LT EXT		HB-0009-21	20/21	
8591.1	Lake Tahoe NASA-JPL Lighted Research Buoy TB2	Status Unreported			37/22	

# **DISCREPANCIES (PRIVATE AIDS) CORRECTED**

LLNR Aid Name Status Chart No. BNM Ref. LNM St L	LLNR	C	Chart No.	BNM Ref.	LNM St	LNM E
--	------	---	-----------	----------	--------	-------

#### None

# **PLATFORM DISCREPANCIES**

Name Status Position BNM Ref. LNM St LNM End

None

# PLATFORM DISCREPANCIES CORRECTED

Name Status Position BNM Ref. LNM St LNM End

None

# SECTION III - TEMPORARY CHANGES and TEMPORARY CHANGES CORRECTED

This section contains temporary changes and corrections to Aids to Navigation for this edition. When charted aids are temporarily relocated for dredging, testing, evaluation, or marking an obstruction, a temporary correction shall be listed in Section IV giving the new position.

#### **TEMPORARY CHANGES**

LLNR	Aid Name	Status	Chart No.	BNM Ref.	LNM St	LNM End
182	Scripps Waverider CDIP Lighted Research Buoy 234	DISCONTINUED	18720	LA-0052-24	11/24	
1571	Ballast Point Shoal Buoy	DISCONTINUED FOR DREDGING	18773	SD-0022-24	08/24	
3855	Morro Bay Channel Lighted Buoy 4	DISCONTINUED FOR DREDGING	18703	LA-0074-24	16/24	
3856	Morro Bay Channel Lighted Buoy 4A	DISCONTINUED FOR DREDGING	18703	LA-0074-24	16/24	

3860						
	Morro Bay Channel Lighted Buoy 5	DISCONTINUED FOR DREDGING	18703	LA-0074-24	16/24	
3865	Morro Bay Channel Lighted Buoy 6	DISCONTINUED FOR DREDGING	18703	LA-0074-24	16/24	
3870	Morro Bay Channel Lighted Buoy 7	DISCONTINUED FOR DREDGING	18703	LA-0074-24	16/24	
3875	Morro Bay Channel Lighted Buoy 8	DISCONTINUED FOR DREDGING	18703	LA-0074-24	16/24	
3880	Morro Bay Channel Buoy 10	DISCONTINUED FOR DREDGING	18703	LA-0074-24	16/24	
EMPORARY CHAI	NGES CORRECTED					
LLNR	Aid Name	Status	Chart No.	BNM Ref.	LNM St	LNM End
lone						
LATFORM TEMPO	RARY CHANGES					
Name	Status		Position	BNM Ref.	LNM St	LNM En
one						
LATFORM TEMPO	PRARY CHANGES CORRECTED					
Name	Status		Position	BNM Ref.	LNM St	LNM En
None						
hart Chart umber Edition I I . 2327 91st Ed.	Date to Mariners Datu	zontal Source of Im Reference Correction	Current Local Notice to Mari	•	cnart correc	tion.
hart Title: NY-NJ-N	13-ALIN-31 Last LINIVI. 20/31 INA	D 83	27/97			
Main Panel 22	EW YORK HARBOR - RARITAN RIVER 245 NEW YORK HARBOR IATIONAL DOCK CHANNEL BUOY 3	CGD01	27/97 09.001N 074-02-48	3.001W		
Main Panel 22 Temp) ADD N	EW YORK HARBOR - RARITAN RIVER 245 NEW YORK HARBOR	CGD01		3.001W		
Main Panel 22 Femp) ADD N I Gre Corrective Action  Temp) indicates that	EW YORK HARBOR - RARITAN RIVER 245 NEW YORK HARBOR IATIONAL DOCK CHANNEL BUOY 3 een can I	CGD01 at 40-41-0 . I . Position  nature. Courses and bearing	09.001N 074-02-48 s are given in degre	es clockwise fror	n 000 true.	noted
Main Panel 22 Femp) ADD N . I Gre Corrective Action  Temp) indicates that earings of light sect  9 9t	EW YORK HARBOR - RARITAN RIVER 245 NEW YORK HARBOR IATIONAL DOCK CHANNEL BUOY 3 een can	CGD01 at 40-41-0 . I . Position  nature. Courses and bearing nominal range of lights is exp	09.001N 074-02-48 s are given in degre	es clockwise fror	n 000 true. s otherwise r	noted. 20/24
Main Panel 22 Femp) ADD N . I Gre Corrective Action  Temp) indicates that earings of light sect ChartTitle: North P	EW YORK HARBOR - RARITAN RIVER 245 NEW YORK HARBOR HATIONAL DOCK CHANNEL BUOY 3 een can	CGD01 at 40-41-0 . I . Position  nature. Courses and bearing nominal range of lights is exp 34/22 NAD 83 ontinuation	09.001N 074-02-48 s are given in degre	es clockwise fror	n 000 true. s otherwise r	-
Main Panel 22 femp) ADD N . I Gre Corrective Action  Temp) indicates that earings of light sect ChartTitle: North P Main Panel	EW YORK HARBOR - RARITAN RIVER 245 NEW YORK HARBOR HATIONAL DOCK CHANNEL BUOY 3 een can I	CGD01 at 40-41-0 l Position  nature. Courses and bearing nominal range of lights is exp 34/22 NAD 83 ontinuation RN PART. Page/Side: A	op.001N 074-02-48 s are given in degreesed in nautical in	es clockwise fror	n 000 true. s otherwise r	
Main Panel 22 Temp) ADD N I Gre Corrective Action Temp) indicates that earings of light sect 0 9t ChartTitle: North P Main Panel	EW YORK HARBOR - RARITAN RIVER 245 NEW YORK HARBOR HATIONAL DOCK CHANNEL BUOY 3 een can	CGD01 at 40-41-0 at 40-41-0 l	op.001N 074-02-48 s are given in degreeressed in nautical in  NOS 04- NC)	es clockwise fror	n 000 true. s otherwise r 	
Main Panel 22  Femp) ADD N   . Gre Corrective Action  Femp) indicates that earings of light sect 0 9t ChartTitle: North P Main Panel  LAST EDITI	EW YORK HARBOR - RARITAN RIVER 245 NEW YORK HARBOR HATIONAL DOCK CHANNEL BUOY 3 een can	CGD01 at 40-41-0 at 40-41-0 l	s are given in degreoressed in nautical in NOS 04 NC)	es clockwise fror	n 000 true. s otherwise r 	
Main Panel 22 Temp) ADD N . I Gre Corrective Action  Temp) indicates that bearings of light sect to 9t ChartTitle: North P Main Panel  LAST EDITI  ChartTitle: North P Main Panel	EW YORK HARBOR - RARITAN RIVER 245 NEW YORK HARBOR HATIONAL DOCK CHANNEL BUOY 3 een can	CGD01 at 40-41-0 at 40-41-0 l	s are given in degree oressed in nautical in NOS  NOS  O4- NC)  eled  n Entrance  NOS	es clockwise fror	n 000 true. s otherwise r 	20/24

<b>18623</b> <i>ChartT</i>	12th l Fitle: Cape Mend	Ed. 01-JAN-12 locino and vicinity	Last LNM: 10/12	NAD 83		20/24
	LAST EDITION	31-Jul-24. Comparal coverage is available Nautical Charts" in S	chart 18603 will be published ble or larger scale Electronic e. See "Cancellation of NOAA Section I of this LNM for deta ttps://www.charts.noaa.gov/	Navigational Chart (ENC) Paper and Raster ils. A list of all canceled		
<b>18603</b> <i>Chart1</i>	•	Reef and Crescent	I Last LNM: 44/08 City Harbor;Crescent City I EF AND CRESCENT CITY I		<b>A</b> NOS	20/24
	LAST EDITION	31-Jul-24. Comparal coverage is available Nautical Charts" in S	chart 18602 will be published ble or larger scale Electronic e. See "Cancellation of NOAA Section I of this LNM for deta ttps://www.charts.noaa.gov/	Navigational Chart (ENC) Paper and Raster ils. A list of all canceled		
	•	•	TO CAPE SEBASTIAN. Pa		NOS	
18602 Chart7	13th   Fitle: Pyramid Po	0	Last LNM: 24/17 an;Chetco Cove;Hunters C	NAD 83		20/24
	LAST EDITION	02-Oct-24. Compara (ENC) coverage is a Nautical Charts" in S	chart 18022 will be published able or larger scale Electronic vailable. See "Cancellation of Section I of this LNM for deta ttps://www.charts.noaa.gov/	Navigational Chart NOAA Paper and Raster ils. A list of all canceled	NOS 	
18022 Chart7	Ū	to San Francisco Ba		NAD 83 ge/Side: N/A		20/24
		02-Oct-24. Compara (ENC) coverage is a Nautical Charts" in S NOAA charts is at ht	chart 18020 will be published able or larger scale Electronic vailable. See "Cancellation of Section I of this LNM for deta ttps://www.charts.noaa.gov/	Navigational Chart NOAA Paper and Raster ils. A list of all canceled		
Charti	•	to Cape Mendocino 54 SAN DIEGO TO 0	CAPE MENDOCINO. Page/	Side: N/A	NOS	
18020	39th	• • • • • • • • • • • • • • • • • • • •		NAD 83		20/24
	LAST EDITION	02-Oct-24. Compara (ENC) coverage is a Nautical Charts" in S	chart 18010 will be published able or larger scale Electronic vailable. See "Cancellation of Section I of this LNM for deta atps://www.charts.noaa.gov/	Navigational Chart NOAA Paper and Raster ils. A list of all canceled		
			TO COOS BAY. Page/Sid		NOS	
<b>18010</b> Chart7	22nd Fitle: Monterey E	Ed. 01-SEP-12 Bay to Coos Bay	Last LNM: 29/20	NAD 83		20/24
	LAST EDITION	02-Oct-24. Compara (ENC) coverage is a Nautical Charts" in S	chart 18007 will be published able or larger scale Electronic vailable. See "Cancellation of Section I of this LNM for deta ttps://www.charts.noaa.gov/	Navigational Chart NOAA Paper and Raster ils. A list of all canceled	NOS	
<b>18007</b> <i>Chart1</i>		sco to Cape Flattery		NAD 83 nge/Side: N/A	NOC	20/24
	LAST EDITION	Sep-24. Comparable coverage is available Nautical Charts" in S	chart 530 will be published. I e or larger scale Electronic Na e. See "Cancellation of NOAA Section I of this LNM for deta ttps://www.charts.noaa.gov/	avigational Chart (ENC) Paper and Raster ils. A list of all canceled		
Charti			ALEUTIAN ISLANDS AND F		ge/Side: A NOS	
530	35th		Last LNM: 34/22 Diego to Aleutian Islands	NAD 83		20/24

	Main Panel 181	O CAPE	MENDOCINO A	ND VICINITY. Page/	Side: N/A	NOC		
	LAST EDITION	31-Jul-2 coverag Nautical	4. Comparable or e is available. See Charts" in Sectio	larger scale Electroni "Cancellation of NOA	tails. A list of all canceled	NOS 		
<b>18649</b> Chart7	68th E itle: Entrance to Main Panel 182	San Fra	•	Last LNM: 16/20 TRANCE. Page/Side	NAD 83 : N/A			20/24
				J		NOS		
	LAST EDITION	31-Jul-2 coverag Nautical	4. Comparable or e is available. See Charts" in Sectio	larger scale Electroni "Cancellation of NOA	tails. A list of all canceled		<del></del>	
<b>18650</b> Chart7	58th E itle: San Francis		01-JAN-17 Candlestick Poi	Last LNM: 09/21 nt to Angel Island	NAD 83			20/24
	Main Panel 182	24 SAN	FRANCISCO BA	Y CANDLESTICK PO	INT TO ANGEL ISLAND.	Page/Side: A NOS		
	LAST EDITION	31-Jul-2 coverag Nautical	4. Comparable or e is available. See Charts" in Sectio	larger scale Electroni "Cancellation of NOA	tails. A list of all canceled			
<b>18653</b> Chart7		sco Bay-	01-OCT-12 Angel Island to		NAD 83	ana/Cida. N/A		20/24
	Main Paner 193	S SAN	FRANCISCO BA	T ANGEL ISLAND I	O POINT SAN PEDRO. Pa	NOS		
	LAST EDITION	31-Jul-2 coverag Nautical	4. Comparable or e is available. See Charts" in Sectio	larger scale Electroni "Cancellation of NOA	tails. A list of all canceled	··· <u>···</u>		
<b>18654</b> Chart7	45th E ⊺itle: San Pablo I	Зау	01-JAN-11	Last LNM: 09/21	NAD 83			20/24
	Main Panel 184	6 SAN	PABLO BAY. Pa	ige/Side: N/A		NOS		
	LAST EDITION	31-Jul-2 coverag Nautical	4. Comparable or e is available. See Charts" in Section	larger scale Electroni "Cancellation of NOA	tails. A list of all canceled	NOS 		
<b>18655</b> Chart7	59th E Title: Mare Island		01-OCT-06	Last LNM: 09/21	NAD 83			20/24
	Main Panel 291	I4 MARI	E ISLAND STRAI	T. Page/Side: N/A		NOC		
	LAST EDITION	31-Jul-2 coverag Nautical	4. Comparable or e is available. See Charts" in Sectio	larger scale Electroni "Cancellation of NOA	tails. A list of all canceled	NOS 		
<b>18656</b> Chart7	56th E Title: Suisun Bay		01-AUG-10	Last LNM: 09/21	NAD 83			20/24
	Main Panel 184	19 SUIS	UN BAY. Page/S	ide: N/A		NOS		
	LAST EDITION	31-Jul-2 coverag Nautical	4. Comparable or e is available. See Charts" in Sectio	larger scale Electroni "Cancellation of NOA	tails. A list of all canceled			
<b>18658</b> Chart7		Y-Roe Is	01-SEP-07	•	NAD 83			20/24
	wani Panei 185	01 2012	UN DAT KUE ISL	AND AND VICINITY	rage/Side: N/A	NOC		

NOS

31-Jul-24. Comparable or larger scale Electronic Navigational Chart (ENC) coverage is available. See "Cancellation of NOAA Paper and Raster Nautical Charts" in Section I of this LNM for details. A list of all canceled NOAA charts is at https://www.charts.noaa.gov/MCD/Dole.shtml. 18661 30th Ed. 20/24 01-MAR-09 Last LNM: 22/20 **NAD 83** ChartTitle: Sacramento and San Joaquin Rivers Old River, Middle River and San Joaquin River extension; Sherman Island Main Panel 1855 SACRAMENTO AND SAN JOAQUIN RIVERS. Page/Side: B NOS LAST EDITION No new editions of chart 18661 will be published. It will be canceled on 31-Jul-24. Comparable or larger scale Electronic Navigational Chart (ENC) coverage is available. See "Cancellation of NOAA Paper and Raster Nautical Charts" in Section I of this LNM for details. A list of all canceled NOAA charts is at https://www.charts.noaa.gov/MCD/Dole.shtml. 18662 22nd Ed. 20/24 01-MAY-09 Last LNM: 09/21 **NAD 83** ChartTitle: Sacramento River Andrus Island to Sacramento Main Panel 1857 SACRAMENTO RIVER ANDRUS ISLAND TO SACRAMENTO. Page/Side: N/A NOS LAST EDITION No new editions of chart 18662 will be published. It will be canceled on 31-Jul-24. Comparable or larger scale Electronic Navigational Chart (ENC) coverage is available. See "Cancellation of NOAA Paper and Raster Nautical Charts" in Section I of this LNM for details. A list of all canceled NOAA charts is at https://www.charts.noaa.gov/MCD/Dole.shtml. 18663 Last LNM: 30/19 20/24 01-APR-06 Chart Title: San Joaquin River Stockton Deep Water Channel Medford Island to Stockton Main Panel 1945 SAN JOAQUIN RIVER MEDFORD ISLAND TO STOCKTON. Page/Side: N/A NOS LAST EDITION No new editions of chart 18663 will be published. It will be canceled on 31-Jul-24. Comparable or larger scale Electronic Navigational Chart (ENC) coverage is available. See "Cancellation of NOAA Paper and Raster Nautical Charts" in Section I of this LNM for details. A list of all canceled NOAA charts is at https://www.charts.noaa.gov/MCD/Dole.shtml. 18664 20/24 12th Ed. 26-AUG-00 Last LNM: 15/08 **NAD 83** ChartTitle: Sacramento River Sacramento to Fourmile Bend Main Panel 1860 SACRAMENTO RIVER SACRAMENTO TO FOURMILE BEND. Page/Side: A LAST EDITION No new editions of chart 18664 will be published. It will be canceled on 31-Jul-24. Comparable or larger scale Electronic Navigational Chart (ENC) coverage is available. See "Cancellation of NOAA Paper and Raster Nautical Charts" in Section I of this LNM for details. A list of all canceled NOAA charts is at https://www.charts.noaa.gov/MCD/Dole.shtml. 18685 01-SEP-12 20/24 Last LNM: 33/16 **NAD 83** ChartTitle: Monterey Bay; Monterey Harbor; Moss Landing Harbor; Santa Cruz Small Craft Harbor Main Panel 1868 MONTEREY BAY. Page/Side: N/A NOS LAST EDITION No new editions of chart 18685 will be published. It will be canceled on 31-Jul-24. Comparable or larger scale Electronic Navigational Chart (ENC) coverage is available. See "Cancellation of NOAA Paper and Raster Nautical Charts" in Section I of this LNM for details. A list of all canceled NOAA charts is at https://www.charts.noaa.gov/MCD/Dole.shtml. 18703 26th Ed. 20/24 01-MAR-13 Last LNM: 05/21 **NAD 83** ChartTitle: Estero Bay; Morro Bay Main Panel 1877 ESTERO BAY. Page/Side: N/A NOS LAST EDITION No new editions of chart 18703 will be published. It will be canceled on 31-Jul-24. Comparable or larger scale Electronic Navigational Chart (ENC) coverage is available. See "Cancellation of NOAA Paper and Raster Nautical Charts" in Section I of this LNM for details. A list of all canceled NOAA charts is at https://www.charts.noaa.gov/MCD/Dole.shtml. 18724 3rd Ed. 01-JUN-13 20/24 Last LNM: 17/09 **NAD 83** ChartTitle: Port Hueneme And Approaches; Port Hueneme Inset 1882 PORT HUENEME. Page/Side: N/A NOS LAST EDITION No new editions of chart 18724 will be published. It will be canceled on

LAST EDITION No new editions of chart 18658 will be published. It will be canceled on

31-Jul-24. Comparable or larger scale Electronic Navigational Chart (ENC) coverage is available. See "Cancellation of NOAA Paper and Raster Nautical Charts" in Section I of this LNM for details. A list of all canceled NOAA charts is at https://www.charts.noaa.gov/MCD/Dole.shtml.

18725 31st		Last LNM: 30/20	NAD 83		20/24	ı
	eme to Santa Barbara;Sar	•		Hueneme;Ventura		
Main Panel 18	84 PORT HUENEME TO	SANTA BARBARA I	Page/Side: -	NOS		
LAST EDITION	No new editions of chart 31-Jul-24. Comparable or coverage is available. See Nautical Charts" in Sectio NOAA charts is at https://	larger scale Electronic Ne "Cancellation of NOAA In I of this LNM for details	lavigational Chart (ENC) Paper and Raster s. A list of all canceled	 		
18728 9th E		Last LNM: 51/18	NAD 83		20/24	ļ
Main Panel 18	90 SANTA CRUZ CHANN	EL. Page/Side: N/A				
LAST EDITION	No new editions of chart 31-Jul-24. Comparable or coverage is available. See Nautical Charts" in Sectio NOAA charts is at https://	larger scale Electronic Ne "Cancellation of NOAA In I of this LNM for details	lavigational Chart (ENC) Paper and Raster s. A list of all canceled	NOS 		
18729 13th	Ed. 01-OCT-05	Last LNM: 49/18	NAD 83		20/24	1
	assage;Prisoners Harbor		IVAD 00			•
Main Panel 18	91 ANACAPA PASSAGE	. Page/Side: N/A				
				NOS		
LAST EDITION	No new editions of chart 31-Jul-24. Comparable or coverage is available. See Nautical Charts" in Sectio NOAA charts is at https://	larger scale Electronic Ne "Cancellation of NOAA In I of this LNM for details	lavigational Chart (ENC) Paper and Raster s. A list of all canceled	-		
10744 22md	Ed 04 AUC 40	L L NM - 40/00	NAD 02		20/24	4
18744 33rd ChartTitle: Santa Mon		Last LNM: 16/09	NAD 83		20/24	ŀ
	94 SANTA MONICA BAY	Page/Side: N/A				
Widili Faller 10	34 SANTA WONICA DAT	. Page/Side. N/A		NOS		
LAST EDITION	No new editions of chart 31-Jul-24. Comparable or coverage is available. See Nautical Charts" in Sectio NOAA charts is at https://	larger scale Electronic Ne "Cancellation of NOAA In I of this LNM for details	lavigational Chart (ENC) Paper and Raster s. A list of all canceled			
18746 40th	Ed. 01-JAN-17 Channel;Dana Point Harl	Last LNM: 10/21	NAD 83		20/24	ţ
	97 SAN PEDRO CHANNE					
		· ugo/o.uo./		NOS		
LAST EDITION	No new editions of chart 05-Jun-24. Comparable o (ENC) coverage is availab Nautical Charts" in Sectio NOAA charts is at https://	r larger scale Electronic I le. See "Cancellation of I n I of this LNM for detail	Navigational Chart NOAA Paper and Raster s. A list of all canceled			
18749 44th	Ed. 01-OCT-15	Last LNM: 21/09	NAD 83		20/24	1
	Bay;Anaheim Bay Huntir		NAD 03		20/2-	r
	02 SAN PEDRO BAY. Pa	•				
				NOS		
LAST EDITION	No new editions of chart 31-Jul-24. Comparable or coverage is available. See Nautical Charts" in Sectio NOAA charts is at https://	larger scale Electronic Ne "Cancellation of NOAA In I of this LNM for details	lavigational Chart (ENC) Paper and Raster s. A list of all canceled			
18757 11th	Ed. 01-SEP-04	Last LNM: 06/08	NAD 83		20/24	1
					20/29	•
ChartTitle: Santa Catalina Island;Avalon Bay;Catalina Harbor;Isthmus Cove  Main Panel 1910 SANTA CATALINA ISLAND. Page/Side: N/A						
		go		NOS		
LAST EDITION	No new editions of chart 31-Jul-24. Comparable or					

coverage is available. See "Cancellation of NOAA Paper and Raster Nautical Charts" in Section I of this LNM for details. A list of all canceled NOAA charts is at https://www.charts.noaa.gov/MCD/Dole.shtml.

18758 8th Ed. 20/24 Last LNM: 06/12 **NAD 83** 01-MAR-17

ChartTitle: Del Mar Boat Basin

Main Panel 1912 DEL MAR BOAT BASIN CAMP JOSEPH H. PENDLETON CALIFORNIA - -. Page/Side: -

NOS

LAST EDITION No new editions of chart 18758 will be published. It will be canceled on

31-Jul-24. Comparable or larger scale Electronic Navigational Chart (ENC) coverage is available. See "Cancellation of NOAA Paper and Raster Nautical Charts" in Section I of this LNM for details. A list of all canceled NOAA charts is at https://www.charts.noaa.gov/MCD/Dole.shtml.

18765 17th Ed. 20/24 01-NOV-10 Last LNM: 10/20 **NAD 83** 

ChartTitle: Approaches to San Diego Bay; Mission Bay

Main Panel 1917 APPROACHES TO SAN DIEGO BAY. Page/Side: N/A

NOS

LAST EDITION No new editions of chart 18765 will be published. It will be canceled on 05-Jun-24. Comparable or larger scale Electronic Navigational Chart (ENC) coverage is available. See "Cancellation of NOAA Paper and Raster

Nautical Charts" in Section I of this LNM for details. A list of all canceled NOAA charts is at https://www.charts.noaa.gov/MCD/Dole.shtml.

18772 48th Ed. 20/24 01-DEC-05 Last LNM: 10/20 **NAD 83** 

ChartTitle: Approaches to San Diego Bay

Main Panel 1919 APPROACHES TO SAN DIEGO BAY. Page/Side: N/A

NOS

LAST EDITION No new editions of chart 18772 will be published. It will be canceled on 31-Jul-24. Comparable or larger scale Electronic Navigational Chart (ENC) coverage is available. See "Cancellation of NOAA Paper and Raster Nautical Charts" in Section I of this LNM for details. A list of all canceled

NOAA charts is at https://www.charts.noaa.gov/MCD/Dole.shtml.

18773 43rd Ed. 01-MAY-12 Last LNM: 10/20 **NAD 83** 20/24

ChartTitle: San Diego Bay

Main Panel 1920 SAN DIEGO BAY. Page/Side: N/A

NOS

LAST EDITION No new editions of chart 18773 will be published. It will be canceled on

31-Jul-24. Comparable or larger scale Electronic Navigational Chart (ENC) coverage is available. See "Cancellation of NOAA Paper and Raster Nautical Charts" in Section I of this LNM for details. A list of all canceled NOAA charts is at https://www.charts.noaa.gov/MCD/Dole.shtml.

18774 20/24 12th Fd 01-JUL-11 Last LNM: 10/21 **NAD 83** 

ChartTitle: Gulf of Santa Catalina; Delmar Boat Basin-Camp Pendleton Main Panel 1922 GULF OF SANTA CATALINA. Page/Side: N/A

NOS

LAST EDITION No new editions of chart 18774 will be published. It will be canceled on 05-Jun-24. Comparable or larger scale Electronic Navigational Chart (ENC) coverage is available. See "Cancellation of NOAA Paper and Raster

Nautical Charts" in Section I of this LNM for details. A list of all canceled NOAA charts is at https://www.charts.noaa.gov/MCD/Dole.shtml.

#### SECTION V - ADVANCE NOTICES

This section contains advance notice of approved projects, changes to aids to navigation, or upcoming temporary changes such as dredging, etc. Mariners are advised to use caution while transiting these areas.

#### SUMMARY OF ADVANCED APPROVED PROJECTS

Ref. LNM Approved Project(s) **Project Date** None

# Advance Notice(s)

# CALIFORNIA-SAN FRANCISCO TO SAN DIEGO-REMOVAL OF RACONS ON AIDS TO NAVIGATION

The U.S. Coast Guard will be removing the RACONs from aids to navigation located along the California Coast due to the consistent failure of the signals and that they are no longer considered necessary for safe navigation of the waterways. While there is no specific timeline for the removal of this equipment, it will be coordinated with servicing and discrepancy responses. The removal of the RACONs will be announced by Broadcast Notice to Mariners and published in the Local Notice to Mariners as Chart and Light List corrections. These aids to navigation are: Harding Rock Lighted Buoy HR (LLNR 4330): 37-50-17.661N 122-26-45.579W

Los Angeles Approach Channel Lighted Whistle Buoy 3 (LLNR 3107): 33-41-16.012N 118-14-24.050W

Long Beach Channel Approach Lighted Whistle Buoy LB (LLNR 3010): 33-41-24.013N 118-11-01.050W

Mariners are requested to respond in writing to the Coast Guard District office with any comments on this change at D11-SMB-D11-LNM@uscg.mil. Any discrepancy for these or other Aids to Navigation should continue to be reported to the closest US Coast Guard Sector.

ry discrepancy for these or other Alas to Navigation should continue to be reported to the closest OS Coast Guard Sector.

Charts: 18007 18010 18022 18640 18649 18650 18680 18746 18749 18765 18772 LNM: 33/23

Grander 10007 10010 10012 10010 10010 10710 10715 10705 10772

#### **SECTION VI - PROPOSED CHANGES**

Periodically, the Coast Guard evaluates its system of aids to navigation to determine whether the conditions for which the aids to navigation were established have changed. When changes occur, the feasibility of improving, relocating, replacing, or discontinuing aids are considered. This section contains notice(s) of non-approved, proposed projects open for comment. SPECIAL NOTE: Mariners are requested to respond in writing to the District office unless otherwise noted (see banner page for address).

#### PROPOSED WATERWAY PROJECTS OPEN FOR PUBLIC COMMENT

Proposed Project(s) <u>Closing</u> <u>Docket No.</u> <u>Ref. LNM</u>

None

#### Proposed Change Notice(s)

#### NORTHERN CALIFORNIA-HUMBOLDT BAY-HUMBOLDT BAY LIGHT 9

The U.S. Coast Guard is proposing to permanently change Humboldt Bay Light 9 (LLNR 8195.1) from a fixed aid to a floating aid. The aid is in position 40-45-26.441N, 124-13-25.363W. Please direct questions, comments, or concerns no later than 22 May, 2024 to LTJG Samantha Hu at Samantha.G.Koval@uscq.mil.

Chart 18620 LNM: 13/24

#### NORTHERN CALIFORNIA-HUMBOLDT BAY-SOUND SIGNAL DEVICE REMOVAL

The U.S. Coast Guard is proposing to permanently discontinue the sound signal device on the following Aids to Navigation:

Albion River Light 1 – LLNR 8080

Trinidad Head Light – LLNR 525

Please direct questions, comments, or concerns no later than 15 May, 2024 to LTJG Samantha Hu at 206-827-3518 or Samantha.G.Koval@uscg.mil.

Chart 18620 LNM: 12/24

#### **SECTION VII - GENERAL**

This section contains information of general concern to the Mariners. Mariners are advised to use caution while transiting these areas.

# ANNOUNCEMENT - U.S. Coast Pilot® 7 and U.S. Coast Pilot® -NEW EDITIONS-Spring 2023

PUBLICATION—National Oceanic Atmospheric Administration (NOAA) — U.S. Coast Pilot 7, Pacific Coast: California, 55th Edition, 2023, has been issued and is ready for free download and weekly updates at www.nauticalcharts.noaa.gov/publications/coast-pilot/index.html.

Only Print-on-Demand (POD) bound copies are available for purchase; visit nauticalcharts.noaa.gov/publications/print-agents.html#coast-pilot. The 2023 Edition cancels the preceding 2022 Edition, and incorporates all previous corrections.

LNM: 22/23

#### ARIZONA-COLORADO RIVER-BRIDGE

LOWER CIBOLA BRIDGE-The downriver green center channel light, three downriver red pier lights and one upriver red pier light are extinguished. Estimated time of repair is unknown. For further information contact the Coast Guard Bridge Office at 510-437-3514.

LNM: 20/24

# ARIZONA-COLORADO RIVER-BRIDGE

CIBOLA FARMERS BRIDGE-The downriver green center channel light, the downriver west side main navigation span pier red light, and the upriver California side two west pier red light are extinguished. Estimated time of repair unknown. For further information contact the Coast Guard Bridge Office at 510-437-3414.

LNM: 20/24

#### ARIZONA-COLORADO RIVER-BRIDGE

ANGES WILSON BRIDGE-The downriver green center channel light, three of four upriver red pier lights and one downriver red pier light are extinguished. Estimated time of repair unknown. For further information contact the Coast Guard Bridge Office at 510-437-3514.

LNM: 20/24

# ARIZONA-COLORADO RIVER-BRIDGE

INTERSTATE 10 BRIDGE-The upriver northside red pier lights and the downriver west side red pier light are extinguished. Estimated time of repair is unknown. For further information contact the Coast Guard Bridge Office at 510-437-3514

LNM: 20/24

# CALIFORNIA-CALIFORNIA COAST-VOLUNTARY VESSEL SPEED REDUCTION

NOAA, U.S. Coast Guard and the Environmental Protection Agency request that all vessels 300 gross registered tons (GRT) or larger reduce speeds to 10 knots or less when transiting in the Vessel Speed Reduction zones off of San Francisco and Monterey from 1 May, 2024 until 31 December, 2024, and off Southern California from 1 May, 2024 until 15 December, 2024 to protect endangered whales. See 2024 NOAA USCG EPA VSR

 Page 13 of 32
 LNM: 20/24

 Coast Guard District 11
 14 May 2024

#### CALIFORNIA-CALIFORNIA COAST-VOLUNTARY VESSEL SPEED REDUCTION

Announcement pdf in the enclosure section. These areas contain populations of endangered blue, humpback, and fin whales that are federally protected under the Federal Endangered Species Act (16 USC 1538 et seq.), the Marine Mammal Protection Act (16 USC 1361 et seq.), and the National Marine Sanctuaries Act (16 USC 1431 et seq.). Please report any collisions with whales or any observed injured or dead whales to the U.S. Coast Guard on VHF Channel 16. NOAA is asking for the public's help in tracking whales. Please report sightings through Whale Alert, a free application available at <a href="https://www.whalealert.org/">https://www.whalealert.org/</a>. For more information, contact Sean Hastings at 805-705-1790 or email at sean.hastings@noaa.gov.

LNM: 16/24

#### **CALIFORNIA-OFFSHORE CALIFORNIA-HAZARDOUS OPERATION**

Hazardous operations will be conducted by Boeing CST-100 Starliner Crewed Flight Test (CFT) starting at 7:34pm on 6 May, 2024 from Kennedy Space Center, Florida and expected to take place in Arizona at 6:25pm on 15 May, 2024. The back up landing site Is White Sands Space Harbor or Range Road 26, New Mexico at 1:44 on 17 May, 2024. A longer mission length is under consideration which may shift the landing to 12:53am on 20 May, 2024 at Wilcox Playa in Arizona with a back up to 12:03am on 21 May, at White Sands Space Harbor or Range Road 26. Mariners operating offshore are advised of potential of falling debris that may present a hazard to vessels in the Pacific Ocean due to space operations. Mariners are advised to avoid the below bounded area and operate in a heightened state of awareness.

#### Hazard Area A:

5:44pm 15 May, 2024 until 6:45pm 15 May, 2024

19-43-00N 125-06-00W

17-22-00N 121-58-00W

03-11-00S 127-21-00W

00-59-00S 140-24-00W

#### Hazard Area B:

1:04am 17 May, 2024 until 2:05am 17 May, 2024

49-12-00N 132-49-00W

47-00-00N 124-15-00W

50-41-00N 170-48-00W

52-03-00N 170-59-00W

53-10-00N 166-40-00W

#### Hazard Area C:

12:13am 20 May, 2024 until 1:14am 20 May, 2024

46-22-00N 129-02-00W

44-00-00N 130-56-00W

50-46-00N 167-28-00W

52-58-00N 167-23-00W

53-28-00N 165-40-00W

#### Hazard Area D:

11:23pm 20 May, 2024 until 12:24 May, 2024

49-12-00N 132-49-00W

47-00-00N 134-15-00W

50-41-00N 170-48-00W

52-03-00N 170-59-00W

53-10-00N 166-40-00W

Mariners are advised to remain clear of these areas for the duration of operations. For more details or comments contact Matt Dulski at 281-483-9112 or Matthew.B.Dulski@nasa.gov.

LNM: 17/24

# CALIFORNIA-USCG-NEW MECHANT MARINER CREDENTIAL

The U.S. Coast Guard announced a new merchant mariner credential (MMC) set to launch on March 1, 2024. This milestone marks the first comprehensive revision of the mariner credential in nearly a decade and is strategically designed to enhance both quality of service and security within the Marine Transportation System (MTS). U.S. Coast Guard Marine Safety Information Bulletin (MSIB) 01-24, New Merchant Mariner Credential Passport Booklet Replacement, has been posted on the DCO's MSIB Site and announced at the National Maritime Center (CG-NMC) Home Page (uscg.mil). Please visit these resources for more information on the credential.

LNM: 09/24

#### LOWER COLORADO RIVER-LAKE HAVASU-MARINE EVENT

NWSRA will be sponsoring Springs Summer Wrap Up on 17-19 May, 2024 from 8:00am until 3:00pm each day. The event will involve water ski racing events with sprint and marathon races. Mariners are requested to transit the area with caution. For more details or comments, contact Michael LaFrenz at 818-613-3704.

LNM: 19/24

#### LOWER COLORADO RIVER-LAUGHLIN-MARINE EVENT

The Avi Resort & Casino will be hosting the Fireworks Over the Colorado River fireworks event on 6 April, May 26, July 4, and September 1, 2024 from 7:00pm to 9:00pm each day in Laughlin, NV. Waterway closures will be in effect from Veterans Bridge to the north end of Avi Resorts Lagoon during the event. Mariners are requested to transit the area with caution. For more details or comments contact David Smith at 702-420-3928.

LNM: 11/24

#### NORTHERN CALIFORNIA- PIONEER CANYON- OCEANOGRAPHIC SURVEY OPERATIONS

SAILDRONE, INC. is conducting offshore oceanographic research and survey testing and will operate unmanned Surface Vehicles (USV's) called SAILDRONE EXPLORER and SAILDRONE VOYAGER from 30 June, 2024 in the area eastbound traffic lane and southbound traffic lane extending out to the Pioneer Canyon Area at:

#### NORTHERN CALIFORNIA- PIONEER CANYON- OCEANOGRAPHIC SURVEY OPERATIONS

37-40-09N 122-46-01W 37-39-34N 122-44-19W 37-13-12N 122- 44-17W 37-25-36N 123-13-15W

The Saildrone Explorer is 23 feet long, 16 feet tall, painted orange with a white all- around light on top and marked SAILDRONE. The SAILDRONE VOYAGER is 33 feet long, 21 feet tall and painted orange or gray with a tri-color light on top. Saildrones will broadcast AIS and travel at a speed up to 5 knots. Mariners are requested to transit the area with caution. For more details or comments contact Saildrone Mission Control at missioncontrol@saildrone.com or 510-722-6070.

Charts: 18640 18650 LNM: 13/24

#### NORTHERN CALIFORNIA-ALCATRAZ ISLAND-MARINE CONSTRUCTION

Manson Construction Co. will be conducting marine construction to the wharf at Alcatraz Island at 37-49-36N 122-25-15W. Construction will begin on 23 January, 2023 and be completed on 04 October, 2025. During construction DB HAGAR will be utilizing divers during low tide. Tug WESTAR will be assisting DB HAGAR and monitoring VHF-FM Chan. 13 and 16. Mariners are requested to transit the area with caution. For more details or comments contact Matt Lehmann at 510-529-1583.

Chart 18653 LNM: 50/22

#### NORTHERN CALIFORNIA-DELTA & RIVERS-AMERICAN RIVER-BRIDGE

CAPITAL CITY HWY (Route 51) BRIDGE-Caltrans is conducting rehabilitation of the bridge until 27 June, 2025. Work will be conducted during daylight hours, 7am to 5:30pm, Monday through Friday, and will include the use of barges, work boats, turbiodity curtains, and access piers. (See AmRiv\_SiltCurtain\_BargeLocation.pdf in the enclosure section.). During the workday, barges can be moved for the safety of navigation with one hour notice to the contractor via VHF-FM CH 16 or by cell at 916-532-8208. Mariners should contact the contractor before transiting the bridge to determine location of turbidity curtains. Barges will be unmanned and moored at their work locations overnight. Each corner of each barge will be lighted at night with steady burning red lights. At least 25 feet of horizontal clearance for navigation will be available at all times. Mariners are requested to transit the area with caution. For further information, contact the Coast Guard Bridge Office at 510-437-3461.

Chart 18662 LNM: 23/22

#### NORTHERN CALIFORNIA-DELTA & RIVERS-MIDDLE RIVER-BRIDGE

CA ROUTE 4-The downriver northeast dolphin has been partially removed, exposing the center steel pile of the dolphin. There is no protection around the steel pile. A red light is mounted atop the steel pile. Mariners are urged to transit the area with caution. For further information contact the Coast Guard Bridge Office at 510-437-3516.

Chart 18661 LNM: 44/23

#### NORTHERN CALIFORNIA-DELTA & RIVERS-NAPA RIVER-BRIDGE

HIGHWAY 37 BRIDGE-Repairs to the damaged east and west side fenders will take place Monday through Friday, during daylight hours, 01 Nov, 2023 through 31 May, 2024. The 188' X 60' crane barge "MORTY" or "KELSO" will be on-site along with the tug "PHYLLIS T" or "BECKY T" and will be moored, with anchors and spuds, in the channel span at various times, upstream and downstream of the bridge, temporarily reducing horizontal clearance of the bridge. During the workday, the barge can be moved for navigational safety if at least a two-hour notice is given to the tug via VHF-FM Channel 13, 14, or 16 or via cell phone at 415-686-9397. After normal working hours, the tug and barge will be moored off-site and the channel span of the bridge will be clear. After hours mariners can call 415-300-5336 or 415-686-3938 to report any discrepancies at the work site. For further information mariners can contact the Coast Guard Bridge Office at 510-437-3461.

Chart 18654 LNM: 42/23

#### NORTHERN CALIFORNIA-DELTA & RIVERS-NAPA RIVER-BRIDGES

- 1. HIGHWAY 37 BRIDGE: All red fender lights, the west red axis light, and the south green center channel light are extinguished.
- 2. BRAZOS BRIDGE: The northeast, southeast, and northwest red axis lights and the southwest red fender light are extinguished.
- 3. HIGHWAY 12/29 BRIDGE: All navigation lights on the bridge are extinguished.
- 4. Estimated time of repair is unknown. For further information contact the Coast Guard Bridge Office at 510-437-3514.

Chart 18654 LNM: 20/24

#### NORTHERN CALIFORNIA-DELTA & RIVERS-OLD RIVER-BRIDGE

CA ROUTE 4 BRIDGE- The bridge rehabilitation project is completed. The drawspan has resumed its drawbridge operation regulations, as listed under CFR 117.183. Any questions, please contact the Coast Guard Bridge Office at 510-437-3461 or by email at D11Bridges@uscg.mil.

Chart 18661 LNM: 19/24

# NORTHERN CALIFORNIA-DELTA & RIVERS-OLD RIVER-BRIDGE

BNSF RAILROAD DRAWBRIDGE–Fender work is being conducted at the bridge, Monday through Saturday, 6 am to 4:30 pm, 25 March, 2024 through 27 September, 2024. A 50' X 80' flexi-float barge and a 50' X 110' material barge will be spudded down at the piers (See BNSF\_OldRiver\_Barge\_Lighting01.pdf in the enclosure section). The material barge will be moored behind the fender system at all times and the flexi-float will be moored against the pier protection being worked in the navigation span. For the safety of navigation, the flexi-float can be moved if 1-hours notice is given to the contractor at 206-391-5461 or 206-450-4639. Mariners are requested to transit the area with caution. For on-site conditions contact the contractor. For further information contact the Coast Guard Bridge Office at 510-437-3515 or D11-SG-M-DPW-Bridges@uscg.mil.

Chart 18661 LNM: 13/24

# NORTHERN CALIFORNIA-DELTA & RIVERS-PETALUMA RIVER-BRIDGE

BLACK POINT RAILROAD BRIDGE- The upstream northeast side fenders are damaged and may not offer adequate protection for the bridge or vessels. Mariners are urged to exercise caution when transiting through the bridge. Estimated time of repairs is unknown. For comments, contact the Coast Guard Bridge Office at (510) 437-3461.

Chart 18654 LNM: 28/23

#### NORTHERN CALIFORNIA-DELTA & RIVERS-SACRAMENTO RIVER-BRIDGE

Page 15 of 32 Coast Guard District 11

#### NORTHERN CALIFORNIA-DELTA & RIVERS-SACRAMENTO RIVER-BRIDGE

RIO VISTA BRIDGE-The upriver and downriver green center channel lights on the lift span are not operational. The center span channel lights show red in all positions, even when the span is in the fully open-to-navigation position. The bridgetender will be able to inform any vessel requesting an opening when the lift span is fully open. Estimated time of repair is unknown. For further information contact the Coast Guard Bridge Office at 510-437-3516.

Chart 18661 LNM: 49/22

#### NORTHERN CALIFORNIA-DELTA & RIVERS-SACRAMENTO RIVER-BRIDGE

RIO VISTA BRIDGE-Wire rope replacement is complete. Continuing rehabilitation of the bridge will require an advance notice from vessels for openings. Therefore, the lift span of the bridge will open on signal if at least 4-hour notice is given to the drawtender at 707-374-2134. For further information contact the Coast Guard Bridge Office at 510-437-3516 or D11Bridges@uscg.mil.

Chart 18661 LNM: 19/24

#### NORTHERN CALIFORNIA-DELTA & RIVERS-SACRAMENTO RIVER-BRIDGE

AVAILABILITY OF PUBLIC NOTICE - An application has been received by the Commander, Eleventh Coast Guard District from the City of Sacramento for a U.S. Coast Guard Bridge Permit for approval to construct the new "C" Street (replacement "I" Street) highway drawbridge across the Sacramento River at mile 59.5, between the cities of West Sacramento, Yolo County and Sacramento, Sacramento County, California (38-35-21.3N, 121-30-21.3W).

The proposed new bridge will have vertical clearances above mean high water of 28.04 feet in the closed-to-navigation position and 81.87 feet in the open-to-navigation position with a horizontal clearance of 282 feet. The proposed new bridge's horizontal clearance will be 146 feet greater than the downriver "I" Street bridge's horizontal clearance. The existing "I" Street drawbridge will remain as a rail bridge.

Public Notice (11-141a), dated May 9, 2024, contains a detailed description of the proposed bridge project, and includes location map and bridge drawings with navigational clearances. Interested parties may access the notice at the following website: https://go.usa.gov/xJ8yw. The public notice may also be obtained by calling the Eleventh Coast Guard District Bridge Office at (510) 437-3515; by writing to Commander (dpw), Eleventh Coast Guard District, Coast Guard Island, Bldg 50-2, Alameda, CA 94501-5100; by email request at D11Bridges@uscg.mil.

Interested parties are requested to express their views, in writing, on the proposed bridge project including its possible impacts to the environment and navigation. Comments will be received for the record at the address given in Public Notice (11-141a) through June 10, 2024. Comments of an environmental nature will be forwarded to the lead Federal agency for action.

Chart 18662 LNM: 19/24

#### NORTHERN CALIFORNIA-DELTA & RIVERS-SACRAMENTO RIVER-BRIDGE

REPLACEMENT BUTTE CITY BRIDGE- Replacement bridge construction continues Monday through Friday during daylight hours until 25 September, 2026. A temporary trestle, along with falsework, has been installed at the bridge site. High flood waters have caused damaged to the temporary trestle. The alternate navigation span during construction has moved from the center of the trestle to the east bank of the river. Mariners are requested to use extreme caution when transiting the construction site. The alternate navigation span will be moved back to its original position once water flows recede, and the trestle can be repaired. For on-scene conditions contact Golden State Bridge, Inc, at 415-720-6577 or 925-260-0403 or Caltrans at 530-941-8272 or 530-682-3931. For further information contact the Coast Guard Bridge Office at 510-437-3461.

LNM: 09/24

# NORTHERN CALIFORNIA-DELTA & RIVERS-SACRAMENTO RIVER-BRIDGE

TOWER BRIDGE-The lift span of the bridge will be secured in the closed-to-navigation position from 7:30 am to 12 Noon on 01 Jun, 2024 for a community event. When closed the bridge provides 29' of vertical clearance above mean high water. Vessels able to transit the bridge while closed can continue to do so at any time. In the event of an emergency, the span can open on signal if at least one hour notice is given to the drawtender. For further information contact the Coast Guard Bridge Office at (510) 219-4366.

Chart 18664 LNM: 14/24

# NORTHERN CALIFORNIA-DELTA & RIVERS-SAN JOAQUIN RIVER-BRIDGE

STOCKTON VIADUCT (I-5) BRIDGE-All navigation lights on the bridge are extinguished. For further information contact the Coast Guard Bridge Office at 510-437-3514.

Chart 18661 LNM: 20/24

# NORTHERN CALIFORNIA-DELTA & RIVERS-SAN JOAQUIN RIVER-BRIDGE

CROWS LANDING ROAD BRIDGE-Replacement of the bridge is ongoing. Work is being conducted Monday through Friday 6am to 4pm until 30 June, 2024. A temporary bridge, with a removable span, is installed to facilitate construction. With the span removed, the temporary bridge will provide, at a minimum, 15ft of horizontal clearance. Temporary falsework has also been installed. The temporary falsework's navigation span will provide 16ft of vertical clearance at Ordinary High Water when the temporary bridge's removable span is removed. Upriver and downriver red channel margin lights and green center channel lights will mark the temporary navigation span at night. To view the temporary navigation span and lighting, see the TemporaryBridge\_FalseworkLighting.pdf enclosure at the end of this notice. Mariners are requested to use extreme caution when transiting the work site. For conditions at the project site, mariners can contact the contractor at 916-869-8210. For further information contact the Coast Guard Bridge Office at 510-437-3461.

LNM: 46/23

#### NORTHERN CALIFORNIA-DELTA & RIVERS-STEAMBOAT SLOUGH-BRIDGE

STEAMBOAT SLOUGH BRIDGE- The southeast red pier light is extinguished. For further information contact the Coast Guard Bridge Office at 510-437-3514.

Chart 18662 LNM: 16/24

# NORTHERN CALIFORNIA-DELTA & RIVERS-THREE MILE SLOUGH-BRIDGE

THREE MILE SLOUGH BRIDGE- The lift span of the bridge will be secured in the closed-to-navigation position from 02 Jan, 2024 through 30 Jun, 2024, to conduct major mechanical and electrical rehabilitation. During the work, the lift span will not be able to open for the passage of vessels. In the closed position the bridge provides 12 feet of vertical clearance at mean high water. Vessels able to pass through the bridge while closed can

Page 16 of 32 Coast Guard District 11

#### NORTHERN CALIFORNIA-DELTA & RIVERS-THREE MILE SLOUGH-BRIDGE

continue to do so at any time. For further information contact the Coast Guard Bridge Office at 571-607-5820.

Chart 18661 LNM: 50/23

#### NORTHERN CALIFORNIA-DELTA & RIVERS-TURNER CUT-BRIDGE

ZUCKERMAN BROTHERS BRIDGE-The retractable span of the bridge is secured in the closed-to-navigation position due to mechanical and electrical issues. When closed the bridge provides 16 feet of vertical clearance at mean high water. Vessels able to transit the bridge while closed can continue to do so at any time. Estimated time of repair, unknown. For further information contact the Coast Guard Bridge Office at 510-467-3516.

Chart 18661 LNM: 25/23

#### NORTHERN CALIFORNIA-FORT BRAGG-BUOY DEPLOYMENT

Oneka Technologies will deploy two wave monitoring research buoys on 07 October, 2023 near Fort Bragg, CA with the characteristics of FI Y 2.5s at 39-26-38.26N 123-49-27.48W and 39-26-36.71N 123-49-23.20W. RV SCULLY will be deploying the buoys and will be monitoring VHF-FM Chan. 16. The buoys will be deployed until 10 July, 2025. Mariners are requested to transit the area with caution. For more details or comments contact Jeff Williams at 707-974-0917.

Chart 18620 LNM: 40/23

#### NORTHERN CALIFORNIA-HUMBOLDT HARBOR & BAY- DREGING OPERATIONS

The Corps of Engineers will be conducting dredging operations from approximately 22 April, 2024 through 31 May, 2024 in the Federally authorized Navigation Channels. The Government Hopper Dredge ESSAYONS will be performing annual maintenance dredging on the Bar & Entrance and Middle Ground Channels. The vessel YAQUINA will be working in Interior Channels, which include North Bay, and Eureka. Disposal will be at the designated offshore Humboldt Open Ocean Disposal Site (HOODS). Mariners are requested to transit the area with caution. Vessels will be monitoring VHF-FM Chan. 16. For more details or comments contact, YAQUINA'S Master at 541-974-7596 or 541-974-4418 or ESSAYON'S Master at 503-808-5035 or 503-808-4990.

Charts: 18650 18655 18656 LNM: 16/24

#### NORTHERN CALIFORNIA-HUMBOLDT-NAVIGATION OBSTRUCTION

Humboldt Bay Light 9 (LLNR 8195.1) is damaged and an obstruction to navigation. The 60 ft single steel pile is at a 60-degree angle to the East. The top 5ft X 5ft cage is missing and the pile is visible at a negative low tide. At high tide the pile is not visible. Mariners are requested to transit the area with caution. For more details or comments contact Sector San Francisco Waterways Management Division at SFWaterways@uscg.mil.

Chart 18010 LNM: 20/24

#### NORTHERN CALIFORNIA-HUMBOLDT-WIND ENERGY PROJECT

The Humboldt Wind Energy Area includes the joint Fisheries Communication Plan developed by RWE and Vineyard Offshore to inform and guide communications between leaseholders in the Humboldt Wind Energy Area located 17-29 nautical miles off the coast of Humboldt, the fishing industry, and other marine users. The current version of this Plan, along with all subsequent revisions, will be available on the Companies' websites. RWE: https://americas.rwe.com/-/media/RWE/RWE-USA/documents/rwe-vineyard-offshore-joint-fcp.pdf. Vineyard Offshore: https://www.vineyardoffshore.com/california. Please provide any feedback on this plan via email to Rick Robins at rick.robins@rwe.com 757-876-3778 or Lucia Ordonez at lordonez@vineyardoffshore.com 707-572-9011.

Chart 18620 LNM: 06/24

#### NORTHERN CALIFORNIA-MONTEREY BAY-BUOY DEPLOYMENT

University of California Santa Barbara has deployed research Wave Buoy Station CDIP 266 in position 36-50-41N 121-49-28W with characteristics of a flashing yellow light every 5 seconds. Mariners are requested to transit the area with caution. For more details or comments contact University of California Santa Barbara at 858-534-3032 or admin@cdip.ucsd.edu.

Chart 18685 LNM: 17/23

#### NORTHERN CALIFORNIA-MONTEREY- WAVEGLIDER DATA COLLECTION

The Monterey Bay Aquarium Research Institute (MBARI) will be conducting 24/7 autonomous, unmanned maritime vehicle operations of two Liquid Robotics, Inc. Wavegliders from 25 January, 2024 until 31 December, 2024 between latitudes 36-18-00N and 37-12-00N and will extend shoreward from as far west as 122-58-35W longitude. Operations consist of scientific ocean data collection. Wave Glider carries no fuel, lubricants, or hydrocarbons, is wave powered, remotely attended from MBARI, moving at speeds of ~1kt, and designed to give way or part if encountered by a vessel. It is approximately 8' x 2' (surfboard size), yellow/copper in color, with a contact plaque and mast extending 1 meter above the water surface supporting a flag. Mariners are advised to use caution when transiting the area. For further information, authorities and mariners can contact MBARI at 831-775-1700, waveglider@listserver.mbari.org , or Liquid Robotics 24/7 WGOC Operations at 888-574-4574 or 408-636-4205.

Chart 18685 LNM: 05/24

#### NORTHERN CALIFORNIA-NAPA- DIRECTIONAL DRILLING OPERATION

PG&E will be conducting horizontal directional drilling operations below the Napa River to install a pipeline crossing in Napa at 38-14-30N 122-17-10W from 22 April, 2024 until 31 October, 2024. Construction equipment will be staged on land above the adjacent shorelines. Mariners are requested to transit the area with caution. For more details or comments contact Garrett Pon at 925-658-0672.

Chart 18654 LNM: 11/24

#### NORTHERN CALIFORNIA-OAKLAND INNER HARBOR-BRIDGE

PARK STREET BRIDGE - Due to electrical/electronic issues the Alameda leaf of the bridge will open for the passage of vessels unless the approaching vessel requests a full opening of both the Oakland and Alameda leafs. The opening of both leafs is being done manually and will take an additional 10-15 minutes to open after the drawtender receives an opening request. When the Alameda leaf is open and the Oakland leaf closed, the bridge provides 93 feet of horizontal clearance from the end of the Oakland leaf to the tip of the Alameda leaf. For further information contact the Coast Guard Bridge Office at 510-219-4366.

Chart 18649 LNM: 20/24

#### NORTHERN CALIFORNIA-OAKLAND INNER HARBOR-BRIDGE

FRUITVALE AVE RAIL BRIDGE-The lift span of the rail bridge is kept in the partially opened position providing 80 feet of vertical clearance at mean

Page 17 of 32 Coast Guard District 11

#### NORTHERN CALIFORNIA-OAKLAND INNER HARBOR-BRIDGE

high water. The lift span has been repaired and can be raised to its fully upon position upon request from the Fruitvale Highway bridge operator. When the lift span of the railroad bridge is in the partially open position and the bascule span of the adjacent highway bridge is in the closed position, the lift span will show two red 180-degree center span lights on the upstream and downstream lower edge of the span. When the bascule span of the highway bridge is in the fully opened position, the lift span of the railroad bridge will show two 360-degree green lights, providing a range for the centerline of the channel between both highway and railroad bridges. For further information contact the Coast Guard Bridge Office at 510-437-3516.

Chart 18649 LNM: 25/23

#### NORTHERN CALIFORNIA-OAKLAND-MARINER OPERATIONS

The Dutra Group will be conducting marine operations for the emergency pier rehabilitation occurring at the Oakland Airport ALSF Pier from 19 April, 2024 until 7 December, 2024. A flexi Barge along with a tugboat and small skiff will be anchored near the pier along with being tied to it. The Barges will be spudded in with flashers on all corners along with all other marine equipment, the upstream and downstream corners of each barge will be lighted at night with steady burning red lights and will be monitoring VHF-FM Chan. 9, 16 & 68A. Mariners are requested to transit the area with caution. For more details or comments contact Lucas Walker at 707-378-3822.

Chart 18650 LNM: 16/24

#### NORTHERN CALIFORNIA-OFFSHORE PT MONTARA-SUVERY OPERATIONS

SAILDRONE, INC. in collaboration with NOAA's National Data Buoy Center (NDBC), is conducting surveys at 37-21-21N 122-52-51W with an Uncrewed Surface Vehicle (USV), called a "SAILDRONE EXPLORER". This vehicle will remain on station from 31 August, 2023 util 31 August, 2024. Saildrone vehicles are 23 feet in length, orange in color, have a white all around light on top of the wing and are marked "SAILDRONE". The vehicle will have limited maneuverability during survey operations. Mariners are requested to remain greater than 500 meters away from the research equipment and to transit the area with caution. For more details or comments contact Saildrone at 510-722-6070 or missioncontrol@saildrone.com.

Charts: 18680 18700 LNM: 36/23

#### NORTHERN CALIFORNIA-OLD RIVER-HAZARD TO NAVIGATION

The Coast Guard has received a report of downed powerlines in Old River from Mandeville Island to Webb Tract. The downed powerlines have been cut by PG&E and remain laying on the bottom of Old River. Mariners are recommended to avoid anchoring in the area and transit the area with caution. For details or comments contact Coast Guard Sector San Francisco Waterways at 510-612-9729.

Chart 18661 LNM: 01/23

#### NORTHERN CALIFORNIA-OYSTER COVE MARINA-BUOY DEPLOYMENT

Kilroy Realty has deployed two buoys at the entrance to Oyster Cove Marina at

37-40-03.09N 122-23-13.04W

37-40-03.05N 122-23-12.61W

Both buoys are white 36" cylinders with orange retroreflective bands and an orange diamond marked "Danger Barrier Marina Closed". Both buoys are lit at night with a yellow flashing light flashing once every 4 seconds, FI Y4s. Between the break wall and the pier there is a white line with small floats connected to both buoys. Mariners are advised to use caution in the area to avoid entanglement. For comments or details, contact Travis Lund at 510-419-2392.

Chart 18650 LNM: 48/23

#### NORTHERN CALIFORNIA-PACIFICA-BUOY DEPLOYMENT

Environmental Science Associates has deployed a private aid approximately 0.85 miles offshore of the Pacifica Municipal Pier at 37-37-5N 122-30-37W for the collection of wave and water level information from 7 September, 2023 to 8 August, 2024. A 23' North River dory boat will be monitoring VHF-FM Chan. 16. For more information or comments contact, Damien Kunz at 805-252-9895.

Chart 18680 LNM: 37/23

# NORTHERN CALIFORNIA-PIGEON POINT-TEMPORARY DISESTABLISHMENT

The U.S. Coast Guard has temporarily disestablished the light on Pigeon Point Light (LLNR 320) for approximately 18 months due to planned maintenance. The aid is in position 37-10-54.281N, 122-23-38.253W. Direct any questions or comments regarding this project to Roger Wykle at rwykle@sustainable-group.com or (925) 899-9721.

Chart 18022 LNM: 08/24

#### NORTHERN CALIFORNIA-REDWOOD CITY-DREDGE OPERATIONS

HME Construction, Inc will be conducting dredge operations in the Redwood City Shipping Channel at 37-32-51N 122-11-39W from 8 March, 2024 until 19 May, 2024, 24hrs a day. Clamshell Dredge SEAHORSE, assist boat DOUGLAS, tug ARTHUR, and 3 dump scows will be monitoring VHF-FM Chan. 13,14 and 67. All dredged materials will be disposed of at SF-11 and DODS disposal sites. Mariners are requested to transit the area with caution. For more details or comments contact Justin Bay at 360-904-2978.

Charts: 18649 18653 18680 LNM: 08/24

#### NORTHERN CALIFORNIA-SACRAMENTO RIVER-REDUCED VERTICAL CLEARANCE

Overhead power cables upstream of Sacramento River at 38-03-54N 121-47-09W have a reported reduced vertical clearance to 119.5'.

LNM: 22/16

## NORTHERN CALIFORNIA-SAN FRANCISCO BAY-BRIDGE

SAN MATEO-HAYWARD BRIDGE-Work continues on the causeway portion of the bridge, east of pier 38, 0700 to 1530, Monday through Friday, until 31 May, 2024. Various size barges will be used during the project, the largest being a 100' X 20' flexifloat barge. During the workday, barges will either be spudded down or tied to the bridge piers, no anchors or anchor line will be utilized. After regular working hours the unmanned barge will be left on-site. For the safety of navigation, the barges can be moved with one-hour advance notice. For conditions at the bridge mariners can contact Golden State Bridge, Inc., on VHF-FM Marine Radio Channels 13, 14, and 16 or by cell phone at 707-246-0725, 925-260-2104, or 925-382-7288. For more details or comments contact the Coast Guard Bridge Office at 510-437-3515.

LNM: 07/24

#### NORTHERN CALIFORNIA-SAN FRANCISCO BAY-BRIDGE

GOLDEN GATE BRIDGE-Three 54' temporary under deck platforms; one 125' and one 1725' north of the south tower; and one 2125' south of the north tower have been installed at the bridge. Temporary platforms reduce vertical clearance at the bridge by no more than 14'. The bridge's maintenance travelers are in use during the project and will remain outboard of the furthest north and furthest south temporary platforms. The temporary platforms and maintenance travelers are lighted at night with all-round red lights (see PlatformLighting\_GG\_Bridge\_24Apr24.pdf at the end of this notice). For navigational safety the maintenance travelers can be moved by contacting the Golden Gate Bridge at 415-923-2220. Work is being conducted Monday through Saturday, 0700-1700 and 2100-0500. For conditions at the bridge, mariners can contact the contractor at 415-716-0384. For more details or comments contact the Coast Guard Bridge Office at 510-437-3516.

Chart 18649 LNM: 17/24

#### NORTHERN CALIFORNIA-SAN FRANCISCO BAY-BRIDGE

WEST SPAN SAN FRANCISCO/OAKLAND BAY BRIDGE-During periods of rain, the operation of the navigation lights and fog signals on the bridge are unreliable and may be extinguished. Investigations to determine the cause of the unreliability of the lights and signals, and plans to repair, are in the works. Mariners should exercise caution when transiting the bridge until the navigation lights and fog signals are once again reliable. Report outages of the navigation lights and the fog signals to the U.S. Coast Guard at 510-219-4366.

Chart 18650 LNM: 52/23

#### NORTHERN CALIFORNIA-SAN FRANCISCO BAY-DETERIORATING CONCRETE PILINGS

Deteriorating concrete pilings above and below the waterline are present in the vicinity of the south edge of Southampton Shoal Light (LLNR 5480). Mariners are requested to transit the area with caution. For more details or comments contact LT Miranda Brumbaugh at 510-437-2978 or Miranda.E.Brumbaugh@uscq.mil.

Chart 18649 LNM: 23/15

#### NORTHERN CALIFORNIA-SAN FRANCISCO BAY-DREDGING OPERATIONS

The Corps of Engineers will be conducting dredging operations from approximately during the time from 27 May, 2024 through 20 June, 2024 in the Federally authorized Navigation Channel. The Government Hopper Dredge "ESSAYONS" will be performing annual maintenance dredging in the S.F. Main Ship (Bar) Channel with disposal at OBDS (Ocean Beach Demonstration Site), and SF-8 (San Francisco Bar Channel Disposal Site) as a backup site, conducting near-shore disposal approximately 1-1/2 miles off San Francisco's Ocean Beach to demonstrate the beneficial use of dredged material for beach nourishment. OBDS is bounded by

NAD 83 Coordinates 37-44-10N 122-30-46W

37-42-58N 122-30-47W

37-42-59N 122-31-59W

37-44-10N 122-31-59W

SF-8 is bounded by

NAD 83 Coordinates

37-44-55N 122-37-22W 37-45-45N 122-34-28W

37-45-45N 122-34-28V

37-44-24N 122-37-10W

37-45-15N 122-34-16W

Occupying an area slight greater than 15,000 feet X 3,200 feet, or about 1033 acres.

Vessels will be monitoring VHF-FM Chan. 13 & 16. Mariners are requested to transit the area with caution. For more detail or comments contact D/V ESSAYONS (503) 808-5035 or (503) 808-4990.

Charts: 18649 18650 LNM: 20/24

#### NORTHERN CALIFORNIA-SAN FRANCISCO BAY-OCEANOGRAPHIC SURVEY OPERATIONS

SAILDRONE, INC. is conducting oceanographic survey operations and will operate Unmanned Surface Vehicles called SAILDRONE EXPLORER and SAILDRONE VOYAGER until 30 June, 2024. The operations will be conducted 0.8 nm South of General Anchorage 9 in San Francisco Bay and bounded by the following coordinates:

Area 1:

37-44-30N 122-18-46W

37-43-47N 122-17-53W

37-43-16N 122-18-26W

37-44-01N 122-19-22W

Area 2:

37-42-13N 122-18-26W

37-42-41N 122-17-19W

37-41-45N 122-16-34W

37-41-11N 122-17-45W

The Saildrone Explorer is 23 feet long, 16 feet tall, painted orange with a white all- around light on top and marked SAILDRONE. The Saildrone Voyager is 33 feet long, 21 feet tall and painted orange or gray with a tri-color light on top. Saildrones will broadcast AIS and travel at a speed up to 5 knots. Mariners are requested to transit the area with caution. For more details or comments contact Saildrone Mission Control at missioncontrol@saildrone.com or 510-722-6070.

Charts: 18640 18650 LNM: 13/24

#### NORTHERN CALIFORNIA-SAN FRANCSICO BAY-BRIDGE

WEST SPAN SAN FRANCISCO/OAKLAND BAY BRIDGE-Maintenance travelers will be in use in the D-E span from 8:00am to 2:00pm, 21-23 May, 2024. For the safety of navigation, the traveler can be moved out of the channel with a 2-hour advance notice. Mariners can call the Caltrans crew aboard the traveler at 916-926-3920, 510-512-3164 or 510-390-4125 to ascertain the location of the traveler and request it be moved out of the channel. For further information, contact the Coast Guard Bridge Office at 510-219-4366.

Chart 18649 LNM: 20/24

#### NORTHERN CALIFORNIA-SAN JOAQUIN RIVER-MARINE OPERATIONS

The Dutra Group will be conducting marine operations from 1-15 May, 2024 operating 24 hours a day, 7 days a week along the landside of Reclamation District 2074 levees facing the San Joaquin River. Standby support by the Crane Barge TM20 ( $50' \times 150'$ ) equipped with a crawler dragline, along with a tugboat and material barge, will be utilized on the standby support and monitoring VHF-FM Chan. 9, 16 & 68A. Mariners are requested to transit the area with caution. For more details or comments contact Chris Milam at 415-218-6739.

Chart 18661 LNM: 17/24

#### NORTHERN CALIFORNIA-SAN LEANDRO BAY-BRIDGE

BAY FARM ISLAND HIGHWAY AND PEDESTRIAN BRIDGES-The pier protection system at the bridges have deteriorated and may not offer adequate protection for the bridges as well as vessels transiting the bridge. Mariners are urged to transit both bridges with caution. The bridge owner is in the process of designing a replacement pier protection system. For more details or comments contact the Coast Guard Bridge Office at 510-437-3514.

Chart 18649 LNM: 31/22

#### NORTHERN CALIFORNIA-SAN LEANDRO-SUBMERGED VESSEL

A partially capsized and submerged 40 foot twin masted sailing vessel at the entrance to San Leandro Marina at approximate coordinates 37-41-40N 122-11-37W. San Leandro Public works will be contracting removal of the vessel. To report updates or request additional information please contact Sector San Francisco Waterways Management Division at SFWaterways@uscg.mil.

Chart 18650 LNM: 09/24

#### NORTHERN CALIFORNIA-SAN LEANDRO-SUBMERGED VESSEL

A fully submerged 16FT ski boat near San Leandro Marina in position 37-41-22N 122-11-31W. Mariners are requested to transit the area with caution. For more details or comments, contact Sector San Francisco Waterways Management Division at SFWaterways@uscg.mil.

Chart 18650 LNM: 19/24

#### NORTHERN CALIFORNIA-SAN LORENZO RIVER-BRIDGE

LAUREL STREET BRIDGE- Work will resume for the installation of a new water conveyance pipeline. To conduct the work, a bucket truck on the bridge deck will be utilized to suspend a mobile platform from the side of the bridge, vertical clearance will be reduced by 6-feet. Work will take place Monday through Friday, 7:00am to 4:30pm, from 01 September, 2023 through 31 May, 2024. There will be no in-water work or equipment used during this project. Mariners are urged to use caution while transiting the bridge. For further information contact the Coast Guard Bridge Office at 510-437-3515.

Chart 18685 LNM: 50/23

# NORTHERN CALIFORNIA-SAN PABLO BAY-BUOY DEPLOYMENT

US Army Corp of Engineers have deployed 3 meteorological recording stations in the San Pablo Bay area in the following coordinates:

38-04-32N 122-20-41W

38-01-51N 122-18-43W

37-52-39N 122-20-22W

For more details or comments contact Justin Yee at 415-503-6788.

Chart 18654 LNM: 31/23

#### NORTHERN CALIFORNIA-SANTA CRUZ-HAZARDOUS AND SHOALING

The Santa Cruz Harbor federal navigation channel is shallow, with shoaling extending across the entrance. Breaking waves across the entrance may occur at all tides. Mariners are advised to use extreme caution when transiting the entrance and to check the latest sounding in-advance. The latest sounding is available on the Port District's website www.santacruzharbor.org. For more details or comments, contact LT William Harris at 415-399-7443.

Chart 18685 LNM: 05/24

#### NORTHERN CALIFORNIA-SOQUEL COVE-MARKED ANCHOR CHAIN

USCGC ALDER was unable to retrieve one of their anchors due to a mechanical issue. The anchor and chain were cut and marked with a round neon orange fender in position 36-57-41N 121-56-18W in Soquel Cove approximately 1NM offshore from Capitola, CA. Mariners are requested to transit the area with caution until the anchor and chain is retrieved. For more details or comments contact SFWATERWAYS@uscg.mil.

Chart 18685 LNM: 17/24

## NORTHERN CALIFORNIA-STEAMBOAT SLOUGH-SUBMERGED VESSEL

The Coast Guard received a report of a submerged 16' vessel north of Steamboat Slough at 38-11-21N 121-39-60W and is not visible from the waterline. There are no salvage plans at this time. Mariners are requested to transit the area with caution. For more details or comments contact USCG Sector San Francisco Waterways at 415-399-7443 or SFWaterways@uscg.mil.

Chart 18661 LNM: 09/24

# NORTHERN CALIFORNIA-STOCKTON & TRACY-MARINE CONSTRUCTION

California Department of Water Resources (DWR) will be conducting marine construction of temporary barriers from 1 May, 2024 until 30 November, 2024 at Middle River in position 37-53-14N 121-28-56W, Old River in position 37-48-37N 121-32-34W, and Grant Line Canal in position 37-49-12N 121-26-54W. DWR is continuously monitoring hydrologic conditions and will send an updated notification if the start date or any major change occurs. Mariners are requested to transit the area with caution. For more details or comments contact, Karen Tolentino at 916-820-7683 or Karen. Tolentino@water.ca.gov.

Chart 18663 LNM: 18/24

# NORTHERN CALIFORNIA-VENICE ISLAND LEVEE-MARINE OPERATIONS

The Dutra Group will be conducting marine operations for the emergency levee rehabilitation occurring along the west side of Venice Island levee facing the San Joaquin River from 17 April, 2024 until 31 May, 2024. The Crane Barge TM20 (dim. 50'x150') equipped with an Excavator along with a tugboat will be spudded in with flashers on all corners along with all other marine equipment and will be monitoring VHF-FM Chan. 9, 16 & 68A.

Page 20 of 32
Coast Guard District 11

#### NORTHERN CALIFORNIA-VENICE ISLAND LEVEE-MARINE OPERATIONS

Mariners are requested to transit the area with caution. For more details or comments contact Lucas Walker at 707-378-3822.

Chart 18661 INM: 16/24

#### NOTHERN CALIFORNIA-PILLAR POINT-BUOY DEPLOYMENT

Sofar Ocean has deployed a research buoy approximately 1.4nm West of Pillar Point CA, in position 37-30-00.90N 122-31-57.68W. The buoy is a 15" diameter yellow sphere with a yellow light flashing every 2.5 seconds, Fl Y2.5s. For further comments or details contact Ciara Dorsay at 941-961-

Chart 18680 LNM: 50/23

#### NOTHERN CALIFORNIA-TRINIDAD-BUOY DEPLOYMENT

AXYS Technologies Inc. has deployed a research buoy approximately 24NM West of Trinidad CA, in position 41-05-47.4N 124-41-17.2W. The buoy is a 12' tall yellow buoy with an amber light flashing every 4 seconds, FI Y4s. Mariners are requested to transit the area with caution. For further comments or details contact Max Bottoni at 250-217-4087.

Chart 18600 LNM: 19/24

#### SOUTHERN CALIFORNIA- CAMP PENDLETON-UNDER WATER TRAINING

The USMC will be conducting small underwater detonation for training on 9 July, 2024 from 7:30am until 5:00pm at 33-13-52N 117-26-24W. An exclusion zone of 500-meters is requested to keep clear of all boat traffic and visible sea life prior to detonation. Vessels will be monitoring VHF-FM Chan. 69. Mariners are requested to transit the area with caution. For more details or comments contact Manual Martinez at Courture at 619-455-2619 or manuel.o.martinez1@usmc.mil.

Chart 18744 LNM: 18/24

# SOUTHERN CALIFORNIA- OFFSHORE CATALINA ISLAND- AUTONOMOUS UNDERWATER VEHICLE OPERATIONS

Boeing will be conducting autonomous underwater vehicle operations from 22 January through 30 September 2024.

OPAREA 1:

33-42-25N 118-19-55W

33-39-47N 118-21-36W 33-41-13N 118-24-40W

33-43-48N 118-22-48W

OPAREA3:

33-26-34N 118-26-55W

33-25-33N 118-23-59W

33-25-36N 118-21-19W

33-29-15N 118-18-36W

33-31-35N 118-23-31W

33-28-11N 118-26-55W

M/V AMERICAN ISLANDER will be monitoring VHF-FM Chan. 13, 14 & 16. Mariners are requested to transit the area with caution. For more details or comments, contact Sector Los Angeles/ Long Beach at 310-521-3860.

Chart 18740 LNM: 03/24

#### SOUTHERN CALIFORNIA- SAN LUIS HARBOR-DREDGING OPERATIONS

The U.S. Army Corps of Engineers will be conducting dredging operations from 23 February, 2024 until 31 August, 2024 at Port San Luis Harbor. A land-based crane with 50HP Toyo Submersible pump will conduct every week day during daylight hours. If the crane is next to the water, it should be assumed that dredging operations are underway. Mariners are requested to transit the area with caution. For more details or comments contact Natalie Teeter at 805-595-5431 or nataliet@portsanluis.com.

Chart 18703 LNM: 07/24

## SOUTHERN CALIFORNIA-CAMP PENDELTON-BUOY DEPLOYMENT

Scripps Waverider CDIP Lighted Research Buoy 264 has been deployed 1.4 NM southwest of Red Beach, Camp Pendelton CA in position 33-17-23.8N 117-30-00.5W. The buoy is operated by Scripps Institute of Oceanography and is 3-foot diameter sphere with an attached telemetry whip antenna and a nighttime yellow color warning flashing light. The light timing sequence is a series of 5 flashes at 1-second intervals with a period of 20 seconds between each series. Visual range is one kilometer. The buoy is painted yellow and marked "Wave Buoy" with the phone number 858-534-3032. For further comments or details contact James Behrens at 858-534-3032.

LNM: 43/23

# SOUTHERN CALIFORNIA-CHANNEL ISLANDS TO SAN DIEGO-OCEANOGRAPHIC RESEARCH

Saildrone, INC. is conducting Uncrewed Surface Vehicle(USV) operations called SAILDRONE Voyager from 10 February, 2024 until 31 July, 2024 around the Channel Islands, Gulf of Santa Catalina, and San Diego. The SAILDRONE VOYAGER is 10 meters in length, 6.4 meters tall, gray in color, has a tricolor light on top on the wing and is marked SAILDRONE. Mariners are requested to transit the area with caution. For more details or comments, contact Saildrone Mission Control at missioncontrol@saildrone.com or 510-722-6070.

Charts: 18720 18740 18765 LNM: 06/24

#### SOUTHERN CALIFORNIA-EL SEGUNDO-BUOY REPLACEMENT

Chevron has replaced a weather buoy in position 33-54-30N 118-27-09W with a similar yellow buoy with characteristics of a flashing vellow light every 3 seconds. Mariners are requested to transit the area with caution. For more details or comments contact Chevron at 310-615-5735 or cscesmtsmm@chevron.com.

Chart 18744 LNM: 17/23

# SOUTHERN CALIFORNIA-LA/LB HARBOR-CERRITOS CHANNEL-BRIDGE

HENRY FORD (BADGER AVE) BRIDGE-The Port of Los Angeles is proposing to conduct maintenance on the bridge. During the work the lift span will be secured in the closed to navigation position from 6:00am to 8:00pm, 11-14 June, 2024 and from 6:00am to 6:00pm, 17-18 June, 2024 for a total of 6 days. In the event of an emergency, the span can open on signal if a 30-minute advance notice is given to the drawtender. This schedule

Page 21 of 32 Coast Guard District 11

#### SOUTHERN CALIFORNIA-LA/LB HARBOR-CERRITOS CHANNEL-BRIDGE

is tentative and may change. Mariners can comment on the proposed temporary schedule change by contacting the Coast Guard Bridge Office by telephone at 510-219-4366 or by email at D11Bridges@uscg.mil. Comments will be received through 17 May, 2024.

Chart 18749 LNM: 19/24

#### SOUTHERN CALIFORNIA-LEUCADIA STATE BEACH-BUOY DEPLOYMENT

Scripps Waverider CDIP Lighted Research Buoy 262 has been deployed 0.7 NM west of Leucadia State Beach, Encinitas CA in position 33-03-43.5N 117-18-50.7W. The buoy is operated by Scripps Institute of Oceanography and is 3-foot diameter sphere with an attached telemetry whip antenna and a nighttime yellow color warning flashing light. The light timing sequence is a series of 5 flashes at 1-second intervals with a period of 20 seconds between each series. Visual range is one kilometer. The buoy is painted yellow and marked "Wave Buoy" with the phone number 858-534-3032. For further comments or details contact James Behrens at 858-534-3032.

Chart 18774 LNM: 43/23

#### SOUTHERN CALIFORNIA-LONG BEACH-MARINE CONSTRUCTION

Environmental Construction, Inc. will be conducting marine construction from 13 May, 2024 until 30 September, 2024 at the Alamitos Bay Pump Station in Long Beach at 33-45-10N 118-07-44W. Mariners are requested to transit the area with caution. For more details or comments contact Jacob Hanson at 916-740-9346.

Chart 18746 LNM: 17/24

#### SOUTHERN CALIFORNIA-LONG BEACH-MARINE CONSTRUCTION

GP POLB will be conducting marine construction from 27 November, 2023 until 30 May, 2024 at 33-46-10N 118-12-45W. DB VULCAN and DB VALKYRIE will be monitoring VHF-FM Chan. 13, 16 & 66. Mariners are requested to transit the area with caution. For more details or comments contact Bryan Haynes at 562-762-5394.

Chart 18749 LNM: 47/23

#### SOUTHERN CALIFORNIA-LOS ANGELES-MARINE CONSTRUCTION

The Reyes/Larison Joint Venture (RLJV) will be conducting marine construction from 28 December, 2023 until 3 January, 2025 at The Port of Los Angeles Berths 168, 176-182 at 33-45-38N 118-15-40W. T/B PATCONA II/LARCONA, T/B DURANGO, DB VENTURA, DB LONG BEACH, DB LOS ANGELES, work skiffs and work barges will be monitoring VHF-FM Chan. 13 & 65. Mariners are requested to transit the area with caution. For more details or comments, contact Alex Lopez 909-270-6343.

Charts: 18746 18749 LNM: 14/24

#### SOUTHERN CALIFORNIA-LOS ANGELES-MARINE CONSTRUCTION

Kinnetic Environmental, Inc and Diaz/Yourman, Inc will be conducting marine operations from 13-24 May, 2024 near Los Angeles River Estuary Channel. R/V DW HOOD and 17' Boston Whaler skiff will be monitoring VHF-FM Chan. 16 and will conduct subsurface marine operations consisting of sediment core sampling. The vessel will anchor for periods up to one hour to collect sediment core samples in the approach channel 300 to 600 yards outside the Queen's Gate entrance as well as the upper and lower LA River Estuary Channel and sand trap. Mariners are requested to transit the area with caution. For more details or comments contact Spencer Johnson at 831-750-8806.

Chart 18740 LNM: 18/24

# SOUTHERN CALIFORNIA-LOS ANGELES/LONG BEACH HARBOR-BRIDGE

VINCENT THOMAS BRIDGE-A 180 ft temporary maintenance platform continues to move west from the east tower. The platform reduces vertical clearance of the bridge by 5.5 ft. It is anticipated the temporary platform will arrive at the east edge of the shipping channel in summer of 2024. The upstream and downstream corners and every 50' along the upstream and downstream side of the platform is lighted at night with steady burning red lights (see V\_Thomas\_Platform\_Lighting1.pdf at the end of this notice). Work will take place during daylight hours, Monday through Friday. For conditions at the bridge mariners can contact 213-479-4138, 213-479-1144 or 310-261-9552. For more details or comments contact the Coast Guard Bridge Office at 510-437-3516.

Chart 18749 LNM: 30/22

#### SOUTHERN CALIFORNIA-MORRO BAY-DREDGING OPERATIONS

The U.S. Army Corps of Engineers will be conducting dredging operations from 8 May, 2024 until 4 June, 2024 at the Morro Bay Harbor with operations 24 hours a day, 7 days a week. Buoys 4, 4A, 5, 6, 7 & 8 will be removed during the dredging operations. H/D YAQUINA (AEPD) will be monitoring VHF-FM Chan. Mariners are requested to transit the area with caution. For more details or comments contact the Corp of Engineers Los Angeles District at 213-452-4026.

Chart 18703 LNM: 19/24

#### SOUTHERN CALIFORNIA-MORRO BAY-MARINE CONSTRUCTION

Associated Pacific Constructors, Inc. will be conducting marine construction from 8 April, 2024 until 8 June, 2024 at Inner Harbor Morro Bay at 35-21-56N 120-51-13W during daylight hours. C/B MERI will be monitoring VHF-FM Chan. 16. Mariners are requested to transit the area with caution. For more details or comments contact Associated Pacific Constructors, Inc. at 805-234-5055.

Chart 18022 LNM: 13/24

#### SOUTHERN CALIFORNIA-MORRO BAY-WIND ENERGY PROJECT

Equinor Wind US LLC, leaseholder for the Bureau of Ocean Energy Management Lease Area OCS-P 0563, has developed a Fisheries Communication Plan (FCP) which is available for public comment. The FCP overviews the plan for engagement with the region's fishing community during development of the Equinor California Offshore Wind Project. The FCP is available at www.equinorcalifornia.com. Comments on the plan, and any questions about the project, can be sent to Elizabeth Marchetti at emarc@equinor.com or 401-954-2902.

Chart 18700 LNM: 46/23

# SOUTHERN CALIFORNIA-MORRO BAY-WIND ENERGY PROJECT

The Morro Bay Wind Energy Area includes the Even Keel Wind Project as one of the three leaseholders. EKW is providing their Final Fisheries Communication Plan that can be accessed at Even Keel Wind Project website https://evenkeelwind.invenergy.com/documents this Plan is a living document that will continue to be updated as needed. Please provide any feedback on this plan via email to Laura.Casali@stantec.com.

Page 22 of 32 Coast Guard District 11

#### SOUTHERN CALIFORNIA-MORRO BAY-WIND ENERGY PROJECT

Chart 18700 LNM: 44/23

#### SOUTHERN CALIFORNIA-OFFSHORE DEL MAR-OCEANOGRAPHIC OPERATIONS

The Scripps Institution of Oceanography research vessel ROBERT GORDON SPROUL (Call Sign WSQ-2674) will conduct surface to floor oceanographic operations 16-17 May, 2024 in in vicinity of the following waypoints:

32-55-48N 117-19-00W 32-55-48N 117-19-00W 32-55-44N 117-18-54W 32-38-44N 117-14-48W 32-38-49N 117-30-00W 32-40-11N 117-19-30W

The exact timing and location of each station will depend on operational concerns and weather conditions. During over-the-side operations, vessel will be restricted in ability to maneuver; all traffic requested to give ROBERT GORDON SPROUL a wide berth. R/V ROBERT GORDON SPROUL will monitor VHF-FM Chan. 13 & 16. Mariners are requested to transit the area with caution. For more details or comments contact Heather Galiher at 858-226-8761.

Chart 18765 LNM: 19/24

#### SOUTHERN CALIFORNIA-OFFSHORE LONG BEACH-OCEANOGRAPHIC

The Scripps Institution of Oceanography research vessel ROBERT GORDON SPROUL (Call Sign WSQ-2674) will conduct surface to floor oceanographic operations 19-23 May, 2024 in vicinity of the area bound by the following waypoints:

33-43-52N 118-43-30W

33-35-10N 118-47-02W

33-29-20N 118-21-32W

33-37-37N 118-21-14W

The exact timing and location of each station will depend on operational concerns and weather conditions. During over-the-side operations, vessel will be restricted in ability to maneuver; all traffic requested to give ROBERT GORDON SPROUL a wide berth. R/V ROBERT GORDON SPROUL will monitor VHF-FM channels 13 & 16. Mariners are requested to transit the area with caution. For more details or comments, contact Heather Galiher at 858-226-8761.

Chart 18740 LNM: 20/24

#### SOUTHERN CALIFORNIA-OFFSHORE LOS ANGELES-MARINE SURVEY

SubCom, LLC will be conducting a survey of proposed Subsea Telecommunications Cable Route from 25 January, 2024 until 15 May, 2024 at California coastal and marine waters west of Los Angeles at positions:

33-56-31N 118-26-30W 33-56-29N 118-35-18W

33-53-13N 118-42-52W

33-49-15N 119-01-36W

33-52-11N 119-18-28W

33-43-12N 119-40-38W

33-35-09N 119-47-58W 33-03-27N 120-31-34W

32-40-05N 122-03-11W

32-26-00N 123-57-52W

M/V OCEAN TITAN will have limited maneuverability while conducting this operation and will be monitoring VHF-FM Chan. 13 & 16. Mariners are requested to transit the area with caution. For more details or comments, contact Daniel Marquis at 603-285-5248.

Charts: 18020 18022 LNM: 19/24

# SOUTHERN CALIFORNIA-OFFSHORE MORRO BAY-DREDGING OPERATIONS

Pacific Dredge & Construction and PG&E will be conducting dredging operations at dredging operations in Diablo Canyon Power Plant Intake Cove 35-12-18N 120-51-24W from 23 May, 2024 thru 1 July, 2024 The Morro Bay Nearshore Placement Site is located at 35-20-23N 120-52-46W. The Cutter-Head Dredge "SANDPIPER" will be working at various points inside of the intake cove at the Diablo Canyon Power Plant. The dredge will be connected to a floating pipeline which may be up to One Thousand Feet(1,000') long. The floating pipeline ends at the "270 BARGE" which will be anchored just outside of the intake cove. A High Voltage Power cable connects the Dredge to the shore, and mariners are cautioned to avoid anchoring in the vicinity. Dredging operations will load split hull dumps scows "PDC 2001" and PDC "2002" alongside the "270 BARGE" that will then be towed to and emptied at the designated Morro Bay Nearshore Placement Site. Operations will be conducted 24 hours a day. D/B SANDPIPER, A/B SCULLARD, 270 BARGE, PDC 2001, PDC 2002, T/B CONTENDER, T/B HILDAGO, T/B BLARNEY. Will be monitoring VHF-FM Chan. 6 & 16. Mariners are requested to transit the area with caution. For more details or comments contact Matt MacArther at 951-541-6941.

Chart 18703 LNM: 20/24

# SOUTHERN CALIFORNIA-OFFSHORE MORRO BAY-FISHERIES COMMUNICATION PLAN AVAILABLE

Golden State Wind LLC, leaseholder for the Bureau of Ocean Energy Management Lease Area OCS-P 0564, has developed a Fisheries Communication Plan (FCP) which is available for public comment. The FCP overviews the plan for engagement with the region's fishing community during development of the Golden State Wind Project. The FCP is available at https://www.goldenstatewind.com/wp-content/uploads/2023/09/GSW\_Fisheries-Comms-Plan\_2023.08.23\_clean\_508-compressed.pdf Comments on the plan, and any questions about the project, can be sent to Rachel Mahler at rachel.mahler@oceanwinds.com or 805-680-8138.

Chart 18703 LNM: 45/23

# SOUTHERN CALIFORNIA-OFFSHORE SAN DIEGO-OCEANOGRAPHIC

The Scripps Institution of Oceanography research vessel ROBERT GORDON SPROUL (Call Sign WSQ-2674) will be conducting surface to floor oceanographic operations on 14 May, 2024 in the vicinity of San Diego in area bound by the following waypoints: 32-38-59N 117-29-27W

32-47-51N 117-34-02W

Page 23 of 32 Coast Guard District 11

#### SOUTHERN CALIFORNIA-OFFSHORE SAN DIEGO-OCEANOGRAPHIC

32-40-07N 117-15-15W

The exact timing and location of each station will depend on operational concerns and weather conditions.

During over-the-side operations, vessel will be restricted in ability to maneuver; all traffic requested to give ROBERT GORDON SPROUL a wide berth. R/V ROBERT GORDON SPROUL will monitor VHF-FM Chan. 13 &16. Mariners are requested to transit the area with caution. For further comments or details contact Heather Galiher at 858-226-8761.

Chart 18765 LNM: 19/24

# SOUTHERN CALIFORNIA-OFFSHORE SANTA BARBARA CHANNEL-MOORING AND SURFACE DIVE OPERATIONS

Aqueos will be conducting mooring and surface diving operations from 5-25 May, 2024 during daylight hours offshore Santa Barbara Channel. M/V CLEAN OCEAN (call sign WBE 8593) will be performing underwater pipeline maintenance work at positions,

34-19-55N 119-33-29W 34-19-56N 119-32-40W

34-19-23N 119-32-39W

34-19-23N 119-33-28W

The operation will include the vessel setting up on location in a 4-point anchor spread and surface-supplied mixed gas diving operations. M/V DANNY C is a 76' LOA, black hull, red highlights and white superstructure with a deck mounted crane and CLEAN OCEAN is 155' LOA black hull with a white superstructure and a deck mounted crane and will be monitoring VHF-FM Chan. 16. Mariners are requested to transit the area with caution. For more details or comments, contact Jason Smith at 805-205-3156.

Chart 18725 LNM: 18/24

#### SOUTHERN CALIFORNIA-OFFSHORE SEASIDE-DREDGING OPERATIONS

Manson Construction Co. along with West Coast Hopper Maintenance Dredging will be conducting dredging operations from 25 April, 2024 until 31 May, 2024 7 days a week, 24 hours per day offshore Seaside with pump-out operations at 33-42-25N 118-06-08W and onto San Clemente to renourish the shoreline at 33-24-51N 117-37-33W. Dredge Bayport HOPPER DREDGE (WCZ4240), M/V JOHN M (WDC8571) and T/B TERRI L BRUSCO (WDC3034) will be monitoring VHF-FM Chan. 13 & 16, 66 & 67. A pump ashore buoy is attached to 400 feet of floating pipe, attached to 2,200 feet of submerged steel pipeline. Stand-up danger buoys are attached to the submerged pipeline at 150' intervals for the first 750' of pipeline. Mariners are requested to transit the area with caution. For more details or comments contact Colby Towle at 904-763-4476.

Chart 18746 LNM: 20/24

#### SOUTHERN CALIFORNIA-OFFSHORE SEASIDE/SAN CLEMENTE BEACH-DREDGING OPERATION

Manson Construction Co. along with the United States Army Corps of Engineers will be conducting dredging operations from 25 April, 2024 until 31 May, 2024 7 days a week, 24 hours per day offshore Seaside 33-42-26N 118-06-68W with pump-out operations onto San Clemente Beach 33-24-51N 117-37-33W. Dredge Bayport HOPPER DREDGE (WCZ4240), M/V JOHN M (WDC8571) and T/B TERRI L BRUSCO (WDC3034) will be monitoring VHF-FM Chan. 13 & 16, 66 & 67. 400 feet of floating pipe, which is in turn attached to 2200 feet of submerged steel pipeline, is located adjacent to San Clemente Pier. Stand-up danger buoys are attached to the submerged pipeline at 150' intervals for the first 750' of submerged line extending offshore. Mariners are requested to transit the area with caution. For more details or comments contact Colby Towle at 904-763-4476.

Charts: 18744 18746 LNM: 17/24

#### SOUTHERN CALIFORNIA-OFFSHORE-HAZARDOUS OPERATIONS

There will be hazardous operations conducted in the Fleet Training Area Hot (FLETA HOT) until 1 January, 2025. Mariners are requested to transit the area with caution. For more details or comments contact Henry Rogel at 619-545-1757 A. HAZARDOUS OPERATIONS REQUEST (FLETA HOT):

(1) IN AREA BOUNDED BY:

32-33-00N 118-25-00W

32-35-00N 118-16-00W

32-35-00N 117-40-00W

117-40-00W 31-55-00N

31-55-00N 118-25-00W

32-33-00N 118-25-00W

TO POINT OF ORIGIN.

B. HAZARDOUS OPERATIONS REQUEST (SOAR):

(1) IN AREA BOUNDED BY:

32-52-42N 119-11-58W

33-08-04N 118-52-05W

33-08-04N 118-46-02W

33-03-52N 118-41-48W

33-02-32N 118-43-33W

32-58-53N 118-43-31W 32-47-40N 118-32-21W

32-36-55N 118-45-00W

118-56-57W 32-36-55N

TO POINT OF ORIGIN.

C. HAZARDOUS OPS REQUEST (SHOBA WITH BOTH EXTENSIONS):

(1) AREA BOUNDED BY FOLLOWING COORDS:

32-55-00 N 118-25-00 W

32-55-00 N 118-15-00 W

32-40-00 N 118-15-00 W

118-35-00 W 32-40-00 N

32-45-00 N 118-35-00 W

TO POINT OF ORIGIN.

D. HAZARDOUS OPERATIONS REQUEST (MOORED BUOYS IN PYRAMID COVE)

(1) IN AREA BOUNDED BY:

ANCHOR 1: 15FT, 32-47-38N 118-25-49W ANCHOR 2: 15FT, 32-47-24N 118-25-12W

#### SOUTHERN CALIFORNIA-OFFSHORE-HAZARDOUS OPERATIONS

```
ANCHOR 3: 20FT, 32-47-36N 118-24-53W
ANCHOR 4: 20FT, 32-47-11N 118-25-26W
ANCHOR 5: 25FT, 32-47-19N 118-25-00W
ANCHOR 6: 30FT, 32-47-07N 118-24-51W
ANCHOR 7: 210FT, 32-47-24N 118-24-27W
ANCHOR 8: 170FT, 32-47-24N 118-25-59W
ANCHOR 9: 243FT, 32-47-19N 118-24-27W
ANCHOR 10: 227FT, 32-47-19N 118-25-59W
ANCHOR 11: 00FT, 32-47-45N 118-24-18W
ANCHOR 12: 00FT, 32-46-56N 118-24-18W
ANCHOR 13: 00FT, 32-46-56N 118-26-13W
ANCHOR 14: 00FT, 32-47-45N 118-26-13W
Charts: 18700 18720 18740
```

#### SOUTHERN CALIFORNIA-OFFSHORE-HAZARDOUS OPERATIONS LIVE FIRE

There will be hazardous operations conducted in the Fleet Training Areas (FLETA HOT, SOAR, and SHOBA WITH BOTH EXTENSIONS) until 1 January, 2025. Mariners are requested to stay clear of these areas. The hazardous operations include live fire. For more details or comments contact Darrel Rumsey at 619-545-1744 or Henry Rogel at 619-545-1757.

LNM: 01/24

```
A. HAZARDOUS OPERATIONS REQUEST (FLETA HOT FOR LIVE FIRE):
       IN AREA BOUNDED BY:
         32-33-00N 118-25-00W
         32-35-00N 118-16-00W
         32-35-00N 117-4-000W
        31-55-00N 117-40-00W
        31-55-00N 118-25-00W
         32-33-00N 118-25-00W (TO POINT OF ORIGIN)
B. HAZARDOUS OPERATIONS REQUEST (SOAR FOR LIVE FIRE)
(1)
        IN AREA BOUNDED BY:
         32-52-42N 119-11-58W
        33-08-04N 118-52-05W
        33-08-04N 118-46-02W
         33-03-52N 118-41-48W
         33-02-32N 118-43-33W
        32-58-53N 118-43-31W
        32-47-40N 118-32-21W
         32-36-55N 118-45-00W
         32-36-55N 118-56-57W (TO POINT OF ORIGIN).
C. HAZARDOUS OPS REQUEST (SHOBA WITH BOTH EXTENSIONS FOR LIVE FIRE):
        AREA BOUNDED BY FOLLOWING COORDS:
(1)
         32-55-00N 118-25-00W
        32-55-00N 118-15-00W
         32-40-00N 118-15-00W
         32-40-00N 118-35-00W
         32-45-00N 118-35-00W (TO POINT OF ORIGIN).
D. HAZARDOUS OPS REQUEST (PYRAMID COVE FOR MOORED BUOYS)
  (1) AREA BOUNDED BY FOLLOWING COORDS:
DEPTH
ANCHOR 1: 15FT- 32-47-38N 118-25-49W
ANCHOR 2: 15FT- 32-47-24N 118-25-12W ANCHOR 3: 20FT- 32-47-36N 118-24-53W
ANCHOR 4: 20FT- 32-47-11N 118-25-26W
ANCHOR 5: 25FT- 32-47-19N 118-25-00W
ANCHOR 6: 30FT- 32-47-07N 118-24-51W
ANCHOR 7: 210FT- 32-47-24N 118-24-27W
ANCHOR 8: 170FT- 32-47-24N 118-25-59W
ANCHOR 9: 243FT- 32-47-19N 118-24-27W
ANCHOR 10: 227FT- 32-47-19N 118-25-59W
ANCHOR 11: 00FT- 32-47-45N 118-24-18W
ANCHOR 12: 00FT- 32-46-56N 118-24-18W
ANCHOR 13: 00FT- 32-46-56N 118-26-13W
ANCHOR 14: 00FT- 32-47-45N 118-26-13W
 Charts: 18020 18720 18740
                                                                                                        LNM: 05/24
```

# SOUTHERN CALIFORNIA-OFFSHORE-SURVEY OPERATIONS

Atlas Wind will be conducting geophysical and geotechnical surveys until 01 December, 2024, offshore of the Morro Bay Area and within the Equinor Offshore Wind Lease Area (OCS-P 0563). Operations will be bounded by the following coordinates or see enclosure ATLAS-SURVEY OPERATIONS.pdf below:

```
35-47-56N 122-09-23W
35-07-05N 121-39-32W
35-06-45N 120-37-53W
35-33-17N 121-07-01W
35-33-13N 121-32-11W
35-47-56N 122-09-23W
```

Surveys will occur within the Lease Area and along areas inshore of the Lease within potential submarine export cable sitting corridors. These potential submarine export cable sitting corridors will be narrow areas that are up to 6,562 feet (2,000 meters) wide and will connect the Lease

#### SOUTHERN CALIFORNIA-OFFSHORE-SURVEY OPERATIONS

Area and potential cable landfall locations. During the survey the M/V Island Pride and R/V Taku will be deploying subsurface survey equipment along the route corridor and in the Lease Area (OCS-P 0563) and will be restricted in their ability to maneuver. M/V ISLAND PRIDE and R/V TAKU will be monitoring VHF-FM Chan. 16. Mariners are requested to transit the area with caution. For more details or comments contact Matthew Moulton at 1-805-236-0756.

Charts: 18700 18720 18740 LNM: 15/24

#### SOUTHERN CALIFORNIA-PISMO BEACH-MARINE OPERATIONS

Orange Marine will be conducting marine fiber optic cable Installation off of Grover Beach from 19 March, 2024 until 1 July, 2024. Installation operations will be conducted by Cable Ship Rene Descartes. For cable locations see enclosure "Local Notice to Mariners JUNO Subsea Fiber Optic Cable Mar2024.pdf". Fishermen are requested to remove all fishing lines or traps within one nautical mile on either side of the coordinates located on the enclosure. Mariners are requested to transit the area with caution. For more details or comments contact Chris Brungardt at 916-949-9141.

Charts: 18700 18720 LNM: 07/24

#### SOUTHERN CALIFORNIA-POINT LOMA-MARINE CONSTRUCTION

R.E. Staite Engineering, Inc. will be conducting marine construction from 26 February, 2024 until 30 September, 2024 at Naval Base Point Loma at 32-42-12N 117-14-05W. A Floating Crane Barge, Push Boat JEANIE R, Work Boat JOHN DRAKE and skiffs will be monitoring VHF-FM Chan. 16. Mariners are requested to transit the area with caution. For more details or comments contact R.E. Staite Engineering, Inc. at 619-629-9733 or restaite@restaite.net.

Chart 18773 LNM: 07/24

#### SOUTHERN CALIFORNIA-PT. DUME TO PURISIMA POINT-SUBMERGED GEAR OPERATIONS

Astrion will be conducting submerged gear operations offshore Southern California within 5NM of position 33-41-00N 119-21-00W from 20-24 May, 2024. M/V INDEPENDENCE will be monitoring VHF-FM Chan. 13 & 16. Mariners are requested to transit the area with caution. For more details or comments contact Steve Canale at 360-434-8624.

Chart 18720 LNM: 20/24

#### SOUTHERN CALIFORNIA-REDONDO BEACH-DREDGING OPERATION

Manson Construction Co. will be conducting harbor maintenance dredging from 15 April, 2024 until 21 June, 2024 at 33-12-36N 117-24-07W at Oceanside Harbor Main Channel and Entrance Channel 24 hours a day, 7 days a week. Material will be transported through floating pipeline, submerged pipeline, and shore pipeline to the disposal area at North Coast Village, Surfrider Way, and Oceanside Pier. Dredge HR MORRIS, DB FREYA, Dredge Tender PUP, Dredge Tender CUB, Survey Boat RUSTLER will be monitoring VHF-FM Chan. 16 & 67. Mariners are requested to transit the area with caution. Fore more details or comments contact Max Oviedo at 206-619-7729.

Chart 18758 LNM: 15/24

#### **SOUTHERN CALIFORNIA-SAN DIEGO BAY-BRIDGE**

CORONADO BAY BRIDGE MAINTENANCE-Scaffolding installed between piers 11-12, 12-13, and 13-14, reduces vertical clearance by no more than 8'. The upstream and downstream lower edges of the scaffolding are lighted at night with red lights. For more details or comments contact the Coast Guard Bridge Office at 510-437-3461.

Charts: 18772 18773 LNM: 13/20

#### SOUTHERN CALIFORNIA-SAN DIEGO BAY-CONSTRUCTION PROJECT

Marathon Construction Corporation will be conducting marine construction on damaged pilings, replacing floating docks and gangways, conducting dive operations, and installing electrical and mechanical utilities from 22 February, 2024 until 31 January, 2025 at Naval Amphibious Base Coronado, Piers 3, 17 and 21 at 32-40-50N 117-09-27W. Work will be performed mostly from a 60' X 120' crane barge, skiffs, and floating docks and will be monitoring VHF-FM Chan. 16. Mariners are requested to transit the area with caution. For more information or comments contact Timothy Meyer at 619-843-8975.

Charts: 18741 18765 18773 LNM: 07/24

#### SOUTHERN CALIFORNIA-SAN DIEGO BAY-MARINE CONSTRUCTION

Marathon Construction will be conducting marine construction at Naval Base Coronado from 4 January, 2024 until 31 March 2025 at 32-41-43N 117-13-51W. Mariners are requested to transit the area with caution. For more details or comments contact Dane Kost at 619-244-5522.

Chart 18765 LNM: 51/23

#### SOUTHERN CALIFORNIA-SAN DIEGO BAY-MARINE CONSTRUCTION

R.E. Staite Engineering, Inc. will be conducting marine construction from 1 April, 2024 until 31 December, 2024 at BAE Systems San Diego facility, Pier 1, Pier 3 and Building 13 Wharf at 32-41-24N 117-08-41W. Vessel Spud Crane Barge RES 150, P/B JEANIE R, support barges, and skiffs will be monitoring VHF-FM Chan. 16. Mariners are requested to transit the area with caution. For more details or comments contact R.E. Staite Engineering, Inc. at 619-538-2761 or restaite@restaite.net.

Chart 18773 LNM: 09/24

# SOUTHERN CALIFORNIA-SAN DIEGO BAY-MARINE CONSTRUCTION

R.E. Staite Engineering, Inc. will be conducting marine construction from 1 April, 2024 until 25 June, 2025 at the Drydock and adjacent area in San Diego Bay at the NASSCO waterfront facility 32-41-15N 117-08-24W. Vessels DB POINT LOMA, DB WILLIAM F, DB PALOMAR, RES 180, SCOW HAROLD M, SCOW CLARENCE D, SCOW ROB P, SCOW MIKE J, P/B JEANIE R, C/B JOHN DRAKE, RES SURVEY BOAT, TUG CUYAMACA, and various barges (80', 110' and 120') will be performing dredging and construction operations and will be monitoring VHF-FM Chan. 16. Mariners are requested to transit the area with caution. For more details or comments contact R.E. Staite Engineering at 619-233-0175.

Chart 18773 LNM: 12/24

# SOUTHERN CALIFORNIA-SAN DIEGO BAY-MARINE EVENT

The Cortez Racing Association (CRA) will sponsor the CRA Beer Can Series Regatta every Wednesday from 4:00pm to 8:00pm from 11 May, 2024 and re-occurring until 31 July, 2024. The regatta will consist of 125 sailboats participating in a regatta in North San Diego Bay, CA. The regatta will race a course in San Diego Bay, starting and finishing at Harbor Island. Mariners are requested to transit the area with caution. For more details or

Page 26 of 32 Coast Guard District 11

#### SOUTHERN CALIFORNIA-SAN DIEGO BAY-MARINE EVENT

comments, contact Colleen Cooke-Salas at 619-852-5010.

Chart 18765 LNM: 19/24

#### SOUTHERN CALIFORNIA-SAN DIEGO BAY-MARINE EVENT

San Diego Yacht Club will be sponsoring the Star Rollins Bowl on 25-26 May, 2024 from 11:00am until 4:00pm around San Diego Bay. The event will consist of 30 sailboats participating in a regatta around San Diego Bay. Mariners are requested to transit the area with caution. For more details or comments, contact Jeff Johnson at 619-933-9922.

Chart 18765 LNM: 19/24

#### SOUTHERN CALIFORNIA-SAN DIEGO BAY-NAVY ESTUARY

NORTH HARBOR DRIVE BRIDGE-The north side red pier lights are extinguished. The south side green center channel light is dim and difficult to see. NIMITZ PEDESTRIAN BRIDGE-The north side red pier light at pier 3 on the west side of the channel is extinguished. Estimated time of repair is unknown. For further information contact the Coast Guard Bridge Office at 510-437-3514.

Chart 18773 LNM: 08/24

#### SOUTHERN CALIFORNIA-SAN DIEGO TO SAN CLEMENTE ISLAND-AUV OPERATIONS

Anduril Industries will be conducting Autonomous Underwater Vehicle (AUV) operations from 22-24 May, 2024 in the vicinity of San Diego bounded by coordinates:

32-47-59N 117-34-30W

32-45-11N 117-33-31W

32-48-30N 117-17-47W

32-45-45N 117-17-11W

The M/V OUTER LIMITS will be monitoring VHF-FM Chan. 16. Mariners are requested to transit the area with caution. For more details or comments contact Jonathan Canniff at 949-416-4363.

Chart 18765 LNM: 20/24

#### **SOUTHERN CALIFORNIA-SAN DIEGO-DREDGING OPERATIONS**

Manson Construction Co. will be conducting dredging operations from 23 May, 2024 until 1 January, 2025 from 6:00pm until 6:00am Monday through Saturday at the Mole Pier Naval Base San Diego at 32-40-04N 117-07-16W. D/B NJORD, T/B JEFFERY M, S/B WAHOO, GULFPORT, ROCKPORT, EASTPORT, and MANSON 63 will be monitoring VHF-FM Chan. 13 & 16. Mariners are requested to transit the area with caution. For more details or comments contact Tim O'Neill at 562-762-5390.

Chart 18741 LNM: 19/24

#### SOUTHERN CALIFORNIA-SAN DIEGO-FLOATING CYLINDER

Sector San Diego received a report of a large metal cylinder floating in position 32-38-34N 117-09-09W on 22 April, 2024. The cylinder is approximately 15 feet in length, 5 feet in diameter and floating 5 feet above the waterline. Mariners are requested to transit the area with caution. For more details or comments contact Sector San Diego at 619-278-7033.

Chart 18765 LNM: 18/24

# SOUTHERN CALIFORNIA-SAN DIEGO-MARINE CONSTRUCTION

The United States Army Corps of Engineers (USACE) will be conducting marine construction at the Kingston Village Dock from 16 May, 2024 until 16 June, 2024 at position 32-39-07N 117-07-52W. A 12ft skiff with an outboard motor will be monitoring VFH-FM Chan. 16. Dock components will be loaded and unloaded from land within the Coronado Cays and transported to site via the small work vessel. Mariners are requested to transit the area with caution. For more details and comments, contact Chad Lucas at 707-430-3565.

Chart 18765 LNM: 20/24

#### SOUTHERN CALIFORNIA-SAN DIEGO-MARINE CONSTRUCTION

R.E. Staite Engineering Inc. will be conducting marine construction for the repair and replacement of the existing Pier 302 at Naval Base Pt. Loma from 2 January, 2024 until 2 January, 2025 at 32-42-08N 117-14-09W. DB WILLIAM F, PB JEANIE R, PB JOHN DRAKE, RES 180 Barge, spud/crane barge and support barge RES 110 will be monitoring VHF-FM Chan. 16. Mariners are requested to transit at their slowest safe speed to minimize wake transit the area with caution. For more details or comments contact Tory Wagoner at 619-629-9733 or restaite@restaite.net.

Chart 18773 LNM: 50/23

#### SOUTHERN CALIFORNIA-SAN DIEGO-MARINE EVENT

The San Diego Yacht Club will be sponsoring the Etchells Orca Bowl sailing event on 18-19 May, 2024, from 11:00am until 4:00pm each day. The event will involve 20 sailing vessels racing on a course in Coronado Roads, starting at approximately 32-38-00N 117-10-42W and extending 1.2 NM windward in the prevailing wind direction. Mariners are requested to transit the area with caution. For more details or comments, contact Jeff Johnson at 619-933-9922.

Chart 18765 LNM: 19/24

# SOUTHERN CALIFORNIA-SAN DIEGO-MARINE EVENT

The San Diego Yacht Club will be sponsoring the One Design Weekend Monthly Series in Coronado Roads, CA. 25 sailing vessels will be racing on courses starting at approximately 32-38-41N 117-11-35W with courses oriented 1.5 nautical miles into the wind direction. Races will be held on April, 18-19 May, 8 June, 20 July, 10-11 August, 28-29 September, 12-13 October, 16-17 November, and 15 December, 2024, from 11:00am to 4:00pm each day. Mariners are requested to transit the area with caution. For more details or comments, contact Jeff Johnson at 619-933-9922.

Chart 18773 LNM: 48/23

#### SOUTHERN CALIFORNIA-SAN DIEGO-MARINE EVENT

Safe Harbor Sunroad Marina Docks will be conducting San Diego International Boat Show 16 - 25 June, 2024 at position 32-43-35N 117-11-19W. The marina will create a temporary display of 125 to 175 vessels across aisles K, L, and M. Temporary docks (10' x 20') made of high-grade aluminum and anchored with a helical anchor system will be added to provide access for guests. Displaced marina vessels will be relocated 3-5 days prior to the show date and moved to other Safe Harbor Marinas in the area. Immediately after the boat show ends, the fire lanes will be opened,

Page 27 of 32 LNM: 20/24 Coast Guard District 11 14 May 2024

#### **SOUTHERN CALIFORNIA-SAN DIEGO-MARINE EVENT**

and the docks will be removed, followed by the exit of the exhibitor boats and the return of the marina tenants. The temporary anchoring system will be removed on June 23, 2024 following the conclusion of the show. Vessels will be monitoring VHF-FM Chan. 68. Mariners are requested to transit the area with caution. For more details or comments, contact Bernard Kida 323-252-0539.

Chart 18773 LNM: 20/24

#### SOUTHERN CALIFORNIA-SAN DIEGO-OCEANOGRAPHIC BUOY DEPLOYMENT

The City of San Diego Marine Biology Lab is conducting year-round monitoring with oceanographic buoys in the vicinity of the South Bay Ocean Outfall and Point Loma Ocean Outfall until December, 2024. Surface buoys are yellow and lighted equipped with AIS and run from ocean surface to ocean bottom. The Ocean Monitoring Program has two oceanographic moorings deployed at 32-40-12N 117-19-29W and 32-31-55N 117-11-13W The M/V OCEANUS AND M/V MONITOR III when in the area will monitor VHF-FM Chan. 16. Mariners are requested to transit the area with caution. For more details or comments contact Adriano Feit at 619-758-2377 or 858-882-7055.

Charts: 18765 18772 LNM: 01/24

#### SOUTHERN CALIFORNIA-SAN DIEGO-OCEANOGRAPHIC SURVEY

The City of San Diego Marine Biology Lab is conducting year-round ocean monitoring sampling in the vicinity of the South Bay Ocean Outfall and Point Loma Ocean Outfall until 15 November, 2024. The Ocean Monitoring Program conducts trawl sampling, benthic sampling with a double Van Veen sediment grab, vertical CTD casts and horizontal tows with an undulating underwater vehicle, ROV surveys and multiple moorings are deployed in the region below. Ocean sampling will be conducted in an area bound by the following coordinates:

32-31-54N 117-11-11W

32-32-10N 117-11-57W

32-32-03N 117-12-06W

32-32-33N 117-11-56W

32-40-10N 117-19-22W

32-40-04N 117-19-34W 32-39-37N 117-19-32W

32-39-56N 117-19-39W

32-40-10N 117-16-55W

The M/V OCEANUS AND M/V MONITOR III when in the area will monitor VHF-FM Chan. 16. Mariners are requested to transit the area with caution. For more details or comments contact Adriano Feit at 619-758-2377 or 858-882-7055.

Charts: 18765 18772 LNM: 47/23

#### SOUTHERN CALIFORNIA-SAN DIEGO-SURFACE OPERATIONS

The US Navy will be conducting surface operations 22 May, 2024 from 8:00am until 4:00pm 3-5 NM offshore Point Loma. DIVE BOAT 19, a 12m research vessel will be monitoring VHF-FM Chan. 16. Fore more details or comments contact Bobby Rocha at 619-553-9862 or robert.c.rocha8.civ@us.navy.mil.

Chart 18740

#### SOUTHERN CALIFORNIA-SAN DIEGO-ZUNIGA POINT-SUNKEN VESSEL

The Coast Guard has received a report of a sunken 25-foot sailing vessel near Zuniga Point at 32-39-48N 117-11-30W. Mariners are requested to transit the area with caution. For more details or comments, contact Coast Guard Sector San Diego at 619-278-7031.

LNM: 49/23

#### SOUTHERN CALIFORNIA-SAN JOSE CREEK-GOLETA SLOUGH-BRIDGE

STATE ROUTE 217 HIGHWAY BRIDGE REPLACEMENT- Caltrans has cleared the waterway of in-water construction during the winter 2023-2024. The bird exclusion netting remains in placed at the bridge. For more information, contact the Coast Guard Bridge Office at 510-437-3461.

Chart 18720 LNM: 46/23

#### SOUTHERN CALIFORNIA-SAN MATEO PT.-BUOY DEPLOYMENT

A Waverider buoy has been deployed 5 NM southwest of San Mateo Pt. in position 33-20-11N 117-39-31W. The buoy was deployed on 26 May, 2023. The buoy is operated by Scripps Institute of Oceanography and is 3-foot diameter sphere with an attached telemetry whip antenna and a nighttime yellow color warning flashing light. The light timing sequence is a series of 5 flashes at 1-second intervals with a period of 20 seconds between each series. Visual range is one kilometer. The buoy is painted yellow and marked "Wave Buoy" with the phone number 858-534-3032. For further comments or details contact Vicki Kellis at 858-534-3032.

LNM: 23/23

# SOUTHERN CALIFORNIA-SAN NICHOLAS ISLAND-ATMOSPHERIC BUOY DEPLOYMENT

Naval Air Systems Command has deployed an atmospheric sampling buoy 1.5 miles Northeast of San Nicolas Island at 33-18-00N 119-30-55W. The yellow buoy FI Y 3s, is 6 feet above the waterline and 2 feet in diameter. Mariners are requested to transit the area with caution. For more details or comments contact Kyle Edwards at 805-989-0672.

Chart 18720 LNM: 39/22

#### SOUTHERN CALIFORNIA-SAN NICHOLAS ISLAND-COMMERCIAL FISHING OPERATIONS

Ventura County Commercial Fishermen's Association member vessels will be operating within a 35 mile radius of San Nicholas Island between 1 January, 2024 and 31 Decmember, 2024. Vessels can be expected in this area anytime wind and sea state is at a Beauford Scale of 4 or less. Gear will be marked with a flagged highflyer, radar reflector, lights and bouys. Please give a closest point of approach of 1/2 mile. Vessels can be contacted on VHF-FM Chan. 11 and 16. Mariners are requested to transit the area with caution. For more details and comments contact 805-448-4455.

Chart 18022 LNM: 42/23

#### SOUTHERN CALIFORNIA-SANTA BARBARA TO SAN DIEGO-MARINE EVENT

The San Diego Yacht Club will be sponsoring the SoCal 300 marine event on 30 May, 2024 until 1 June, 2024. The event will involve approximately 25 sailing vessels racing on a course starting offshore of Santa Barbara Harbor at position 34-24-14N 119-41-24W, running through the Channel

Page 28 of 32 Coast Guard District 11

#### SOUTHERN CALIFORNIA-SANTA BARBARA TO SAN DIEGO-MARINE EVENT

Islands, proceeding south to ODAS buoy 46047 near Tanner Bank, and finishing at the San Diego Harbor approach at position 32-39-08N 117-13-38W. Mariners are requested to transit the area with caution. For more details or comments, contact Jeff Johnson at 619-933-9922.

#### SOUTHERN CALIFORNIA-SANTA BARBARA-AQUACULTURE ESTABLISHMENT

Ocean Rainforest will be establishing an Aquafarm, starting on 30 March, 2023, located located 4.3 NM South of Santa Barbara. The site is bound within four yellow boundary marker buoys with a flashing yellow light every 2 seconds (FI Y2s) in the following positions:

34-19-58.53N 119-42-45.72W

34-20-10.12N 119-42-45.72W

34-20-11.23N 119-42-07.24W

34-19-59.64N 119-42-07.92W

In line with the outer boundary buoys are small unlit floats that are marking the anchors associated with the Aquaculture area, the total buoys marking the anchors are 12 on the long axis of each side and 2 between the corner buoys on the short axis. Within the boundary markers will be 188 buoys/floats, see Enclosure AQUACULTURE ESTABLISHMENT.pdf enclosure below. The interior buoys of the aquaculture are in the shape of a rectangle with the outer edge marked with yellow buoys, every other buoy has a flashing yellow light flashing every 2 seconds (FI Y2s). Within the rectangle are 135 small unlit floats marking the cultivation lines. Mariners are advised to remain clear of this area as entanglement with associated equipment may occur. Vessel DANNY C will be conducting the deployment and monitoring VHF-FM Chan. 7 and 16. For more details or comments contact Ocean Rainforest Inc at 805-722-9601 or eliza@oceanrainforest.com.

Charts: 18720 18725 LNM: 11/23

#### SOUTHERN CALIFORNIA-SANTA BARBARA-DIVE OPERATIONS

IDE Americas, Inc. in partnership with Rincon Consultants will be conducting dive operations on the Charles E. Meyer Desalination Plant submerged infrastructure components from 20-31 May, 2024 during daylight hours at 34-24-29N 119-40-46W. A 77ft dive support vessel DANNY C or similar and two 18-32ft support vessels will be monitoring VHF-FM Chan. 16. Mariners are requested to transit the area with caution. For more details or comments, contact Beth Anna Cornett at 805-564-5537 or bvornett@santabarbara.gov.

Chart 18725 LNM: 20/24

#### SOUTHERN CALIFORNIA-SOLANA BEACH-DREDGING OPERATIONS

Manson Construction Co. will be conducting dredging operations from 8 March, 2024 until 20 April, 2024 7 days a week, 24 hours a day at 32-58-15N 117-16-49W and 33-02-30N 117-18-06W. DB BAYPORT, M/V JOHN M, and TB TERRI L. BRUSCO will be monitoring VHF-FM Chan. 13, 16, 66 & 67. A pump ashore buoy located offshore of the beach, hookup, and pump the load onto the beach. The pump ashore buoy is attached to approximately 400 feet of floating pipe. Which is attached to 2,200 feet of submerged steel pipeline. Stand-up danger buoys are attached to the submerged pipeline at 400 ft. intervals from the first 1000 ft. of pipeline, extending offshore. Mariners are requested to transit the area with caution. For more details or comments contact Colby Towle at 904-763-4476.

Chart 18774 LNM: 15/24

#### SOUTHERN CALIFORNIA-VANDENBERG AFB-HAZARDOUS OPERATIONS

Hazardous operations will be conducted from Vandenberg SFB, CA for Western Range 2415 in support of Western Range operation W8493 from 8:59am on 14 May, 2024 until 3:35am on 18 May, 2024. Hazardous operation areas are bounded by the following coordinates:

Hazard Area A:

34-40-00N 120-39-00W

34-39-00N 120-27-00W 33-57-00N 119-56-00W

32-21-00N 118-40-00W

32-19-00N 118-43-00W

32-42-00N 119-06-00W

34-18-00N 120-26-00W

34-34-00N 120-39-00W

34-40-00N 120-39-00W (CLOSING THE FIRST POINT)

Hazard Area B:

30-04-00N 116-28-00W

29-42-00N 116-06-00W

29-18-00N 115-56-00W

28-58-00N 116-22-00W

29-12-00N 116-48-00W

29-32-00N 117-06-00W 30-36-00N 117-23-00W

30-41-00N 117-23-00W

30-34-00N 117-10-00W

30-04-00N 116-28-00W(CLOSING THE FIRST POINT)

Mariners are advised to remain clear of these areas for the duration of operations. For more details or comments contact Vandenberg AFB at 805-606-8825 or on VHF-FM Chan. 06 or 16.

Charts: 18680 18700 18720 18740 LNM: 20/24

#### SOUTHERN CALIFORNIA-VENTURA-MARINE CONSTRUCTION

The Ventura Yacht Club will be conducting marine construction to the existing outer row of docks at 34-14-43N 119-15-52W. Construction will take place during daylight hours only from 17 April, 2024 until 30 June, 2024. Crane Barge STEVEN J along with two work boats will be monitoring VHF-FM Chan. 16. Mariners are requested to transit the are with caution. For more details or comments contact Chad Lucas at 707-430-3565.

Chart 18725 LNM: 15/24

#### SOUTHERN CALIFORNIA-VENTURA-SUVERY OPERATIONS

Fugro USA Marine Inc. will be conducting survey operations offshore Ventura until 26 July, 2024 during daylight hours bounded by coordinates:

34-15-36N 119-16-20W

34-15-33N 119-17-50W

#### **SOUTHERN CALIFORNIA-VENTURA-SUVERY OPERATIONS**

34-14-18N 119-17-37W

34-14-56N 119-16-04W

M/V JULIE ANN will have limited maneuverability during operations and will be monitoring VHF-FM Chan. 16. Fore more details or comments contact Cindy Pratt at 805-650-7000.

Chart 18725 LNM: 20/24

#### SOUTHERN CALIFORNIA-OFFSHORE SAN DIEGO-OCEANOGRAPHIC OPERATIONS

The Scripps Institution of Oceanography research vessel ROBERT GORDON SPROUL (Call Sign WSQ-2674) will conduct surface to floor oceanographic operations on 27 April, 2024 in the vicinity of San Diego and bounded by the following coordinates:

32-40-48N 117-23-36W

32-43-22N 117-22-00W

32-44-17N 117-27-00W

32-47-44N 117-25-03W

32-45-36N 117-34-39W

32-38-54N 117-29-48W

32-39-06N 117-22-38W

The exact timing and location of each station will depend on operational concerns and weather conditions. During over-the-side operations, vessel will be restricted in ability to maneuver; all traffic requested to give ROBERT GORDON SPROUL a wide berth. ROBERT GORDON SPROUL will monitor VHF-FM chan. 13 & 16. Mariners are requested to transit the area with caution. For more comments or details contact vessel master at Heather Galiher at 858-226-8761.

Chart 18765 LNM: 16/24

#### SOUTHERN CALIFORNIA-OFFSHORE SAN DIEGO-OCEANOGRAPHIC OPERATIONS

The Scripps Institution of Oceanography research vessel ROBERT GORDON SPROUL (Call Sign WSQ-2674) will conduct surface to floor oceanographic operations on 25 April, 2024 in the vicinity of San Diego and bounded by the following coordinates:

32-40-48N 117-23-36W

32-43-22N 117-22-00W

32-44-17N 117-27-00W

32-47-44N 117-25-03W

32-45-36N 117-34-39W

32-38-54N 117-29-48W

32-39-06N 117-22-38W

The exact timing and location of each station will depend on operational concerns and weather conditions. During over-the-side operations, vessel will be restricted in ability to maneuver; all traffic requested to give ROBERT GORDON SPROUL a wide berth. ROBERT GORDON SPROUL will monitor VHF-FM chan. 13 & 16. Mariners are requested to transit the area with caution. For more comments or details contact vessel master at Heather Galiher at 858-226-8761.

Chart 18765 LNM: 16/24

#### **UNITED STATES COAST GUARD-NAVCEN-SURVEY**

We are eager to understand the primary reason for your visit to the Navigation Center website and how you use it, whether for recreational boating, professional purposes, data requests, educational reasons, or otherwise. Your feedback on the website's ease of use, ability to find information, and if it's your primary source for navigation-related information is crucial. We are committed to improving your experience and welcome any suggestions to enhance the site's usability, information accessibility, and overall efficiency. Your insights are invaluable in helping us better meet your navigation needs. Navigation Center Website Feedback Survey (surveymonkey.com)

LNM: 15/24

#### **SECTION VIII - LIGHT LIST CORRECTIONS**

An Asterisk \*, indicates the column in which a correction has been made to new information

(1)	(2)	(3)	(4)	(5)	(6)	(7)	(8)
No.	Name and Location	Position	Characteristic	Height	Range	Structure	Remarks

None

# **PUBLICATION CORRECTIONS**

None

# **ENCLOSURES**

#### REPORT OF DELAY AT DRAWBRIDGE

Delay\_Report\_11-2017.pdf

Use link above to Report a Delay at a Drawbridge.

LNM: 06/07

# SOUTHERN CALIFORNIA-PORTS OF LOS ANGELES/LONG BEACH-LA/LB HARBOR-BRIDGE

V\_Thomas\_Platform\_Lighting1.pdf

See link above for platform lighting for Vincent Thomas Bridge.

LNM: 28/19

NORTHERN CALIFORNIA-DELTA & RIVERS-AMERICAN RIVER-BRIDGE

AmRiv\_SiltCurtain\_BargeLocation.pdf

CAPITAL CITY HWY (ROUTE 51) BRIDGE-See link above for barge and silt curtain locations.

LNM: 22/22

NORTHERN CALIFORNIA-SAN FRANCISCO BAY-BRIDGE

PlatformLighting\_GG\_Bridge\_24Apr24.pdf

GOLDEN GATE BRIDGE-Temporary Platform Location and Lighting revised 24 Apr 24.

LNM: 17/24

NORTHERN CALIFORNIA-DELTA & RIVERS-SACRAMENTO RIVER-BRIDGE

ButteConstructionLighitng-BuoyLine.pdf

REPLACEMENT BUTTE CITY BRIDGE-See link above for temporary construction trestle and lighting and proposed buoy line..

LNM: 36/22

NORTHERN CALIFORNIA-DELTA & RIVERS-SAN JOAQUIN RIVER-BRIDGE

TemporaryBridge\_FalseworkLighting.pdf

CROWS LANDING REPLACEMENT-See link above for temporary falsework, temporary bridge, the temporary navigation channel during construction with navigation lighting plan.

LNM: 36/22

**NORTHERN CALIFORNIA-DELTA & RIVERS-OLD RIVER-BRIDGE** 

BNSF\_OldRiver\_Barge\_Lighting01.pdf

See link above for typical barge lighting and location during fender work.

LNM: 13/24

CALIFORNIA - SANTA BARBARA - TRAFFIC SEPARATION (TSS) EXTENDED

TSS\_Circ.78.pdf

See link above.

LNM: 21/23

SOUTHERN CALIFORNIA - CHANNEL ISLANDS - AREA TO BE AVOIDED (ATBA) ENLARGED

ATBA\_Circ.342.pdf

See link above.

LNM: 21/23

CALIFORNIA - SANTA BARBARA TSS AND CHANNEL ISLANDS ATBA GRAPHIC

new-protections.jpg

See link above.

LNM: 21/23

CALIFORNIA-CALIFORNIA COAST-VOLUNTARY VESSEL SPEED REDUCTION

2024 NOAA USCG EPA VSR Announcement.pdf

See link above.

LNM: 16/24

SOUTHERN CALIFORNIA-PISMO BEACH-MARINE OPERATIONS

JUNO Subsea Fiber OpCab.pdf

See link above

LNM: 07/24

SOUTHERN CALIFORNIA-OFFSHORE-SURVEY OPERATIONS

ATLAS-SURVEY OPERATIONS.pdf

see enclosure below.

LNM: 15/24

Page 31 of 32 Coast Guard District 11 LNM: 20/24 14 May 2024

#### SOUTHERN CALIFORNIA-SANTA BARBARA-AQUACULTURE ESTABLISHMENT

AQUACULTURE ESTABLISHMENT.png see link above.

LNM: 03/23

THE LOCAL NOTICE TO MARINERS IS AVAILABLE ON THE WORLD WIDE WEB AT HTTPS://WWW.NAVCEN.USCG.GOV

W.J. GEORGE, CDR U.S. Coast Guard Chief Waterways Management Branch

Page 32 of 32 Coast Guard District 11

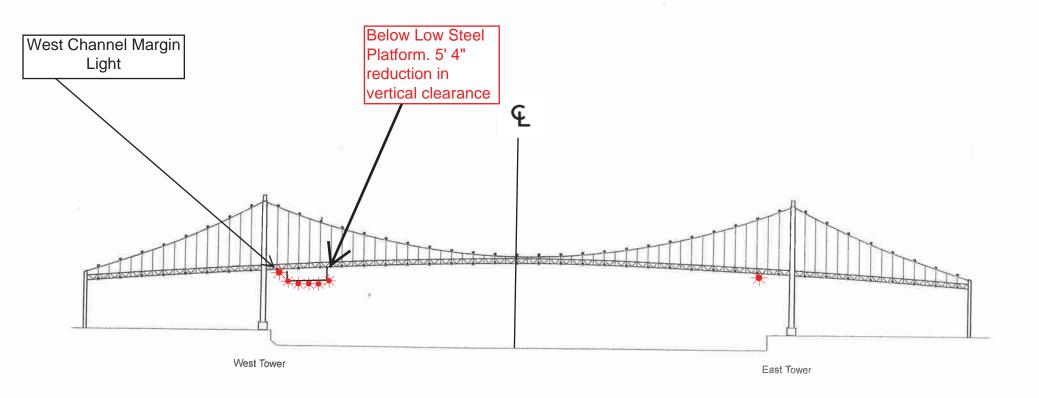
# U.S. COAST GUARD REPORT OF DELAY AT DRAWBRIDGE PER 33 CFR 117.5

BRIDGE NAME:	DATE:	
MILE :WATERWAY:		
1. Name/ Type of Vessel:	Direction of Travel :	
2. Vessel Owner (Name):		
(Address):		
3. Name of Pilot (if applicable):		
(Address):		
4. Time vessel signaled for bridge open	ing:	
5. Location of vessel when signal was	given:	
6. Time and location of vessel when de	lay began:	
7. Method of signal for bridge opening	( ) Radio ( ) Sound ( ) Visual.	
(If sound or visual signal was used, s	ecify:)	
8. Time bridge operator acknowledged	signal:	
9. Method of bridge operator acknowled	dgement: ( ) Radio ( ) Sound ( ) Visual	
(If sound or visual signal was used, s	ecify:)	
<ul><li>10. Did bridge operator acknowledgen</li><li>( ) Could be opened immediately</li><li>( ) Could not be opened immedia</li></ul>		
11. If land traffic crossed the bridge:		
Time land traffic started across the	oridge	
Time land traffic stopped crossing to	e bridge	
Did land traffic stop on the bridge?		
Duration land traffic stopped on the	bridge	
12. Time drawbridge opened for navig	tion	
13. Additional comments:		
I certify the above information is true to	the best of my knowledge and understand this statement may be used by the U.S. Coast	Guard
in levying fines against the bridge owner		
Signature		
Telephone		
Mariners may complete and return to:		
Commander (dpw) Eleventh Coast Guard District Coast Guard Island, Building 50-2 Alameda, CA 94501-5100 Attn: Bridge Office	Fax: (510) 437-5836 Email: Carl.T.Hausner@uscg.mil	

Questions? Please contact: Carl Hausner, Bridge Administrator, Eleventh Coast Guard District

Office: (510) 437-3516 Cell: (510) 219-4366

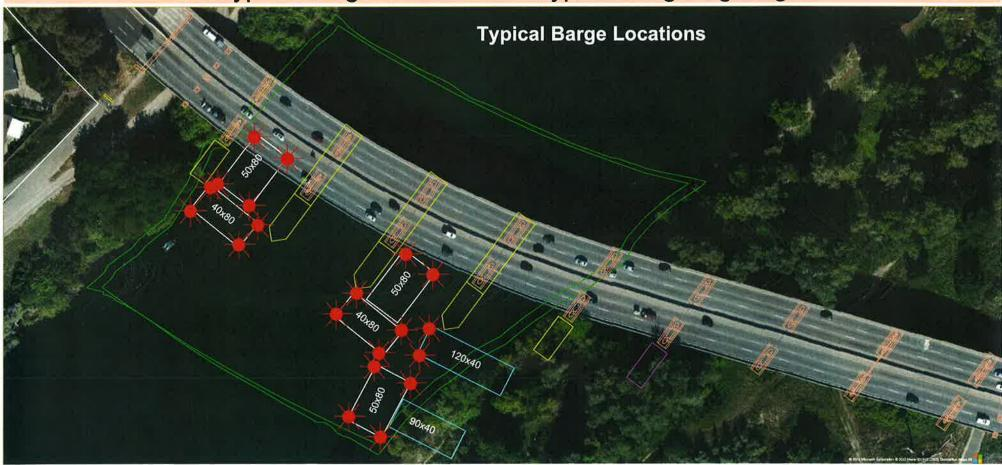
# Vincent Thomas Highway Bridge Mile 3.0 Los Angeles/Long Beach Harbor Painting Project




A 180 foot long under deck temporary platform will reduce vertical clearance by 5' 4". Each corner and every 50 feet along the the upstream and downstream side of the platform will lighted at night with steady burning red lights visible at 2000 yards by approaching vessels. In a duration of 1-year the platform will progress from the western channel margin light to 250' west of the centerline of the bridge.

# Rehabilitation and Modification Project Capital City (CA Route 51) Bridge, Mile 4.0, American River


Typical Barge Location and Typical Barge Lighting




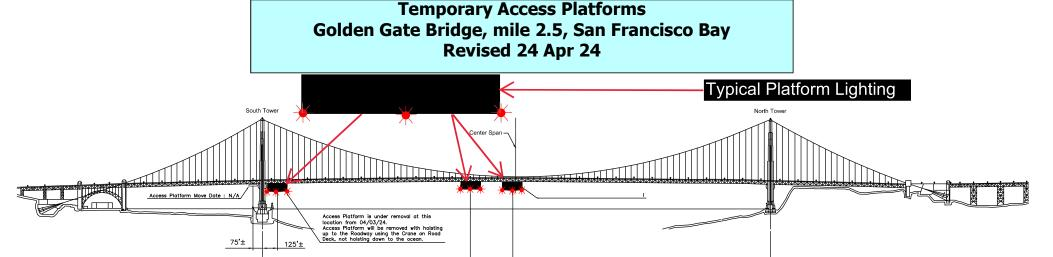
Each corner of each barge is lighted at night with steady burning all-round red light, visible at 2,000 by approaching vessels. All vessels transiting the project area should use extreme caution. Turbidity curtians will be placed at different locations during the project. The next four diagrams show the proposed location of the curtains.







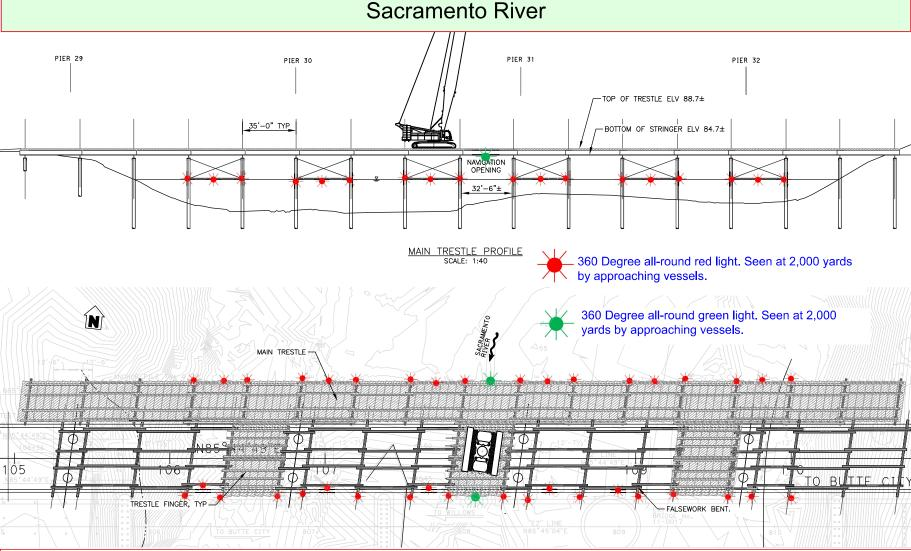




Three 54 ft wide temporary platforms are installed in the main span below low steel of the bridge, in relation to centerline of the span; one south of the north tower and two north of the south tower, reducing vertical clearance by no more than 14 feet. The upstream and downstream lower edges of the temporary platforms will be lighted at night with steady burning red lights visible at 2,000 yards by approaching vessels.

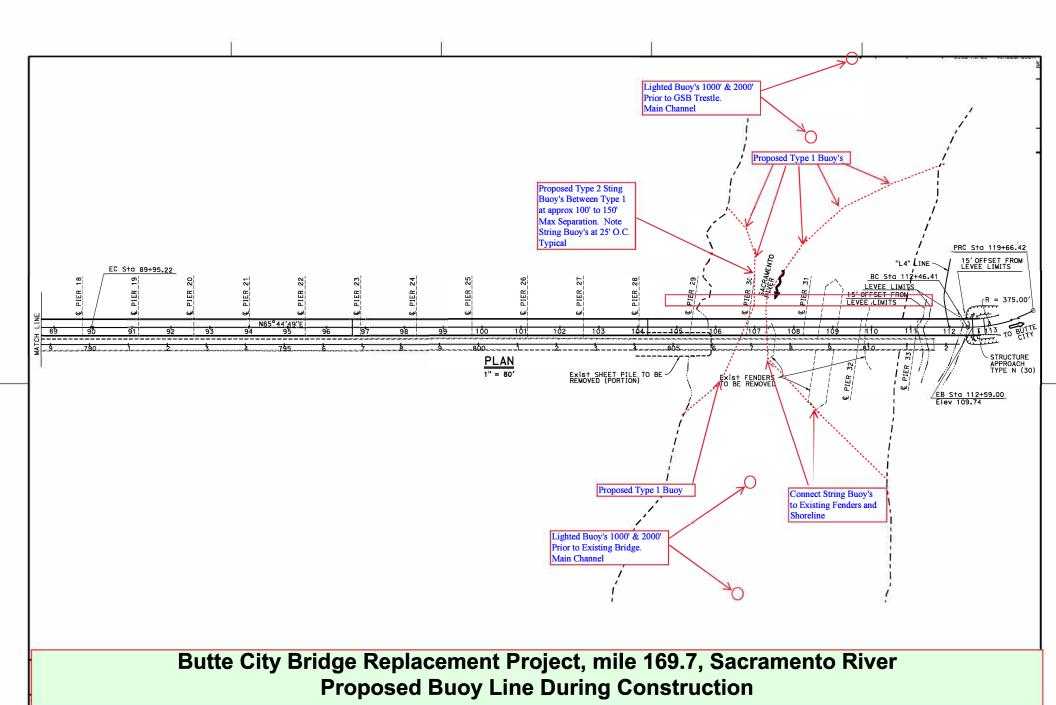
2125'±

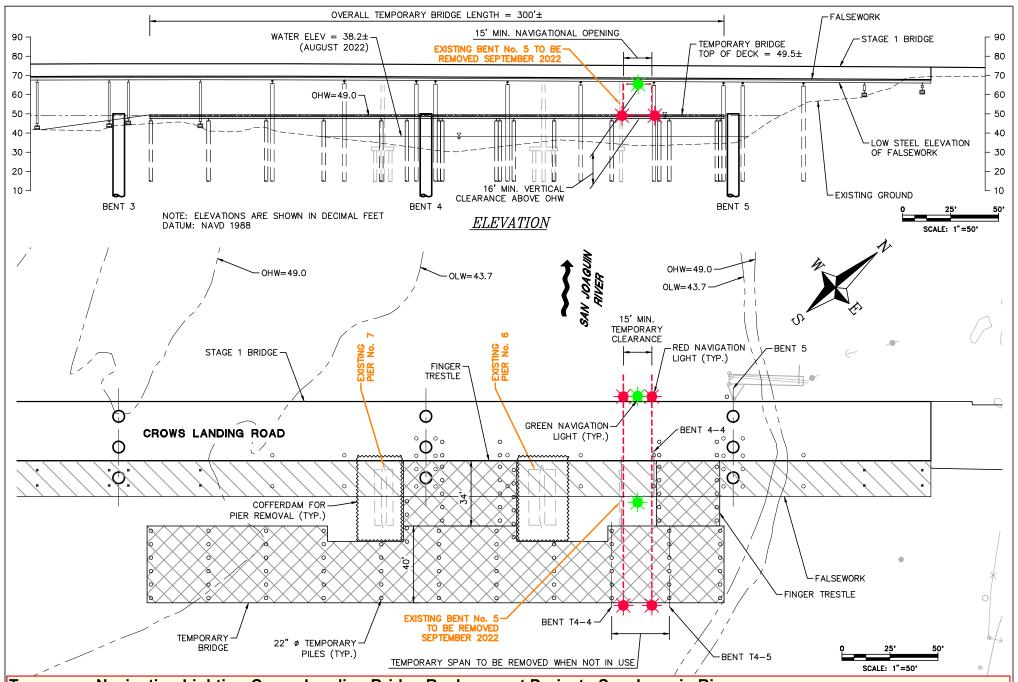
1725'±



Butte City Bridge Replacement Project

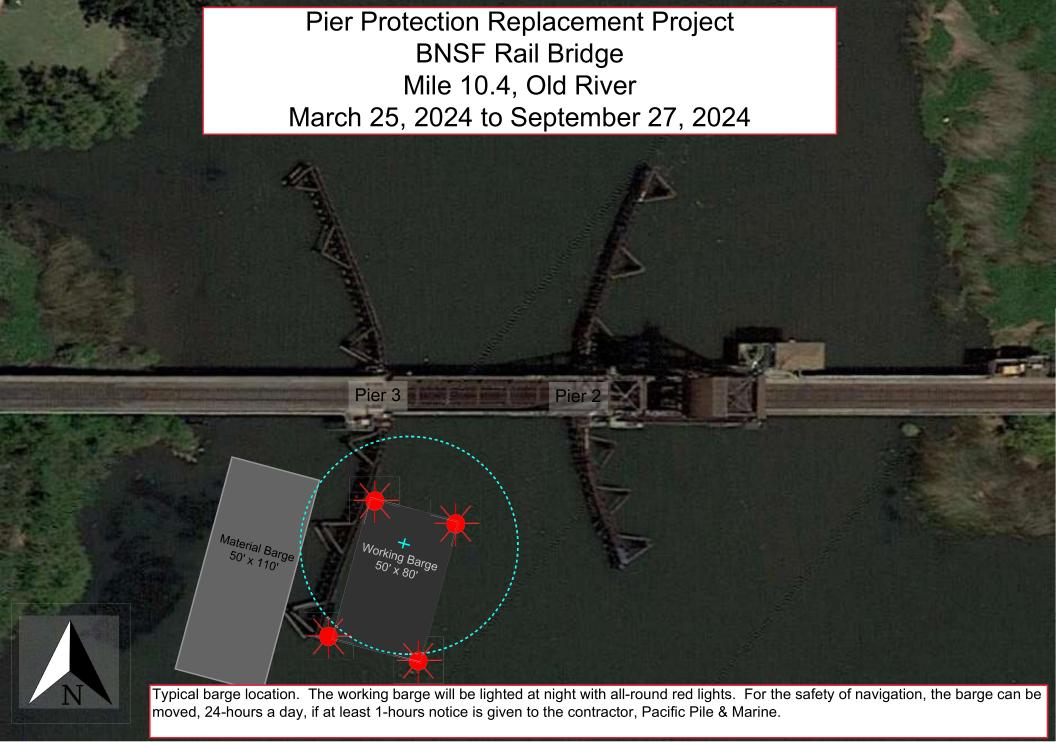
The upriver and downriver ends of the trestle piles and crossbeams are lighted at night with steady burning red lights. The upriver and downriver low steel of the temporary navigation span, in the center of the river, is lighted at night with steady burning green lights, which identifies the center of the temporary navigation span.





Temporary Navigation Lighting-Crows Landing Bridge Replacement Project - San Joaquin River

The temporary bridge, the replacement bridge and existing bridge will be lighted at night with two red lights marking the temporary navigation channel. The temporary falsework will be lighted, upriver and downriver, with green lights marking the center of the temporary navigation channel. During construction the temporary navigation channel will provide a horizontal clearance of 15 feet and a vertical clearance at Ordinary High Water of 16 feet.



#### 4 ALBERT EMBANKMENT LONDON SE1 7SR

Telephone: +44 (0)20 7735 7611 Fax: +44 (0)20 7587 3210

COLREG.2/Circ.78 28 November 2022

#### TRAFFIC SEPARATION SCHEMES AND ASSOCIATED MEASURES

- The Maritime Safety Committee, at its 106th session (2 to 11 November 2022), having considered the recommendation made by the Sub-Committee on Navigation, Communications and Search and Rescue at its ninth session (21 to 30 June 2022), and in accordance with the Procedure for the adoption and amendment of traffic separation schemes, routeing measures other than traffic separation schemes, including designation and substitution of archipelagic sea lanes, and ship reporting systems (resolution A.858(20)), adopted traffic separation schemes and associated measures, as follows:
  - .1 amended traffic separation schemes and associated measures *Approaches* to the Chornomorsk, Odesa and Pivdennyi ports, which replace the existing traffic separation schemes *Between the ports of Odessa and Ilichevsk* and *In the approaches to the ports of Odessa and Ilichevsk* (COLREG.2/Circ.14, paragraphs 1.1.2 and 1.1.3); and
  - .2 amendments to the traffic separation scheme *In the Santa Barbara Channel* (COLREG.2/Circ.64, annex 6),

as set out in annexes 1 and 2, respectively.

2 Accordingly, the aforementioned traffic separation schemes and associated measures will be implemented at 0000 hours UTC on 1 June 2023.

\*\*\*



#### **ANNEX 2**

# AMENDMENTS TO THE TRAFFIC SEPARATION SCHEME "IN THE SANTA BARBARA CHANNEL"

## In the Santa Barbara Channel

(Reference charts: United States 18700, 2013 edition; 18720, 2020 edition; and 18721, 2009 edition.

**Note:** These charts are based on North American 1983 datum)

#### Part II

# **Between Point Conception and Point Arguello**

The description of the traffic separation scheme in part II "Between Point Conception and Point Arguello" is replaced by the following:

(a) A separation zone is bounded by a line connecting the following geographical positions:

(1) 34°20'.84 N, 120°30'.28 W (13) 34°29'.15 N, 121°06'.94 W (6) 34°19'.88 N, 120°30'.59 W (14) 34°28'.19 N, 121°07'.26 W

(b) A traffic lane for westbound traffic is established between the separation zone and a line connecting the following geographical positions:

(7) 34°21′.80 N. 120°29′.96 W (15) 34°30′.11 N, 121°06′.63 W

(c) A traffic lane for eastbound traffic is established between the separation zone and a line connecting the following geographical positions:

(12) 34°18′.92 N, 120°30′.91 W (16) 34°27′.23 N, 121°07′.57 W

### 4 ALBERT EMBANKMENT LONDON SE1 7SR

Telephone: +44 (0)20 7735 7611 Fax: +44 (0)20 7587 3210

SN.1/Circ.342 28 November 2022

#### ROUTEING MEASURES OTHER THAN TRAFFIC SEPARATION SCHEMES

- The Maritime Safety Committee, at its 106th session (2 to 11 November 2022), having considered the recommendation made by the Sub-Committee on Navigation, Communications and Search and Rescue at its ninth session (21 to 30 June 2022), and in accordance with the Procedure for the adoption and amendment of traffic separation schemes, routeing measures other than traffic separation schemes, including designation and substitution of archipelagic sea lanes, and ship reporting systems (resolution A.858(20)), adopted routeing measures other than traffic separation schemes, as follows:
  - .1 recommended route Off the coast of Shio-no-Misaki;
  - .2 amendments to areas to be avoided *Off the California coast* (resolution A.711(17));
  - .3 no anchoring area In the southern portion of Pulley Ridge; and
  - .4 recommendation on navigation for containerships in the traffic separation schemes Off Vlieland, Vlieland North and Vlieland Junction, Terschelling-German Bight, Off Friesland and German Bight western approach,

as set out in annexes 1 to 4, respectively.

Accordingly, the aforementioned routeing measures will be implemented at 0000 hours UTC on 1 June 2023.

\*\*\*



#### ANNEX 2

# AMENDMENTS TO AREAS TO BE AVOIDED "OFF THE CALIFORNIA COAST"

# Off the California coast

(Reference charts: United States 18700, 2013 edition; 18720, 2020 edition; 18721, 2009 edition.

**Note**: These charts are based on North American 1983 datum.)

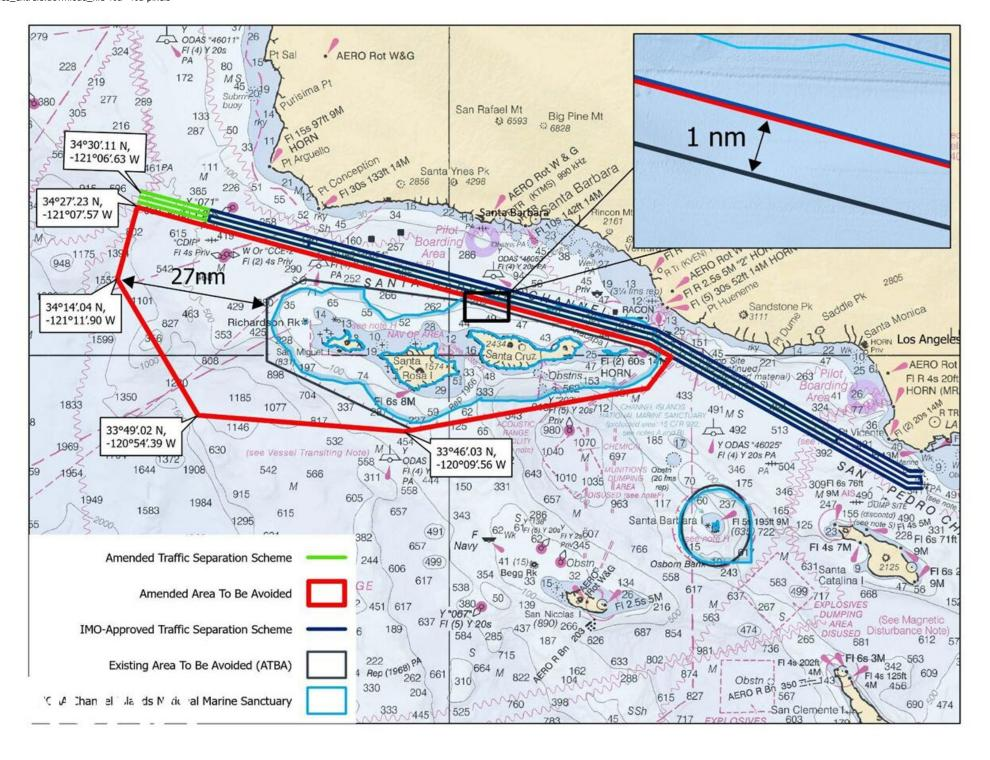
# Description of the area to be avoided

(a) In the region of San Miguel, Santa Rosa, Santa Cruz and Anacapa Islands off the coast of southern California

The existing area to be avoided is replaced by the area bounded by a line connecting the following geographical positions:

- (1) 34°27'.23 N, 121°07'.57 W
- (2) 34°02'.01 N, 119°16'.56 W
- (3) 33°59'.77 N, 119°11'.85 W
- (4) 33°54'.01 N, 119°16'.87 W
- (5) 33°46'.03 N, 120°09'.56 W
- (6) 33°49'.02 N, 120°54'.39 W
- (7) 34°14′.04 N, 121°11′.90 W

\*\*\*









To: All Mariners April 1, 2024

The National Oceanic and Atmospheric Administration (NOAA), with support from the United States Coast Guard (USCG) and Environmental Protection Agency (EPA) is issuing a voluntary 10-knot Vessel Speed Reduction (VSR) request that goes into effect May 1 off the coasts of San Francisco, Monterey, and southern California; please see the attached charts. Large ships traveling at 10 knots or less give whales more time to move to avoid a strike, reduce the lethality of a strike should one occur, and generate less harmful ocean noise and fewer air emissions. Thus, the goals of these voluntary VSR zones are to reduce the risk of fatal ship strikes to endangered and threatened blue, fin, and humpback whales, reduce ocean noise, and protect public health along the California coast. These whale species are protected under the Federal Endangered Species Act (16 U.S.C. 1538 et seq.), the Marine Mammal Protection Act (16 U.S.C. 1361 et seq.), and the National Marine Sanctuaries Act (16 U.S.C. 1431 et seq.). Any unauthorized take of whales, even if unintentional, by vessels transiting in U.S. waters violates federal statutes.

The voluntary VSR requests will be in effect May 1 to December 31, 2024 for the San Francisco and Monterey Bay Region zones and May 1 to December 15, 2024 for the southern California zone, as shown in the attached charts. The VSR period is being extended by two weeks in the San Francisco and Monterey Bay Region zones due to concerns about the extended presence of protected humpback whales in recent years off Central California. NOAA, USCG, and EPA request that all vessels 300 gross tons (GT) or larger reduce speeds to 10 knots when transiting within the designated VSR zones and prioritize use of the western traffic lane of the San Francisco TSS when traveling in the San Francisco Offshore TSS. Vessels may deviate from the speed and routing recommendations whenever necessary to maintain safe maneuvering.

We request your cooperation with the voluntary VSR requests to protect the health of coastal communities and whales that annually migrate to and through these zones to feed. All transits by vessels 300 GT or larger are analyzed by NOAA via Automatic Information System (AIS) data provided by USCG to assess the cooperation of your company along with industry as a whole.

NOAA, USCG, and EPA are committed to the long-term protection of nationally significant marine resources and public health by enhancing marine safety and environmental awareness in the maritime community. If you have questions, please contact Sean Hastings, 805-705-1790, sean.hastings@noaa.gov.

NOAA, USCG, and EPA commend your commitment to protecting endangered and threatened whales and protecting public health by cooperation with the 10 knot VSR requests and working towards a goal of 100% cooperation in 2024.

William J. Douros, Regional Director

NOAA Office of National Marine Sanctuaries

West Coast Region

Andrew M. Sugimoto, Rear Admiral

U.S. Coast Guard

District Eleven

Jennifer Quan, Regional Administrator NOAA National Marine Fisheries Service

West Coast Region

Martha Guzman, Regional Administrator Environmental Protection Agency

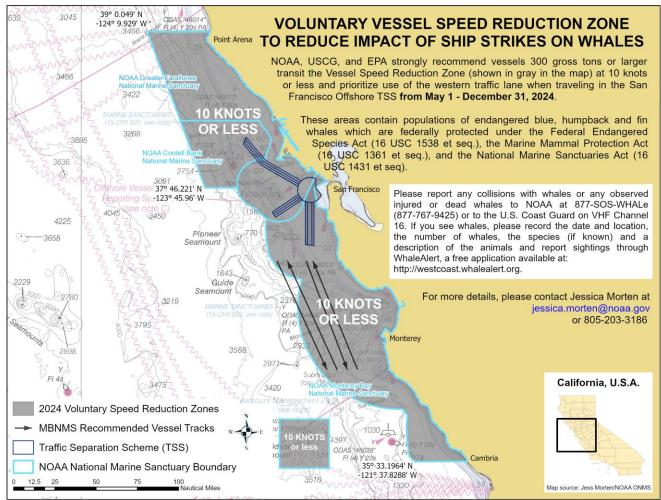
Region 9







# 2024 Voluntary Vessel Speed Reduction Zones - San Francisco and Monterey Bay Region



NOAA Chart 501

This map is not to be used for navigational purposes

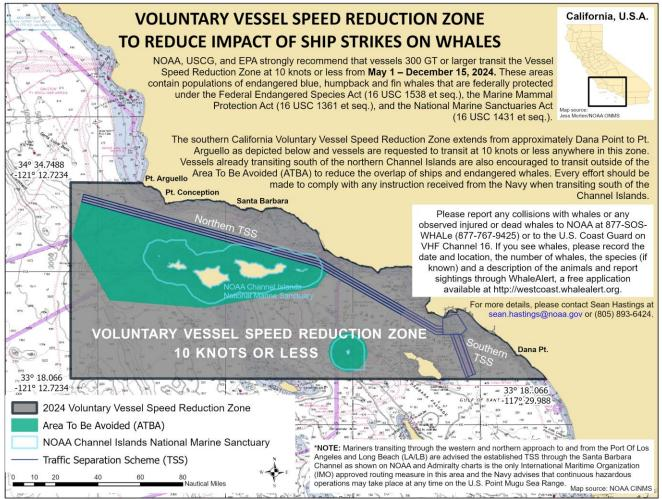
**16 FEBRUARY 2024** 







# 2024 Voluntary Vessel Speed Reduction Zone – Southern California Region



NOAA Chart 18022 Chart not for navigational purposes. 18 MARCH 2024

# **LOCAL NOTICE TO MARINERS**

# **JUNO SUBSEA FIBER OPTIC CABLE**

# Fiber Optic Cable Laying Operations in the California EEZ March 19 – June 1, 2024 By the C/S Rene Descartes

Submitted to: U.S. Coast Guard, Sector LA-LB (COTP) Via email: <u>D11-DG-SectorLALB-WWM@uscg.mil</u>

# **Subsea Fiber Optic Cable Landing Activity**

The C/S René Descartes, a cable-laying ship, will be performing cable installation operations for the JUNO Cable System from the Grover Beach (CA) to Japan. The cable route will pass through the US Exclusive Economic Zone (EEZ). The cable ship will perform the following functions in the order listed:


- 1. clear the seabed from debris using a grapnel,
- 2. plough bury the cable on the continental shelf,
- 3. lay the cable on the seafloor from the continental shelf to the EEZ boundary,
- 4. return to the continental shelf to improve the cable burial using a ROV.

All mariners are requested to remain aware of the cable-laying operations and maintain a minimum one (1) nautical mile (NM) clearance of the cable ship.

Start/end dates: March 19<sup>th</sup>, 2024, to June 1<sup>st</sup>, 2024.

(Above Start/end dates will be changed slightly subject to the actual cable laying progress.)

**General Location of Cable Lay Activities:** The cable alignment will cross NOAA Navigational Charts: 18700 (South half) and 18720 (NE corner) and is shown on the following figure. A detailed table of the coordinates along the alignment is included in the section below.



JUNO Planned Cable Route

# **Cable Ship Vessel Details**



Vessel Information					
Name	C/S René Descartes				
Flag	FRANCE				
Year Built	2002				
IMO	9248100				
Call Sign	FNWZ				
	Dimensions				
Length	144.50 m				
Beam	22 m				
Draft	7.40 m				
Gross Tonnage	11,700 ton				
	Communication				
Bridge Contact +870- 773 164 657,					
	+870- 773 188 333				
Information	Email: passe.descartes@orange.com				
Immediate Point of Contact					
Contact Person, Position	Jean-Sebastien SERNA, Master until end of April				
	Guillaume LE SAUX, Master in May				
Company Name	Orange Marine				
Address	21, rue Jasmin, 75016 PARIS, FRANCE				
Email	cdt.descartes@orange.com				
Telephone	+33 9 689 000 17				

The cable route coordinates for the segments passing through the US EEZ are provided on the following page.

Page 2 / 3

## **JUNO CABLE MARINE ROUTE COORDINATES**

All mariners are requested to remain aware of the cable-laying operations and maintain 1 NM clearance of the cable ship.

Pos	Latitude			L	ongitude	
Grov	Grover Beach					
1	35	7.335	N	120	37.920	W
2	35	7.335	N	120	37.920	W
3	35	7.037	N	120	38.784	W
4	35	6.989	N	120	38.924	W
5	35	6.877	N	120	39.253	W
6	35	6.804	N	120	39.465	W
7	35	5.872	N	120	40.614	W
8	34	58.839	N	120	49.313	W
9	34	57.707	N	120	50.755	W
10	34	56.078	N	120	52.681	W
11	34	54.672	N	120	54.412	W
12	34	53.398	N	120	54.938	W
13	34	51.986	N	120	55.562	W
14	34	51.195	N	120	56.072	W
15	34	47.588	N	120	57.320	W
16	34	46.829	N	120	57.826	W
17	34	44.841	N	120	59.262	W
18	34	41.840	N	121	1.619	W
19	34	40.282	N	121	2.846	W
20	34	39.576	N	121	4.199	W
21	34	39.322	N	121	4.685	W
22	34	39.039	N	121	5.227	W
23	34	38.647	N	121	5.977	W
24	34	34.539	N	121	9.255	W
25	34	33.823	N	121	10.314	W
26	34	31.331	N	121	14.180	W
27	34	29.774	N	121	17.003	W

Pos		Latitude		L	ongitude	
28	34	28.918	N	121	19.760	W
29	34	28.752	N	121	20.295	W
30	34	27.345	N	121	23.869	W
31	34	24.681	N	121	32.287	W
32	34	24.541	N	121	32.789	W
33	34	23.565	N	121	34.350	W
34	34	23.179	N	121	34.967	W
35	34	22.693	N	121	35.746	W
36	34	17.101	N	121	44.689	W
37	34	15.861	N	121	48.032	W
38	34	15.251	N	121	49.674	W
39	34	14.582	N	121	50.489	W
40	34	13.739	N	121	51.505	W
41	34	13.236	N	121	54.122	W
42	34	13.864	N	122	1.602	W
43	34	13.842	N	122	2.441	W
44	34	13.796	N	122	4.171	W
45	34	11.240	N	122	10.811	W
46	34	10.891	N	122	13.048	W
47	34	10.592	N	122	14.960	W
48	34	11.294	N	122	17.771	W
49	34	11.980	N	122	20.517	W
50	34	14.832	N	122	24.245	W
51	34	15.603	N	122	25.253	W
52	34	18.682	N	122	29.636	W
53	34	28.667	N	122	59.792	W
54	34	33.791	N	123	15.265	W
55	34	37.745	N	123	20.108	W
56	34	40.636	N	123	23.651	W
57	34	43.035	N	123	25.249	W
58	34	48.860	N	123	29.130	W
59	34	54.548	Ν	123	32.925	W

Pos		Latitude			Longitude	
60	34	55.606	N	123	33.631	W
61	34	55.686	N	123	33.684	W
62	34	58.027	N	123	37.527	W
63	34	58.911	N	123	42.443	W
64	34	58.718	N	123	47.607	W
65	34	58.175	N	123	49.693	W
66	34	57.416	N	123	52.611	W
67	34	56.089	N	123	54.526	W
68	34	55.671	N	123	55.130	W
69	34	54.829	N	123	58.971	W
70	34	55.254	N	124	2.883	W
71	34	57.090	N	124	6.753	W
72	34	57.395	N	124	7.397	W
73	34	58.794	N	124	13.346	W
74	34	59.142	N	124	18.713	W
75	34	57.632	N	124	22.462	W
76	34	56.776	N	124	24.700	W
77	34	51.983	N	124	31.417	W
78	34	50.214	N	124	33.871	W
79	34	47.363	N	124	50.242	W
80	34	46.899	N	124	52.902	W
81	34	49.567	N	125	7.605	W
82	34	51.661	Ν	125	13.291	W
83	34	53.957	N	125	15.325	W
84	35	2.728	Ν	125	22.954	W
85	35	7.609	N	125	27.172	W
86	35	9.348	N	125	28.676	W
87	35	21.287	N	125	53.825	W
88	35	29.527	N	126	6.798	W
89	35	29.870	N	126	7.390	W
90	35	31.059	N	126	9.863	W
US E	ΈZ					

# **JUNO CABLE MARINE ROUTE COORDINATES**





M/V Island Pride - Call Sign: LAGN8

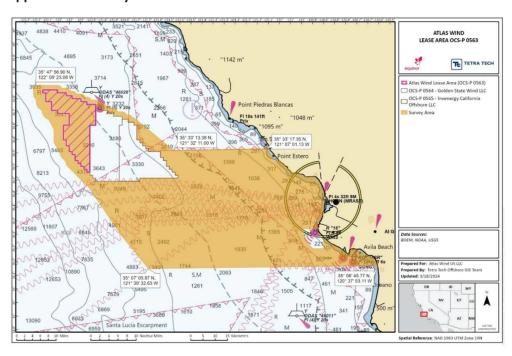
R/V Taku - Call Sign: TAKU

RADIO FREQUENCY VESSELS CAN BE CONTACTED ON: VHF channel 16

#### PASSING ARRANGEMENTS:

During the survey the M/V Island Pride and R/V Taku will be deploying subsurface survey equipment along the route corridor and in the Lease Area (OCS-P 0563) and will be restricted in their ability to maneuver. Approaching vessels are requested to pass at a safe speed and distance.

# Chart of Survey Area within both state and federal waters with latitude and longitude of approximate Survey Area boundaries



# **SURVEY COORDINATES OF LEASE AREA AND SURVEY AREA**

SURVEY COORDINATES OF THE LEASE AREA				
Latitude Longitude				
35.7248	-121.8855			
35.6491	-121.8865			
35.6494	-121.9130			
35.4793	-121.9154			
35.4764	-121.9286			
35.5963	-122.0330			
35.6504	-122.0323			
35.6502	-122.0058			
35.6934	-122.0053			
35.6939	-122.0583			
35.7049	-122.0847			
35.7375	-122.1109			
35.7701	-122.1238			
35.7809	-122.1237			
35.7804	-122.0573			

SURVEY COORDINATES OF THE SURVEY AREA			
Latitude	Longitude		
35.5548	-121.117		
35.4484	-120.906		
35.1127	-120.631		
35.1182	-121.659		
35.4263	-121.93		
35.6353	-122.077		
35.7991	-122.156		
35.743	-121.905		
35.6762	-121.714		
35.5537	-121.536		

